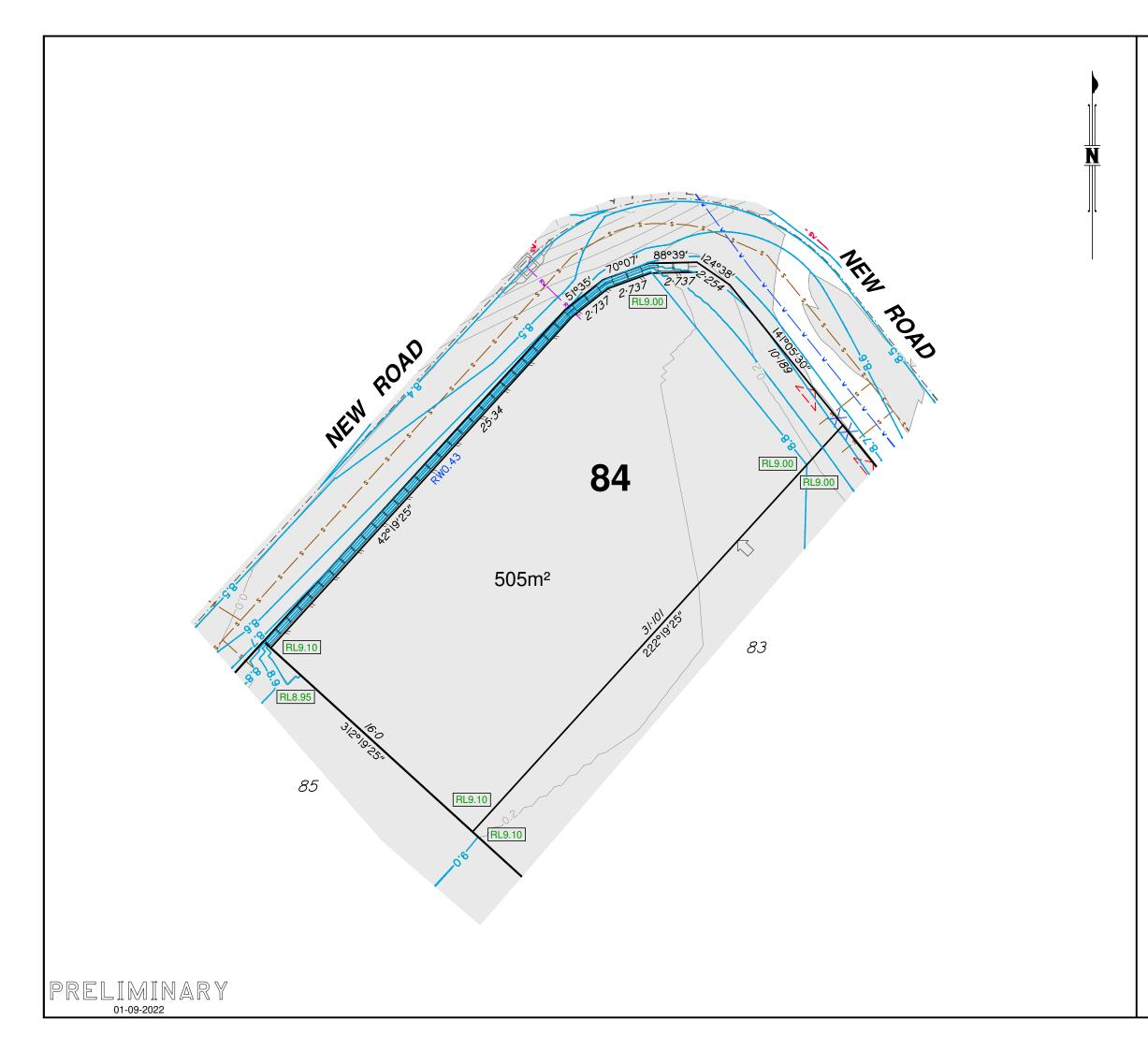


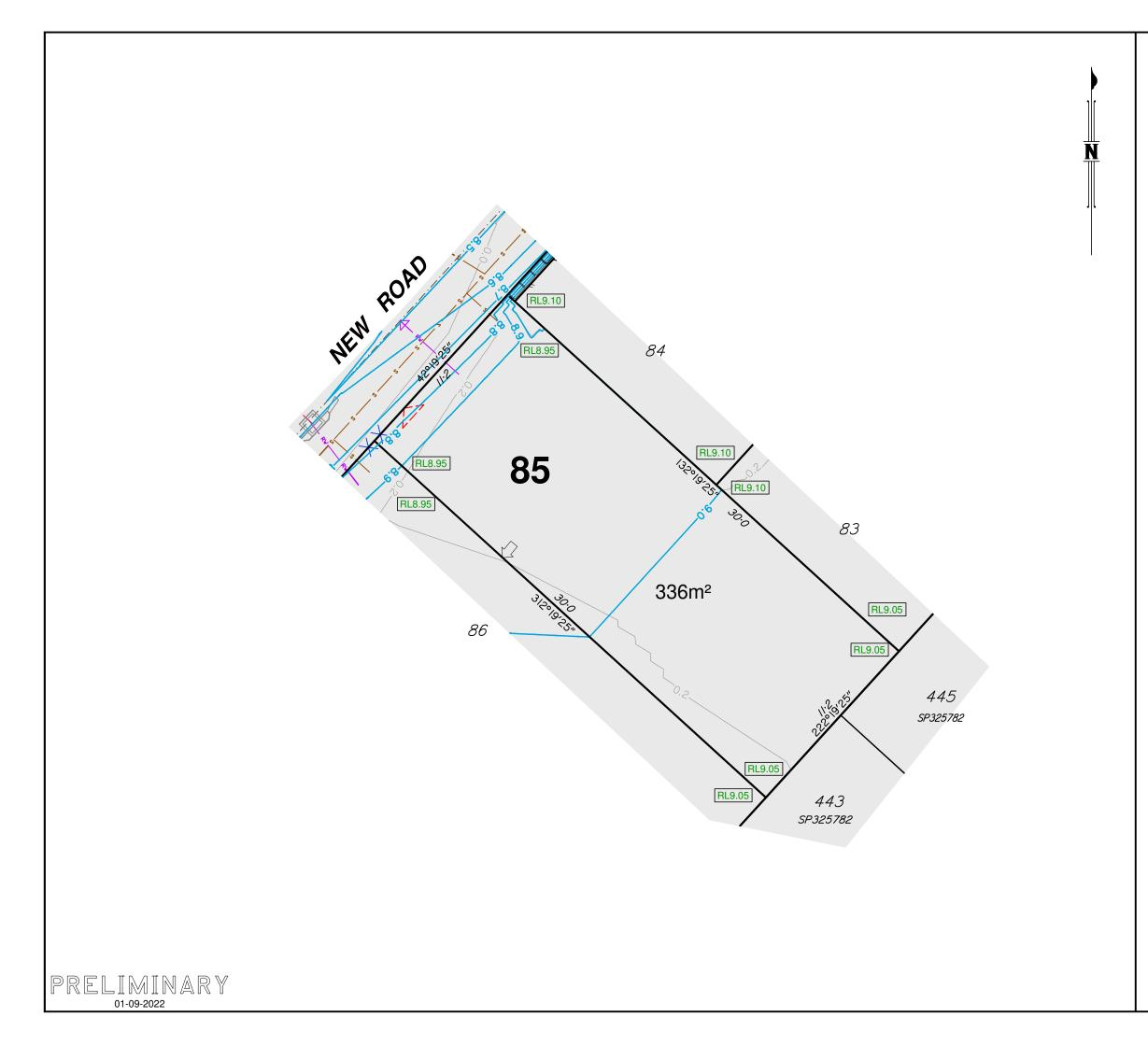
DISCL	OSURE PLAN	
For Proposed Lot 83 Riverbank - Stage 2B		
Currently Described RPD: Locality: Local Authority:	As Part of Lot 1028 on SP321913 Caboolture South Moreton Bay Regional	
Legend: — 46.0 — —	Finished Surface Contours (0.1m Interval)	
—— I.0 — — — —	Depth of Fill Contours (0.2m Interval)	
	Easement Boundary	
· · · ·	Kerb Line	
	Edge of Pad	
ss	Sewer/Sewer Manhole	
	Stormwater/Stormwater Manhole	
	Stormwater Gully Trap	
RV RV	Roofwater/Roofwater Pit	
4	Kerb Adapter	
vv(Water/Water Fitting	
Х	Water Meter	
	Area to be Filled	
RL57.32	Design Pad Level	
	Retaining Wall	
RW ARW	Retaining Wall Height Average Retaining Wall Height (Retaining Wall Heights shown on the lowerside of the wall)	
~~~~	Proposed Driveway	
$\langle \neg$	Zero Lot Line Boundary	
	1.8m High Timber Fence (Installed by Developer)	

1. This note is an integral part of this plan. 2. Finished surface contours, depth of fill contours, retaining wall details and proposed services provided by Calibre on 17-12-2021. 3. Location of retaining walls are indicative only. Site conditions will dictate construction limits to the material, location, length & thickness of these walls. 4. This plan has been prepared under the current legislation for the purpose of presales and should not be used for any other purpose. This plan may not contain all services which affect the subject lot and is based on design information only. This plan should not be used for any detailed designs. 5. Compaction of fill to be completed in accordance with AS3798-2007 under Level 1 supervision. 6. This plan has been prepared by Wolter Consulting Group Pty Ltd, Cadastral Surveyor to satisfy Section 11 of the Land Sales Act QLD 1984 (as amended). RIVERBANK WOLTER consulting group 🖉 Planning 🗗 Urban Design 🌀 Landscape 💭 Environment ٨ Surveying HORIZONTAL MERIDIAN MGA لستنليتينا 0 2 4 LEVEL DATUM AHD. Scale 1:200 @A3 VERSION DATE DRAWN DRAWING NO. 01-09-2022 SB3594_2B-01-83 В



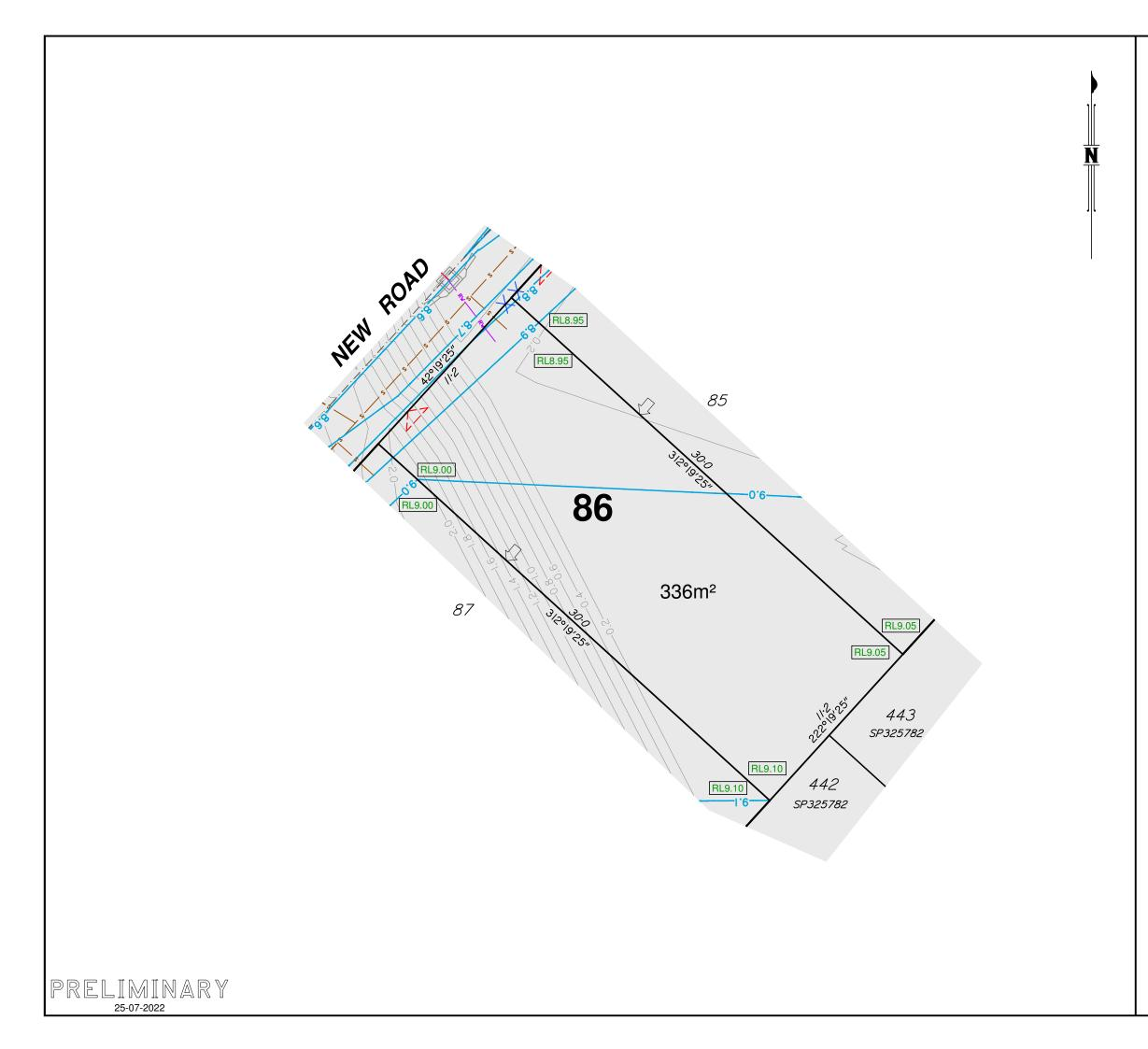
DISCL	OSURE PLAN
	oposed Lot 84 bank – Stage 2B
Currently Described , RPD: Locality: Local Authority:	As Part of Lot 1028 on SP321913 Caboolture South Moreton Bay Regional
Legend: 	Finished Surface Contours (0.1m Interval)
	Depth of Fill Contours (0.2m Interval)
	Easement Boundary
	Kerb Line
	Edge of Pad
ss	Sewer/Sewer Manhole
sw	Stormwater/Stormwater Manhole
	Stormwater Gully Trap
RW RW	Roofwater/Roofwater Pit
4	Kerb Adapter
vv	Water/Water Fitting
Х	Water Meter
	Area to be Filled
RL57.32	Design Pad Level
	Retaining Wall
RW ARW	Retaining Wall Height Average Retaining Wall Height (Retaining Wall Heights shown on the lowerside of the wall)
~~~~	Proposed Driveway
Č.	Zero Lot Line Boundary
	1.8m High Timber Fence (Installed by Developer)

1. This note is an integral part of this plan. 2. Finished surface contours, depth of fill contours, retaining wall details and proposed services provided by Calibre on 17-12-2021. 3. Location of retaining walls are indicative only. Site conditions will dictate construction limits to the material, location, length & thickness of these walls. 4. This plan has been prepared under the current legislation for the purpose of presales and should not be used for any other purpose. This plan may not contain all services which affect the subject lot and is based on design information only. This plan should not be used for any detailed designs. 5. Compaction of fill to be completed in accordance with AS3798-2007 under Level 1 supervision. 6. This plan has been prepared by Wolter Consulting Group Pty Ltd, Cadastral Surveyor to satisfy Section 11 of the Land Sales Act QLD 1984 (as amended). RIVERBANK WOLTER consulting group 🖉 Planning 🗗 Urban Design 🌀 Landscape 💭 Environment ٨ Surveying HORIZONTAL MERIDIAN MGA luuluud 0 2 4 LEVEL DATUM AHD. Scale 1:200 @A3 DATE DRAWN VERSION DRAWING NO. 01-09-2022 SB3594_2B-01-84 В



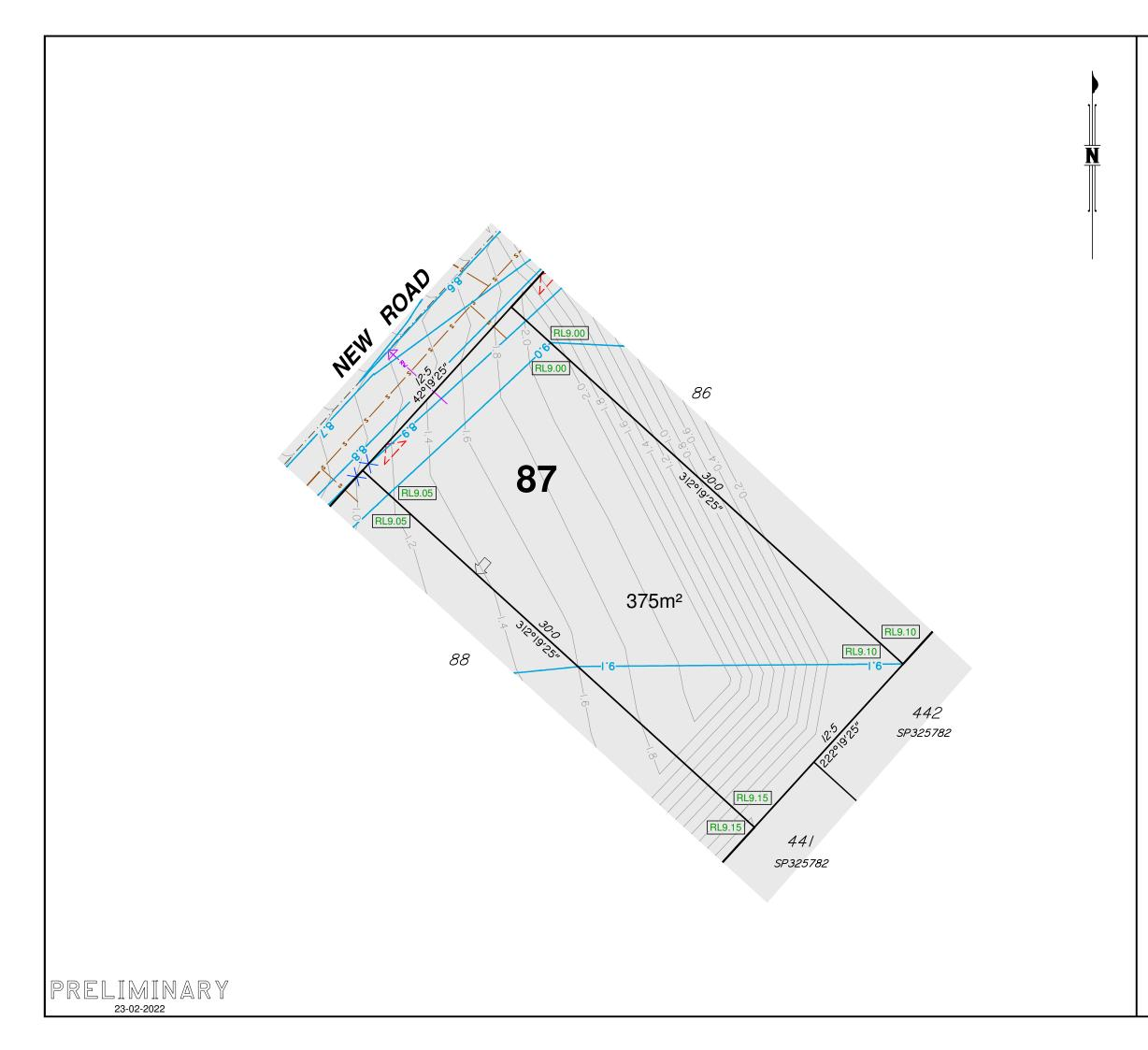
DISCL	OSURE PLAN	
For Proposed Lot 85 Riverbank - Stage 2B		
Currently Described RPD: Locality: Local Authority:	As Part of Lot 1028 on SP321913 Caboolture South Moreton Bay Regional	
Legend:		
— 46.0 ——	Finished Surface Contours (0.1m Interval)	
—— I.0 — — — —	Depth of Fill Contours (0.2m Interval)	
	Easement Boundary	
	Kerb Line	
	Edge of Pad	
ss	Sewer/Sewer Manhole	
	Stormwater/Stormwater Manhole	
	Stormwater Gully Trap	
RV RV	Roofwater/Roofwater Pit	
4	Kerb Adapter	
vv	Water/Water Fitting	
Х	Water Meter	
	Area to be Filled	
RL57.32	Design Pad Level	
	Retaining Wall	
RW ARW	Retaining Wall Height Average Retaining Wall Height (Retaining Wall Heights shown on the lowerside of the wall)	
~~~~	Proposed Driveway	
$\langle \neg$	Zero Lot Line Boundary	
	1.8m High Timber Fence (Installed by Developer)	

1. This note is an integral part of this plan. 2. Finished surface contours, depth of fill contours, retaining wall details and proposed services provided by Calibre on 17-12-2021. 3. Location of retaining walls are indicative only. Site conditions will dictate construction limits to the material, location, length & thickness of these walls. 4. This plan has been prepared under the current legislation for the purpose of presales and should not be used for any other purpose. This plan may not contain all services which affect the subject lot and is based on design information only. This plan should not be used for any detailed designs. 5. Compaction of fill to be completed in accordance with AS3798-2007 under Level 1 supervision. 6. This plan has been prepared by Wolter Consulting Group Pty Ltd, Cadastral Surveyor to satisfy Section 11 of the Land Sales Act QLD 1984 (as amended). RIVERBANK WOLTER consulting group 🖉 Planning 🗗 Urban Design 🌝 Landscape 💭 Environment ٨ Surveying HORIZONTAL MERIDIAN MGA لستنليتينا 0 2 4 LEVEL DATUM AHD. Scale 1:200 @A3 VERSION DATE DRAWN DRAWING NO. 01-09-2022 SB3594_2B-01-85 В



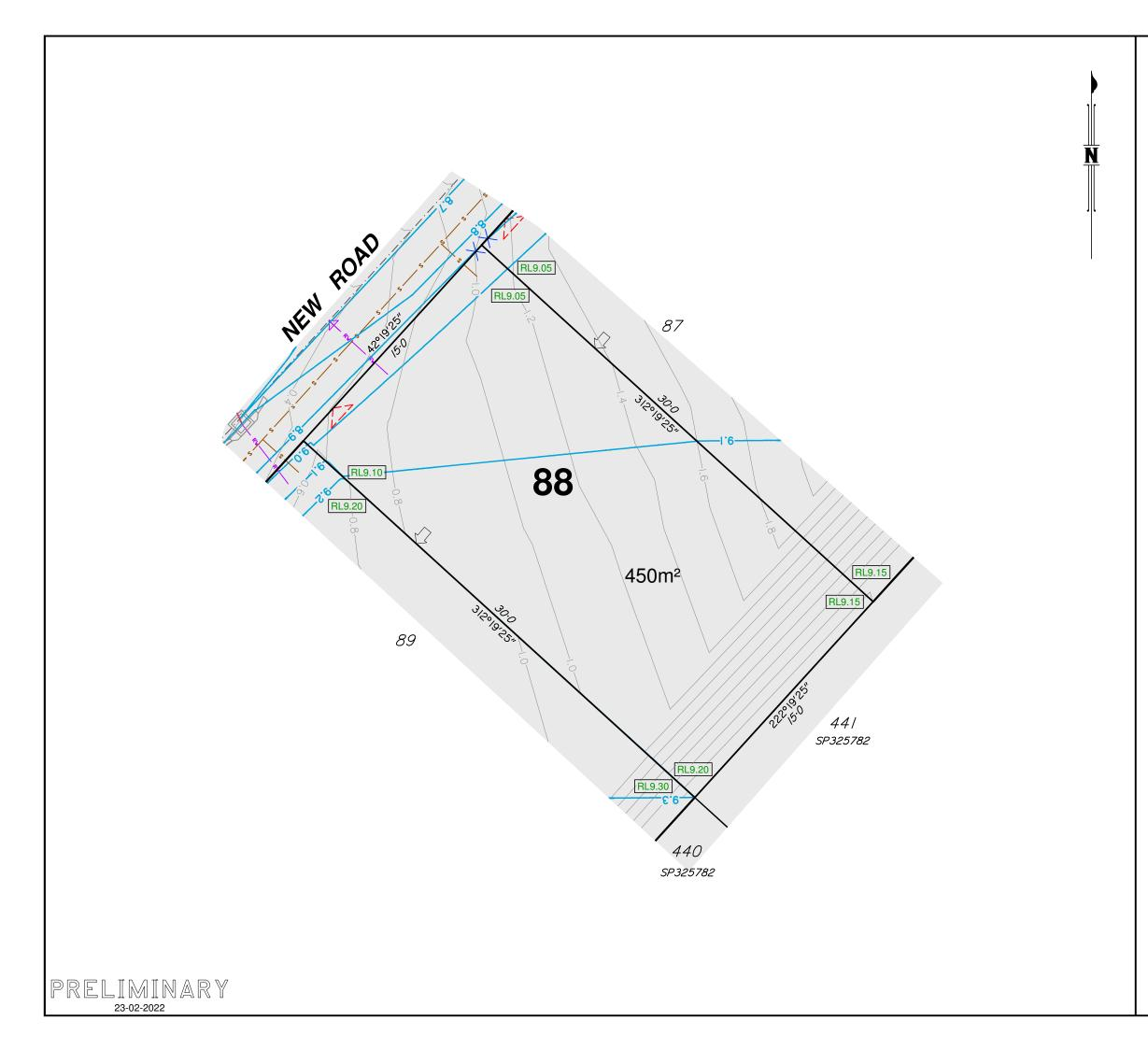
DISCL	OSURE PLAN	
For Proposed Lot 86 Riverbank - Stage 2B		
Currently Described , RPD: Locality: Local Authority:	As Part of Lot 1028 on SP321913 Caboolture South Moreton Bay Regional	
Legend: 46.0	Finished Surface Contours (0.1m Interval)	
— — I.O — — — —	Depth of Fill Contours (0.2m Interval)	
	Easement Boundary	
	Kerb Line	
	Edge of Pad	
ss	Sewer/Sewer Manhole	
sv svO	Stormwater/Stormwater Manhole	
	Stormwater Gully Trap	
RV RV	Roofwater/Roofwater Pit	
4	Kerb Adapter	
vv	Water/Water Fitting	
X	Water Meter	
	Area to be Filled	
RL57.32	Design Pad Level	
	Retaining Wall	
RW ARW	Retaining Wall Height Average Retaining Wall Height (Retaining Wall Heights shown on the lowerside of the wall)	
~~~~	Proposed Driveway	
, C	Zero Lot Line Boundary	
	1.8m High Timber Fence (Installed by Developer)	

1. This note is an integral part of this plan. 2. Finished surface contours, depth of fill contours, retaining wall details and proposed services provided by Calibre on 17-12-2021. 3. Location of retaining walls are indicative only. Site conditions will dictate construction limits to the material, location, length & thickness of these walls. 4. This plan has been prepared under the current legislation for the purpose of presales and should not be used for any other purpose. This plan may not contain all services which affect the subject lot and is based on design information only. This plan should not be used for any detailed designs. 5. Compaction of fill to be completed in accordance with AS3798-2007 under Level 1 supervision. 6. This plan has been prepared by Wolter Consulting Group Pty Ltd, Cadastral Surveyor to satisfy Section 11 of the Land Sales Act QLD 1984 (as amended). RIVERBANK WOLTER consulting group 🖉 Planning 🗗 Urban Design 🌝 Landscape 💭 Environment ٨ Surveying HORIZONTAL MERIDIAN MGA لستنليتينا 0 2 4 LEVEL DATUM AHD. Scale 1:200 @A3 VERSION DATE DRAWN DRAWING NO. 25-07-2022 SB3594_2B-01-86 В



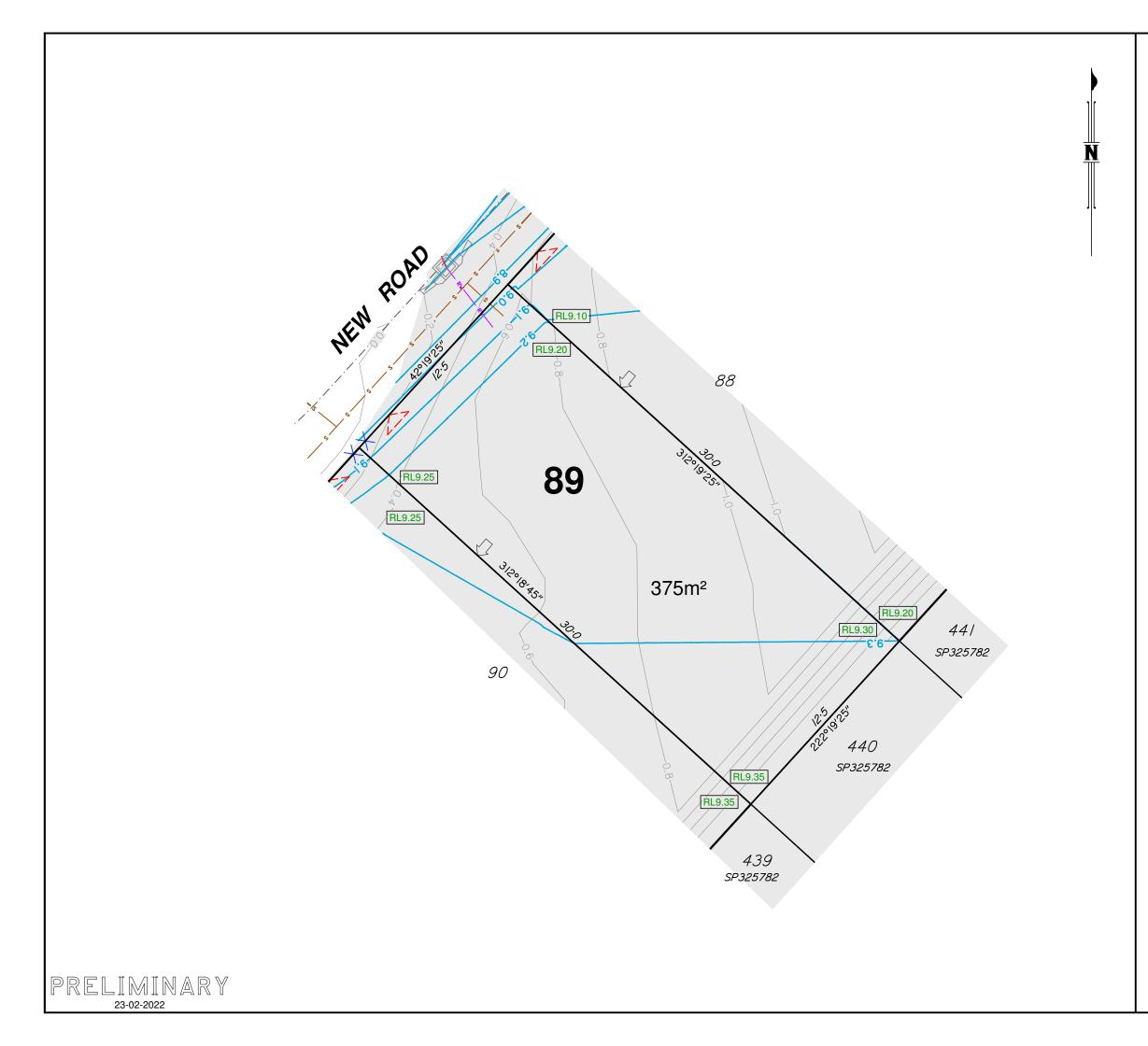
DISCL	OSURE PLAN	
For Proposed Lot 87 Riverbank - Stage 2B		
Currently Described , RPD: Locality: Local Authority:	As Part of Lot 1028 on SP321913 Caboolture South Moreton Bay Regional	
Legend: — 46.0 ——	Finished Surface Contours (0.1m Interval)	
—— I.0 — — — —	Depth of Fill Contours (0.2m Interval)	
	Easement Boundary	
<u> </u>	Kerb Line	
	Edge of Pad	
ss	Sewer/Sewer Manhole	
sw swO	Stormwater/Stormwater Manhole	
	Stormwater Gully Trap	
RV RV	Roofwater/Roofwater Pit	
4	Kerb Adapter	
vv	Water/Water Fitting	
X	Water Meter	
	Area to be Filled	
RL57.32	Design Pad Level	
	Retaining Wall	
RW ARW	Retaining Wall Height Average Retaining Wall Height (Retaining Wall Heights shown on the lowerside of the wall)	
~~~~	Proposed Driveway	
, ,	Zero Lot Line Boundary	
	1.8m High Timber Fence (Installed by Developer)	

1. This note is an integral part of this plan. 2. Finished surface contours, depth of fill contours, retaining wall details and proposed services provided by Calibre on 17-12-2021. 3. Location of retaining walls are indicative only. Site conditions will dictate construction limits to the material, location, length & thickness of these walls. 4. This plan has been prepared under the current legislation for the purpose of presales and should not be used for any other purpose. This plan may not contain all services which affect the subject lot and is based on design information only. This plan should not be used for any detailed designs. 5. Compaction of fill to be completed in accordance with AS3798-2007 under Level 1 supervision. 6. This plan has been prepared by Wolter Consulting Group Pty Ltd, Cadastral Surveyor to satisfy Section 11 of the Land Sales Act QLD 1984 (as amended). RIVERBANK WOLTER consulting group 🖉 Planning 🗗 Urban Design 🌝 Landscape 💭 Environment ٨ Surveying HORIZONTAL MERIDIAN MGA لستنليتينا 0 2 4 LEVEL DATUM AHD. Scale 1:200 @A3 DATE DRAWN DRAWING NO. VERSION 23-02-2022 SB3594_2B-01-87 А



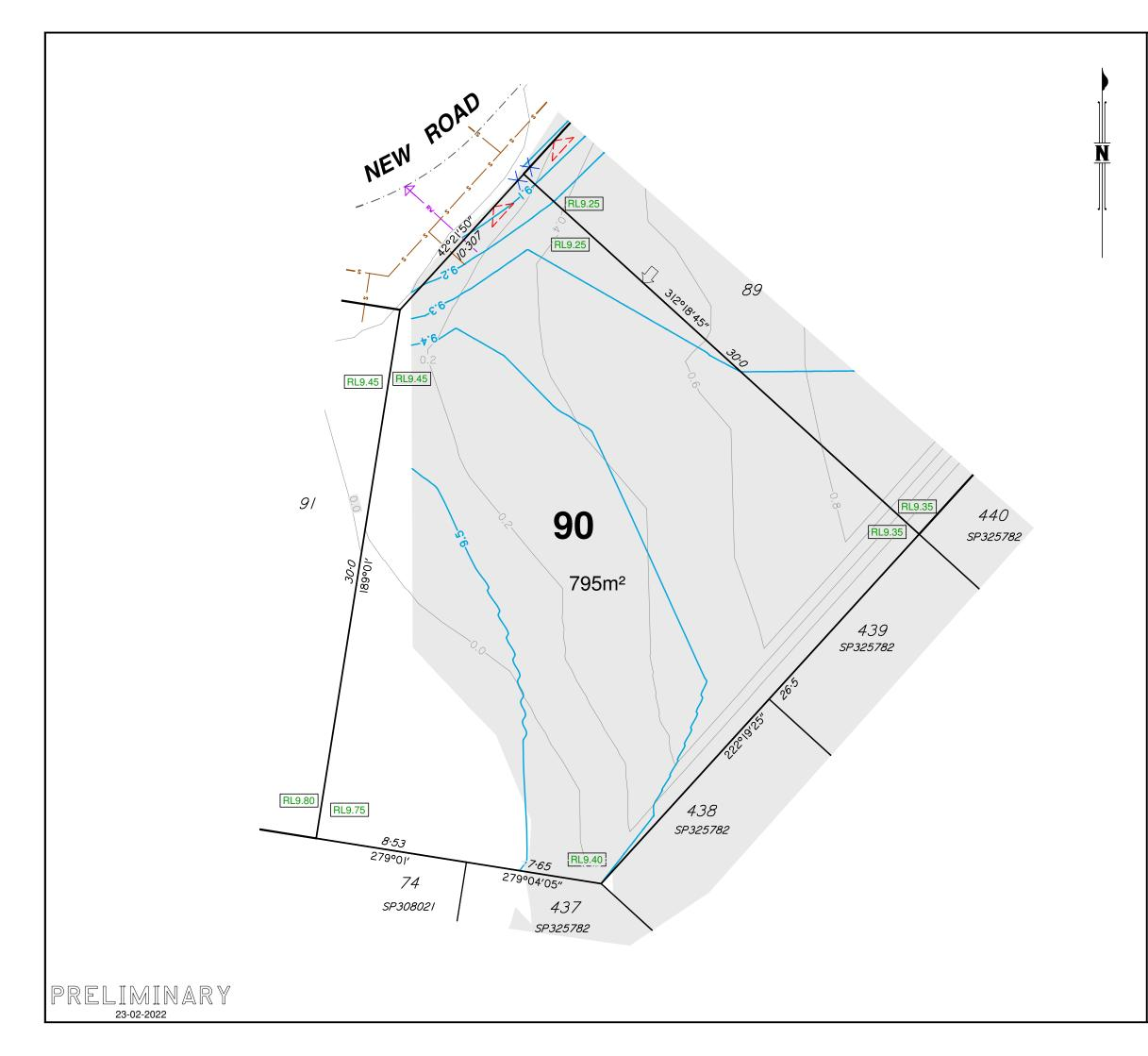
DISCL	OSURE PLAN	
For Proposed Lot 88 Riverbank – Stage 2B		
Currently Described / RPD: Locality: Local Authority:	As Part of Lot 1028 on SP321913 Caboolture South Moreton Bay Regional	
Legend: 46.0 	Stormwater Gully Trap Roofwater/Roofwater Pit	
vv	Kerb Adapter Water/Water Fitting	
Х	Water Meter	
	Area to be Filled	
RL57.32	Design Pad Level	
	Retaining Wall	
RW ARW	Retaining Wall Height Average Retaining Wall Height (Retaining Wall Heights shown on the lowerside of the wall)	
~~~~	Proposed Driveway	
Č.	Zero Lot Line Boundary	
	1.8m High Timber Fence (Installed by Developer)	

1. This note is an integral part of this plan. 2. Finished surface contours, depth of fill contours, retaining wall details and proposed services provided by Calibre on 17-12-2021. 3. Location of retaining walls are indicative only. Site conditions will dictate construction limits to the material, location, length & thickness of these walls. 4. This plan has been prepared under the current legislation for the purpose of presales and should not be used for any other purpose. This plan may not contain all services which affect the subject lot and is based on design information only. This plan should not be used for any detailed designs. 5. Compaction of fill to be completed in accordance with AS3798-2007 under Level 1 supervision. 6. This plan has been prepared by Wolter Consulting Group Pty Ltd, Cadastral Surveyor to satisfy Section 11 of the Land Sales Act QLD 1984 (as amended). RIVERBANK WOLTER consulting group 🖉 Planning 🗗 Urban Design 🌝 Landscape 💭 Environment ٨ Surveying HORIZONTAL MERIDIAN MGA لستنليتينا 0 2 4 LEVEL DATUM AHD. Scale 1:200 @A3 VERSION DATE DRAWN DRAWING NO. 23-02-2022 SB3594_2B-01-88 А



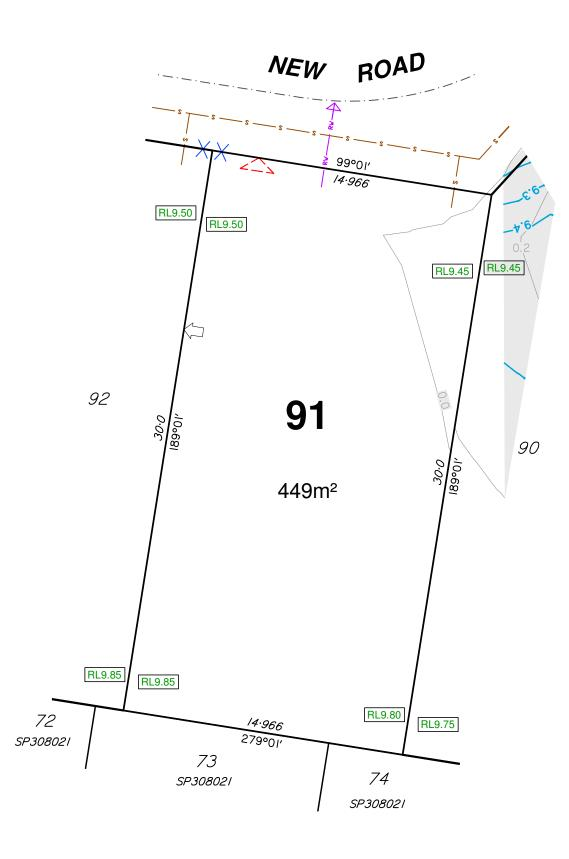
DISCL	OSURE PLAN	
For Proposed Lot 89 Riverbank - Stage 2B		
Currently Described A RPD: Locality: Local Authority:	As Part of Lot 1028 on SP321913 Caboolture South Moreton Bay Regional	
Legend: 46.0	Finished Surface Contours (0.1m Interval)	
— — I.O — — — —	Depth of Fill Contours (0.2m Interval)	
	Easement Boundary	
	Kerb Line	
	Edge of Pad	
ss	Sewer/Sewer Manhole	
sv svO	Stormwater/Stormwater Manhole	
	Stormwater Gully Trap	
RW RW	Roofwater/Roofwater Pit	
4	Kerb Adapter	
vv	Water/Water Fitting	
X	Water Meter	
	Area to be Filled	
RL57.32	Design Pad Level	
	Retaining Wall	
RW ARW	Retaining Wall Height Average Retaining Wall Height (Retaining Wall Heights shown on the lowerside of the wall)	
<u> </u>	Proposed Driveway	
Č.	Zero Lot Line Boundary	
	1.8m High Timber Fence (Installed by Developer)	

1. This note is an integral part of this plan. 2. Finished surface contours, depth of fill contours, retaining wall details and proposed services provided by Calibre on 17-12-2021. 3. Location of retaining walls are indicative only. Site conditions will dictate construction limits to the material, location, length & thickness of these walls. 4. This plan has been prepared under the current legislation for the purpose of presales and should not be used for any other purpose. This plan may not contain all services which affect the subject lot and is based on design information only. This plan should not be used for any detailed designs. 5. Compaction of fill to be completed in accordance with AS3798-2007 under Level 1 supervision. 6. This plan has been prepared by Wolter Consulting Group Pty Ltd, Cadastral Surveyor to satisfy Section 11 of the Land Sales Act QLD 1984 (as amended). RIVERBANK WOLTER consulting group 🖉 Planning 🗗 Urban Design 🌝 Landscape 💭 Environment ٨ Surveying HORIZONTAL MERIDIAN MGA لستنليتينا 0 2 4 LEVEL DATUM AHD. Scale 1:200 @A3 VERSION DATE DRAWN DRAWING NO. 23-02-2022 SB3594_2B-01-89 А



DISCL	OSURE PLAN	
For Proposed Lot 90 Riverbank - Stage 2B		
Currently Described / RPD: Locality: Local Authority:	As Part of Lot 1028 on SP321913 Caboolture South Moreton Bay Regional	
Legend: 46.0 	Stormwater Gully Trap	
RL57.32	Design Pad Level Retaining Wall	
RW ARW	Retaining Wall Height Average Retaining Wall Height (Retaining Wall Heights shown on the lowerside of the wall)	
~~~~	Proposed Driveway	
$\langle \neg$	Zero Lot Line Boundary	
	1.8m High Timber Fence (Installed by Developer)	

1. This note is an integral part of this plan. 2. Finished surface contours, depth of fill contours, retaining wall details and proposed services provided by Calibre on 17-12-2021. 3. Location of retaining walls are indicative only. Site conditions will dictate construction limits to the material, location, length & thickness of these walls. 4. This plan has been prepared under the current legislation for the purpose of presales and should not be used for any other purpose. This plan may not contain all services which affect the subject lot and is based on design information only. This plan should not be used for any detailed designs. 5. Compaction of fill to be completed in accordance with AS3798-2007 under Level 1 supervision. 6. This plan has been prepared by Wolter Consulting Group Pty Ltd, Cadastral Surveyor to satisfy Section 11 of the Land Sales Act QLD 1984 (as amended). RIVERBANK WOLTER consulting group 🖉 Planning 🗗 Urban Design 🌝 Landscape 💭 Environment ٨ Surveying HORIZONTAL MERIDIAN MGA لستنليتينا 2 0 LEVEL DATUM AHD. Scale 1:200 @A3 DATE DRAWN DRAWING NO. VERSION 23-02-2022 SB3594_2B-01-90 А

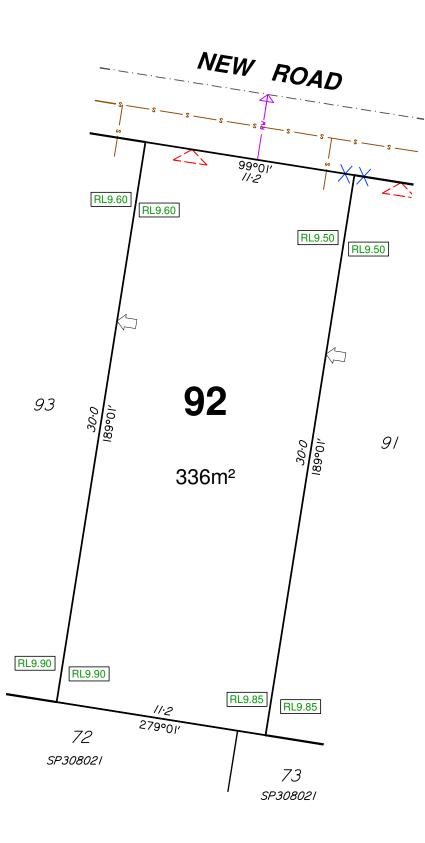


DISCL	OSURE PLAN	
For Proposed Lot 91 Riverbank - Stage 2B		
Currently Described RPD: Locality: Local Authority:	As Part of Lot 1028 on SP321913 Caboolture South Moreton Bay Regional	
Legend:		
— 46.0 ——	Finished Surface Contours (0.1m Interval)	
—— I.0 — — — —	Depth of Fill Contours (0.2m Interval)	
	Easement Boundary	
	Kerb Line	
	Edge of Pad	
ss	Sewer/Sewer Manhole	
sw sw	Stormwater/Stormwater Manhole	
	Stormwater Gully Trap	
RV RV	Roofwater/Roofwater Pit	
4	Kerb Adapter	
vv	Water/Water Fitting	
X	Water Meter	
	Area to be Filled	
RL57.32	Design Pad Level	
	Retaining Wall	
RW ARW	Retaining Wall Height Average Retaining Wall Height (Retaining Wall Heights shown on the lowerside of the wall)	
~~~~	Proposed Driveway	
< <u> </u>	Zero Lot Line Boundary	
<u> </u>	1.8m High Timber Fence (Installed by Developer)	

Notes:

N

1. This note is an integral part of this plan. 2. Finished surface contours, depth of fill contours, retaining wall details and proposed services provided by Calibre on 17-12-2021. 3. Location of retaining walls are indicative only. Site conditions will dictate construction limits to the material, location, length & thickness of these walls. 4. This plan has been prepared under the current legislation for the purpose of presales and should not be used for any other purpose. This plan may not contain all services which affect the subject lot and is based on design information only. This plan should not be used for any detailed designs. 5. Compaction of fill to be completed in accordance with AS3798-2007 under Level 1 supervision. 6. This plan has been prepared by Wolter Consulting Group Pty Ltd, Cadastral Surveyor to satisfy Section 11 of the Land Sales Act QLD 1984 (as amended). RIVERBANK WOLTER consulting group 🖉 Planning 🗗 Urban Design 🌝 Landscape 💭 Environment ٨ Surveying HORIZONTAL MERIDIAN MGA لستنليتينا 2 0 4 LEVEL DATUM AHD. Scale 1:200 @A3 DATE DRAWN DRAWING NO. VERSION 23-02-2022 SB3594_2B-01-91 А

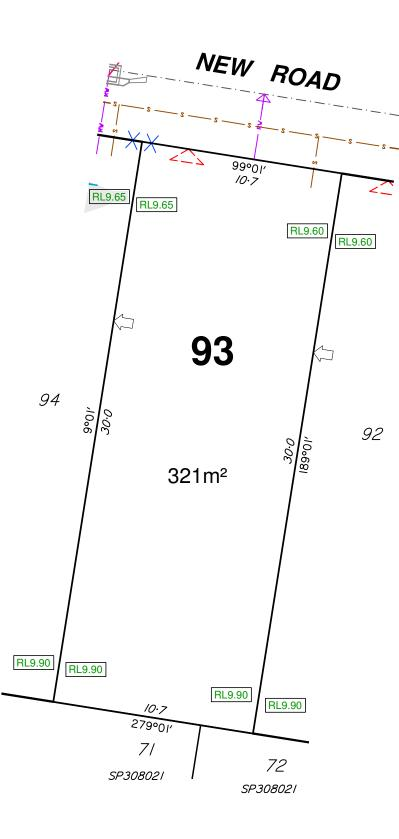


DISCL	OSURE PLAN	
For Proposed Lot 92 Riverbank - Stage 2B		
Currently Described RPD: Locality: Local Authority:	As Part of Lot 1028 on SP321913 Caboolture South Moreton Bay Regional	
Legend: — 46.0 — —	Finished Surface Contours (0.1m Interval)	
— — I.0 — — — —	Depth of Fill Contours (0.2m Interval)	
	Easement Boundary	
<u> </u>	Kerb Line	
	Edge of Pad	
ss	Sewer/Sewer Manhole	
	Stormwater/Stormwater Manhole	
	Stormwater Gully Trap	
RV RV	Roofwater/Roofwater Pit	
4	Kerb Adapter	
	Water/Water Fitting	
X	Water Meter	
	Area to be Filled	
RL57.32	Design Pad Level	
	Retaining Wall	
RW ARW	Retaining Wall Height Average Retaining Wall Height (Retaining Wall Heights shown on the lowerside of the wall)	
~~~~	Proposed Driveway	
$\langle \Box$	Zero Lot Line Boundary	
	1.8m High Timber Fence (Installed by Developer)	

#### Notes:

N

1. This note is an integral part of this plan. 2. Finished surface contours, depth of fill contours, retaining wall details and proposed services provided by Calibre on 17-12-2021. 3. Location of retaining walls are indicative only. Site conditions will dictate construction limits to the material, location, length & thickness of these walls. 4. This plan has been prepared under the current legislation for the purpose of presales and should not be used for any other purpose. This plan may not contain all services which affect the subject lot and is based on design information only. This plan should not be used for any detailed designs. 5. Compaction of fill to be completed in accordance with AS3798-2007 under Level 1 supervision. 6. This plan has been prepared by Wolter Consulting Group Pty Ltd, Cadastral Surveyor to satisfy Section 11 of the Land Sales Act QLD 1984 (as amended). RIVERBAN WOLTER consulting group 🖉 Planning 🗗 Urban Design 🌀 Landscape 💭 Environment ٨ Surveying HORIZONTAL MERIDIAN MGA لستنليتينا 2 0 4 LEVEL DATUM AHD. Scale 1:200 @A3 DATE DRAWN DRAWING NO. VERSION 23-02-2022 SB3594 2B-01-92 А

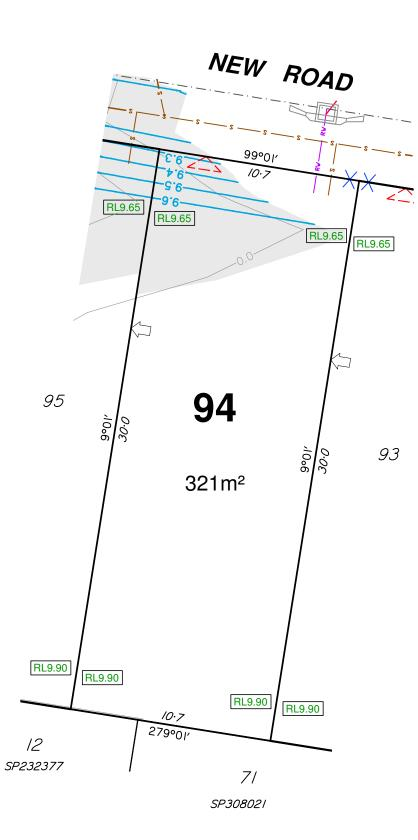


For Proposed Lot 93 Riverbank - Stage 2B    Currently Described As RPD:    Part of Lot 1028 on SP321913 Locality:    Locality:  Caboolture South Local Authority:    Moreton Bay Regional    Legend:    46.0  Finished Surface Contours (0.1m Interval)    Depth of Fill Contours (0.2m Interval)    Easement Boundary    Kerb Line    Edge of Pad    S  Sewer/Sewer Manhole    Stormwater Gully Trap    Rv  Nater Meter    V  Water Meter    Area to be Filled    RL57.32  Design Pad Level    Retaining Wall    RW  Retaining Wall Height (Retaining Wall Height Arw    RW  Retaining Wall Height (Pretaining Wall Height (Retaining Wall Height (Retaining Wall Height (Retaining Wall Height Shown on the lowerside of the wall)	DISCL	OSURE PLAN	
RPD:  Part of Lot 1028 on SP321913 Caboolture South Local Authority:    Locality:  Caboolture South Moreton Bay Regional    Legend:	•		
46.0  Finished Surface Contours (0.1m Interval)	RPD: Locality:	Part of Lot 1028 on SP321913 Caboolture South	
RL57.32  Design Pad Level    Retaining Wall  Retaining Wall    RW  Retaining Wall Height    ARW  Average Retaining Wall Height    (Retaining Wall Height of the	46.0 	Depth of Fill Contours (0.2m Interval) Easement Boundary Kerb Line Edge of Pad Sewer/Sewer Manhole Stormwater/Stormwater Manhole Stormwater Gully Trap Roofwater/Roofwater Pit Kerb Adapter Water/Water Fitting	
Zero Lot Line Boundary 	RL57.32 	Area to be Filled Design Pad Level Retaining Wall Retaining Wall Height Average Retaining Wall Height (Retaining Wall Height Average Retaining Wall Height (Retaining Wall Height shown on the lowerside of the wall) Proposed Driveway Zero Lot Line Boundary 1.8m High Timber Fence	

### Notes:

N

1. This note is an integral part of this plan. 2. Finished surface contours, depth of fill contours, retaining wall details and proposed services provided by Calibre on 17-12-2021. 3. Location of retaining walls are indicative only. Site conditions will dictate construction limits to the material, location, length & thickness of these walls. 4. This plan has been prepared under the current legislation for the purpose of presales and should not be used for any other purpose. This plan may not contain all services which affect the subject lot and is based on design information only. This plan should not be used for any detailed designs. 5. Compaction of fill to be completed in accordance with AS3798-2007 under Level 1 supervision. 6. This plan has been prepared by Wolter Consulting Group Pty Ltd, Cadastral Surveyor to satisfy Section 11 of the Land Sales Act QLD 1984 (as amended). RIVERBAI WOLTER consulting group 🖉 Planning 🗗 Urban Design 🌝 Landscape 💭 Environment ٨ Surveying HORIZONTAL MERIDIAN MGA لستنليتينا 2 0 4 LEVEL DATUM AHD. Scale 1:200 @A3 DATE DRAWN DRAWING NO. VERSION 23-02-2022 SB3594_2B-01-93 А

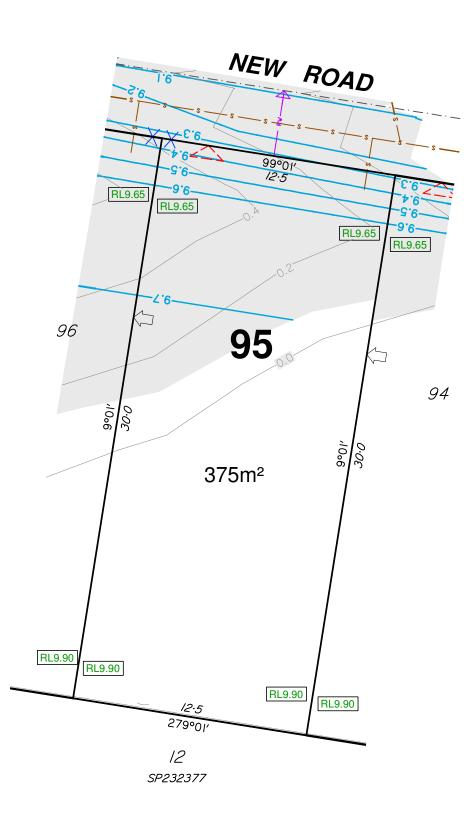




DISCL	OSURE PLAN	
For Proposed Lot 94 Riverbank - Stage 2B		
Currently Described / RPD: Locality: Local Authority:	As Part of Lot 1028 on SP321913 Caboolture South Moreton Bay Regional	
Legend: 46.0 	Stormwater Gully Trap	
Х	Water Meter Area to be Filled	
RL57.32	Design Pad Level	
	Retaining Wall	
RW ARW	Retaining Wall Height Average Retaining Wall Height (Retaining Wall Heights shown on the lowerside of the wall)	
5	Proposed Driveway	
Č –	Zero Lot Line Boundary	
	1.8m High Timber Fence (Installed by Developer)	

N

1. This note is an integral part of this plan. 2. Finished surface contours, depth of fill contours, retaining wall details and proposed services provided by Calibre on 17-12-2021. 3. Location of retaining walls are indicative only. Site conditions will dictate construction limits to the material, location, length & thickness of these walls. 4. This plan has been prepared under the current legislation for the purpose of presales and should not be used for any other purpose. This plan may not contain all services which affect the subject lot and is based on design information only. This plan should not be used for any detailed designs. 5. Compaction of fill to be completed in accordance with AS3798-2007 under Level 1 supervision. 6. This plan has been prepared by Wolter Consulting Group Pty Ltd, Cadastral Surveyor to satisfy Section 11 of the Land Sales Act QLD 1984 (as amended). RIVERBANK WOLTER consulting group 🖉 Planning 🗗 Urban Design 🌝 Landscape 💭 Environment ٨ Surveying HORIZONTAL MERIDIAN MGA لستنليتينا 2 0 4 LEVEL DATUM AHD. Scale 1:200 @A3 DATE DRAWN DRAWING NO. VERSION 23-02-2022 SB3594_2B-01-94 А

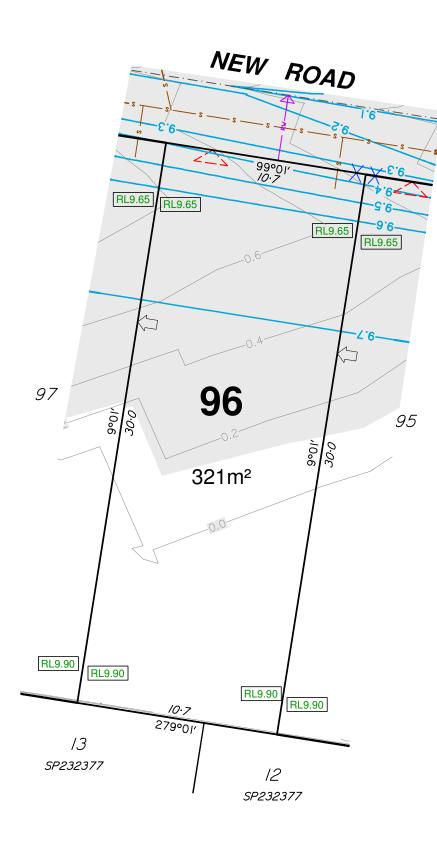


DISCL	OSURE PLAN
	oposed Lot 95 bank – Stage 2B
Currently Described / RPD: Locality: Local Authority:	As Part of Lot 1028 on SP321913 Caboolture South Moreton Bay Regional
Legend: 46.0 	Stormwater Gully Trap
RL57.32	Design Pad Level
RW ARW	Retaining Wall Retaining Wall Height Average Retaining Wall Height (Retaining Wall Heights shown on the lowerside of the wall)
~~~~	Proposed Driveway
$\langle \neg$	Zero Lot Line Boundary
	1.8m High Timber Fence (Installed by Developer)

Notes:

N

1. This note is an integral part of this plan. 2. Finished surface contours, depth of fill contours, retaining wall details and proposed services provided by Calibre on 17-12-2021. 3. Location of retaining walls are indicative only. Site conditions will dictate construction limits to the material, location, length & thickness of these walls. 4. This plan has been prepared under the current legislation for the purpose of presales and should not be used for any other purpose. This plan may not contain all services which affect the subject lot and is based on design information only. This plan should not be used for any detailed designs. 5. Compaction of fill to be completed in accordance with AS3798-2007 under Level 1 supervision. 6. This plan has been prepared by Wolter Consulting Group Pty Ltd, Cadastral Surveyor to satisfy Section 11 of the Land Sales Act QLD 1984 (as amended). RIVERBANK WOLTER consulting group 🖉 Planning 🗗 Urban Design 🌝 Landscape 💭 Environment ٨ Surveying HORIZONTAL MERIDIAN MGA لستنليتينا 2 0 4 LEVEL DATUM AHD. Scale 1:200 @A3 DATE DRAWN DRAWING NO. VERSION 23-02-2022 SB3594 2B-01-95 А

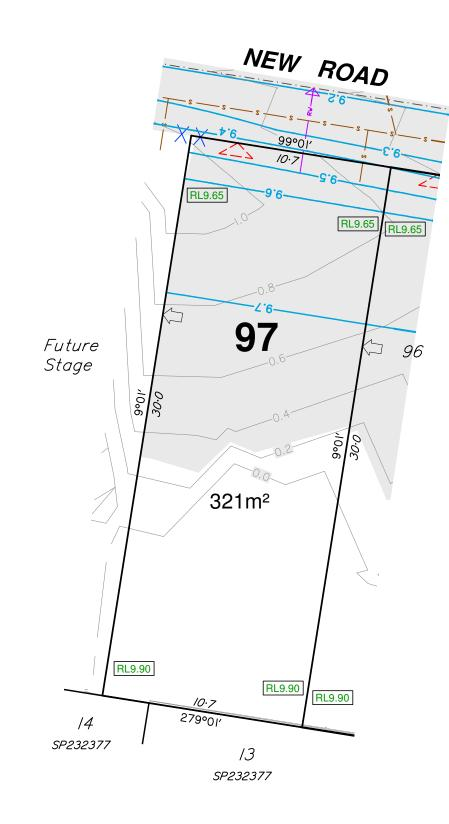


DISCL	OSURE PLAN
	oposed Lot 96 bank – Stage 2B
Currently Described RPD: Locality: Local Authority:	As Part of Lot 1028 on SP321913 Caboolture South Moreton Bay Regional
Legend: 	Finished Surface Contours (0.1m Interval)
—— I.0 — — — —	Depth of Fill Contours (0.2m Interval)
	Easement Boundary
· · · ·	Kerb Line
	Edge of Pad
ss	Sewer/Sewer Manhole
sw sw	Stormwater/Stormwater Manhole
	Stormwater Gully Trap
RV RV	Roofwater/Roofwater Pit
4	Kerb Adapter
vv	Water/Water Fitting
X	Water Meter
	Area to be Filled
RL57.32	Design Pad Level
	Retaining Wall
RW ARW	Retaining Wall Height Average Retaining Wall Height (Retaining Wall Heights shown on the lowerside of the wall)
~	Proposed Driveway
Č.	Zero Lot Line Boundary
	1.8m High Timber Fence (Installed by Developer)

Notes:

N

1. This note is an integral part of this plan. 2. Finished surface contours, depth of fill contours, retaining wall details and proposed services provided by Calibre on 17-12-2021. 3. Location of retaining walls are indicative only. Site conditions will dictate construction limits to the material, location, length & thickness of these walls. 4. This plan has been prepared under the current legislation for the purpose of presales and should not be used for any other purpose. This plan may not contain all services which affect the subject lot and is based on design information only. This plan should not be used for any detailed designs. 5. Compaction of fill to be completed in accordance with AS3798-2007 under Level 1 supervision. 6. This plan has been prepared by Wolter Consulting Group Pty Ltd, Cadastral Surveyor to satisfy Section 11 of the Land Sales Act QLD 1984 (as amended). RIVERBANK WOLTER consulting group 🖉 Planning 🗗 Urban Design 🌝 Landscape 💭 Environment ٨ Surveying HORIZONTAL MERIDIAN MGA لستنليتينا 2 0 4 LEVEL DATUM AHD. Scale 1:200 @A3 DATE DRAWN DRAWING NO. VERSION 23-02-2022 SB3594_2B-01-96 А

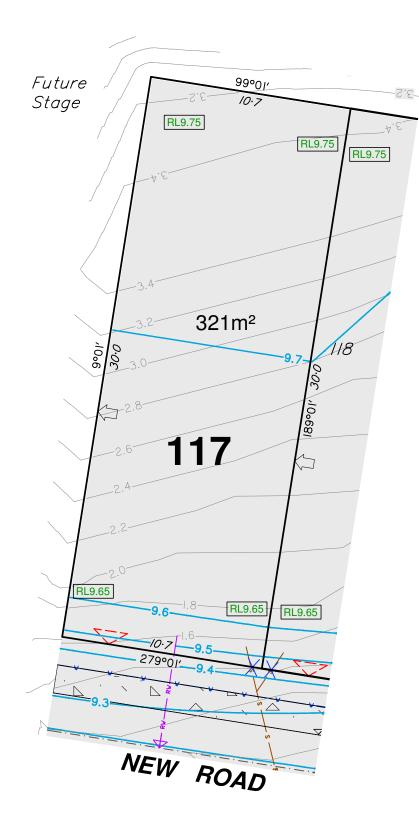




DISCL	OSURE PLAN
	oposed Lot 97 bank – Stage 2B
Currently Described RPD: Locality: Local Authority:	As Part of Lot 1028 on SP321913 Caboolture South Moreton Bay Regional
Legend: 46.0	Finished Surface Contours (0.1m Interval)
— — I.O — — — —	Depth of Fill Contours (0.2m Interval)
	Easement Boundary
	Kerb Line
	Edge of Pad
ss	Sewer/Sewer Manhole
sw swO	Stormwater/Stormwater Manhole
	Stormwater Gully Trap
RV RV	Roofwater/Roofwater Pit
4	Kerb Adapter
vv	Water/Water Fitting
X	Water Meter
	Area to be Filled
RL57.32	Design Pad Level
	Retaining Wall
RW ARW	Retaining Wall Height Average Retaining Wall Height (Retaining Wall Heights shown on the lowerside of the wall)
~~~~	Proposed Driveway
<	Zero Lot Line Boundary
	1.8m High Timber Fence (Installed by Developer)

N

1. This note is an integral part of this plan. 2. Finished surface contours, depth of fill contours, retaining wall details and proposed services provided by Calibre on 17-12-2021. 3. Location of retaining walls are indicative only. Site conditions will dictate construction limits to the material, location, length & thickness of these walls. 4. This plan has been prepared under the current legislation for the purpose of presales and should not be used for any other purpose. This plan may not contain all services which affect the subject lot and is based on design information only. This plan should not be used for any detailed designs. 5. Compaction of fill to be completed in accordance with AS3798-2007 under Level 1 supervision. 6. This plan has been prepared by Wolter Consulting Group Pty Ltd, Cadastral Surveyor to satisfy Section 11 of the Land Sales Act QLD 1984 (as amended). RIVERBANK WOLTER consulting group 🖉 Planning 🗗 Urban Design 🌝 Landscape 💭 Environment ٨ Surveying HORIZONTAL MERIDIAN MGA لستنليتينا 2 0 LEVEL DATUM AHD. Scale 1:200 @A3 DATE DRAWN DRAWING NO. VERSION 23-02-2022 SB3594_2B-01-97 А

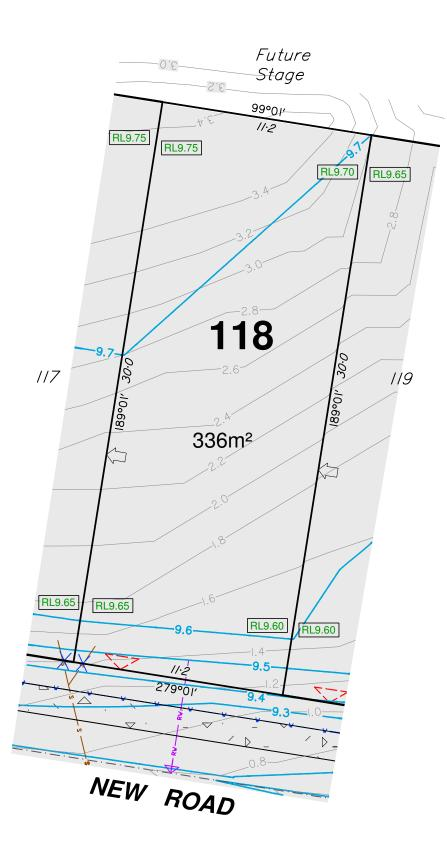


DISCL	OSURE PLAN
	oposed Lot 117 bank – Stage 2B
Currently Described A RPD: Locality: Local Authority:	As Part of Lot 1028 on SP321913 Caboolture South Moreton Bay Regional
Legend: 46.0	Finished Surface Contours (0.1m Interval)
— — I.0 — — — —	Depth of Fill Contours (0.2m Interval)
	Easement Boundary
	Kerb Line
	Edge of Pad
ss	Sewer/Sewer Manhole
sv svO	Stormwater/Stormwater Manhole
	Stormwater Gully Trap
RW RW	Roofwater/Roofwater Pit
4	Kerb Adapter
vv	Water/Water Fitting
X	Water Meter
	Area to be Filled
RL57.32	Design Pad Level
	Retaining Wall
RW ARW	Retaining Wall Height Average Retaining Wall Height (Retaining Wall Heights shown on the lowerside of the wall)
~~~~	Proposed Driveway
$\langle \Box$	Zero Lot Line Boundary
	1.8m High Timber Fence (Installed by Developer)

Notes:

N

1. This note is an integral part of this plan. 2. Finished surface contours, depth of fill contours, retaining wall details and proposed services provided by Calibre on 17-12-2021. 3. Location of retaining walls are indicative only. Site conditions will dictate construction limits to the material, location, length & thickness of these walls. 4. This plan has been prepared under the current legislation for the purpose of presales and should not be used for any other purpose. This plan may not contain all services which affect the subject lot and is based on design information only. This plan should not be used for any detailed designs. 5. Compaction of fill to be completed in accordance with AS3798-2007 under Level 1 supervision. 6. This plan has been prepared by Wolter Consulting Group Pty Ltd, Cadastral Surveyor to satisfy Section 11 of the Land Sales Act QLD 1984 (as amended). RIVERBANK WOLTER consulting group 🖉 Planning 🗗 Urban Design 🌝 Landscape 💭 Environment ٨ Surveying HORIZONTAL MERIDIAN MGA لستنليتينا 2 0 LEVEL DATUM AHD. Scale 1:200 @A3 DATE DRAWN DRAWING NO. VERSION 23-02-2022 SB3594 2B-01-117 А



PRELIMINARY

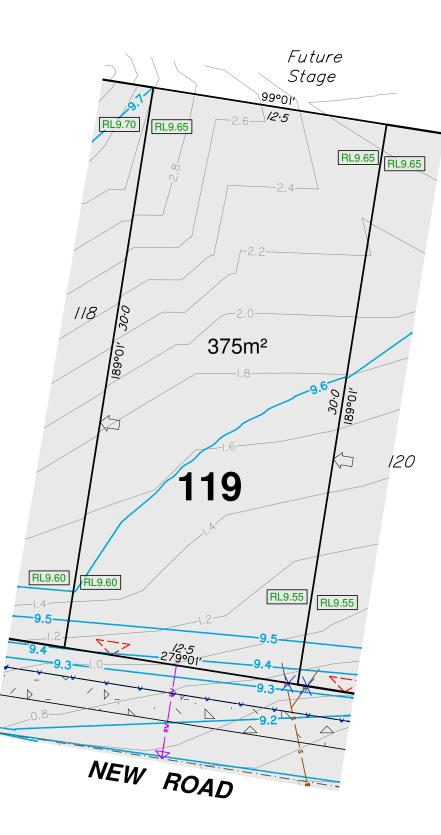
23-02-2022

DISCL	OSURE PLAN
	oposed Lot 118 bank – Stage 2B
Currently Described / RPD: Locality: Local Authority:	As Part of Lot 1028 on SP321913 Caboolture South Moreton Bay Regional
Legend: 46.0	Finished Surface Contours (0.1m Interval) Depth of Fill Contours (0.2m Interval)
1.0	•
	Easement Boundary
	Kerb Line
	Edge of Pad
z z	Sewer/Sewer Manhole
sv svO	Stormwater/Stormwater Manhole
	Stormwater Gully Trap
RV RV	Roofwater/Roofwater Pit
4	Kerb Adapter
vv	Water/Water Fitting
X	Water Meter
	Area to be Filled
RL57.32	Design Pad Level
	Retaining Wall
RW ARW	Retaining Wall Height Average Retaining Wall Height (Retaining Wall Heights shown on the lowerside of the wall)
~~~~	Proposed Driveway
Č.	Zero Lot Line Boundary
	1.8m High Timber Fence (Installed by Developer)

#### Notes:

N

1. This note is an integral part of this plan. 2. Finished surface contours, depth of fill contours, retaining wall details and proposed services provided by Calibre on 17-12-2021. 3. Location of retaining walls are indicative only. Site conditions will dictate construction limits to the material, location, length & thickness of these walls. 4. This plan has been prepared under the current legislation for the purpose of presales and should not be used for any other purpose. This plan may not contain all services which affect the subject lot and is based on design information only. This plan should not be used for any detailed designs. 5. Compaction of fill to be completed in accordance with AS3798-2007 under Level 1 supervision. 6. This plan has been prepared by Wolter Consulting Group Pty Ltd, Cadastral Surveyor to satisfy Section 11 of the Land Sales Act QLD 1984 (as amended). RIVERBANK WOLTER consulting group 🖉 Planning 🗗 Urban Design 🌝 Landscape 💭 Environment ٨ Surveying HORIZONTAL MERIDIAN MGA لستنليتينا 2 0 LEVEL DATUM AHD. Scale 1:200 @A3 DATE DRAWN DRAWING NO. VERSION 23-02-2022 SB3594 2B-01-118 А



PRELIMINARY

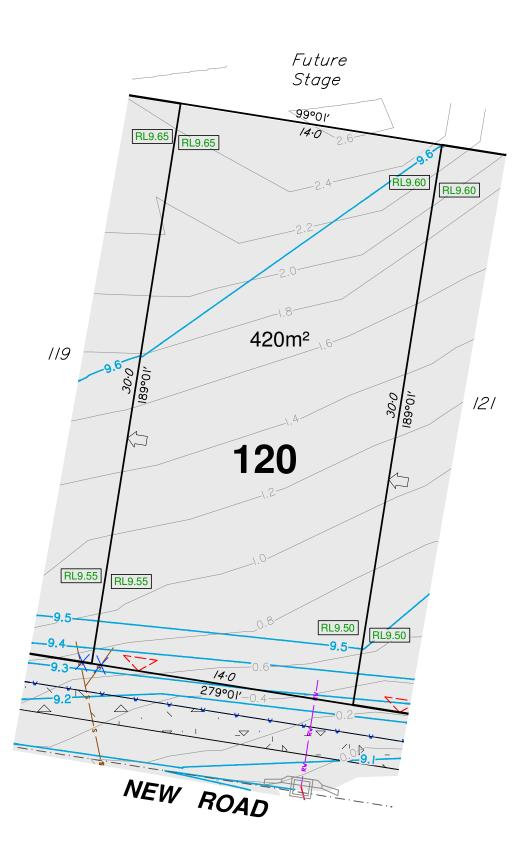
23-02-2022

DISCL	OSURE PLAN
	oposed Lot 119 bank – Stage 2B
Currently Described RPD: Locality: Local Authority:	As Part of Lot 1028 on SP321913 Caboolture South Moreton Bay Regional
Legend: 46.0	Finished Surface Contours (0.1m Interval)
—— I.0 — — — —	Depth of Fill Contours (0.2m Interval)
	Easement Boundary
· · · · ·	Kerb Line
	Edge of Pad
s s	Sewer/Sewer Manhole
sv	Stormwater/Stormwater Manhole
	Stormwater Gully Trap
RV RV	Roofwater/Roofwater Pit
4	Kerb Adapter
vv	Water/Water Fitting
X	Water Meter
	Area to be Filled
RL57.32	Design Pad Level
	Retaining Wall
RW ARW	Retaining Wall Height Average Retaining Wall Height (Retaining Wall Heights shown on the lowerside of the wall)
~~~~	Proposed Driveway
Č.	Zero Lot Line Boundary
N 	1.8m High Timber Fence (Installed by Developer)

Notes:

N

1. This note is an integral part of this plan. 2. Finished surface contours, depth of fill contours, retaining wall details and proposed services provided by Calibre on 17-12-2021. 3. Location of retaining walls are indicative only. Site conditions will dictate construction limits to the material, location, length & thickness of these walls. 4. This plan has been prepared under the current legislation for the purpose of presales and should not be used for any other purpose. This plan may not contain all services which affect the subject lot and is based on design information only. This plan should not be used for any detailed designs. 5. Compaction of fill to be completed in accordance with AS3798-2007 under Level 1 supervision. 6. This plan has been prepared by Wolter Consulting Group Pty Ltd, Cadastral Surveyor to satisfy Section 11 of the Land Sales Act QLD 1984 (as amended). RIVERBANK WOLTER consulting group 🖉 Planning 🗗 Urban Design 🌝 Landscape 💭 Environment ٨ Surveying HORIZONTAL MERIDIAN MGA لستنليتينا 2 0 LEVEL DATUM AHD. Scale 1:200 @A3 DATE DRAWN DRAWING NO. VERSION 23-02-2022 SB3594 2B-01-119 А

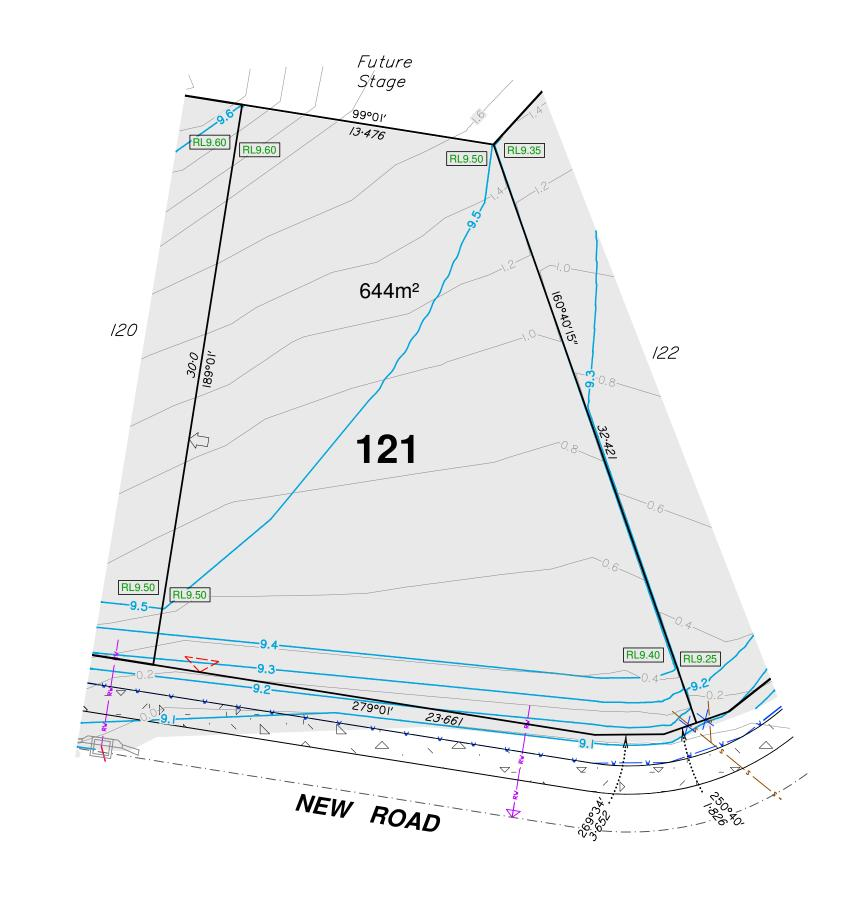


DISCL	OSURE PLAN
	oposed Lot 120 bank – Stage 2B
Currently Described / RPD: Locality: Local Authority:	As Part of Lot 1028 on SP321913 Caboolture South Moreton Bay Regional
Legend: 46.0 	Finished Surface Contours (0.1m Interval) Depth of Fill Contours (0.2m Interval) Easement Boundary Kerb Line Edge of Pad Sewer/Sewer Manhole Stormwater/Stormwater Manhole Stormwater Gully Trap
	Roofwater/Roofwater Pit Kerb Adapter
vv	Water/Water Fitting Water Meter
	Area to be Filled
RL57.32	Design Pad Level
	Retaining Wall
RW ARW	Retaining Wall Height Average Retaining Wall Height (Retaining Wall Heights shown on the lowerside of the wall)
~~~~	Proposed Driveway
$\langle \neg$	Zero Lot Line Boundary
	1.8m High Timber Fence (Installed by Developer)

## Notes:

N

1. This note is an integral part of this plan. 2. Finished surface contours, depth of fill contours, retaining wall details and proposed services provided by Calibre on 17-12-2021. 3. Location of retaining walls are indicative only. Site conditions will dictate construction limits to the material, location, length & thickness of these walls. 4. This plan has been prepared under the current legislation for the purpose of presales and should not be used for any other purpose. This plan may not contain all services which affect the subject lot and is based on design information only. This plan should not be used for any detailed designs. 5. Compaction of fill to be completed in accordance with AS3798-2007 under Level 1 supervision. 6. This plan has been prepared by Wolter Consulting Group Pty Ltd, Cadastral Surveyor to satisfy Section 11 of the Land Sales Act QLD 1984 (as amended). RIVERBANK WOLTER consulting group 🖉 Planning 🗗 Urban Design 🌀 Landscape 💭 Environment ٨ Surveying HORIZONTAL MERIDIAN MGA لستنليتينا 2 0 LEVEL DATUM AHD. Scale 1:200 @A3 DATE DRAWN DRAWING NO. VERSION 23-02-2022 SB3594 2B-01-120 А

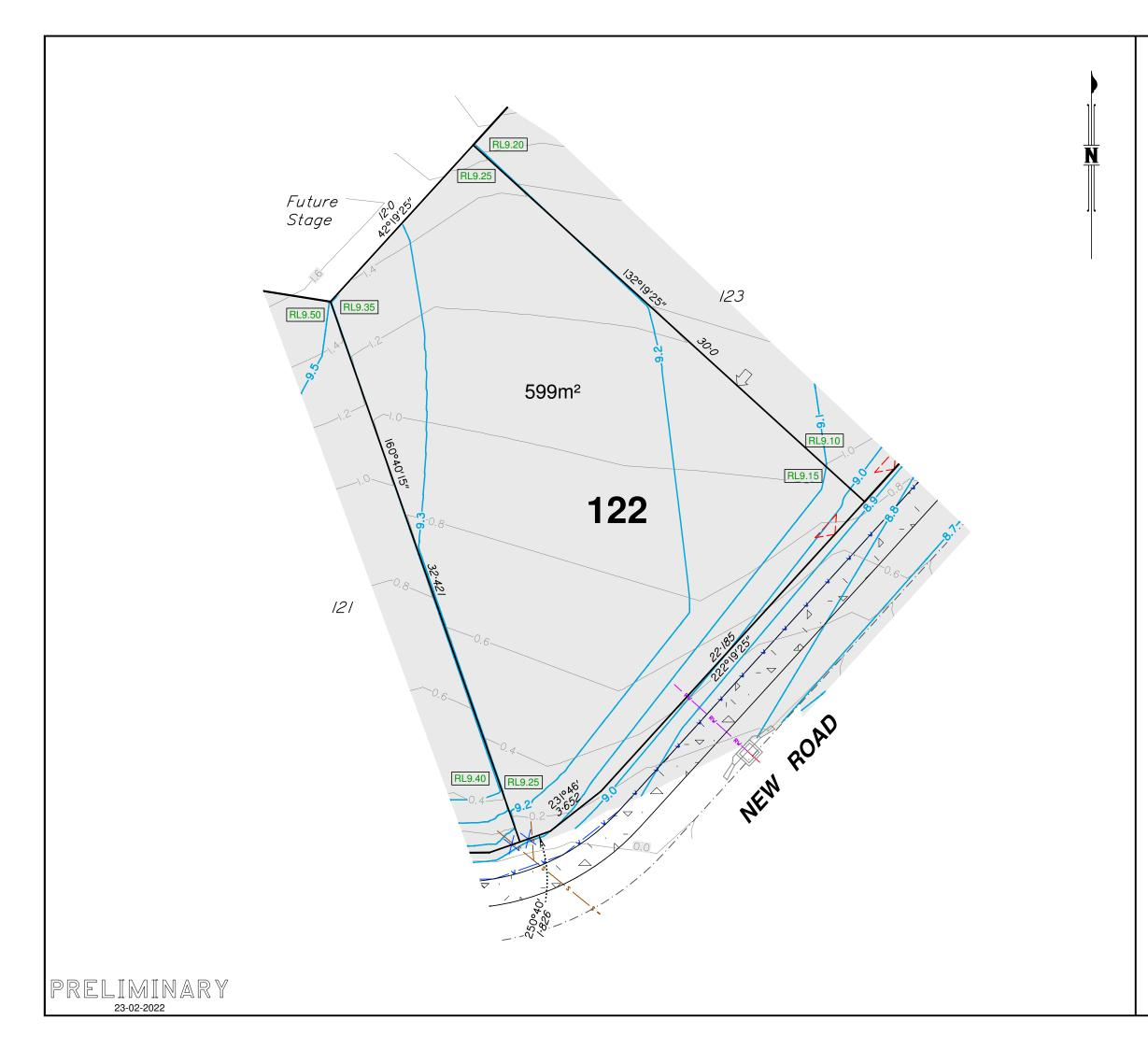


DISCL	OSURE PLAN
	oposed Lot 121 bank – Stage 2B
Currently Described A RPD: Locality: Local Authority:	As Part of Lot 1028 on SP321913 Caboolture South Moreton Bay Regional
Legend: — 46.0 ——	Finished Surface Contours (0.1m Interval)
— — I.O — — — —	Depth of Fill Contours (0.2m Interval)
	Easement Boundary
· · · ·	Kerb Line
	Edge of Pad
ss	Sewer/Sewer Manhole
sv svO	Stormwater/Stormwater Manhole
	Stormwater Gully Trap
RV RV	Roofwater/Roofwater Pit
4	Kerb Adapter
vv	Water/Water Fitting
X	Water Meter
	Area to be Filled
RL57.32	Design Pad Level
	Retaining Wall
RW ARW	Retaining Wall Height Average Retaining Wall Height (Retaining Wall Heights shown on the lowerside of the wall)
~~~~	Proposed Driveway
Č.	Zero Lot Line Boundary
	1.8m High Timber Fence (Installed by Developer)

Notes:

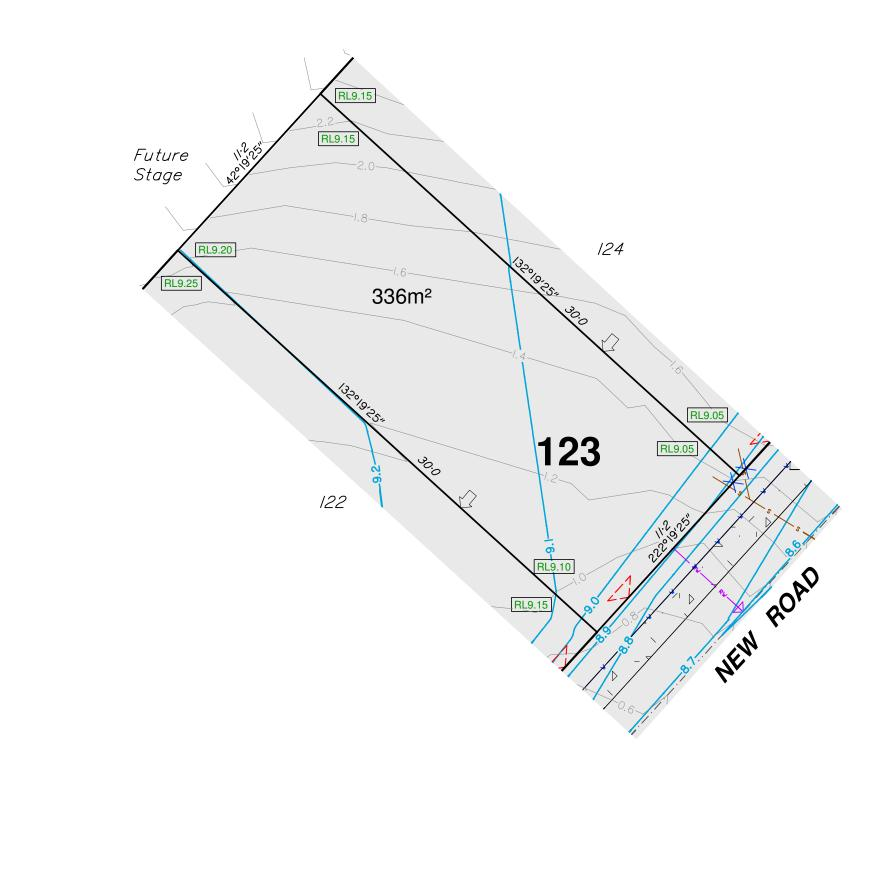
N

1. This note is an integral part of this plan. 2. Finished surface contours, depth of fill contours, retaining wall details and proposed services provided by Calibre on 17-12-2021. 3. Location of retaining walls are indicative only. Site conditions will dictate construction limits to the material, location, length & thickness of these walls. 4. This plan has been prepared under the current legislation for the purpose of presales and should not be used for any other purpose. This plan may not contain all services which affect the subject lot and is based on design information only. This plan should not be used for any detailed designs. 5. Compaction of fill to be completed in accordance with AS3798-2007 under Level 1 supervision. This plan has been prepared by Wolter Consulting Group Pty Ltd, Cadastral Surveyor to satisfy Section 11 of the Land Sales Act QLD 1984 (as amended). RIVERBANK WOLTER consulting group 🖉 Planning 🗗 Urban Design 🌀 Landscape 💭 Environment ٨ Surveying HORIZONTAL MERIDIAN MGA لستنليتينا 2 0 LEVEL DATUM AHD. Scale 1:200 @A3 VERSION DATE DRAWN DRAWING NO. 23-02-2022 SB3594 2B-01-121 А



DISCL	OSURE PLAN
	oposed Lot 122 bank – Stage 2B
Currently Described RPD: Locality: Local Authority:	As Part of Lot 1028 on SP321913 Caboolture South Moreton Bay Regional
Legend:	
— 46.0 ——	Finished Surface Contours (0.1m Interval)
—— I.0 — — — —	Depth of Fill Contours (0.2m Interval)
	Easement Boundary
· ·	Kerb Line
	Edge of Pad
z z	Sewer/Sewer Manhole
sv	Stormwater/Stormwater Manhole
	Stormwater Gully Trap
RW RW	Roofwater/Roofwater Pit
4	Kerb Adapter
vv	Water/Water Fitting
X	Water Meter
	Area to be Filled
RL57.32	Design Pad Level
	Retaining Wall
RW ARW	Retaining Wall Height Average Retaining Wall Height (Retaining Wall Heights shown on the lowerside of the wall)
~~~~	Proposed Driveway
, C	Zero Lot Line Boundary
	1.8m High Timber Fence (Installed by Developer)

1. This note is an integral part of this plan. 2. Finished surface contours, depth of fill contours, retaining wall details and proposed services provided by Calibre on 17-12-2021. 3. Location of retaining walls are indicative only. Site conditions will dictate construction limits to the material, location, length & thickness of these walls. 4. This plan has been prepared under the current legislation for the purpose of presales and should not be used for any other purpose. This plan may not contain all services which affect the subject lot and is based on design information only. This plan should not be used for any detailed designs. 5. Compaction of fill to be completed in accordance with AS3798-2007 under Level 1 supervision. 6. This plan has been prepared by Wolter Consulting Group Pty Ltd, Cadastral Surveyor to satisfy Section 11 of the Land Sales Act QLD 1984 (as amended). RIVERBANK WOLTER consulting group 🖉 Planning 🗗 Urban Design 🌀 Landscape 💭 Environment ٨ Surveying HORIZONTAL MERIDIAN MGA لستنليتينا 2 0 LEVEL DATUM AHD. Scale 1:200 @A3 VERSION DATE DRAWN DRAWING NO. 23-02-2022 SB3594 2B-01-122 А

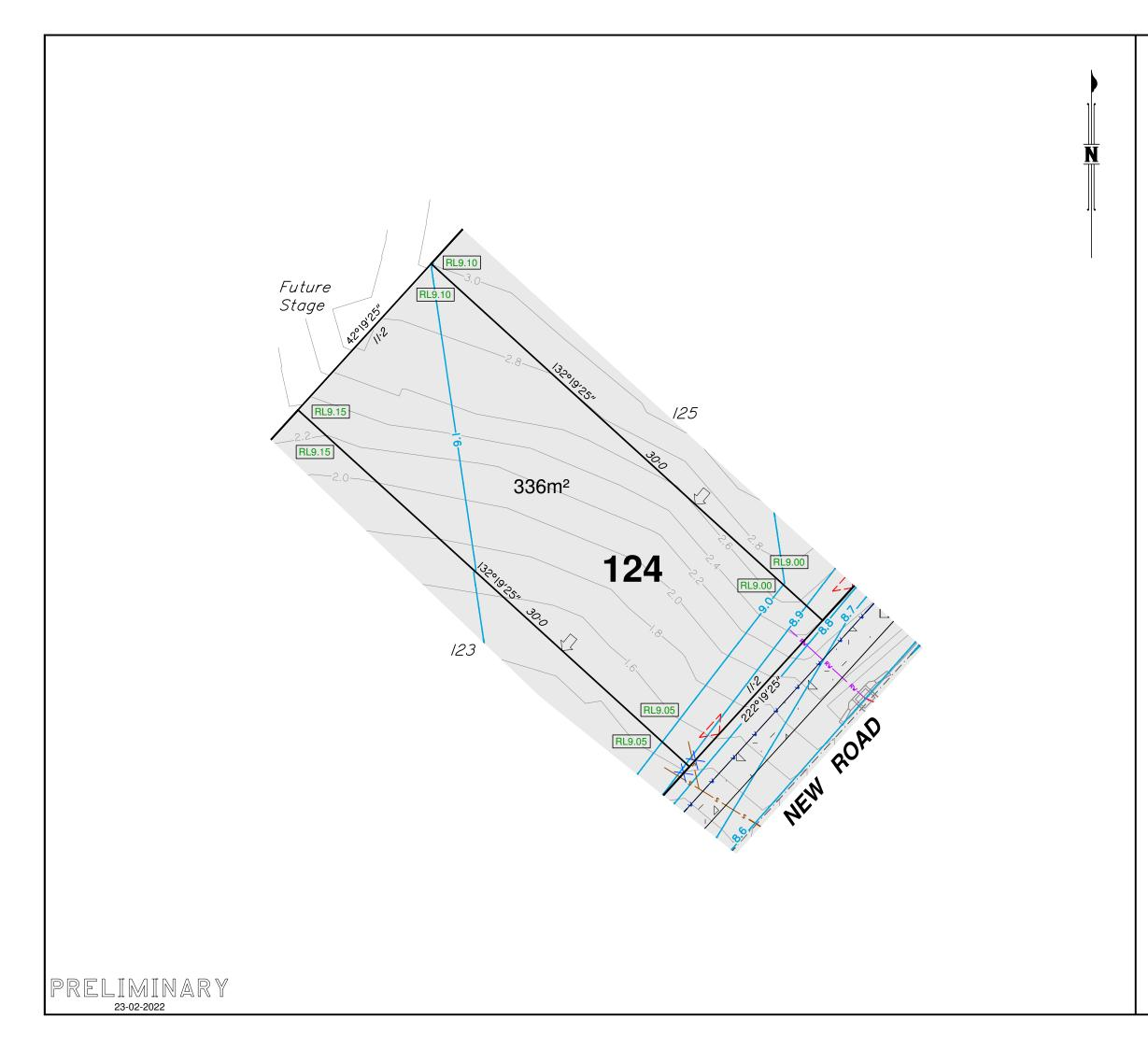


DISCL	OSURE PLAN
	oposed Lot 123 bank – Stage 2B
Currently Described , RPD: Locality: Local Authority:	As Part of Lot 1028 on SP321913 Caboolture South Moreton Bay Regional
Legend:	
— 46.0 ——	Finished Surface Contours (0.1m Interval)
— — I.0 — — —	Depth of Fill Contours (0.2m Interval)
	Easement Boundary
· · · ·	Kerb Line
	Edge of Pad
ss	Sewer/Sewer Manhole
sv	Stormwater/Stormwater Manhole
	Stormwater Gully Trap
RW RW	Roofwater/Roofwater Pit
4	Kerb Adapter
vv	Water/Water Fitting
X	Water Meter
	Area to be Filled
RL57.32	Design Pad Level
	Retaining Wall
RW ARW	Retaining Wall Height Average Retaining Wall Height (Retaining Wall Heights shown on the lowerside of the wall)
~~~~	Proposed Driveway
, C	Zero Lot Line Boundary
	1.8m High Timber Fence (Installed by Developer)

Notes:

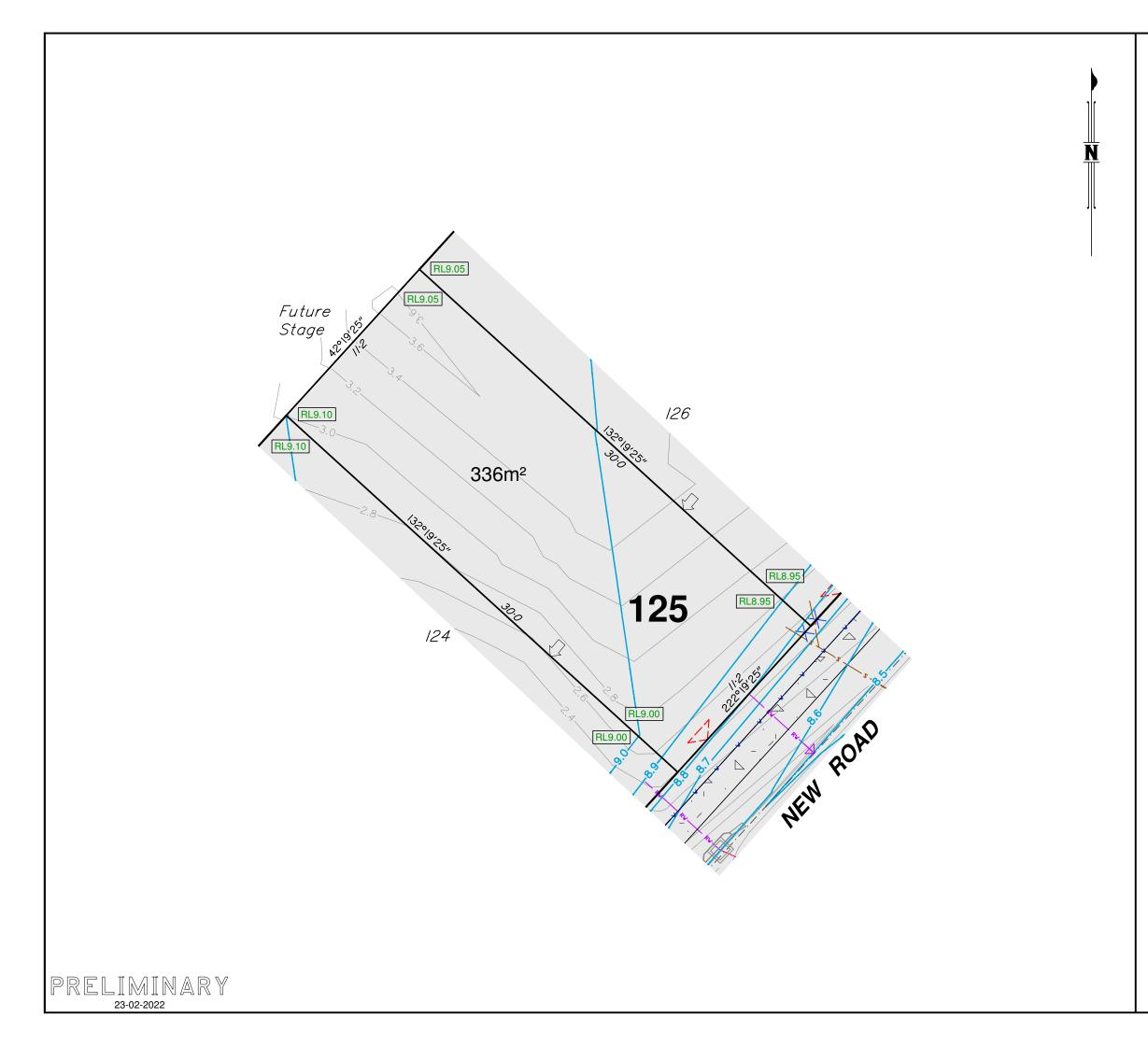
N

1. This note is an integral part of this plan. 2. Finished surface contours, depth of fill contours, retaining wall details and proposed services provided by Calibre on 17-12-2021. 3. Location of retaining walls are indicative only. Site conditions will dictate construction limits to the material, location, length & thickness of these walls. 4. This plan has been prepared under the current legislation for the purpose of presales and should not be used for any other purpose. This plan may not contain all services which affect the subject lot and is based on design information only. This plan should not be used for any detailed designs. 5. Compaction of fill to be completed in accordance with AS3798-2007 under Level 1 supervision. 6. This plan has been prepared by Wolter Consulting Group Pty Ltd, Cadastral Surveyor to satisfy Section 11 of the Land Sales Act QLD 1984 (as amended). RIVERBANK WOLTER consulting group 🖉 Planning 🗗 Urban Design 🌝 Landscape 💭 Environment ٨ Surveying HORIZONTAL MERIDIAN MGA لستنليتينا 2 0 LEVEL DATUM AHD. Scale 1:200 @A3 DATE DRAWN DRAWING NO. VERSION 23-02-2022 SB3594 2B-01-123 А



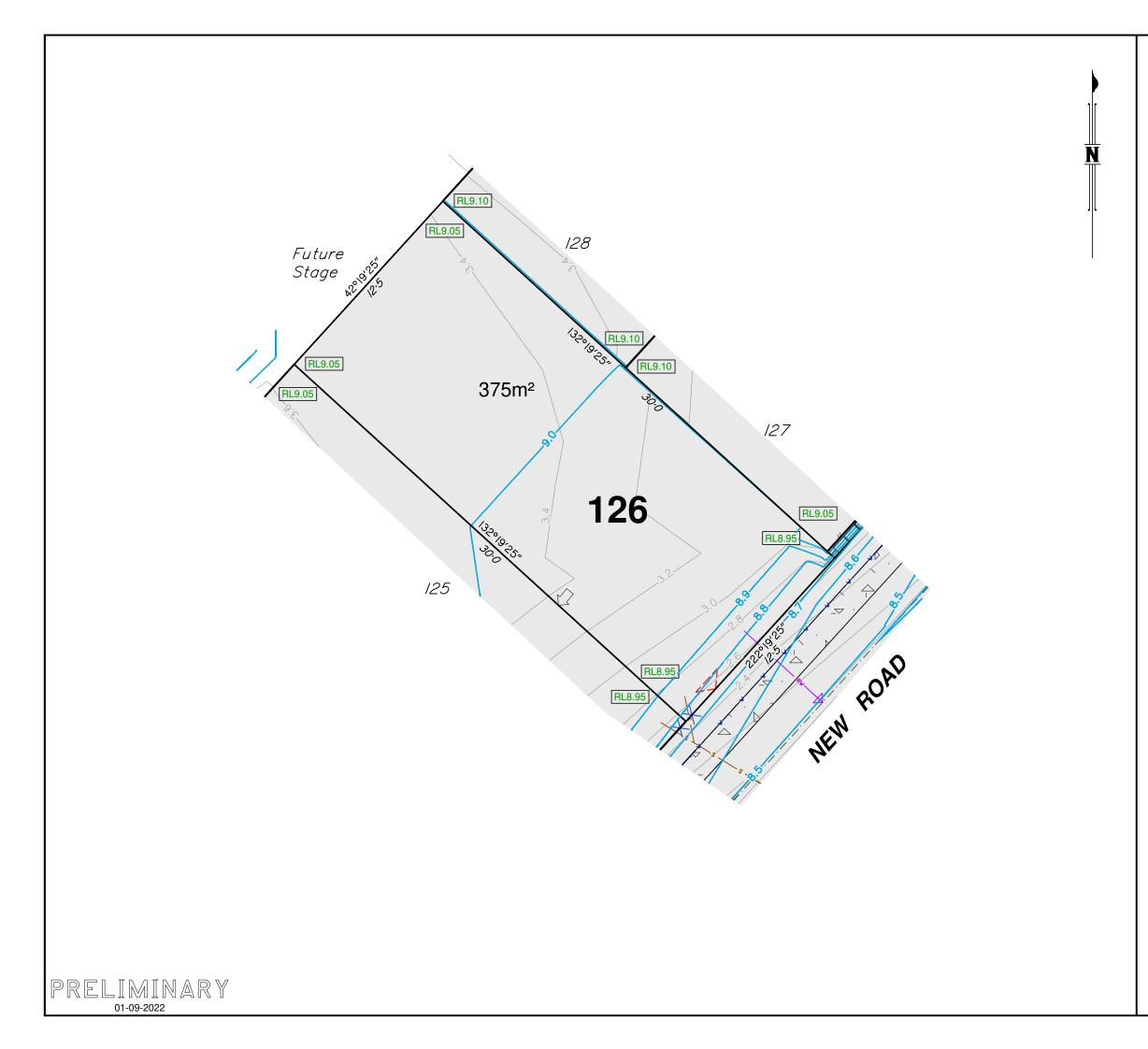
DISCL	OSURE PLAN
	oposed Lot 124 bank – Stage 2B
Currently Described , RPD: Locality: Local Authority:	As Part of Lot 1028 on SP321913 Caboolture South Moreton Bay Regional
Legend: 	Finished Surface Contours (0.1m Interval) Depth of Fill Contours (0.2m Interval)
	Easement Boundary Kerb Line
s s	Edge of Pad Sewer/Sewer Manhole
	Stormwater Gully Trap
	Roofwater/Roofwater Pit
4	Kerb Adapter
vv	Water/Water Fitting
X	Water Meter
	Area to be Filled
RL57.32	Design Pad Level
	Retaining Wall
RW ARW	Retaining Wall Height Average Retaining Wall Height (Retaining Wall Heights shown on the lowerside of the wall)
~~~~	Proposed Driveway
$\langle \neg$	Zero Lot Line Boundary
	1.8m High Timber Fence (Installed by Developer)

1. This note is an integral part of this plan. 2. Finished surface contours, depth of fill contours, retaining wall details and proposed services provided by Calibre on 17-12-2021. 3. Location of retaining walls are indicative only. Site conditions will dictate construction limits to the material, location, length & thickness of these walls. 4. This plan has been prepared under the current legislation for the purpose of presales and should not be used for any other purpose. This plan may not contain all services which affect the subject lot and is based on design information only. This plan should not be used for any detailed designs. 5. Compaction of fill to be completed in accordance with AS3798-2007 under Level 1 supervision. 6. This plan has been prepared by Wolter Consulting Group Pty Ltd, Cadastral Surveyor to satisfy Section 11 of the Land Sales Act QLD 1984 (as amended). RIVERBANK WOLTER consulting group 🖉 Planning 🗗 Urban Design 🌀 Landscape 💭 Environment ٨ Surveying HORIZONTAL MERIDIAN MGA لستنليتينا 2 0 LEVEL DATUM AHD. Scale 1:200 @A3 DATE DRAWN DRAWING NO. VERSION 23-02-2022 SB3594 2B-01-124 А



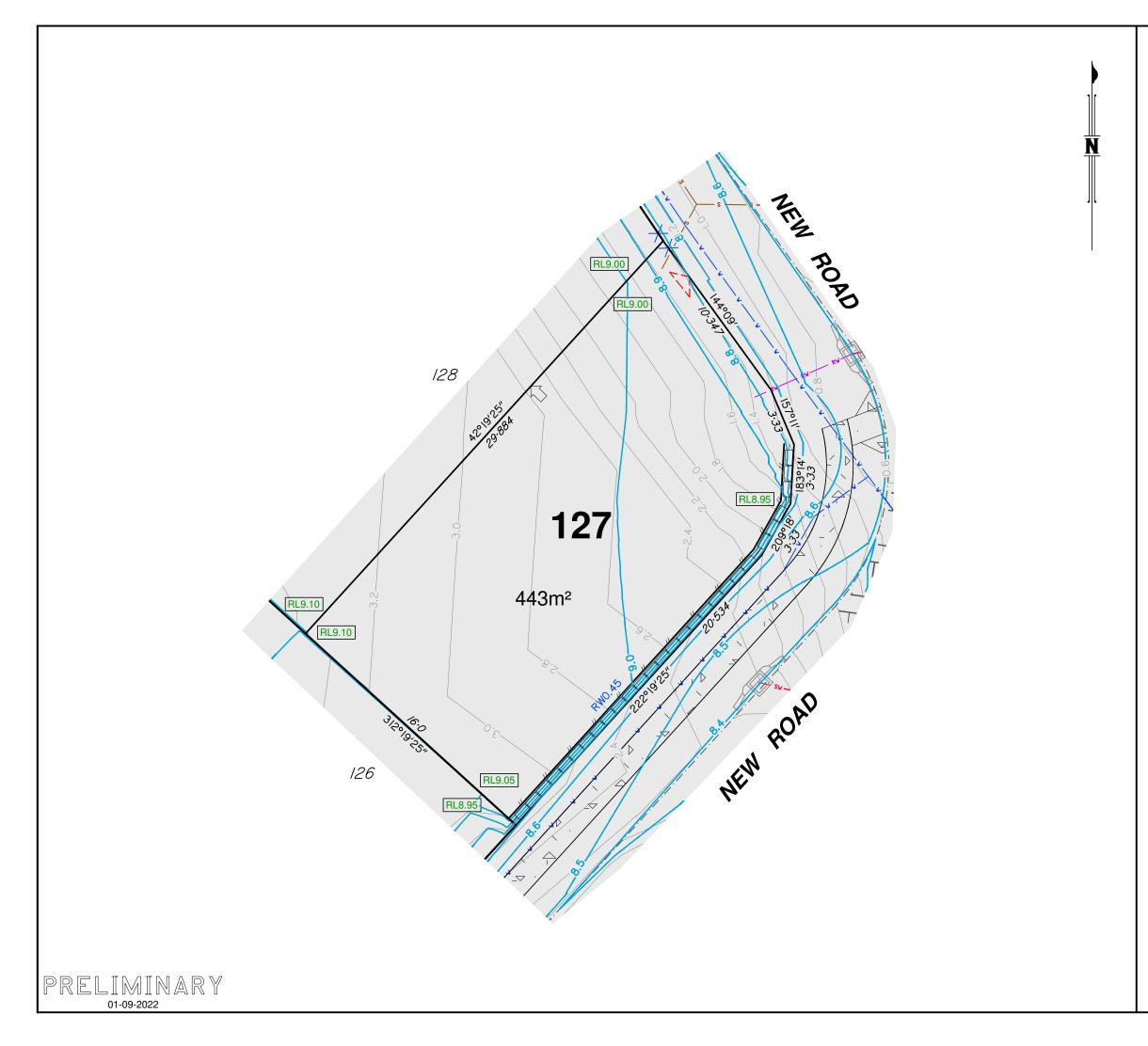
DISCL	OSURE PLAN
	oposed Lot 125 bank – Stage 2B
Currently Described A RPD: Locality: Local Authority:	As Part of Lot 1028 on SP321913 Caboolture South Moreton Bay Regional
Legend: - 46.0 - 1.0                                                                                                                                                                                                                                                                                           	Finished Surface Contours (0.1m Interval) Depth of Fill Contours (0.2m Interval) Easement Boundary Kerb Line Edge of Pad Sewer/Sewer Manhole Stormwater/Stormwater Manhole Stormwater Gully Trap Roofwater/Roofwater Pit Kerb Adapter Water/Water Fitting
X	Water Meter Area to be Filled
RL57.32	Design Pad Level
	Retaining Wall
RW ARW	Retaining Wall Height Average Retaining Wall Height (Retaining Wall Heights shown on the lowerside of the wall)
~~~~	Proposed Driveway
$\langle \neg$	Zero Lot Line Boundary
	1.8m High Timber Fence (Installed by Developer)

1. This note is an integral part of this plan. 2. Finished surface contours, depth of fill contours, retaining wall details and proposed services provided by Calibre on 17-12-2021. 3. Location of retaining walls are indicative only. Site conditions will dictate construction limits to the material, location, length & thickness of these walls. 4. This plan has been prepared under the current legislation for the purpose of presales and should not be used for any other purpose. This plan may not contain all services which affect the subject lot and is based on design information only. This plan should not be used for any detailed designs. 5. Compaction of fill to be completed in accordance with AS3798-2007 under Level 1 supervision. 6. This plan has been prepared by Wolter Consulting Group Pty Ltd, Cadastral Surveyor to satisfy Section 11 of the Land Sales Act QLD 1984 (as amended). RIVERBANK WOLTER consulting group 🖉 Planning 🗗 Urban Design 🌀 Landscape 💭 Environment ٨ Surveying HORIZONTAL MERIDIAN MGA لستنليتينا 2 0 LEVEL DATUM AHD. Scale 1:200 @A3 DATE DRAWN DRAWING NO. VERSION 23-02-2022 SB3594 2B-01-125 А



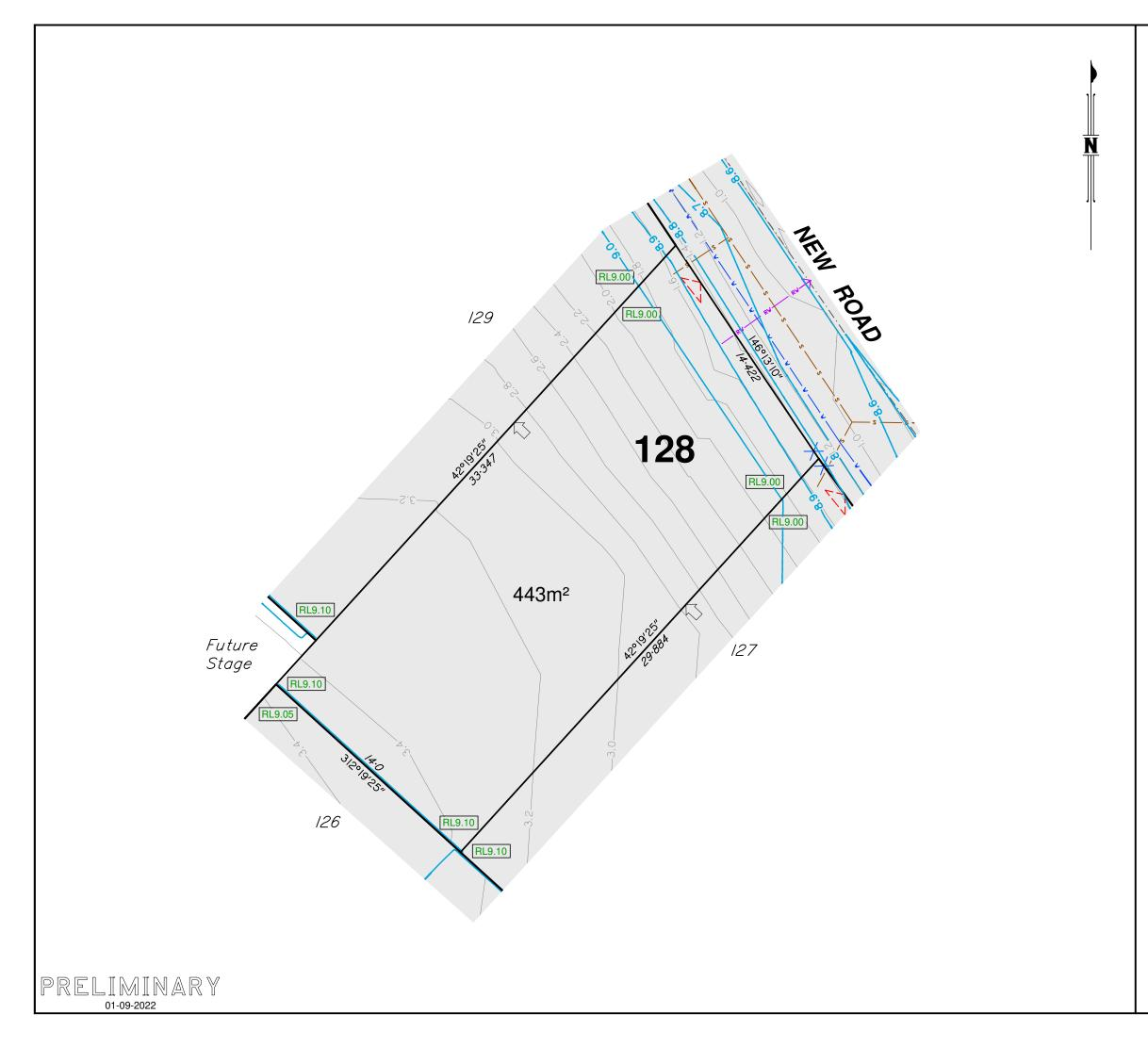
DISCL	OSURE PLAN	
For Proposed Lot 126 Riverbank - Stage 2B		
Currently Described RPD: Locality: Local Authority:	As Part of Lot 1028 on SP321913 Caboolture South Moreton Bay Regional	
Legend:		
— 46.0 ——	Finished Surface Contours (0.1m Interval)	
— — I.O — — — —	Depth of Fill Contours (0.2m Interval)	
	Easement Boundary	
<u> </u>	Kerb Line	
	Edge of Pad	
ss	Sewer/Sewer Manhole	
sv	Stormwater/Stormwater Manhole	
	Stormwater Gully Trap	
RW RW	Roofwater/Roofwater Pit	
4	Kerb Adapter	
vv	Water/Water Fitting	
X	Water Meter	
	Area to be Filled	
RL57.32	Design Pad Level	
	Retaining Wall	
RW ARW	Retaining Wall Height Average Retaining Wall Height (Retaining Wall Heights shown on the lowerside of the wall)	
~~~~	Proposed Driveway	
,	Zero Lot Line Boundary	
	1.8m High Timber Fence (Installed by Developer)	

1. This note is an integral part of this plan. 2. Finished surface contours, depth of fill contours, retaining wall details and proposed services provided by Calibre on 17-12-2021. 3. Location of retaining walls are indicative only. Site conditions will dictate construction limits to the material, location, length & thickness of these walls. 4. This plan has been prepared under the current legislation for the purpose of presales and should not be used for any other purpose. This plan may not contain all services which affect the subject lot and is based on design information only. This plan should not be used for any detailed designs. 5. Compaction of fill to be completed in accordance with AS3798-2007 under Level 1 supervision. 6. This plan has been prepared by Wolter Consulting Group Pty Ltd, Cadastral Surveyor to satisfy Section 11 of the Land Sales Act QLD 1984 (as amended). RIVERBANK WOLTER consulting group 🖉 Planning 🗗 Urban Design 🌝 Landscape 💭 Environment ٨ Surveying HORIZONTAL MERIDIAN MGA لستنليتينا 2 0 LEVEL DATUM AHD. Scale 1:200 @A3 DATE DRAWN DRAWING NO. VERSION 01-09-2022 SB3594 2B-01-126 В



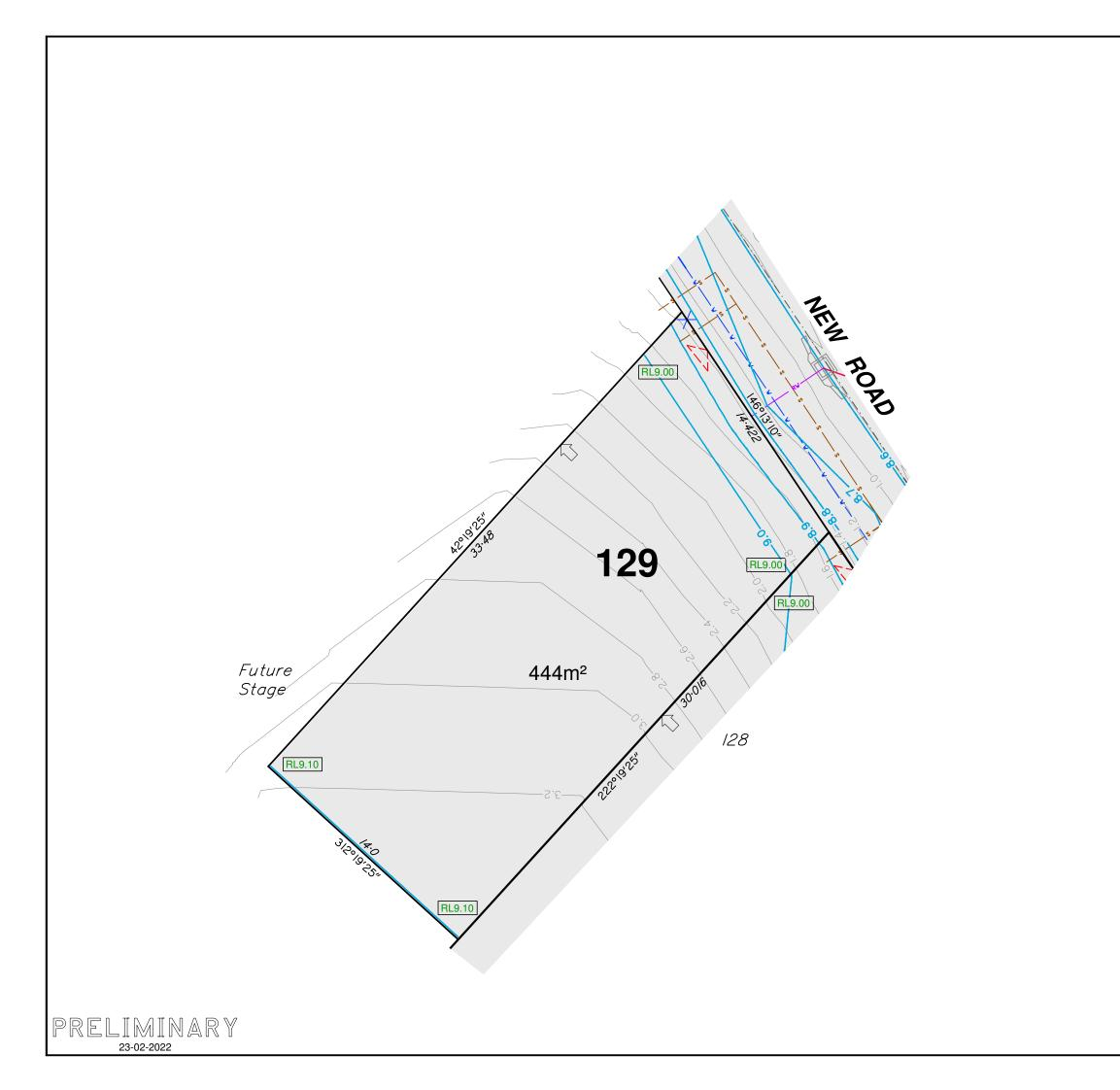
DISCL	OSURE PLAN	
For Proposed Lot 127 Riverbank - Stage 2B		
Currently Described RPD: Locality: Local Authority:		
Legend: 46.0	Finished Surface Contours (0.1m Interval)	
	Depth of Fill Contours (0.2m Interval)	
	Easement Boundary	
· · · ·	Kerb Line	
	Edge of Pad	
ss	Sewer/Sewer Manhole	
	Stormwater/Stormwater Manhole	
	Stormwater Gully Trap	
RV RV	Roofwater/Roofwater Pit	
4	Kerb Adapter	
vv(	Water/Water Fitting	
Х	Water Meter	
	Area to be Filled	
RL57.32	Design Pad Level	
	Retaining Wall	
RW ARW	Retaining Wall Height Average Retaining Wall Height (Retaining Wall Heights shown on the lowerside of the wall)	
~~~~	Proposed Driveway	
$\langle \neg$	Zero Lot Line Boundary	
	1.8m High Timber Fence (Installed by Developer)	

1. This note is an integral part of this plan. 2. Finished surface contours, depth of fill contours, retaining wall details and proposed services provided by Calibre on 17-12-2021. 3. Location of retaining walls are indicative only. Site conditions will dictate construction limits to the material, location, length & thickness of these walls. 4. This plan has been prepared under the current legislation for the purpose of presales and should not be used for any other purpose. This plan may not contain all services which affect the subject lot and is based on design information only. This plan should not be used for any detailed designs. 5. Compaction of fill to be completed in accordance with AS3798-2007 under Level 1 supervision. 6. This plan has been prepared by Wolter Consulting Group Pty Ltd, Cadastral Surveyor to satisfy Section 11 of the Land Sales Act QLD 1984 (as amended). RIVERBANK WOLTER consulting group 🖉 Planning 🗗 Urban Design 🌀 Landscape 💭 Environment ٨ Surveying HORIZONTAL MERIDIAN MGA لستنليتينا 0 2 LEVEL DATUM AHD. Scale 1:200 @A3 VERSION DATE DRAWN DRAWING NO. 01-09-2022 SB3594 2B-01-127 В



DISCL	OSURE PLAN	
For Proposed Lot 128 Riverbank – Stage 2B		
Currently Described RPD: Locality: Local Authority:	As Part of Lot 1028 on SP321913 Caboolture South Moreton Bay Regional	
Legend:		
— 46.0 ——	Finished Surface Contours (0.1m Interval)	
—— I.0 — — — —	Depth of Fill Contours (0.2m Interval)	
	Easement Boundary	
· ·	Kerb Line	
	Edge of Pad	
z z	Sewer/Sewer Manhole	
sv	Stormwater/Stormwater Manhole	
	Stormwater Gully Trap	
RW RW	Roofwater/Roofwater Pit	
4	Kerb Adapter	
vv	Water/Water Fitting	
X	Water Meter	
	Area to be Filled	
RL57.32	Design Pad Level	
	Retaining Wall	
RW ARW	Retaining Wall Height Average Retaining Wall Height (Retaining Wall Heights shown on the lowerside of the wall)	
~~~~	Proposed Driveway	
, C	Zero Lot Line Boundary	
	1.8m High Timber Fence (Installed by Developer)	

1. This note is an integral part of this plan. 2. Finished surface contours, depth of fill contours, retaining wall details and proposed services provided by Calibre on 17-12-2021. 3. Location of retaining walls are indicative only. Site conditions will dictate construction limits to the material, location, length & thickness of these walls. 4. This plan has been prepared under the current legislation for the purpose of presales and should not be used for any other purpose. This plan may not contain all services which affect the subject lot and is based on design information only. This plan should not be used for any detailed designs. 5. Compaction of fill to be completed in accordance with AS3798-2007 under Level 1 supervision. 6. This plan has been prepared by Wolter Consulting Group Pty Ltd, Cadastral Surveyor to satisfy Section 11 of the Land Sales Act QLD 1984 (as amended). RIVERBANK WOLTER consulting group 🖉 Planning 🗗 Urban Design 🌀 Landscape 💭 Environment ٨ Surveying HORIZONTAL MERIDIAN MGA لستنليتينا 2 0 LEVEL DATUM AHD. Scale 1:200 @A3 DATE DRAWN VERSION DRAWING NO. 01-09-2022 SB3594 2B-01-128 В



DISCL	OSURE PLAN	
For Proposed Lot 129 Riverbank - Stage 2B		
Currently Described RPD: Locality: Local Authority:	As Part of Lot 1028 on SP321913 Caboolture South Moreton Bay Regional	
Legend:		
— 46.0 ——	Finished Surface Contours (0.1m Interval)	
—— I.0 — — — —	Depth of Fill Contours (0.2m Interval)	
	Easement Boundary	
· · · ·	Kerb Line	
	Edge of Pad	
ss	Sewer/Sewer Manhole	
sv	Stormwater/Stormwater Manhole	
	Stormwater Gully Trap	
RW RW	Roofwater/Roofwater Pit	
4	Kerb Adapter	
vv	Water/Water Fitting	
X	Water Meter	
	Area to be Filled	
RL57.32	Design Pad Level	
	Retaining Wall	
RW ARW	Retaining Wall Height Average Retaining Wall Height (Retaining Wall Heights shown on the lowerside of the wall)	
~~~~	Proposed Driveway	
Č.	Zero Lot Line Boundary	
	1.8m High Timber Fence (Installed by Developer)	

N

1. This note is an integral part of this plan. 2. Finished surface contours, depth of fill contours, retaining wall details and proposed services provided by Calibre on 17-12-2021. 3. Location of retaining walls are indicative only. Site conditions will dictate construction limits to the material, location, length & thickness of these walls. 4. This plan has been prepared under the current legislation for the purpose of presales and should not be used for any other purpose. This plan may not contain all services which affect the subject lot and is based on design information only. This plan should not be used for any detailed designs. 5. Compaction of fill to be completed in accordance with AS3798-2007 under Level 1 supervision. 6. This plan has been prepared by Wolter Consulting Group Pty Ltd, Cadastral Surveyor to satisfy Section 11 of the Land Sales Act QLD 1984 (as amended). RIVERBANK WOLTER consulting group 🖉 Planning 🗗 Urban Design 🌀 Landscape 💭 Environment ٨ Surveying HORIZONTAL MERIDIAN MGA لستنليتينا 0 2 4 LEVEL DATUM AHD. Scale 1:200 @A3 DATE DRAWN DRAWING NO. VERSION 23-02-2022 SB3594 2B-01-129 А