

For Proposed Lot 1475 Riverbank - Stage 21

Currently Described As

Locality: Local Authority: Part of Lot 1028 on SP321913

Caboolture South Moreton Bay Regional

Legend:

N

Finished Surface Contours (0.1m Interval) — Depth of Fill Contours (0.2m Interval)

Easement Boundary

Kerb Line

Sewer/Sewer Manhole

Stormwater/Stormwater Manhole Stormwater Gully Trap

Roofwater

Kerb Adapter Water/Water Fitting

> Water Meter Area to be Filled

Proposed Driveway

RL57.32 Design Pad Level Retaining Wall

Retaining Wall Height Average Retaining Wall Height (Retaining Wall Heights shown on the lowerside of the wall)

Mandatory Zero Lot Line Boundary

Nominal Zero Lot Line Boundary 1.8m High Timber Fence (Installed by developer)

Notes:

- 1. This note is an integral part of this plan.
- 2. Finished surface contours, depth of fill contours, retaining wall details and proposed services provided by Calibre on 17-12-2021.
- 3. Location of retaining walls are indicative only. Site conditions will dictate construction limits to the material, location, length & thickness of these walls.
- 4. This plan has been prepared under the current legislation for the purpose of presales and should not be used for any other purpose. This plan may not contain all services which affect the subject lot and is based on design information only. This plan should not be used for any detailed designs.
- 5. Compaction of fill to be completed in accordance with AS3798-2007 under Level 1 supervision.
- 6. This plan has been prepared by Wolter Consulting Group Pty Ltd, Cadastral Surveyor to satisfy Section 11 of the Land Sales Act QLD 1984 (as amended).



Planning Urban Design Alandscape Environment A Surveying

HORIZONTAL MERIDIAN MGA

LEVEL DATUM AHD.

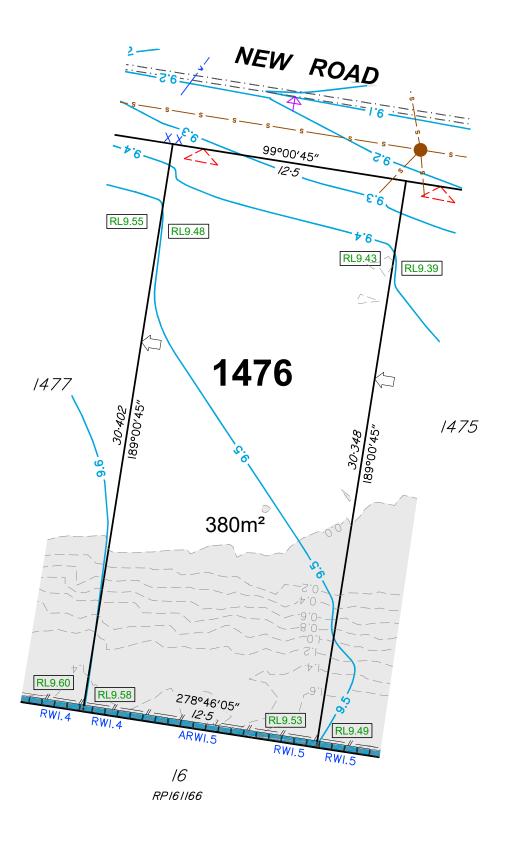
DATE DRAWN 31-08-2023

ليستلينينا

Scale 1:200

DRAWING NO. SB3594 21-01-1475

@A3



For Proposed Lot 1476 Riverbank - Stage 21

Currently Described As

Locality: Local Authority: Part of Lot 1028 on SP321913 Caboolture South

Moreton Bay Regional

Legend:

N

Finished Surface Contours (0.1m Interval)Depth of Fill Contours (0.2m Interval)

— Easement Boundary

- Kerb Line

s — Sewer/Sewer Manhole

sv — sv — Stormwater/Stormwater Manhole

Stormwater Gully Trap

Roofwater

Kerb Adapter

Water/Water Fitting
Water Meter

Area to be Filled

RL57.32

Design Pad Level

- Retaining Wall

Retaining Wall Height Average Retaining Wall Height (Retaining Wall Heights shown on the lowerside of the wall)

Proposed Driveway

Mandatory Zero Lot Line Boundary

Nominal Zero Lot Line Boundary

1.8m High Timber Fence (Installed by developer)

Notes:

- 1. This note is an integral part of this plan.
- 2. Finished surface contours, depth of fill contours, retaining wall details and proposed services provided by Calibre on 17-12-2021.
- 3. Location of retaining walls are indicative only. Site conditions will dictate construction limits to the material, location, length & thickness of these walls.
- 4. This plan has been prepared under the current legislation for the purpose of presales and should not be used for any other purpose. This plan may not contain all services which affect the subject lot and is based on design information only. This plan should not be used for any detailed designs.
- Compaction of fill to be completed in accordance with AS3798-2007 under Level 1 supervision.
- This plan has been prepared by Wolter Consulting Group Pty Ltd, Cadastral Surveyor to satisfy Section 11 of the Land Sales Act QLD 1984 (as amended).

RIVERBANK



Planning 🗗 Urban Design 🚱 Landscape 💭 Environment 🗥 Surveying

HORIZONTAL MERIDIAN MGA

LEVEL DATUM AHD.

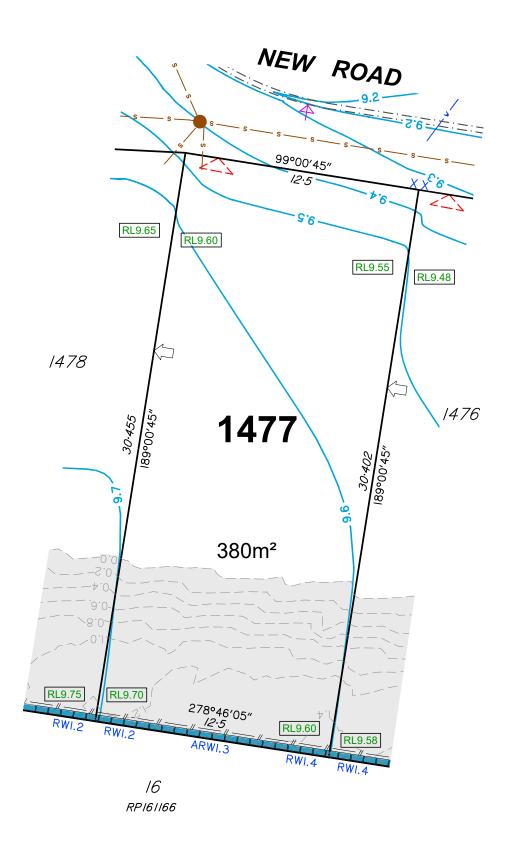
DATE DRAWN 31-08-2023

ليستلينينا

Scale 1:200

VN DRAWING NO. 23 SB3594 21-01-1476

@A3



For Proposed Lot 1477 Riverbank - Stage 21

Currently Described As

Locality: Local Authority: Part of Lot 1028 on SP321913 Caboolture South

Legend:

N

Finished Surface Contours (0.1m Interval)Depth of Fill Contours (0.2m Interval)

Moreton Bay Regional

- Easement Boundary

Kerb Line

Sewer/Sewer Manhole

Stormwater Gully Trap

Roofwater

Kerb Adapter
Water/Water Fitting

Water Meter

Area to be Filled

RL57.32

Design Pad Level

- Retaining Wall

Retaining Wall Height Average Retaining Wall Height (Retaining Wall Heights shown on the lowerside of the wall)

Proposed Driveway

Mandatory Zero Lot Line Boundary

Nominal Zero Lot Line Boundary

1.8m High Timber Fence (Installed by developer)

Notes:

- 1. This note is an integral part of this plan.
- 2. Finished surface contours, depth of fill contours, retaining wall details and proposed services provided by Calibre on 17-12-2021.
- 3. Location of retaining walls are indicative only. Site conditions will dictate construction limits to the material, location, length & thickness of these walls.
- 4. This plan has been prepared under the current legislation for the purpose of presales and should not be used for any other purpose. This plan may not contain all services which affect the subject lot and is based on design information only. This plan should not be used for any detailed designs.
- 5. Compaction of fill to be completed in accordance with AS3798-2007 under Level 1 supervision.
 6. This plan has been prepared by Wolter Consulting Group Pty Ltd Cadastral Suppoyer to satisfy Section 11 of the Land Sales
- Ltd, Cadastral Surveyor to satisfy Section 11 of the Land Sales
 Act QLD 1984 (as amended).

RIVERBANK



Planning Urban Design Candscape Environment Surveying

HORIZONTAL MERIDIAN MGA

LEVEL DATUM AHD.

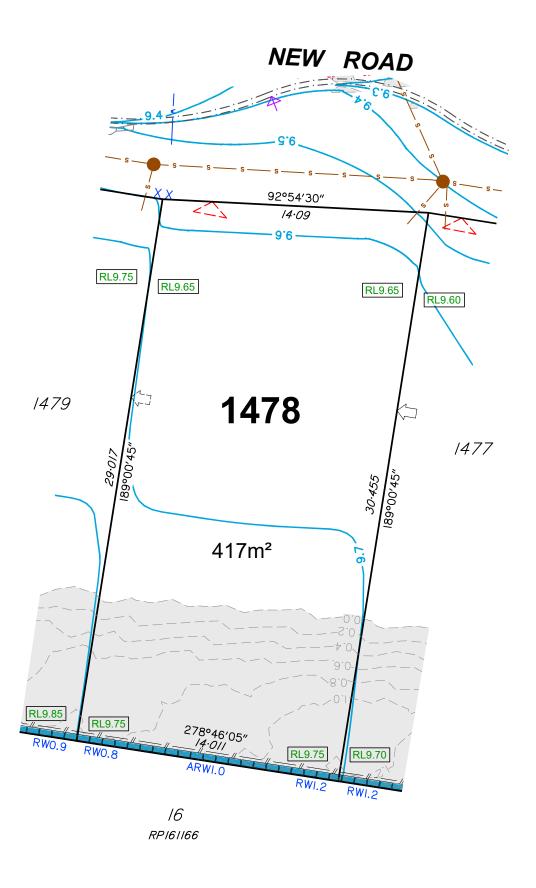
DATE DRAWN 31-08-2023

ليستلينينا

Scale 1:200

DRAWING NO. SB3594 21-01-1477

@A3



For Proposed Lot 1478 Riverbank - Stage 21

Currently Described As

Locality: Local Authority Part of Lot 1028 on SP321913

Caboolture South Moreton Bay Regional

Legend:

N

Finished Surface Contours (0.1m Interval) Depth of Fill Contours (0.2m Interval)

Easement Boundary

Kerb Line

Sewer/Sewer Manhole

Stormwater/Stormwater Manhole

Stormwater Gully Trap

Roofwater

Kerb Adapter

Water/Water Fitting

Water Meter Area to be Filled

RL57.32 Design Pad Level

Retaining Wall

Retaining Wall Height Average Retaining Wall Height (Retaining Wall Heights shown on the lowerside of the wall) Proposed Driveway

Mandatory Zero Lot Line Boundary Nominal Zero Lot Line Boundary

1.8m High Timber Fence (Installed by developer)

Notes:

- 1. This note is an integral part of this plan.
- 2. Finished surface contours, depth of fill contours, retaining wall details and proposed services provided by Calibre on 17-12-2021.
- 3. Location of retaining walls are indicative only. Site conditions will dictate construction limits to the material, location, length & thickness of these walls.
- 4. This plan has been prepared under the current legislation for the purpose of presales and should not be used for any other purpose. This plan may not contain all services which affect the subject lot and is based on design information only. This plan should not be used for any detailed designs.
- 5. Compaction of fill to be completed in accordance with AS3798-2007 under Level 1 supervision.
- 6. This plan has been prepared by Wolter Consulting Group Pty Ltd, Cadastral Surveyor to satisfy Section 11 of the Land Sales Act QLD 1984 (as amended).



Planning Urban Design Alandscape Environment A Surveying

@A3

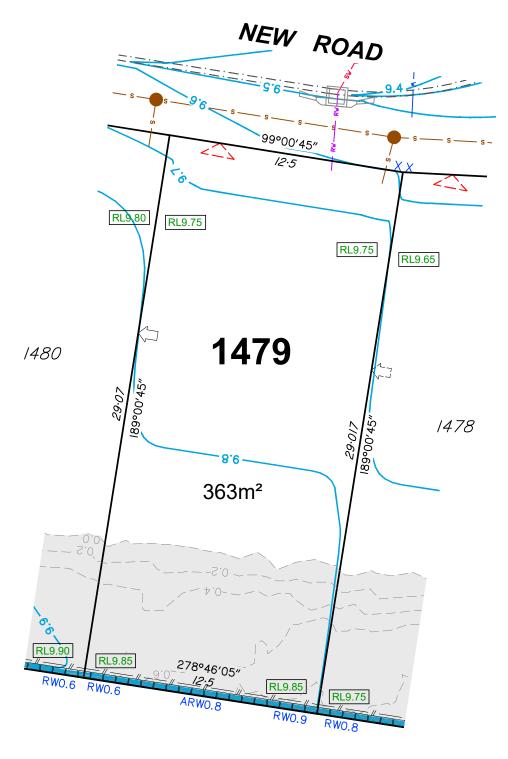
HORIZONTAL MERIDIAN MGA

LEVEL DATUM AHD.

DATE DRAWN 31-08-2023

Scale 1:200

DRAWING NO. SB3594 21-01-1478



16 RP161166

For Proposed Lot 1479 Riverbank - Stage 21

Currently Described As

Locality: Local Authority: Part of Lot 1028 on SP321913

Caboolture South Moreton Bay Regional

Legend:

N

Finished Surface Contours (0.1m Interval) — Depth of Fill Contours (0.2m Interval)

Easement Boundary

Kerb Line

Sewer/Sewer Manhole Stormwater/Stormwater Manhole

Stormwater Gully Trap

Roofwater

Kerb Adapter Water/Water Fitting

Water Meter

Area to be Filled RL57.32 Design Pad Level

Retaining Wall

Retaining Wall Height Average Retaining Wall Height (Retaining Wall Heights shown on the lowerside of the wall)

Proposed Driveway

Mandatory Zero Lot Line Boundary Nominal Zero Lot Line Boundary

1.8m High Timber Fence (Installed by developer)

Notes:

- 1. This note is an integral part of this plan.
- 2. Finished surface contours, depth of fill contours, retaining wall details and proposed services provided by Calibre on 17-12-2021.
- 3. Location of retaining walls are indicative only. Site conditions will dictate construction limits to the material, location, length & thickness of these walls.
- 4. This plan has been prepared under the current legislation for the purpose of presales and should not be used for any other purpose. This plan may not contain all services which affect the subject lot and is based on design information only. This plan should not be used for any detailed designs.
- 5. Compaction of fill to be completed in accordance with AS3798-2007 under Level 1 supervision.
- 6. This plan has been prepared by Wolter Consulting Group Pty Ltd, Cadastral Surveyor to satisfy Section 11 of the Land Sales Act QLD 1984 (as amended).



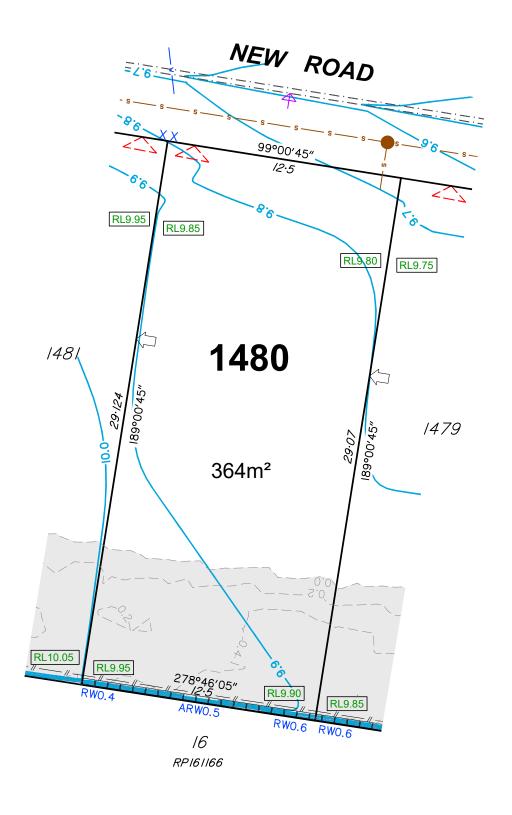


HORIZONTAL MERIDIAN MGA

ليستلينينا LEVEL DATUM Scale 1:200 @A3 AHD.

DATE DRAWN 31-08-2023

DRAWING NO. SB3594 21-01-1479



For Proposed Lot 1480 Riverbank - Stage 21

Currently Described As

Locality: Local Authority: Part of Lot 1028 on SP321913 Caboolture South

Finished Surface Contours (0.1m Interval)

Moreton Bay Regional

Legend:

N

— Depth of Fill Contours (0.2m Interval)

Easement Boundary

Kerb Line

Sewer/Sewer Manhole Stormwater/Stormwater Manhole

Roofwater

Stormwater Gully Trap

Kerb Adapter Water/Water Fitting

> Water Meter Area to be Filled

RL57.32 Design Pad Level

Retaining Wall

Retaining Wall Height Average Retaining Wall Height (Retaining Wall Heights shown on the lowerside of the wall) Proposed Driveway

Mandatory Zero Lot Line Boundary Nominal Zero Lot Line Boundary

1.8m High Timber Fence (Installed by developer)

Notes:

- 1. This note is an integral part of this plan.
- 2. Finished surface contours, depth of fill contours, retaining wall details and proposed services provided by Calibre on 17-12-2021.
- 3. Location of retaining walls are indicative only. Site conditions will dictate construction limits to the material, location, length & thickness of these walls.
- 4. This plan has been prepared under the current legislation for the purpose of presales and should not be used for any other purpose. This plan may not contain all services which affect the subject lot and is based on design information only. This plan should not be used for any detailed designs.
- 5. Compaction of fill to be completed in accordance with AS3798-2007 under Level 1 supervision.
- 6. This plan has been prepared by Wolter Consulting Group Pty Ltd, Cadastral Surveyor to satisfy Section 11 of the Land Sales Act QLD 1984 (as amended).



Planning 🕂 Urban Design 🤡 Landscape 💭 Environment 🧥 Surveying

HORIZONTAL MERIDIAN MGA

> LEVEL DATUM AHD.

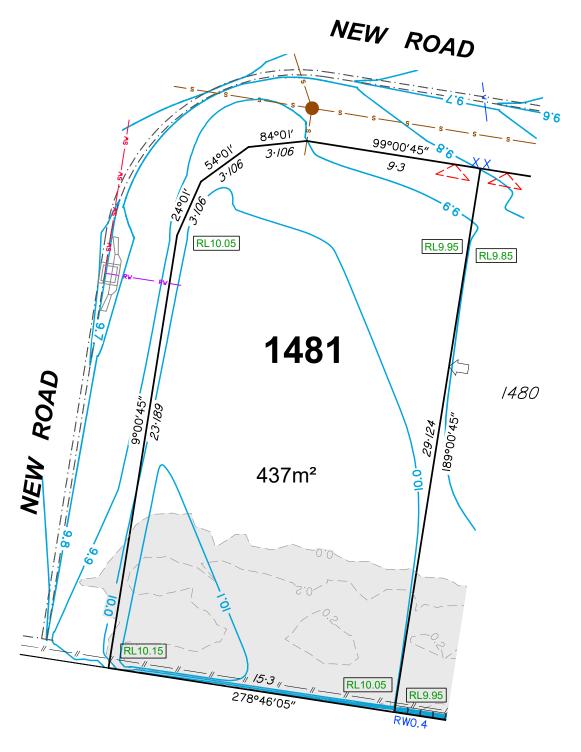
DATE DRAWN 31-08-2023

ليستلينينا

Scale 1:200

DRAWING NO. SB3594 21-01-1480

@A3



16 RP161166

For Proposed Lot 1481 Riverbank - Stage 21

Currently Described As

Locality: Local Authority: Part of Lot 1028 on SP321913

Caboolture South Moreton Bay Regional

Legend:

N

Finished Surface Contours (0.1m Interval)Depth of Fill Contours (0.2m Interval)

- Easement Boundary

- Kerb Line

Sewer/Sewer Manhole

sv — sv — Stormwater/Stormwater Manhole
Stormwater Gully Trap

Roofwater

Kerb Adapter

Water/Water Fitting

Water Meter

Area to be Filled

RL57.32

Design Pad Level

Retaining Wall

Retaining Wall Height Average Retaining Wall Height (Retaining Wall Heights shown on the lowerside of the wall)

Proposed Driveway

Mandatory Zero Lot Line Boundary

Nominal Zero Lot Line Boundary

1.8m High Timber Fence (Installed by developer)

Notes:

- 1. This note is an integral part of this plan.
- 2. Finished surface contours, depth of fill contours, retaining wall details and proposed services provided by Calibre on 17-12-2021.
- 3. Location of retaining walls are indicative only. Site conditions will dictate construction limits to the material, location, length & thickness of these walls.
- 4. This plan has been prepared under the current legislation for the purpose of presales and should not be used for any other purpose. This plan may not contain all services which affect the subject lot and is based on design information only. This plan should not be used for any detailed designs.
- 5. Compaction of fill to be completed in accordance with AS3798-2007 under Level 1 supervision.
- This plan has been prepared by Wolter Consulting Group Pty Ltd, Cadastral Surveyor to satisfy Section 11 of the Land Sales Act QLD 1984 (as amended).

RIVERBANK



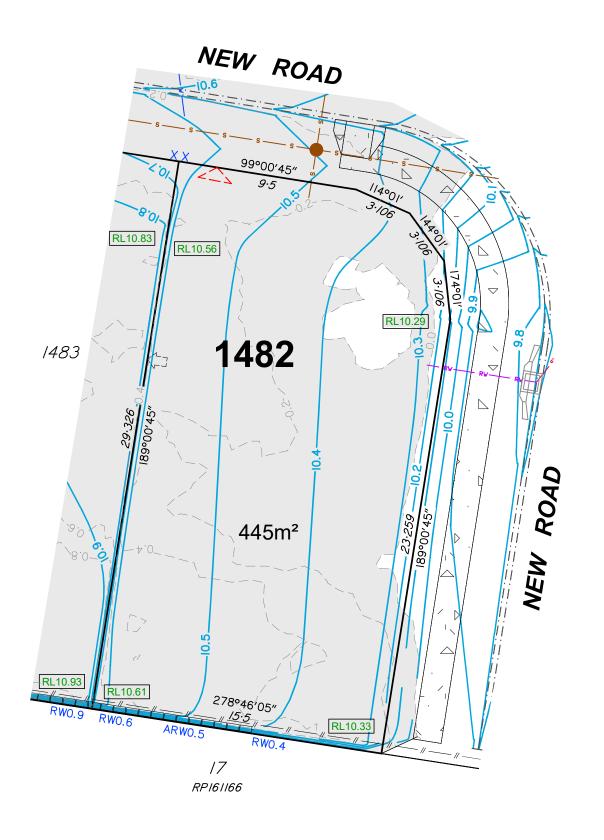


HORIZONTAL MERIDIAN MGA

DATE DRAWN 31-08-2023

ليستلينينا

AWN DRAWING NO. 023 SB3594 21-01-1481



For Proposed Lot 1482 Riverbank - Stage 21

Currently Described As

Locality: Local Authority: Part of Lot 1028 on SP321913 Caboolture South

Moreton Bay Regional

Legend:

N

Finished Surface Contours (0.1m Interval) — Depth of Fill Contours (0.2m Interval)

Easement Boundary

Kerb Line

Sewer/Sewer Manhole

Stormwater/Stormwater Manhole Stormwater Gully Trap

Roofwater

Kerb Adapter Water/Water Fitting

Water Meter

Area to be Filled RL57.32 Design Pad Level

----Retaining Wall

Retaining Wall Height Average Retaining Wall Height (Retaining Wall Heights shown on the lowerside of the wall) Proposed Driveway

Mandatory Zero Lot Line Boundary Nominal Zero Lot Line Boundary

1.8m High Timber Fence (Installed by developer)

Notes:

- 1. This note is an integral part of this plan.
- 2. Finished surface contours, depth of fill contours, retaining wall details and proposed services provided by Calibre on 17-12-2021.
- 3. Location of retaining walls are indicative only. Site conditions will dictate construction limits to the material, location, length & thickness of these walls.
- 4. This plan has been prepared under the current legislation for the purpose of presales and should not be used for any other purpose. This plan may not contain all services which affect the subject lot and is based on design information only. This plan should not be used for any detailed designs.
- 5. Compaction of fill to be completed in accordance with AS3798-2007 under Level 1 supervision. 6. This plan has been prepared by Wolter Consulting Group Pty

Ltd, Cadastral Surveyor to satisfy Section 11 of the Land Sales Act QLD 1984 (as amended).





HORIZONTAL MERIDIAN MGA

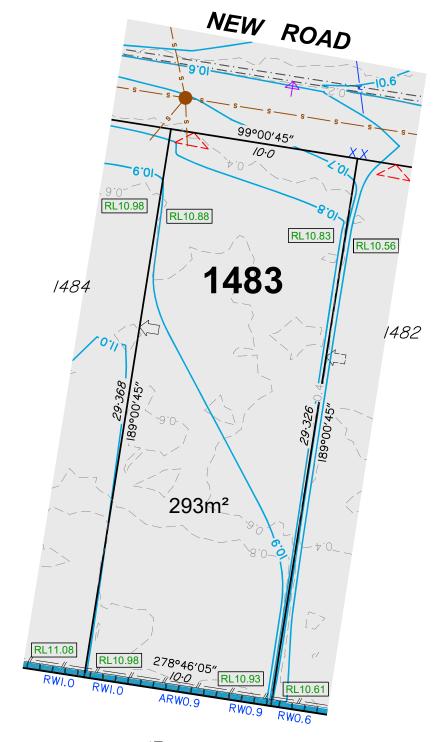
> LEVEL DATUM AHD.

DATE DRAWN 31-08-2023

ليستلينينا

Scale 1:200

DRAWING NO. SB3594 21-01-1482



17 RP161166

For Proposed Lot 1483 Riverbank - Stage 21

Currently Described As

Locality: Local Authority:

Part of Lot 1028 on SP321913 Caboolture South

Legend:

N

Finished Surface Contours (0.1m Interval) — Depth of Fill Contours (0.2m Interval)

Moreton Bay Regional

Easement Boundary

Kerb Line

Sewer/Sewer Manhole

Stormwater Gully Trap

Stormwater/Stormwater Manhole

Roofwater

Kerb Adapter Water/Water Fitting

Water Meter

Area to be Filled RL57.32 Design Pad Level

Retaining Wall

Retaining Wall Height Average Retaining Wall Height (Retaining Wall Heights shown on the lowerside of the wall)

Proposed Driveway

Mandatory Zero Lot Line Boundary Nominal Zero Lot Line Boundary

1.8m High Timber Fence (Installed by developer)

Notes:

- 1. This note is an integral part of this plan.
- 2. Finished surface contours, depth of fill contours, retaining wall details and proposed services provided by Calibre on 17-12-2021.
- 3. Location of retaining walls are indicative only. Site conditions will dictate construction limits to the material, location, length & thickness of these walls.
- 4. This plan has been prepared under the current legislation for the purpose of presales and should not be used for any other purpose. This plan may not contain all services which affect the subject lot and is based on design information only. This plan should not be used for any detailed designs. 5. Compaction of fill to be completed in accordance with
- AS3798-2007 under Level 1 supervision. 6. This plan has been prepared by Wolter Consulting Group Pty Ltd, Cadastral Surveyor to satisfy Section 11 of the Land Sales Act QLD 1984 (as amended).



Planning Urban Design Alandscape Environment A Surveying

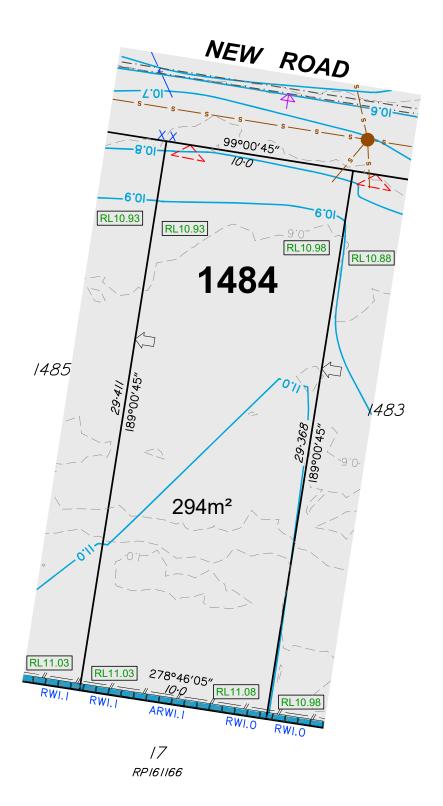
HORIZONTAL MERIDIAN MGA

LEVEL DATUM Scale 1:200 @A3 AHD.

DATE DRAWN 31-08-2023

ليستلينينا

DRAWING NO. SB3594 21-01-1483



For Proposed Lot 1484 Riverbank - Stage 21

Currently Described As

Locality: Local Authority:

RL57.32

Part of Lot 1028 on SP321913

Caboolture South Moreton Bay Regional

Legend:

N

Finished Surface Contours (0.1m Interval) — Depth of Fill Contours (0.2m Interval)

Easement Boundary

Kerb Line

Sewer/Sewer Manhole

Stormwater Gully Trap

Stormwater/Stormwater Manhole

Roofwater

Kerb Adapter

Water/Water Fitting Water Meter

Area to be Filled

Design Pad Level

Retaining Wall

Retaining Wall Height Average Retaining Wall Height (Retaining Wall Heights shown on the lowerside of the wall)

Proposed Driveway

Mandatory Zero Lot Line Boundary

Nominal Zero Lot Line Boundary 1.8m High Timber Fence (Installed by developer)

Notes:

- 1. This note is an integral part of this plan.
- 2. Finished surface contours, depth of fill contours, retaining wall details and proposed services provided by Calibre on 17-12-2021.
- 3. Location of retaining walls are indicative only. Site conditions will dictate construction limits to the material, location, length & thickness of these walls.
- 4. This plan has been prepared under the current legislation for the purpose of presales and should not be used for any other purpose. This plan may not contain all services which affect the subject lot and is based on design information only. This plan should not be used for any detailed designs. 5. Compaction of fill to be completed in accordance with
- AS3798-2007 under Level 1 supervision. 6. This plan has been prepared by Wolter Consulting Group Pty
- Ltd, Cadastral Surveyor to satisfy Section 11 of the Land Sales Act QLD 1984 (as amended).



Planning Urban Design Alandscape Environment A Surveying

HORIZONTAL MERIDIAN MGA

> LEVEL DATUM AHD.

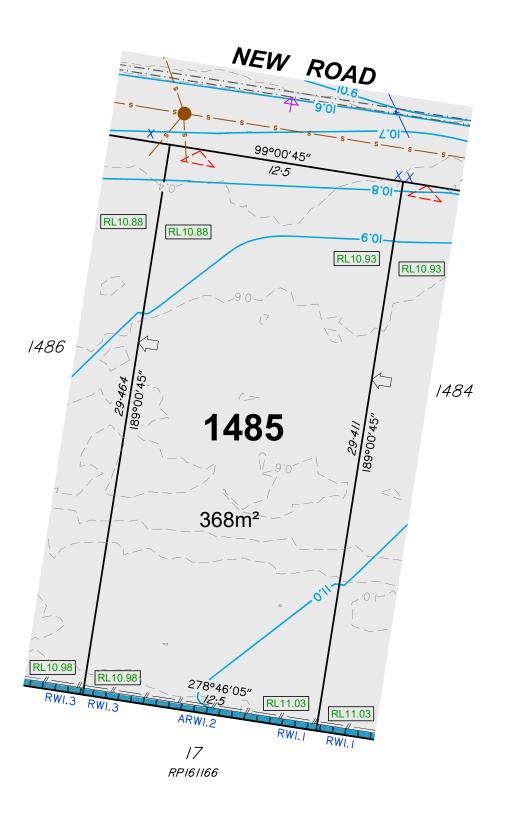
DATE DRAWN 31-08-2023

ليستلينينا

Scale 1:200

DRAWING NO. SB3594 21-01-1484

@A3



For Proposed Lot 1485 Riverbank - Stage 21

Currently Described As

Locality: Local Authority: Part of Lot 1028 on SP321913 Caboolture South

Legend:

N

Finished Surface Contours (0.1m Interval) — Depth of Fill Contours (0.2m Interval)

Moreton Bay Regional

Easement Boundary

Kerb Line

Sewer/Sewer Manhole Stormwater/Stormwater Manhole

Stormwater Gully Trap

Roofwater

Kerb Adapter Water/Water Fitting

Water Meter

Area to be Filled RL57.32 Design Pad Level

Retaining Wall

Retaining Wall Height Average Retaining Wall Height (Retaining Wall Heights shown on the lowerside of the wall)

Proposed Driveway Mandatory Zero Lot Line Boundary

Nominal Zero Lot Line Boundary

1.8m High Timber Fence (Installed by developer)

Notes:

- 1. This note is an integral part of this plan.
- 2. Finished surface contours, depth of fill contours, retaining wall details and proposed services provided by Calibre on 17-12-2021.
- 3. Location of retaining walls are indicative only. Site conditions will dictate construction limits to the material, location, length & thickness of these walls.
- 4. This plan has been prepared under the current legislation for the purpose of presales and should not be used for any other purpose. This plan may not contain all services which affect the subject lot and is based on design information only. This plan should not be used for any detailed designs.
- 5. Compaction of fill to be completed in accordance with AS3798-2007 under Level 1 supervision. 6. This plan has been prepared by Wolter Consulting Group Pty Ltd, Cadastral Surveyor to satisfy Section 11 of the Land Sales
- Act QLD 1984 (as amended).





HORIZONTAL MERIDIAN MGA

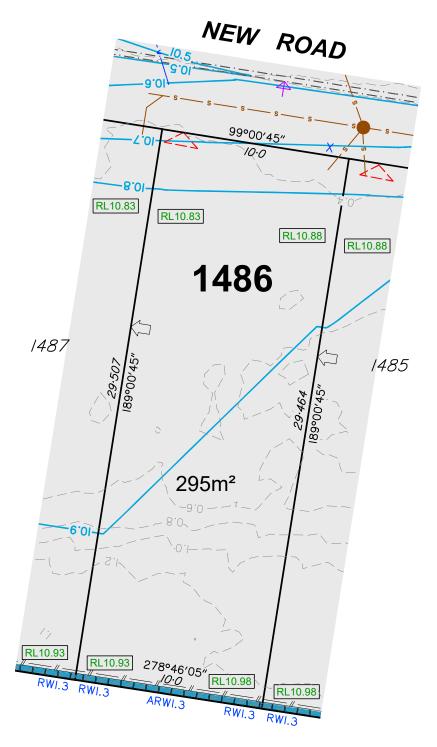
LEVEL DATUM AHD.

DATE DRAWN 31-08-2023

Scale 1:200

DRAWING NO. SB3594 21-01-1485

@A3



17 RP161166

For Proposed Lot 1486 Riverbank - Stage 21

Currently Described As

Locality: Local Authority: Part of Lot 1028 on SP321913 Caboolture South

Moreton Bay Regional

Legend:

N

— Depth of Fill Contours (0.2m Interval)

Finished Surface Contours (0.1m Interval)

Easement Boundary

Kerb Line

Sewer/Sewer Manhole

Stormwater/Stormwater Manhole Stormwater Gully Trap

Roofwater

Kerb Adapter Water/Water Fitting

Water Meter

Area to be Filled RL57.32 Design Pad Level

Retaining Wall

Retaining Wall Height Average Retaining Wall Height (Retaining Wall Heights shown on the lowerside of the wall)

Proposed Driveway

Mandatory Zero Lot Line Boundary Nominal Zero Lot Line Boundary

1.8m High Timber Fence (Installed by developer)

Notes:

- 1. This note is an integral part of this plan.
- 2. Finished surface contours, depth of fill contours, retaining wall details and proposed services provided by Calibre on 17-12-2021.
- 3. Location of retaining walls are indicative only. Site conditions will dictate construction limits to the material, location, length & thickness of these walls.
- 4. This plan has been prepared under the current legislation for the purpose of presales and should not be used for any other purpose. This plan may not contain all services which affect the subject lot and is based on design information only. This plan should not be used for any detailed designs. 5. Compaction of fill to be completed in accordance with
- AS3798-2007 under Level 1 supervision. 6. This plan has been prepared by Wolter Consulting Group Pty Ltd, Cadastral Surveyor to satisfy Section 11 of the Land Sales Act QLD 1984 (as amended).



Planning Urban Design Alandscape Environment A Surveying

HORIZONTAL MERIDIAN MGA

> LEVEL DATUM AHD.

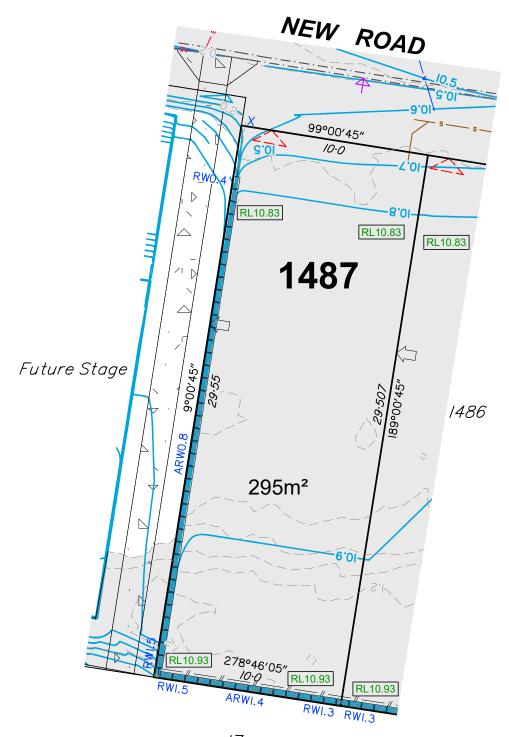
DATE DRAWN 31-08-2023

ليستلينينا

Scale 1:200

DRAWING NO. SB3594 21-01-1486

@A3



17 RP161166

For Proposed Lot 1487 Riverbank - Stage 21

Currently Described As

Locality: Local Authority: Part of Lot 1028 on SP321913 Caboolture South

Finished Surface Contours (0.1m Interval)

Legend:

N

-- Depth of Fill Contours (0.2m Interval)

Moreton Bay Regional

Easement Boundary

Kerb Line

Sewer/Sewer Manhole

- sv — sv — Stormwater/Stormwater Manhole
Stormwater Gully Trap

Roofwater

Kerb Adapter

Water/Water Fitting

Water Meter

Area to be Filled

Proposed Driveway

RL57.32 Design Pad Level

- Retaining Wall

W Retaining Wall Height
Average Retaining Wall Height
(Retaining Wall Heights shown on the
lowerside of the wall)

Mandatory Zero Lot Line Boundary

Nominal Zero Lot Line Boundary

1.8m High Timber Fence (Installed by developer)

Notes:

- 1. This note is an integral part of this plan.
- 2. Finished surface contours, depth of fill contours, retaining wall details and proposed services provided by Calibre on 17-12-2021.
- 3. Location of retaining walls are indicative only. Site conditions will dictate construction limits to the material, location, length & thickness of these walls.
- 4. This plan has been prepared under the current legislation for the purpose of presales and should not be used for any other purpose. This plan may not contain all services which affect the subject lot and is based on design information only. This plan should not be used for any detailed designs.
- Compaction of fill to be completed in accordance with AS3798-2007 under Level 1 supervision.
- This plan has been prepared by Wolter Consulting Group Pty Ltd, Cadastral Surveyor to satisfy Section 11 of the Land Sales Act QLD 1984 (as amended).

RIVERBANK



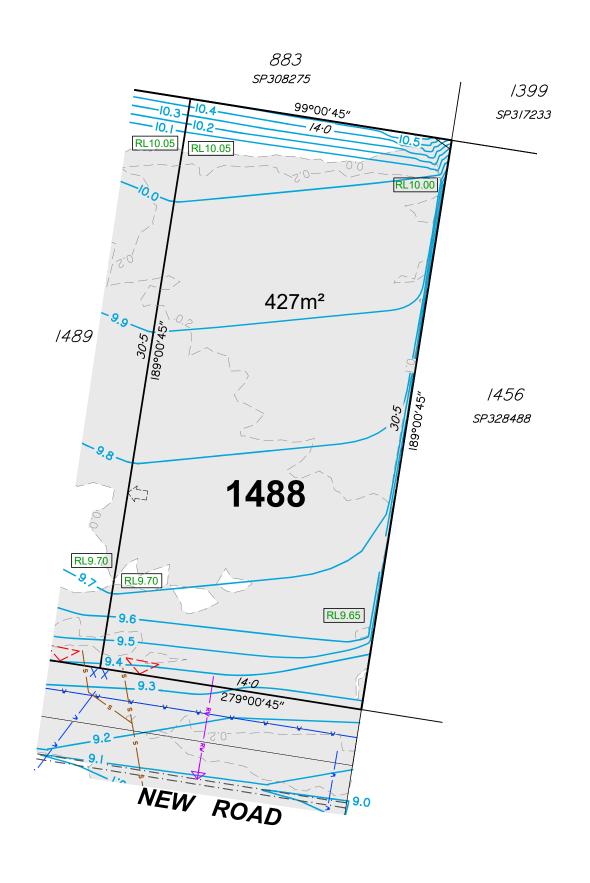
Planning 🕂 Urban Design 🍪 Landscape 💭 Environment \land Surveying

HORIZONTAL MERIDIAN MGA

DATE DRAWN 31-08-2023

ليستلينينا

DRAWING NO. SB3594 21-01-1487



For Proposed Lot 1488 Riverbank - Stage 21

Currently Described As

Locality: Local Authority:

N

Part of Lot 1028 on SP321913 Caboolture South

Legend:

Finished Surface Contours (0.1m Interval) — Depth of Fill Contours (0.2m Interval)

Moreton Bay Regional

Easement Boundary

Kerb Line

Sewer/Sewer Manhole

Stormwater/Stormwater Manhole Stormwater Gully Trap

Roofwater

Kerb Adapter Water/Water Fitting

> Water Meter Area to be Filled

RL57.32 Design Pad Level Retaining Wall

Retaining Wall Height Average Retaining Wall Height (Retaining Wall Heights shown on the lowerside of the wall)

Proposed Driveway

Mandatory Zero Lot Line Boundary Nominal Zero Lot Line Boundary

Notes:

- 1. This note is an integral part of this plan.
- 2. Finished surface contours, depth of fill contours, retaining wall details and proposed services provided by Calibre on 17-12-2021.
- 3. Location of retaining walls are indicative only. Site conditions will dictate construction limits to the material, location, length & thickness of these walls.
- 4. This plan has been prepared under the current legislation for the purpose of presales and should not be used for any other purpose. This plan may not contain all services which affect the subject lot and is based on design information only. This plan should not be used for any detailed designs. 5. Compaction of fill to be completed in accordance with
- AS3798-2007 under Level 1 supervision. 6. This plan has been prepared by Wolter Consulting Group Pty Ltd, Cadastral Surveyor to satisfy Section 11 of the Land Sales Act QLD 1984 (as amended).



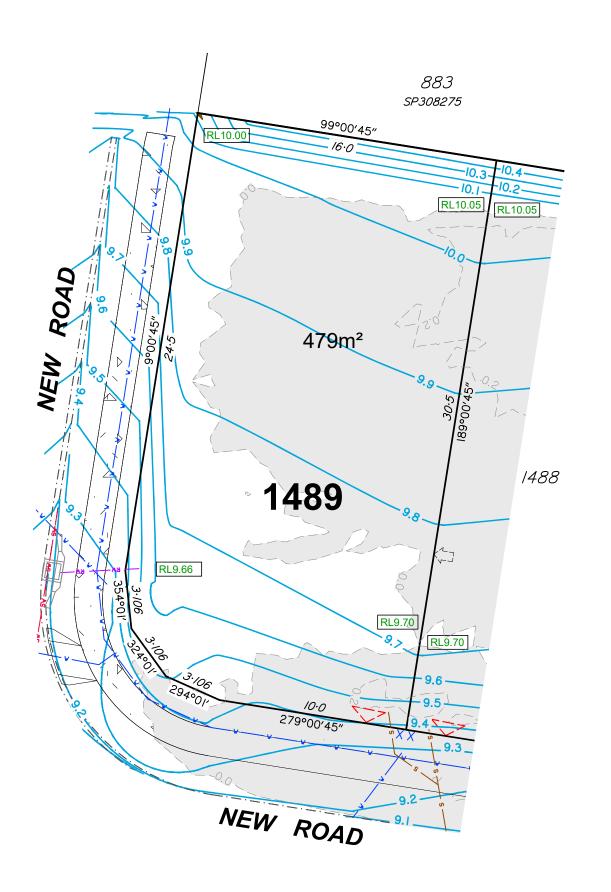
Planning Urban Design Alandscape Environment A Surveying

HORIZONTAL MERIDIAN

MGA ليستلينينا LEVEL DATUM Scale 1:200 @A3 AHD.

DATE DRAWN 31-08-2023

DRAWING NO. SB3594 21-01-1488



For Proposed Lot 1489 Riverbank - Stage 21

Currently Described As

Locality: Local Authority: Part of Lot 1028 on SP321913

Caboolture South Moreton Bay Regional

Legend:

N

Finished Surface Contours (0.1m Interval) — Depth of Fill Contours (0.2m Interval)

Easement Boundary

Kerb Line

Sewer/Sewer Manhole Stormwater/Stormwater Manhole

Stormwater Gully Trap

Roofwater Kerb Adapter

> Water/Water Fitting Water Meter

Area to be Filled RL57.32 Design Pad Level

Retaining Wall

Retaining Wall Height Average Retaining Wall Height (Retaining Wall Heights shown on the lowerside of the wall)

Proposed Driveway

Mandatory Zero Lot Line Boundary

Nominal Zero Lot Line Boundary

Notes:

- 1. This note is an integral part of this plan.
- 2. Finished surface contours, depth of fill contours, retaining wall details and proposed services provided by Calibre on 17-12-2021.
- 3. Location of retaining walls are indicative only. Site conditions will dictate construction limits to the material, location, length & thickness of these walls.
- 4. This plan has been prepared under the current legislation for the purpose of presales and should not be used for any other purpose. This plan may not contain all services which affect the subject lot and is based on design information only. This plan should not be used for any detailed designs.
- 5. Compaction of fill to be completed in accordance with AS3798-2007 under Level 1 supervision.
- 6. This plan has been prepared by Wolter Consulting Group Pty Ltd, Cadastral Surveyor to satisfy Section 11 of the Land Sales Act QLD 1984 (as amended).



Planning Urban Design Landscape Environment Surveying

HORIZONTAL MERIDIAN

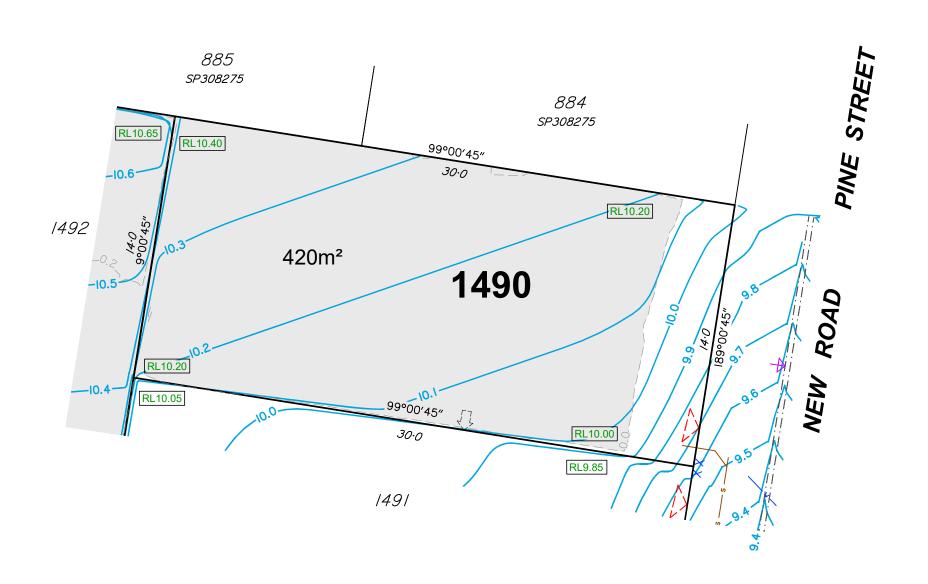
AHD.

MGA LEVEL DATUM Scale 1:200

DATE DRAWN

ليستلينينا

DRAWING NO. 31-08-2023 SB3594 21-01-1489



For Proposed Lot 1490 Riverbank - Stage 21

Currently Described As

Locality: Local Authority Part of Lot 1028 on SP321913

Caboolture South Moreton Bay Regional

Legend:

N

Finished Surface Contours (0.1m Interval) — Depth of Fill Contours (0.2m Interval)

Easement Boundary

Kerb Line

Sewer/Sewer Manhole

Stormwater/Stormwater Manhole Stormwater Gully Trap

Roofwater

Kerb Adapter Water/Water Fitting

> Water Meter Area to be Filled

RL57.32 Design Pad Level

----Retaining Wall

Retaining Wall Height Average Retaining Wall Height (Retaining Wall Heights shown on the lowerside of the wall)

Proposed Driveway

Mandatory Zero Lot Line Boundary Nominal Zero Lot Line Boundary

Notes:

- 1. This note is an integral part of this plan.
- 2. Finished surface contours, depth of fill contours, retaining wall details and proposed services provided by Calibre on 17-12-2021.
- 3. Location of retaining walls are indicative only. Site conditions will dictate construction limits to the material, location, length & thickness of these walls.
- 4. This plan has been prepared under the current legislation for the purpose of presales and should not be used for any other purpose. This plan may not contain all services which affect the subject lot and is based on design information only. This plan should not be used for any detailed designs. 5. Compaction of fill to be completed in accordance with
- AS3798-2007 under Level 1 supervision. 6. This plan has been prepared by Wolter Consulting Group Pty Ltd, Cadastral Surveyor to satisfy Section 11 of the Land Sales Act QLD 1984 (as amended).



Planning Urban Design Landscape Environment Surveying

HORIZONTAL MERIDIAN

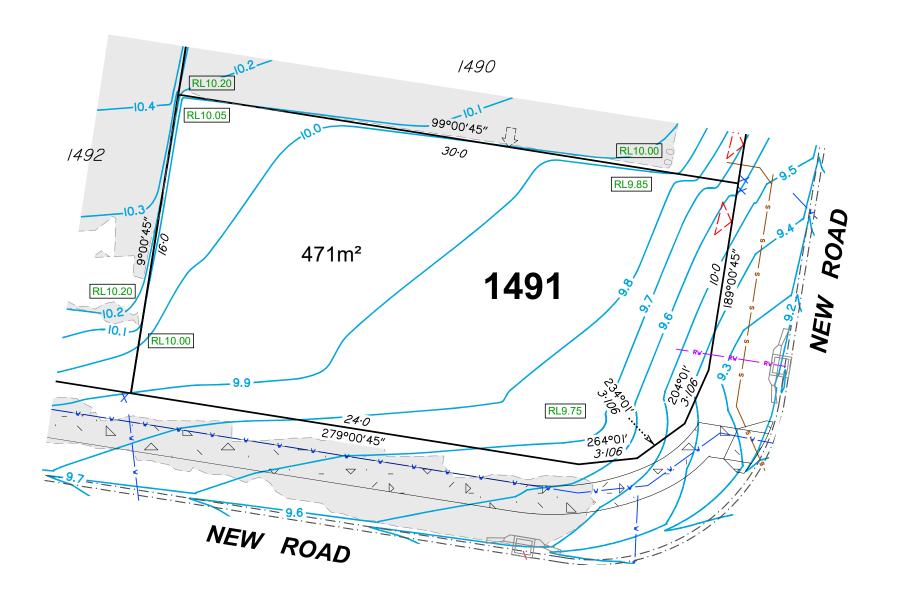
MGA Scale 1:200

LEVEL DATUM @A3 AHD.

DATE DRAWN 31-08-2023

ليستلينينا

DRAWING NO. SB3594 21-01-1490



For Proposed Lot 1491 Riverbank - Stage 21

Currently Described As

Locality: Local Authority: Part of Lot 1028 on SP321913

Caboolture South Moreton Bay Regional

Legend:

N

Finished Surface Contours (0.1m Interval) — Depth of Fill Contours (0.2m Interval)

Easement Boundary

Kerb Line

Sewer/Sewer Manhole

Stormwater/Stormwater Manhole

Stormwater Gully Trap

Roofwater

Kerb Adapter

Water/Water Fitting Water Meter

Area to be Filled

RL57.32 Design Pad Level

Retaining Wall

Retaining Wall Height Average Retaining Wall Height (Retaining Wall Heights shown on the lowerside of the wall)

Proposed Driveway

Mandatory Zero Lot Line Boundary

Nominal Zero Lot Line Boundary

Notes:

- 1. This note is an integral part of this plan.
- 2. Finished surface contours, depth of fill contours, retaining wall details and proposed services provided by Calibre on 17-12-2021.
- 3. Location of retaining walls are indicative only. Site conditions will dictate construction limits to the material, location, length & thickness of these walls.
- 4. This plan has been prepared under the current legislation for the purpose of presales and should not be used for any other purpose. This plan may not contain all services which affect the subject lot and is based on design information only. This plan should not be used for any detailed designs. 5. Compaction of fill to be completed in accordance with
- AS3798-2007 under Level 1 supervision. 6. This plan has been prepared by Wolter Consulting Group Pty Ltd, Cadastral Surveyor to satisfy Section 11 of the Land Sales Act QLD 1984 (as amended).





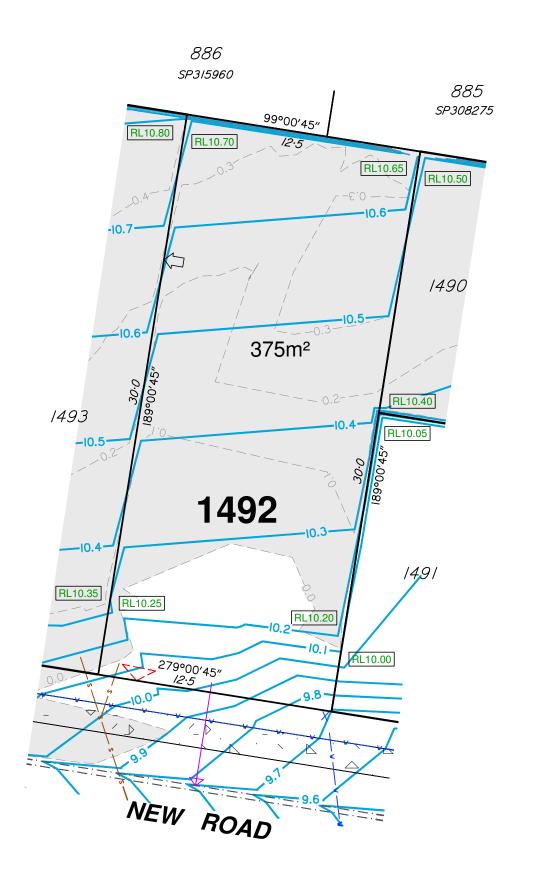
HORIZONTAL MERIDIAN

MGA ليستلينينا LEVEL DATUM Scale 1:200 @A3 AHD.

DATE DRAWN 31-08-2023

DRAWING NO.

VERSION SB3594 21-01-1491



For Proposed Lot 1492 Riverbank - Stage 21

Currently Described As

Locality: Local Authority:

RL57.32

Part of Lot 1028 on SP321913 Caboolture South

Moreton Bay Regional

Legend:

N

Finished Surface Contours (0.1m Interval) Depth of Fill Contours (0.2m Interval)

Easement Boundary

Kerb Line

Sewer/Sewer Manhole

Stormwater/Stormwater Manhole Stormwater Gully Trap

Roofwater

Kerb Adapter

Water/Water Fitting Water Meter

Area to be Filled

Design Pad Level

Retaining Wall

Retaining Wall Height Average Retaining Wall Height (Retaining Wall Heights shown on the lowerside of the wall)

Proposed Driveway

Mandatory Zero Lot Line Boundary

Nominal Zero Lot Line Boundary

Notes:

- 1. This note is an integral part of this plan.
- 2. Finished surface contours, depth of fill contours, retaining wall details and proposed services provided by Calibre on 17-12-2021.
- 3. Location of retaining walls are indicative only. Site conditions will dictate construction limits to the material, location, length & thickness of these walls.
- 4. This plan has been prepared under the current legislation for the purpose of presales and should not be used for any other purpose. This plan may not contain all services which affect the subject lot and is based on design information only. This plan should not be used for any detailed designs.
- 5. Compaction of fill to be completed in accordance with AS3798-2007 under Level 1 supervision.
- 6. This plan has been prepared by Wolter Consulting Group Pty Ltd, Cadastral Surveyor to satisfy Section 11 of the Land Sales Act QLD 1984 (as amended).





HORIZONTAL MERIDIAN MGA ليستلينينا

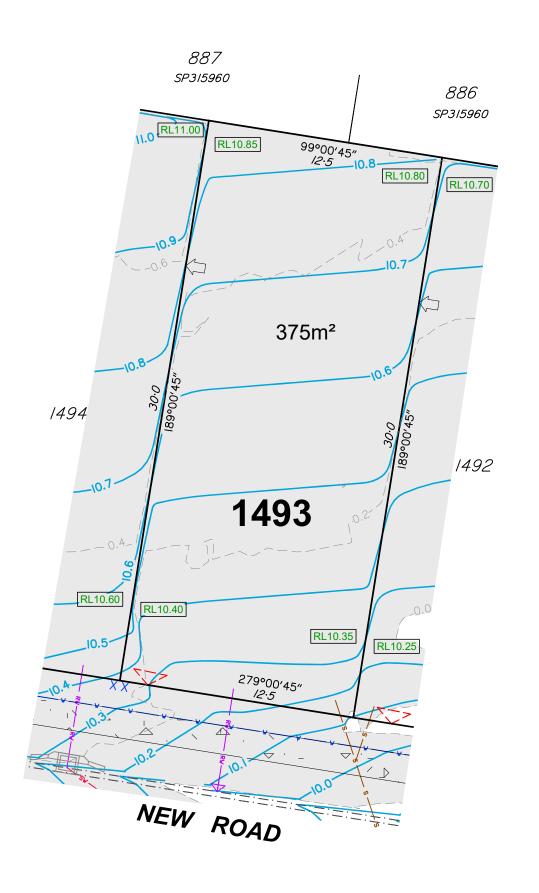
@A3

LEVEL DATUM AHD.

DATE DRAWN 26-07-2022

Scale 1:200

DRAWING NO. SB3594 21-01-1492



For Proposed Lot 1493 Riverbank - Stage 21

Currently Described As

Locality: Local Authority: Part of Lot 1028 on SP321913

Caboolture South Moreton Bay Regional

Legend:

N

Finished Surface Contours (0.1m Interval) — Depth of Fill Contours (0.2m Interval)

Easement Boundary

Kerb Line

Sewer/Sewer Manhole

Stormwater/Stormwater Manhole Stormwater Gully Trap

Roofwater

Kerb Adapter

Water/Water Fitting

Water Meter Area to be Filled

RL57.32 Design Pad Level

Retaining Wall

Retaining Wall Height Average Retaining Wall Height (Retaining Wall Heights shown on the lowerside of the wall)

Proposed Driveway

Mandatory Zero Lot Line Boundary

Nominal Zero Lot Line Boundary

Notes:

- 1. This note is an integral part of this plan.
- 2. Finished surface contours, depth of fill contours, retaining wall details and proposed services provided by Calibre on 17-12-2021.
- 3. Location of retaining walls are indicative only. Site conditions will dictate construction limits to the material, location, length & thickness of these walls.
- 4. This plan has been prepared under the current legislation for the purpose of presales and should not be used for any other purpose. This plan may not contain all services which affect the subject lot and is based on design information only. This plan should not be used for any detailed designs.
- 5. Compaction of fill to be completed in accordance with AS3798-2007 under Level 1 supervision. 6. This plan has been prepared by Wolter Consulting Group Pty
- Ltd, Cadastral Surveyor to satisfy Section 11 of the Land Sales Act QLD 1984 (as amended).



Planning Urban Design Alandscape Environment A Surveying

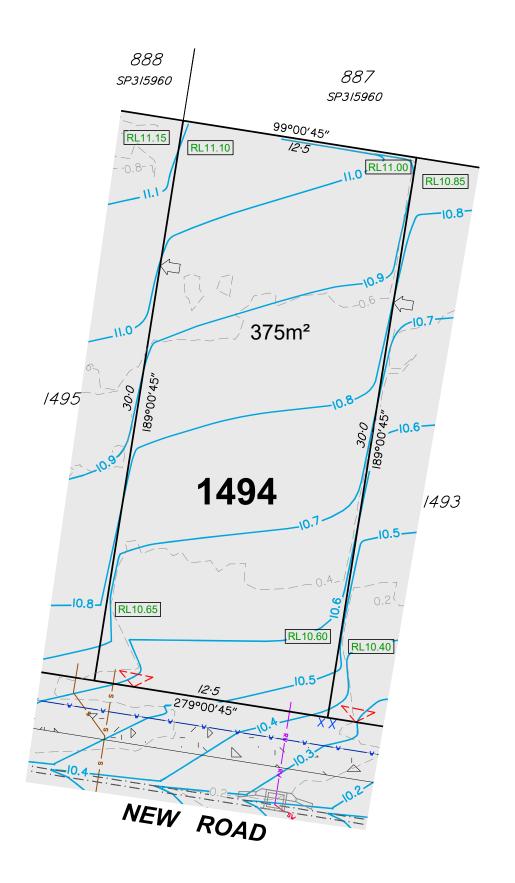
HORIZONTAL MERIDIAN MGA

LEVEL DATUM Scale 1:200 @A3 AHD.

DATE DRAWN 31-08-2023

ليستلينينا

DRAWING NO. SB3594 21-01-1493



For Proposed Lot 1494 Riverbank - Stage 21

Currently Described As

Locality: Local Authority: Part of Lot 1028 on SP321913 Caboolture South

Legend:

N

Finished Surface Contours (0.1m Interval) — Depth of Fill Contours (0.2m Interval)

Moreton Bay Regional

Easement Boundary

Kerb Line

Sewer/Sewer Manhole

Stormwater/Stormwater Manhole Stormwater Gully Trap

Roofwater

Kerb Adapter

Water/Water Fitting Water Meter

Area to be Filled

RL57.32 Design Pad Level

Retaining Wall

Retaining Wall Height Average Retaining Wall Height (Retaining Wall Heights shown on the lowerside of the wall)

Proposed Driveway

Mandatory Zero Lot Line Boundary

Nominal Zero Lot Line Boundary

Notes:

- 1. This note is an integral part of this plan.
- 2. Finished surface contours, depth of fill contours, retaining wall details and proposed services provided by Calibre on 17-12-2021.
- 3. Location of retaining walls are indicative only. Site conditions will dictate construction limits to the material, location, length & thickness of these walls.
- 4. This plan has been prepared under the current legislation for the purpose of presales and should not be used for any other purpose. This plan may not contain all services which affect the subject lot and is based on design information only. This plan should not be used for any detailed designs.
- 5. Compaction of fill to be completed in accordance with AS3798-2007 under Level 1 supervision.
- 6. This plan has been prepared by Wolter Consulting Group Pty Ltd, Cadastral Surveyor to satisfy Section 11 of the Land Sales Act QLD 1984 (as amended).







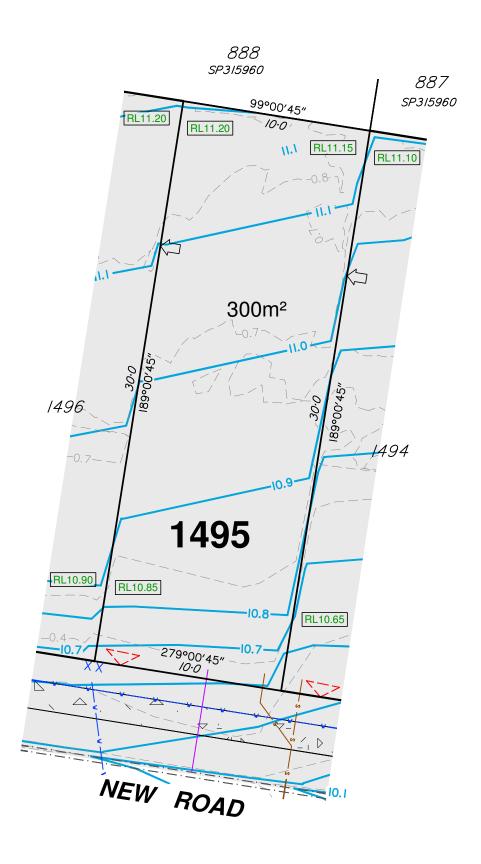
Scale 1:200 @A3

LEVEL DATUM AHD.

MGA

DATE DRAWN 31-08-2023

DRAWING NO. SB3594 21-01-1494



For Proposed Lot 1495 Riverbank - Stage 21

Currently Described As

Locality: Local Authority: Part of Lot 1028 on SP321913 Caboolture South

Moreton Bay Regional

Legend:

N

Finished Surface Contours (0.1m Interval)

Depth of Fill Contours (0.2m Interval)

— Easement Boundary

- Kerb Line

Keib Lille

s Sewer/Sewer Manhole

sv Stormwater/Stormwater Manhole

Stormwater Gully Trap

Roofwater

Kerb Adapter

Water/Water Fitting

X
Water Meter

Area to be Filled

RL57.32

Design Pad Level

Retaining Wall

Retaining Wall Height Average Retaining Wall Height (Retaining Wall Heights shown on the lowerside of the wall)

Proposed Driveway

Mandatory Zero Lot Line Boundary

Nominal Zero Lot Line Boundary

Notes:

- 1. This note is an integral part of this plan.
- 2. Finished surface contours, depth of fill contours, retaining wall details and proposed services provided by Calibre on 17-12-2021.
- 3. Location of retaining walls are indicative only. Site conditions will dictate construction limits to the material, location, length & thickness of these walls.
- 4. This plan has been prepared under the current legislation for the purpose of presales and should not be used for any other purpose. This plan may not contain all services which affect the subject lot and is based on design information only. This plan should not be used for any detailed designs.
- 5. Compaction of fill to be completed in accordance with AS3798-2007 under Level 1 supervision.6. This plan has been prepared by Wolter Consulting Group Pty Ltd, Cadastral Surveyor to satisfy Section 11 of the Land Sales Act QLD 1984 (as amended).

RIVERBANK



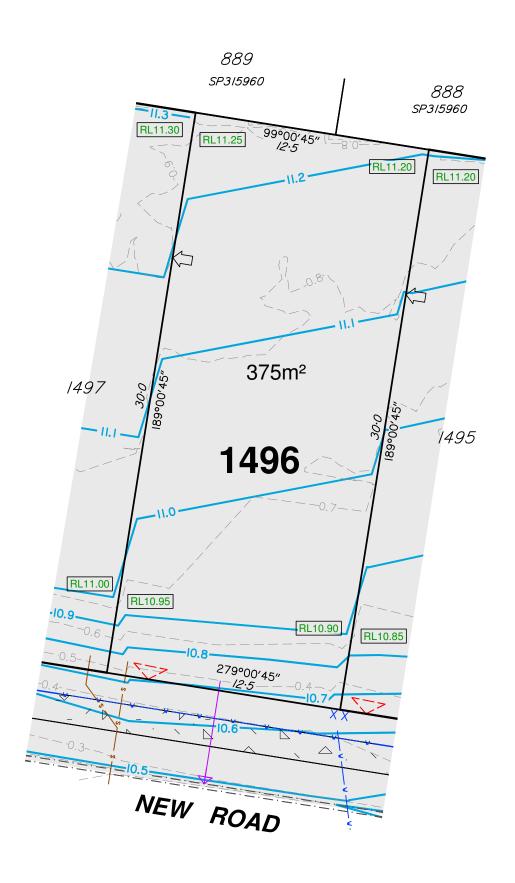
Planning Urban Design Candscape Environment A Surveying

HORIZONTAL MERIDIAN MGA

DATE DRAWN 26-07-2022

ليستلينينا

DRAWING NO. SB3594 21-01-1495



For Proposed Lot 1496 Riverbank - Stage 21

Currently Described As

Locality: Local Authority: Part of Lot 1028 on SP321913

Caboolture South Moreton Bay Regional

Legend:

N

Finished Surface Contours (0.1m Interval) — Depth of Fill Contours (0.2m Interval)

Easement Boundary

Kerb Line

Sewer/Sewer Manhole

Stormwater/Stormwater Manhole Stormwater Gully Trap

Roofwater

Kerb Adapter Water/Water Fitting

Water Meter

Area to be Filled Design Pad Level

RL57.32 ----Retaining Wall

Retaining Wall Height Average Retaining Wall Height (Retaining Wall Heights shown on the lowerside of the wall)

Proposed Driveway

Mandatory Zero Lot Line Boundary

Nominal Zero Lot Line Boundary

Notes:

- 1. This note is an integral part of this plan.
- 2. Finished surface contours, depth of fill contours, retaining wall details and proposed services provided by Calibre on 17-12-2021.
- 3. Location of retaining walls are indicative only. Site conditions will dictate construction limits to the material, location, length & thickness of these walls.
- 4. This plan has been prepared under the current legislation for the purpose of presales and should not be used for any other purpose. This plan may not contain all services which affect the subject lot and is based on design information only. This plan should not be used for any detailed designs.
- 5. Compaction of fill to be completed in accordance with AS3798-2007 under Level 1 supervision.
- 6. This plan has been prepared by Wolter Consulting Group Pty Ltd, Cadastral Surveyor to satisfy Section 11 of the Land Sales Act QLD 1984 (as amended).







HORIZONTAL MERIDIAN MGA

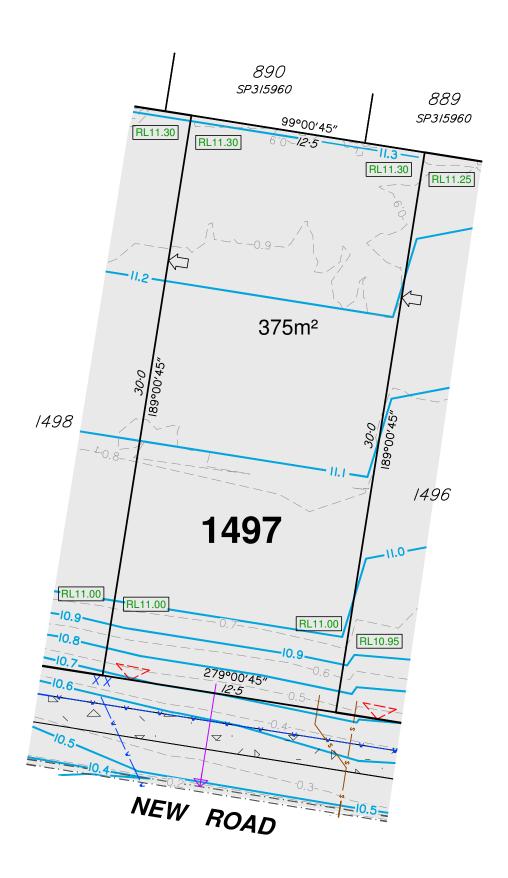
LEVEL DATUM @A3 AHD.

DATE DRAWN 26-07-2022

ليستلينينا

Scale 1:200

DRAWING NO. SB3594 21-01-1496



For Proposed Lot 1497 Riverbank - Stage 21

Currently Described As

Locality: Local Authority: Part of Lot 1028 on SP321913 Caboolture South

Legend:

N

Finished Surface Contours (0.1m Interval) — Depth of Fill Contours (0.2m Interval)

Moreton Bay Regional

— Easement Boundary

Kerb Line

Sewer/Sewer Manhole

Stormwater/Stormwater Manhole Stormwater Gully Trap

Roofwater

Kerb Adapter Water/Water Fitting

Water Meter

Area to be Filled RL57.32 Design Pad Level

Retaining Wall

Retaining Wall Height Average Retaining Wall Height (Retaining Wall Heights shown on the lowerside of the wall)

Proposed Driveway

Mandatory Zero Lot Line Boundary

Nominal Zero Lot Line Boundary

Notes:

- 1. This note is an integral part of this plan.
- 2. Finished surface contours, depth of fill contours, retaining wall details and proposed services provided by Calibre on 17-12-2021.
- 3. Location of retaining walls are indicative only. Site conditions will dictate construction limits to the material, location, length & thickness of these walls.
- 4. This plan has been prepared under the current legislation for the purpose of presales and should not be used for any other purpose. This plan may not contain all services which affect the subject lot and is based on design information only. This plan should not be used for any detailed designs. 5. Compaction of fill to be completed in accordance with
- AS3798-2007 under Level 1 supervision. 6. This plan has been prepared by Wolter Consulting Group Pty
- Ltd, Cadastral Surveyor to satisfy Section 11 of the Land Sales Act QLD 1984 (as amended).

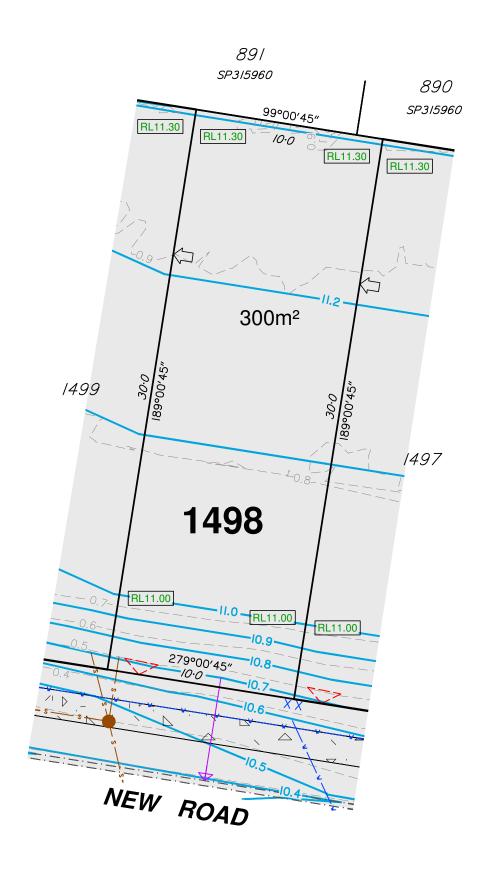


HORIZONTAL MERIDIAN MGA

LEVEL DATUM Scale 1:200 @A3 AHD.

DATE DRAWN 26-07-2022

DRAWING NO. SB3594 21-01-1497



For Proposed Lot 1498 Riverbank - Stage 21

Currently Described As

Locality: Local Authority: Part of Lot 1028 on SP321913 Caboolture South

Moreton Bay Regional

Legend:

N

— Depth of Fill Contours (0.2m Interval)

Finished Surface Contours (0.1m Interval)

Easement Boundary

Kerb Line

Sewer/Sewer Manhole

Stormwater/Stormwater Manhole

Stormwater Gully Trap Roofwater

Kerb Adapter

Water/Water Fitting

Water Meter Area to be Filled

RL57.32 Design Pad Level

Retaining Wall

Retaining Wall Height Average Retaining Wall Height (Retaining Wall Heights shown on the lowerside of the wall)

Proposed Driveway

Mandatory Zero Lot Line Boundary

Nominal Zero Lot Line Boundary

Notes:

- 1. This note is an integral part of this plan.
- 2. Finished surface contours, depth of fill contours, retaining wall details and proposed services provided by Calibre on 17-12-2021.
- 3. Location of retaining walls are indicative only. Site conditions will dictate construction limits to the material, location, length & thickness of these walls.
- 4. This plan has been prepared under the current legislation for the purpose of presales and should not be used for any other purpose. This plan may not contain all services which affect the subject lot and is based on design information only. This plan should not be used for any detailed designs.
- 5. Compaction of fill to be completed in accordance with AS3798-2007 under Level 1 supervision.
- 6. This plan has been prepared by Wolter Consulting Group Pty Ltd, Cadastral Surveyor to satisfy Section 11 of the Land Sales Act QLD 1984 (as amended).





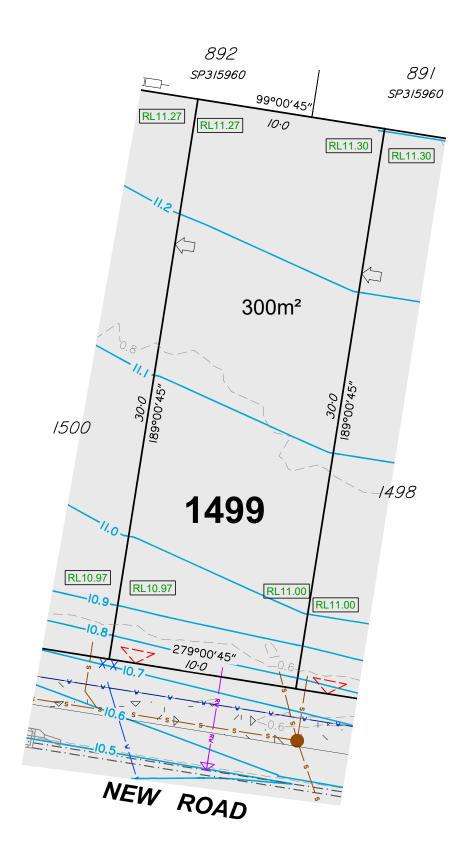


HORIZONTAL MERIDIAN MGA ليستلينينا Scale 1:200 @A3

LEVEL DATUM AHD.

DATE DRAWN 26-07-2022

DRAWING NO. SB3594 21-01-1498



For Proposed Lot 1499 Riverbank - Stage 21

Currently Described As

Locality: Local Authority:

N

Part of Lot 1028 on SP321913 Caboolture South

Legend:

Finished Surface Contours (0.1m Interval) — Depth of Fill Contours (0.2m Interval)

Moreton Bay Regional

Easement Boundary

Kerb Line

Sewer/Sewer Manhole

Stormwater/Stormwater Manhole Stormwater Gully Trap

Roofwater

Kerb Adapter Water/Water Fitting

> Water Meter Area to be Filled

RL57.32 Design Pad Level

-----Retaining Wall

Retaining Wall Height Average Retaining Wall Height (Retaining Wall Heights shown on the lowerside of the wall)

Proposed Driveway

Mandatory Zero Lot Line Boundary

Nominal Zero Lot Line Boundary

Notes:

- 1. This note is an integral part of this plan.
- 2. Finished surface contours, depth of fill contours, retaining wall details and proposed services provided by Calibre on 17-12-2021.
- 3. Location of retaining walls are indicative only. Site conditions will dictate construction limits to the material, location, length & thickness of these walls.
- 4. This plan has been prepared under the current legislation for the purpose of presales and should not be used for any other purpose. This plan may not contain all services which affect the subject lot and is based on design information only. This plan should not be used for any detailed designs.
- 5. Compaction of fill to be completed in accordance with AS3798-2007 under Level 1 supervision.
- 6. This plan has been prepared by Wolter Consulting Group Pty Ltd, Cadastral Surveyor to satisfy Section 11 of the Land Sales Act QLD 1984 (as amended).



Planning Urban Design Alandscape Environment A Surveying

HORIZONTAL MERIDIAN MGA

> LEVEL DATUM AHD.

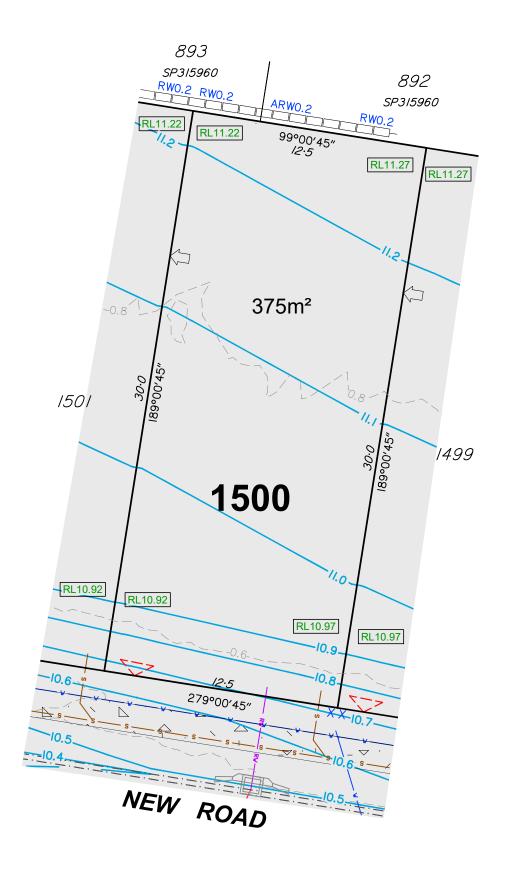
DATE DRAWN 31-08-2023

ليستلينينا

Scale 1:200

DRAWING NO. SB3594 21-01-1499

@A3



For Proposed Lot 1500 Riverbank - Stage 21

Currently Described As

Locality: Local Authority: Moreton Bay Regional

Part of Lot 1028 on SP321913 Caboolture South

Finished Surface Contours (0.1m Interval)

Legend:

N

— Depth of Fill Contours (0.2m Interval)

Easement Boundary

Kerb Line

Sewer/Sewer Manhole

Stormwater/Stormwater Manhole

Stormwater Gully Trap Roofwater

Kerb Adapter

Water/Water Fitting Water Meter

Area to be Filled RL57.32 Design Pad Level

Retaining Wall

Retaining Wall Height Average Retaining Wall Height (Retaining Wall Heights shown on the lowerside of the wall)

Proposed Driveway Mandatory Zero Lot Line Boundary

Nominal Zero Lot Line Boundary

Notes:

- 1. This note is an integral part of this plan.
- 2. Finished surface contours, depth of fill contours, retaining wall details and proposed services provided by Calibre on 17-12-2021.
- 3. Location of retaining walls are indicative only. Site conditions will dictate construction limits to the material, location, length & thickness of these walls.
- 4. This plan has been prepared under the current legislation for the purpose of presales and should not be used for any other purpose. This plan may not contain all services which affect the subject lot and is based on design information only. This plan should not be used for any detailed designs. 5. Compaction of fill to be completed in accordance with
- AS3798-2007 under Level 1 supervision. 6. This plan has been prepared by Wolter Consulting Group Pty Ltd, Cadastral Surveyor to satisfy Section 11 of the Land Sales Act QLD 1984 (as amended).



Planning Urban Design Alandscape Environment A Surveying

HORIZONTAL MERIDIAN MGA

> LEVEL DATUM AHD.

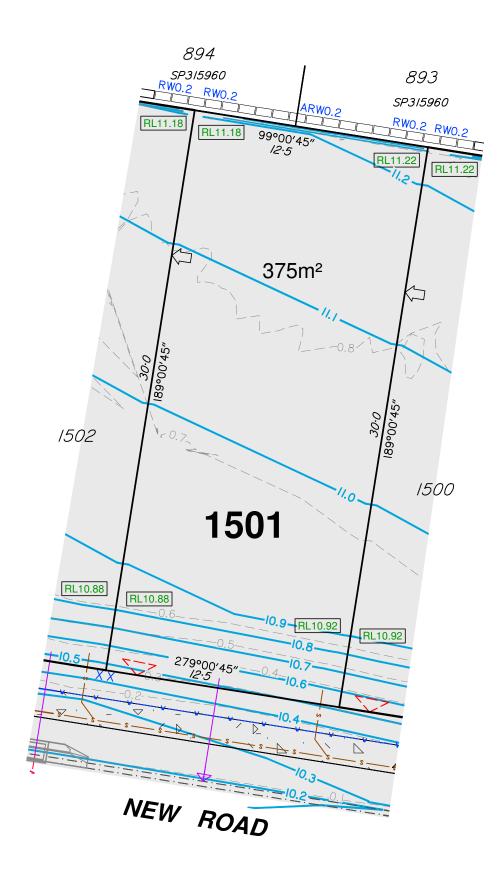
DATE DRAWN 31-08-2023

ليستلينينا

Scale 1:200

DRAWING NO. SB3594 21-01-1500

@A3



For Proposed Lot 1501 Riverbank - Stage 21

Currently Described As

Locality: Local Authority: Part of Lot 1028 on SP321913

Caboolture South Moreton Bay Regional

Legend:

N

Finished Surface Contours (0.1m Interval)Depth of Fill Contours (0.2m Interval)

---- Easement Boundary

Kerb Line

s — Sewer/Sewer Manhole

Stormwater Gully Trap

Roofwater

Kerb Adapter

Water/Water Fitting

Water Meter

Area to be Filled

RL57.32

Design Pad Level

- Retaining Wall

Retaining Wall Height Average Retaining Wall Height (Retaining Wall Heights shown on the lowerside of the wall)

Proposed Driveway

Mandatory Zero Lot Line Boundary

Nominal Zero Lot Line Boundary

Notes:

- 1. This note is an integral part of this plan.
- 2. Finished surface contours, depth of fill contours, retaining wall details and proposed services provided by Calibre on 17-12-2021.
- 3. Location of retaining walls are indicative only. Site conditions will dictate construction limits to the material, location, length & thickness of these walls.
- 4. This plan has been prepared under the current legislation for the purpose of presales and should not be used for any other purpose. This plan may not contain all services which affect the subject lot and is based on design information only. This plan should not be used for any detailed designs.

 5. Compaction of fill to be completed in accordance with
- AS3798-2007 under Level 1 supervision.
 6. This plan has been prepared by Wolter Consulting Group Pty Ltd, Cadastral Surveyor to satisfy Section 11 of the Land Sales Act QLD 1984 (as amended).

RIVERBANK





HORIZONTAL MERIDIAN MGA

LEVEL DATUM AHD.

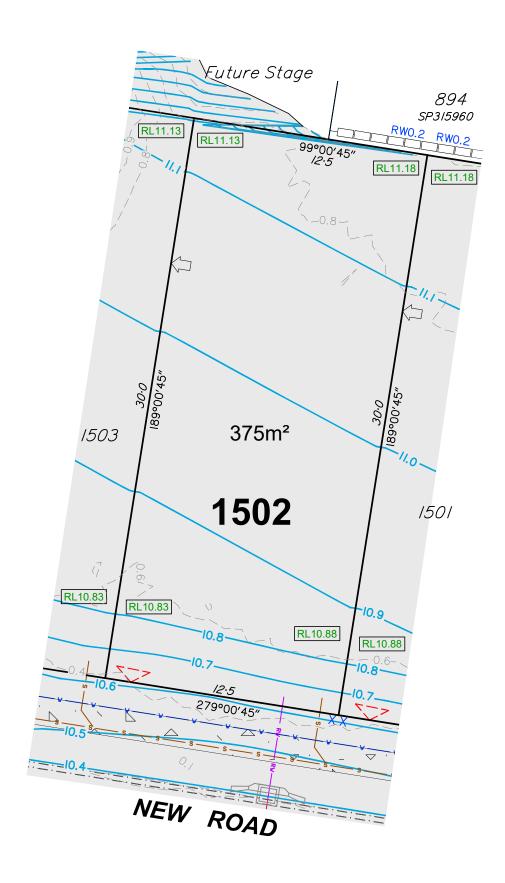
DATE DRAWN 26-07-2022

ليستلينينا

Scale 1:200

AWN DRAWING NO. 022 SB3594 21-01-1501

@A3



For Proposed Lot 1502 Riverbank - Stage 21

Currently Described As

Locality: Local Authority: Part of Lot 1028 on SP321913

Caboolture South Moreton Bay Regional

Legend:

N

Finished Surface Contours (0.1m Interval) — Depth of Fill Contours (0.2m Interval)

— Easement Boundary

Kerb Line

Sewer/Sewer Manhole Stormwater/Stormwater Manhole

Stormwater Gully Trap

Roofwater

Kerb Adapter Water/Water Fitting

Water Meter

Area to be Filled RL57.32

Design Pad Level

Retaining Wall

Retaining Wall Height Average Retaining Wall Height (Retaining Wall Heights shown on the lowerside of the wall)

Proposed Driveway

Mandatory Zero Lot Line Boundary

Nominal Zero Lot Line Boundary

Notes:

- 1. This note is an integral part of this plan.
- 2. Finished surface contours, depth of fill contours, retaining wall details and proposed services provided by Calibre on 17-12-2021.
- 3. Location of retaining walls are indicative only. Site conditions will dictate construction limits to the material, location, length & thickness of these walls.
- 4. This plan has been prepared under the current legislation for the purpose of presales and should not be used for any other purpose. This plan may not contain all services which affect the subject lot and is based on design information only. This plan should not be used for any detailed designs.
- 5. Compaction of fill to be completed in accordance with AS3798-2007 under Level 1 supervision.
- 6. This plan has been prepared by Wolter Consulting Group Pty
- Ltd, Cadastral Surveyor to satisfy Section 11 of the Land Sales Act QLD 1984 (as amended).







HORIZONTAL MERIDIAN MGA

> LEVEL DATUM AHD.

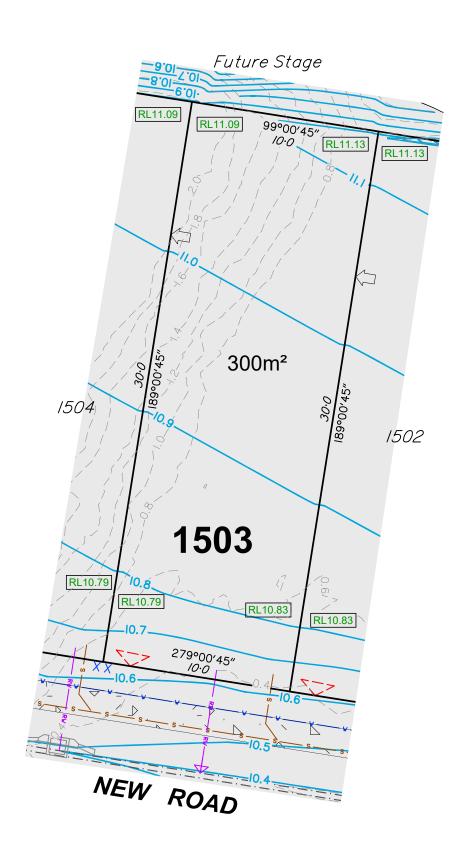
DATE DRAWN 31-08-2023

ليستلينينا

Scale 1:200

DRAWING NO. SB3594 21-01-1502

@A3



For Proposed Lot 1503 Riverbank - Stage 21

Currently Described As

Locality: Local Authority: Part of Lot 1028 on SP321913 Caboolture South

Finished Surface Contours (0.1m Interval)

Legend:

N

— Depth of Fill Contours (0.2m Interval)

Moreton Bay Regional

— Easement Boundary

Kerb Line

Sewer/Sewer Manhole Stormwater/Stormwater Manhole

Stormwater Gully Trap

Roofwater Kerb Adapter

Water/Water Fitting Water Meter

Area to be Filled

RL57.32 Design Pad Level

Retaining Wall

Retaining Wall Height Average Retaining Wall Height (Retaining Wall Heights shown on the lowerside of the wall)

Proposed Driveway

Mandatory Zero Lot Line Boundary

Nominal Zero Lot Line Boundary

Notes:

- 1. This note is an integral part of this plan.
- 2. Finished surface contours, depth of fill contours, retaining wall details and proposed services provided by Calibre on 17-12-2021.
- 3. Location of retaining walls are indicative only. Site conditions will dictate construction limits to the material, location, length & thickness of these walls.
- 4. This plan has been prepared under the current legislation for the purpose of presales and should not be used for any other purpose. This plan may not contain all services which affect the subject lot and is based on design information only. This plan should not be used for any detailed designs. 5. Compaction of fill to be completed in accordance with
- AS3798-2007 under Level 1 supervision. 6. This plan has been prepared by Wolter Consulting Group Pty Ltd, Cadastral Surveyor to satisfy Section 11 of the Land Sales Act QLD 1984 (as amended).



Planning Urban Design Alandscape Environment A Surveying

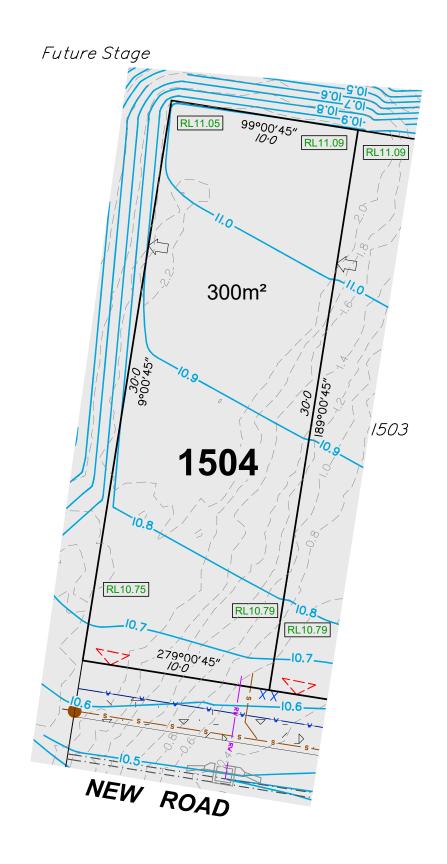
HORIZONTAL MERIDIAN

MGA ليستلينينا LEVEL DATUM Scale 1:200 @A3

DATE DRAWN 31-08-2023

DRAWING NO. SB3594 21-01-1503 **VERSION**

AHD.



For Proposed Lot 1504 Riverbank - Stage 21

Currently Described As

Locality: Local Authority: Part of Lot 1028 on SP321913 Caboolture South

Legend:

N

Finished Surface Contours (0.1m Interval) — Depth of Fill Contours (0.2m Interval)

Moreton Bay Regional

Easement Boundary

Kerb Line

Sewer/Sewer Manhole Stormwater/Stormwater Manhole

Stormwater Gully Trap

Roofwater

Kerb Adapter Water/Water Fitting

> Water Meter Area to be Filled

RL57.32 Design Pad Level

Retaining Wall

Retaining Wall Height Average Retaining Wall Height (Retaining Wall Heights shown on the lowerside of the wall)

Proposed Driveway

Mandatory Zero Lot Line Boundary

Nominal Zero Lot Line Boundary

Notes:

- 1. This note is an integral part of this plan.
- 2. Finished surface contours, depth of fill contours, retaining wall details and proposed services provided by Calibre on 17-12-2021.
- 3. Location of retaining walls are indicative only. Site conditions will dictate construction limits to the material, location, length & thickness of these walls.
- 4. This plan has been prepared under the current legislation for the purpose of presales and should not be used for any other purpose. This plan may not contain all services which affect the subject lot and is based on design information only. This plan should not be used for any detailed designs.
- 5. Compaction of fill to be completed in accordance with AS3798-2007 under Level 1 supervision.
- 6. This plan has been prepared by Wolter Consulting Group Pty Ltd, Cadastral Surveyor to satisfy Section 11 of the Land Sales Act QLD 1984 (as amended).





HORIZONTAL MERIDIAN MGA ليستلينينا

LEVEL DATUM AHD.

DATE DRAWN 31-08-2023

Scale 1:200

DRAWING NO. SB3594 21-01-1504

@A3