LEGEND Final surface contours based on A.H.D. at an interval of 0.25m, shown as: —— 60.0 — Where applicable, areas to be filled are shown as: Depth of fill, in metres, shown as: +0.5Finished surface design level, shown as: 60.0 Retaining wall and retaining wall height, shown on the lower side of the wall, have been taken from plans supplied by Colliers and shown as: Bin Pad Location shown as:

50 mm

ADDITIONAL NOTES:

The LOT dimensions and area shown hereon are subject to final field survey and also to the requirements of Council and any other authority which may have requirements under any relevant legislation

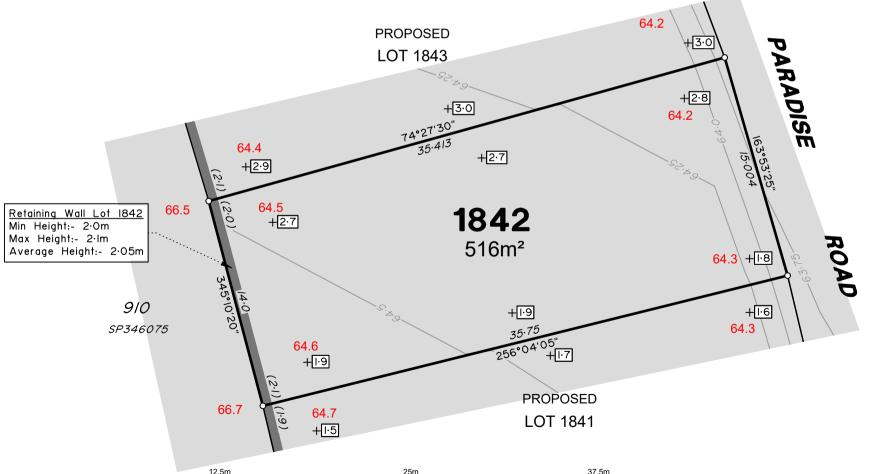
Final surface contours shown hereon have been supplied by Colliers.

Location of retaining walls are as shown on Engineering design drawings. Their as-constructed location may differ from their design location. Retaining wall heights have been supplied by Colliers. The engineering detail shown hereon are preliminary only and are subject to change in final design and statutory approvals

Compaction of any fill material placed on this site shall be completed to level one inspection and testing services in accordance with AS3798-2007.

Depth of fill values are calculated to the pre-development

Copyright © Veris Australia Pty Ltd February 2025.



100 lmm

150 mm SCALE BAR

FLAGSTONE PRECINCT 1 STAGE 4J

PEET FLAGSTONE CITY PTY LTD

IMPORTANT NOTES:

(These notes are an integral part of this plan)

This plan has been prepared for PEET LAGSTONE CITY PTY LTD for the purposes of A Disclosure Plan Under the Land Sales Act 1984 (as amended).

t is not to be used by any other person or corporation or for any other purposes and is subject to the following limitations:

Please refer to the approved Development Application for conditions relating to the LOT and to approved Operational Works drawings for services location and possible easements.

THESE DESIGNS AND DRAWINGS ARE COPYRIGHT AND ARE NOT TO BE USED OR REPRODUCED WITHOUT THE WRITTEN PERMISSION OF VERIS

Data Sources

Cadastral Boundaries 30109-LC-Master(DK) FS94 2014.dwg Engineering Design 24-0160_X_BASE_DESIGN STAGE 4J CAD BASE 20250129.dw

Final Surface Contours
FLAGSTONE - STAGE 4I and 4J - DISCLOSURE
INFO - 29 01 2025 - Design Tin.dwg

Depth of Fill

FLAGSTONE - STAGE 4I and 4J - DISCLOSURE INFO - 29 01 2025 - Depth Contours.dwg

Retaining Wall Heights FLAGSTONE - STAGE 4I and 4J - DISCLOSURE INFO - 29 01 2025 - EW Pads.dwg

Α	Original		13/02/2025	TEN
Issue	Revisions		Date	Drav
Loc	ality:	FLAGS	TONE	
Loc	al Authority:	LOGAN	I CITY CO	UNC
Hor	izontal Meridian:	MGA Z	one 56	
Ver	tical Level Datun	n: AHD D		
Sca	le:	1:250 (@ A4	
Des	igned:	Colliers		
Dra	wn:	TEM 13/02	2/2025	
Che	cked:	PL 24/02/2	025	
Plot	Date:	24 Feb, 2	025	
Con	puter File Ref: 30	109-StJ-DF	P-(A).dwg	

DISCLOSURE PLAN of Proposed LOT 1842 being part of Lot 910 on SP346075





BRISBANE (07) 3666 4700

WHITSUNDAYS CAIRNS (07) 4252 9400

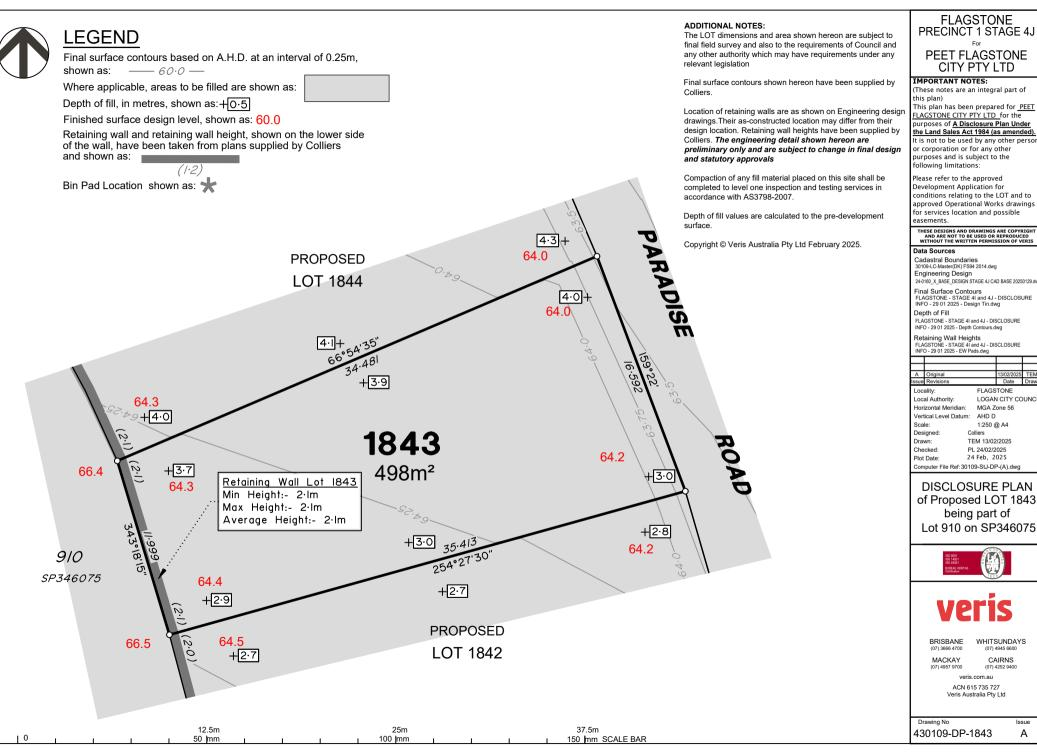
MACKAY

veris.com.au ACN 615 735 727

Veris Australia Pty Ltd

Drawing No 430109-DP-1842

Α



CITY PTY LTD

LAGSTONE CITY PTY LTD for the purposes of A Disclosure Plan Under the Land Sales Act 1984 (as amended).

t is not to be used by any other person or corporation or for any other purposes and is subject to the

Please refer to the approved Development Application for conditions relating to the LOT and to approved Operational Works drawings for services location and possible

THESE DESIGNS AND DRAWINGS ARE COPYRIGHT AND ARE NOT TO BE USED OR REPRODUCED WITHOUT THE WRITTEN PERMISSION OF VERIS

24-0160_X_BASE_DESIGN STAGE 4J CAD BASE 20250129.dw

FLAGSTONE - STAGE 4I and 4J - DISCLOSURE INFO - 29 01 2025 - EW Pads.dwg

Α	Original		13/02/2025	TE	
Issue	Revisions		Date	Dra	
Loc	ality:	FLAGS	TONE		
Loc	al Authority:	LOGAN	CITY CC	UN	
Hor	izontal Meridian	MGA Z	MGA Zone 56		
Ver	tical Level Datur	n: AHD D			
Sca	le:	1:250 (@ A4		
Des	igned:	Colliers			
Dra	wn:	TEM 13/02	2/2025		
Che	cked:	PL 24/02/2	025		
Plot	Date:	24 Feb, 2	025		
Con	nutor File Bof: 20	1100 C+1 D1	O (A) dwa		

DISCLOSURE PLAN of Proposed LOT 1843 being part of Lot 910 on SP346075





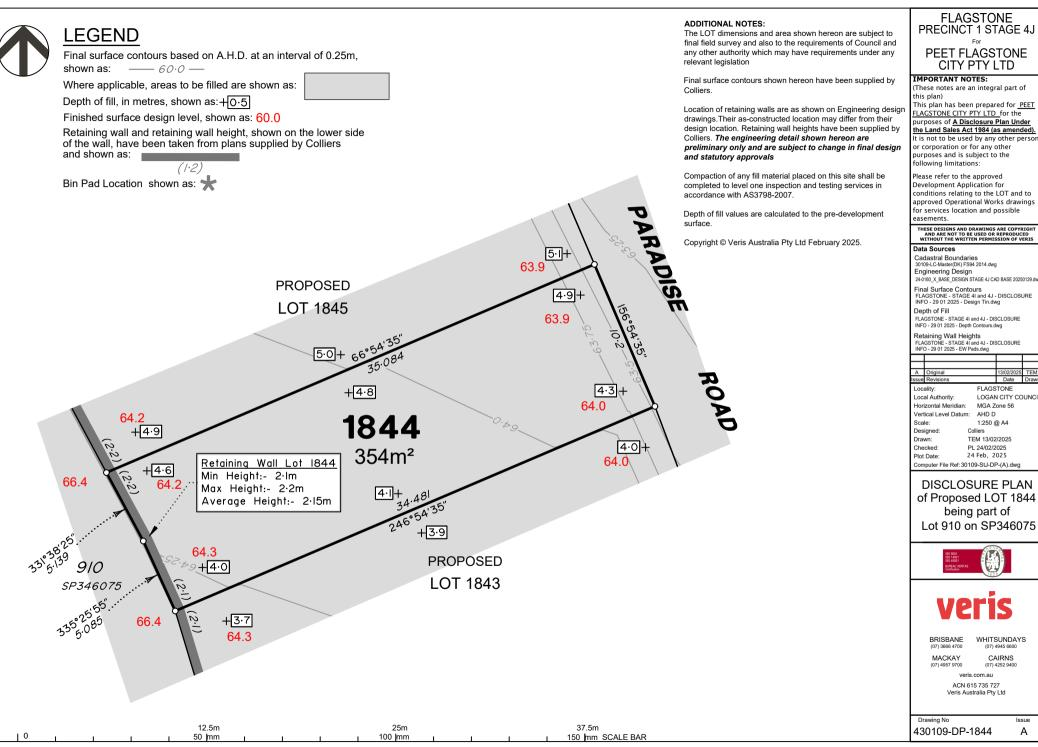
CAIRNS (07) 4252 9400

ACN 615 735 727

Issue

Α

430109-DP-1843



PEET FLAGSTONE CITY PTY LTD

LAGSTONE CITY PTY LTD for the purposes of A Disclosure Plan Under the Land Sales Act 1984 (as amended).

t is not to be used by any other person or corporation or for any other purposes and is subject to the

Please refer to the approved Development Application for conditions relating to the LOT and to approved Operational Works drawings for services location and possible

THESE DESIGNS AND DRAWINGS ARE COPYRIGHT AND ARE NOT TO BE USED OR REPRODUCED WITHOUT THE WRITTEN PERMISSION OF VERIS

FLAGSTONE - STAGE 4I and 4J - DISCLOSURE INFO - 29 01 2025 - EW Pads.dwg

	Original			13/02/2025	Ē
Issue	Revisions			Date	Drav
Loc	ality:		FLAGS	TONE	
Loc	al Authority:		LOGA	N CITY CO	UNC
Hor	izontal Meridian		MGA Z	one 56	
Verl	tical Level Datur	n:	AHD D		
Sca	le:		1:250 (@ A4	
Des	igned:	Coll	iers		
Drav	wn:	TEI	M 13/02	2/2025	
Che	cked:	PL	24/02/2	025	
Plot	Date:	24	Feb, 2	025	
Com	putor File Bof: 20	1100	CHIDI	D (A) dwa	

DISCLOSURE PLAN of Proposed LOT 1844 being part of Lot 910 on SP346075





WHITSUNDAYS CAIRNS

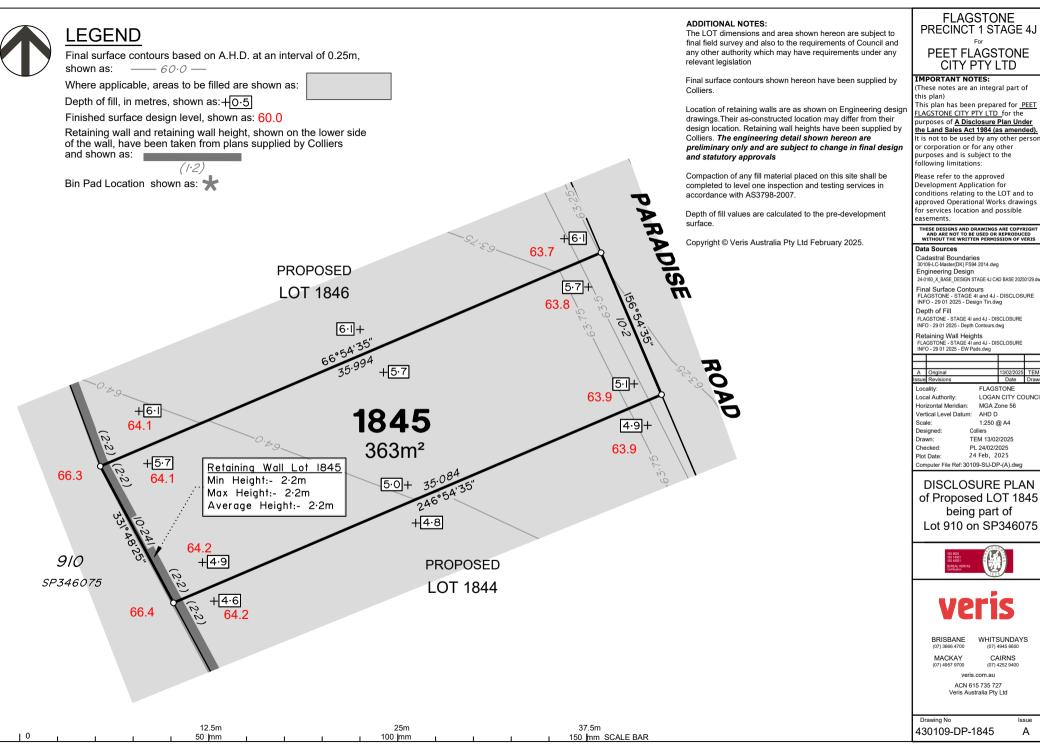
(07) 4252 9400 veris.com.au

ACN 615 735 727 Veris Australia Pty Ltd

430109-DP-1844

Α

Issue



CITY PTY LTD

LAGSTONE CITY PTY LTD for the purposes of A Disclosure Plan Under the Land Sales Act 1984 (as amended).

t is not to be used by any other person or corporation or for any other purposes and is subject to the

conditions relating to the LOT and to approved Operational Works drawings for services location and possible

FLAGSTONE - STAGE 4I and 4J - DISCLOSURE INFO - 29 01 2025 - EW Pads.dwg

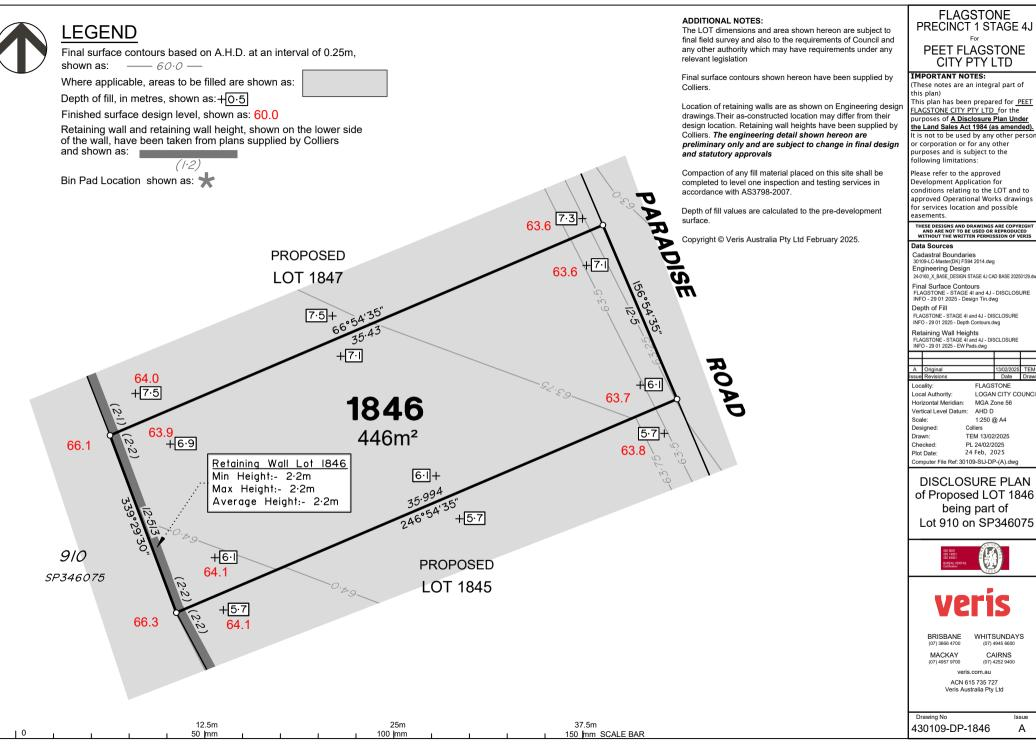
Α	Original			13/02/2025	TE
	Revisions			Date	Dra
Loc	ality:		FLAGS	TONE	
Loc	al Authority:		LOGAN	CITY CO	UNO
Hori	izontal Meridian		MGA Z	one 56	
Verl	tical Level Datur	n:	AHD D		
Sca	le:		1:250 @	@ A4	
Des	igned:	Col	liers		
Drav	wn:	TE	M 13/02	/2025	
Che	cked:		24/02/2		
Plot	Date:	24	Feb, 2	025	

DISCLOSURE PLAN of Proposed LOT 1845 being part of Lot 910 on SP346075





Α



CITY PTY LTD

LAGSTONE CITY PTY LTD for the purposes of A Disclosure Plan Under the Land Sales Act 1984 (as amended).

t is not to be used by any other person or corporation or for any other purposes and is subject to the

Please refer to the approved Development Application for conditions relating to the LOT and to approved Operational Works drawings for services location and possible

FLAGSTONE - STAGE 4I and 4J - DISCLOSURE INFO - 29 01 2025 - EW Pads.dwg

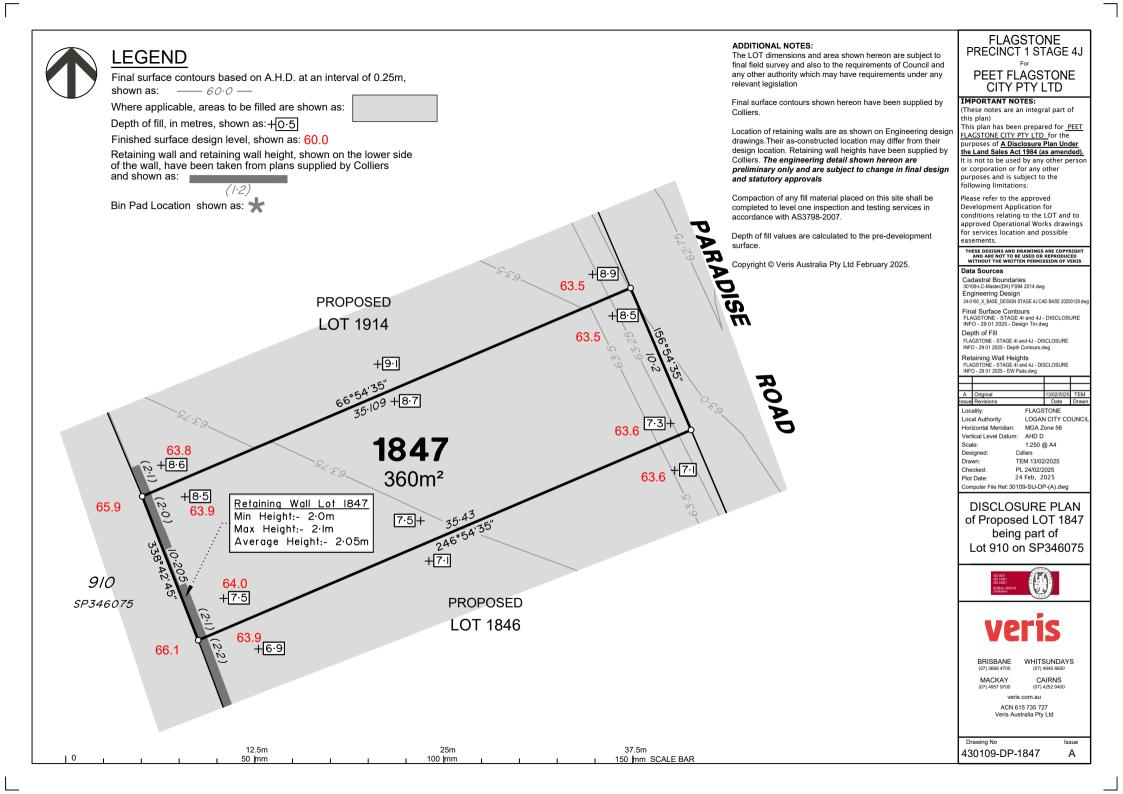
Α	Original			13/02/2025	TEI
Issue	Revisions			Date	Dra
Loc	ality:	F	LAGS	STONE	
Loc	al Authority:	L	OGA	N CITY CC	OUNC
Hor	izontal Meridian:		/IGA Z	one 56	
Ver	tical Level Datur	n: A	NHD D	1	
Sca	le:	1	:250 (@ A4	
Des	igned:	Collie	rs		
Dra	wn:	TEM	13/02	2/2025	
Che	cked:	PL 2	4/02/2	2025	
Plot	Date:	24 F	eb, 2	025	
_		1100			

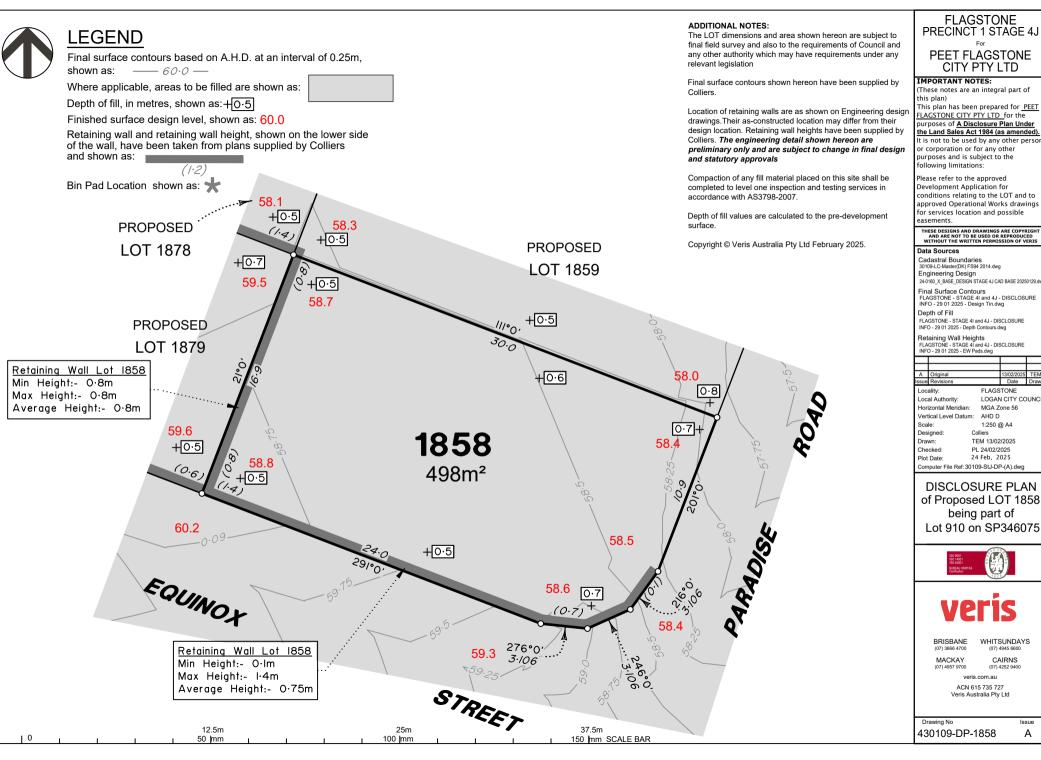
DISCLOSURE PLAN of Proposed LOT 1846 being part of Lot 910 on SP346075





WHITSUNDAYS





PEET FLAGSTONE CITY PTY LTD

LAGSTONE CITY PTY LTD for the ourposes of A Disclosure Plan Under the Land Sales Act 1984 (as amended).

t is not to be used by any other person or corporation or for any other purposes and is subject to the

Please refer to the approved Development Application for conditions relating to the LOT and to approved Operational Works drawings for services location and possible

THESE DESIGNS AND DRAWINGS ARE COPYRIGHT AND ARE NOT TO BE USED OR REPRODUCED WITHOUT THE WRITTEN PERMISSION OF VERIS

24-0160_X_BASE_DESIGN STAGE 4J CAD BASE 20250129.dw

Final Surface Contours
FLAGSTONE - STAGE 4I and 4J - DISCLOSURE
INFO - 29 01 2025 - Design Tin.dwg

FLAGSTONE - STAGE 4I and 4J - DISCLOSURE INFO - 29 01 2025 - Depth Contours.dwg

FLAGSTONE - STAGE 4I and 4J - DISCLOSURE INFO - 29 01 2025 - EW Pads.dwg

Δ	Original		13/02/2025	TE	
Issue	Revisions		Date	Dra	
Loc	ality:	FLAGS	TONE		
Loc	al Authority:	LOGAN	CITY CO	UN	
Hor	izontal Meridian	MGA Z	MGA Zone 56		
Ver	tical Level Datur	n: AHD D			
Sca	ile:	1:250 (@ A4		
Des	signed:	Colliers			
Dra	wn:	TEM 13/02	2/2025		
Che	ecked:	PL 24/02/2			
Plot	Date:	24 Feb, 2	025		

DISCLOSURE PLAN of Proposed LOT 1858 being part of Lot 910 on SP346075



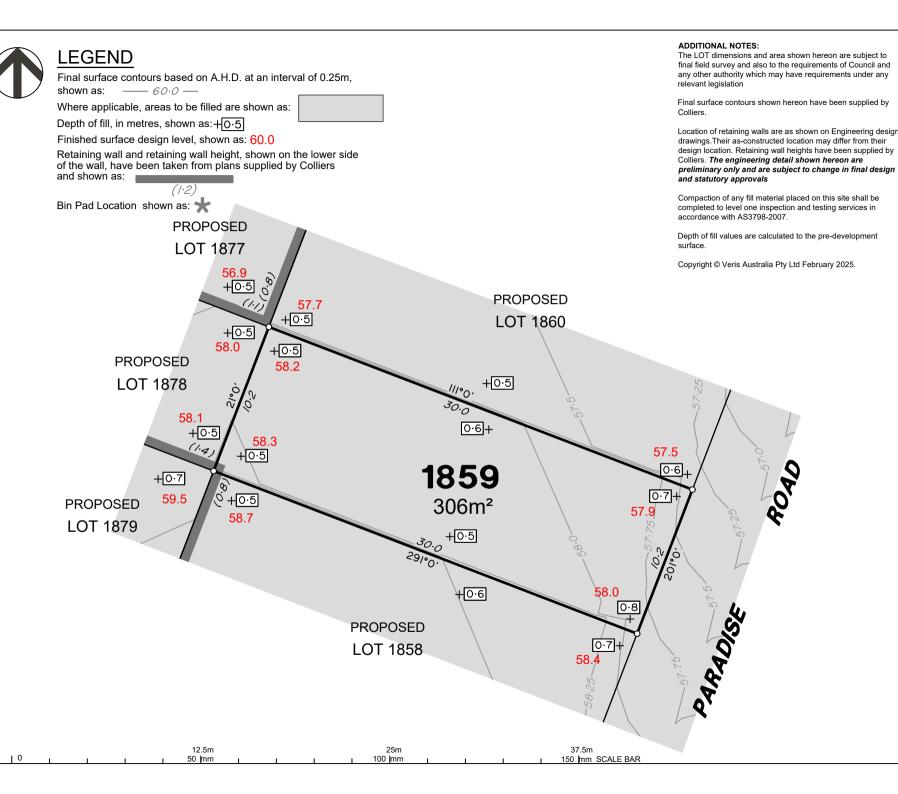


WHITSUNDAYS

CAIRNS (07) 4252 9400

ACN 615 735 727 Veris Australia Pty Ltd

Α



PEET FLAGSTONE CITY PTY LTD

IMPORTANT NOTES:

(These notes are an integral part of this plan) This plan has been prepared for PEET

LAGSTONE CITY PTY LTD for the ourposes of A Disclosure Plan Under the Land Sales Act 1984 (as amended).

t is not to be used by any other person or corporation or for any other purposes and is subject to the following limitations:

Please refer to the approved Development Application for conditions relating to the LOT and to approved Operational Works drawings for services location and possible easements.

THESE DESIGNS AND DRAWINGS ARE COPYRIGHT AND ARE NOT TO BE USED OR REPRODUCED WITHOUT THE WRITTEN PERMISSION OF VERIS

Data Sources

Cadastral Boundaries 30109-LC-Master(DK) FS94 2014.dwg Engineering Design 24-0160_X_BASE_DESIGN STAGE 4J CAD BASE 20250129.dw

Final Surface Contours
FLAGSTONE - STAGE 4I and 4J - DISCLOSURE
INFO - 29 01 2025 - Design Tin.dwg

Depth of Fill

FLAGSTONE - STAGE 4I and 4J - DISCLOSURE INFO - 29 01 2025 - Depth Contours.dwg

Retaining Wall Heights FLAGSTONE - STAGE 4I and 4J - DISCLOSURE INFO - 29 01 2025 - EW Pads.dwg

	Original		13/02/2025	TEM
Issue	Revisions		Date	Draw
Loc	ality:	FLAGS	TONE	
Loc	al Authority:	LOGAN	CITY CO	UNC
Hori	izontal Meridian:	MGA Z	one 56	
Verl	tical Level Datum	i: AHD D		
Sca	le:	1:250 @	@ A4	
Doc	ianod:	Colliere		

TEM 13/02/2025 Drawn: PL 24/02/2025 Checked 24 Feb. 2025 Plot Date: Computer File Ref: 30109-StJ-DP-(A).dwg

DISCLOSURE PLAN of Proposed LOT 1859 being part of Lot 910 on SP346075





BRISBANE

WHITSUNDAYS

CAIRNS (07) 4252 9400

Issue

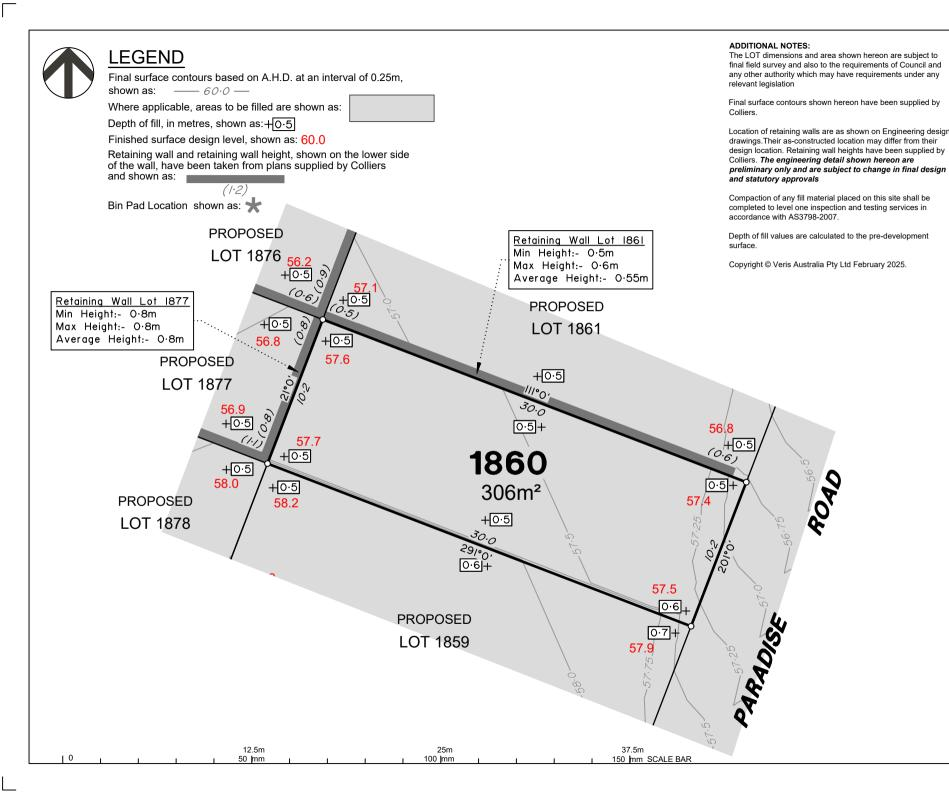
MACKAY

veris.com.au ACN 615 735 727

Veris Australia Pty Ltd

Drawing No 430109-DP-1859

Α



For

PEET FLAGSTONE CITY PTY LTD

IMPORTANT NOTES:

(These notes are an integral part of this plan)

This plan has been prepared for <u>PEET</u> FLAGSTONE CITY PTY LTD for the purposes of <u>A Disclosure Plan Under</u> the Land Sales Act 1984 (as amended).

It is not to be used by any other person or corporation or for any other purposes and is subject to the following limitations:

Please refer to the approved Development Application for conditions relating to the LOT and to approved Operational Works drawings for services location and possible easements.

THESE DESIGNS AND DRAWINGS ARE COPYRIGHT AND ARE NOT TO BE USED OR REPRODUCED WITHOUT THE WRITTEN PERMISSION OF VERIS

Data Sources

Cadastral Boundaries 30109-LC-Master(DK) FS94 2014.dwg Engineering Design

24-0160_X_BASE_DESIGN STAGE 4J CAD BASE 20250129.dw

Final Surface Contours
FLAGSTONE - STAGE 4I and 4J - DISCLOSURE
INFO - 29 01 2025 - Design Tin.dwg

Depth of Fill

FLAGSTONE - STAGE 4I and 4J - DISCLOSURE INFO - 29 01 2025 - Depth Contours.dwg

Retaining Wall Heights FLAGSTONE - STAGE 4I and 4J - DISCLOSURE INFO - 29 01 2025 - EW Pads.dwg

Α	Original		13/02/2025	TEM
Issue	Revisions		Date	Drawn
Loc	ality:	FLAGS	TONE	
Loc	al Authority:	LOGAN	CITY CC	UNCIL
Hor	izontal Meridian	MGA Z	one 56	
Ver	tical Level Datur	n: AHD D		
Sca	ile:	1:250 (@ A4	
Des	signed:	Colliers		
Dra	wn:	TEM 13/02	2/2025	
Che	ecked:	PL 24/02/2	025	
Plot	Date:	24 Feb, 2	025	
Con	nouter File Ref: 30	110-St LDI	D _v (A) dwa	

DISCLOSURE PLAN of Proposed LOT 1860 being part of Lot 910 on SP346075





BRISBANE (07) 3666 4700

WHITSUNDAYS (07) 4945 6600

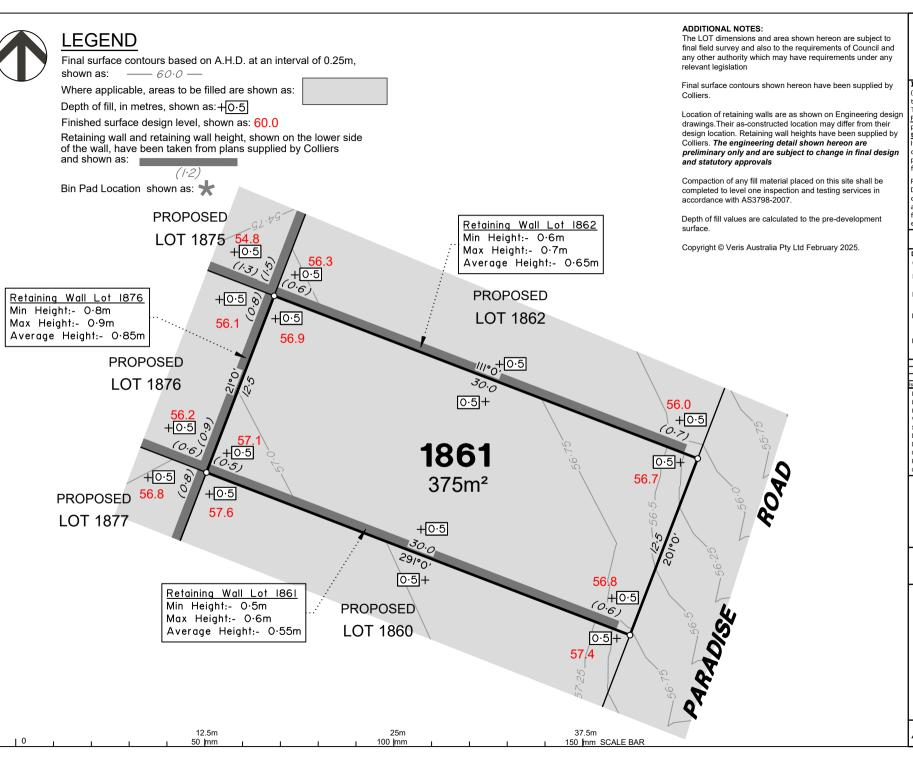
MACKAY (07) 4957 9700

CAIRNS 00 (07) 4252 9400 veris.com.au

ACN 615 735 727 Veris Australia Pty Ltd

Drawing No 430109-DP-1860

lssue A



For

PEET FLAGSTONE CITY PTY LTD

IMPORTANT NOTES:

(These notes are an integral part of this plan)

This plan has been prepared for <u>PEET</u> FLAGSTONE CITY PTY LTD for the purposes of <u>A Disclosure Plan Under</u> the Land Sales Act 1984 (as amended).

It is not to be used by any other person or corporation or for any other purposes and is subject to the following limitations:

Please refer to the approved Development Application for conditions relating to the LOT and to approved Operational Works drawings for services location and possible easements.

THESE DESIGNS AND DRAWINGS ARE COPYRIGHT AND ARE NOT TO BE USED OR REPRODUCED WITHOUT THE WRITTEN PERMISSION OF VERIS

Data Sources

Cadastral Boundaries 30109-LC-Master(DK) FS94 2014.dwg Engineering Design 24-0160_X_BASE_DESIGN STAGE 4J CAD BASE 20250129.dw

Final Surface Contours
FLAGSTONE - STAGE 4I and 4J - DISCLOSURE
INFO - 29 01 2025 - Design Tin.dwg

Depth of Fill

FLAGSTONE - STAGE 4I and 4J - DISCLOSURE INFO - 29 01 2025 - Depth Contours.dwg

Retaining Wall Heights FLAGSTONE - STAGE 4I and 4J - DISCLOSURE INFO - 29 01 2025 - EW Pads.dwg

Α	Original		13/02/2025	TEI
Issue	Revisions		Date	Dra
Loc	ality:	FLAGS	STONE	
Loc	al Authority:	LOGA	N CITY CC	UNC
Hori	izontal Meridian:	MGA 2	one 56	
Verl	tical Level Datun	n: AHD [)	
Sca	le:	1:250	@ A4	
Des	igned:	Colliers		
Drav	wn:	TEM 13/0	2/2025	
Che	cked:	PL 24/02/2	2025	
Plot	Date:	24 Feb, 2	025	
Com	nputer File Ref: 30	109-StJ-D	P-(A).dwg	

DISCLOSURE PLAN of Proposed LOT 1861 being part of Lot 910 on SP346075





BRISBANE (07) 3666 4700

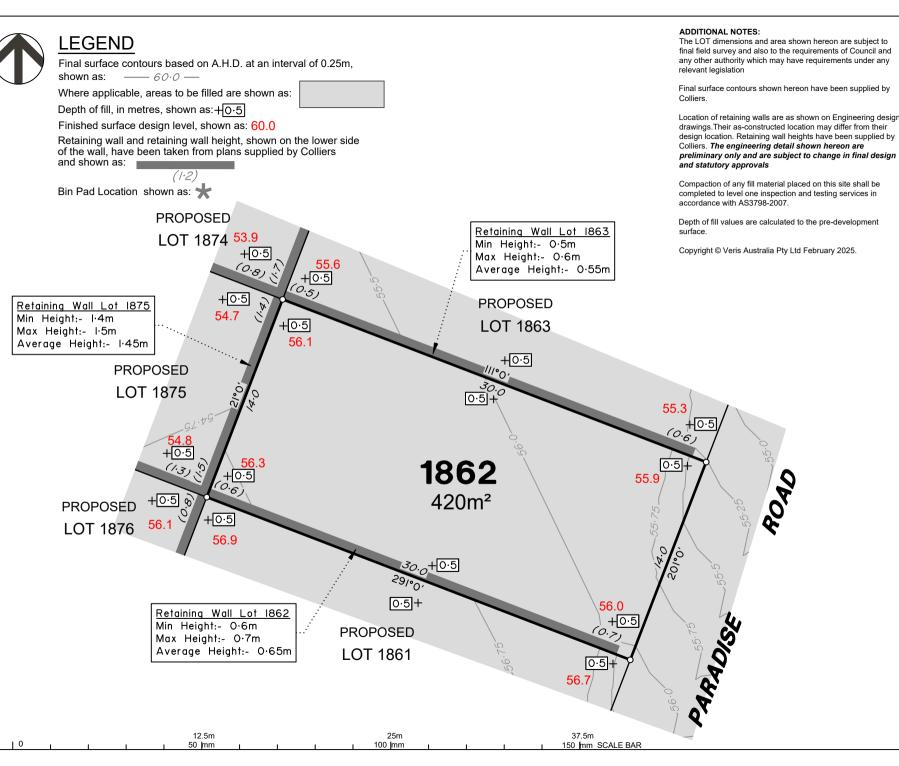
WHITSUNDAYS (07) 4945 6600

MACKAY CAIRNS (07) 4957 9700 (07) 4252 9400

veris.com.au

ACN 615 735 727 Veris Australia Pty Ltd

Drawing No 430109-DP-1861 Issue A



For

PEET FLAGSTONE CITY PTY LTD

IMPORTANT NOTES:

(These notes are an integral part of this plan) This plan has been prepared for <u>PEET</u>

FLAGSTONE CITY PTY LTD for the purposes of <u>A Disclosure Plan Under</u> the Land Sales Act 1984 (as amended).

It is not to be used by any other person or corporation or for any other purposes and is subject to the following limitations:

Please refer to the approved Development Application for conditions relating to the LOT and to approved Operational Works drawings for services location and possible easements.

THESE DESIGNS AND DRAWINGS ARE COPYRIGHT AND ARE NOT TO BE USED OR REPRODUCED WITHOUT THE WRITTEN PERMISSION OF VERIS

Data Sources

Cadastral Boundaries 30109-LC-Master(DK) FS94 2014.dwg Engineering Design 24-0160_X_BASE_DESIGN STAGE 4J CAD BASE 20250129.dw

Final Surface Contours FLAGSTONE - STAGE 4I and 4J - DISCLOSURE INFO - 29 01 2025 - Design Tin.dwg

Depth of Fill

FLAGSTONE - STAGE 4I and 4J - DISCLOSURE INFO - 29 01 2025 - Depth Contours.dwg

Retaining Wall Heights FLAGSTONE - STAGE 4I and 4J - DISCLOSURE INFO - 29 01 2025 - EW Pads.dwg

	Original		13/02/2025	TE
Issue	Revisions		Date	Dra
Loc	ality:	FLAGS	TONE	
Loc	al Authority:	LOGAN	CITY CO	UN
Hor	izontal Meridian	MGA Z	one 56	
Ver	tical Level Datur	n: AHD D		
Sca	le:	1:250 (@ A4	
Des	igned:	Colliers		
Dra	wn:	TEM 13/02	2/2025	
Che	cked:	PL 24/02/2	025	
Plot	Date:	24 Feb, 2	025	
Con	nouter File Ref: 30	109-St.I-DE	P-(A).dwa	

DISCLOSURE PLAN of Proposed LOT 1862 being part of Lot 910 on SP346075





BRISBANE (07) 3666 4700

WHITSUNDAYS (07) 4945 6600

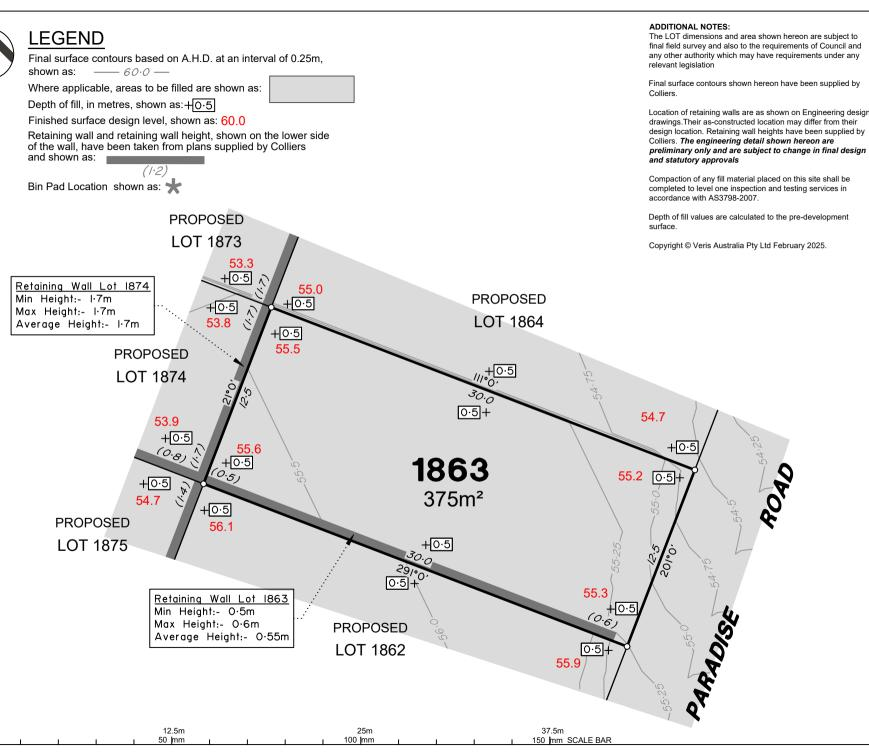
MACKAY CAIRNS (07) 4957 9700 (07) 4252 9400

veris.com.au

ACN 615 735 727 Veris Australia Pty Ltd

Drawing No 430109-DP-1862

DP-1862



For

PEET FLAGSTONE CITY PTY LTD

IMPORTANT NOTES:

(These notes are an integral part of this plan)

This plan has been prepared for <u>PEET</u> FLAGSTONE CITY PTY LTD for the purposes of <u>A Disclosure Plan Under</u> the Land Sales Act 1984 (as amended).

It is not to be used by any other person or corporation or for any other purposes and is subject to the following limitations:

Please refer to the approved Development Application for conditions relating to the LOT and to approved Operational Works drawings for services location and possible easements.

THESE DESIGNS AND DRAWINGS ARE COPYRIGHT AND ARE NOT TO BE USED OR REPRODUCED WITHOUT THE WRITTEN PERMISSION OF VERIS

Data Sources

Cadastral Boundaries 30109-LC-Master(DK) FS94 2014.dwg Engineering Design

24-0160_X_BASE_DESIGN STAGE 4J CAD BASE 20250129.dw

Final Surface Contours
FLAGSTONE - STAGE 4I and 4J - DISCLOSURE
INFO - 29 01 2025 - Design Tin.dwg

Depth of Fill

FLAGSTONE - STAGE 4I and 4J - DISCLOSURE INFO - 29 01 2025 - Depth Contours.dwg

Retaining Wall Heights FLAGSTONE - STAGE 4I and 4J - DISCLOSURE INFO - 29 01 2025 - EW Pads.dwg

Α	Original			13/02/2025	TE
Issue	Revisions			Date	Dra
Loc	ality:		FLAGS	STONE	
Loc	al Authority:		LOGA	N CITY CC	UN
Hor	izontal Meridian		MGA Z	one 56	
Ver	tical Level Datur	n:	AHD D	1	
Sca	le:		1:250 (@ A4	
Des	igned:	Col	liers		
Dra	wn:	TE	M 13/02	2/2025	
Che	cked:	PL	24/02/2	2025	
Plot	Date:	24	Feb, 2	025	
Con	nouter File Ref: 30	010	9-St.I-DI	P-(A) dwa	

DISCLOSURE PLAN of Proposed LOT 1863 being part of Lot 910 on SP346075





BRISBANE (07) 3666 4700

WHITSUNDAYS (07) 4945 6600

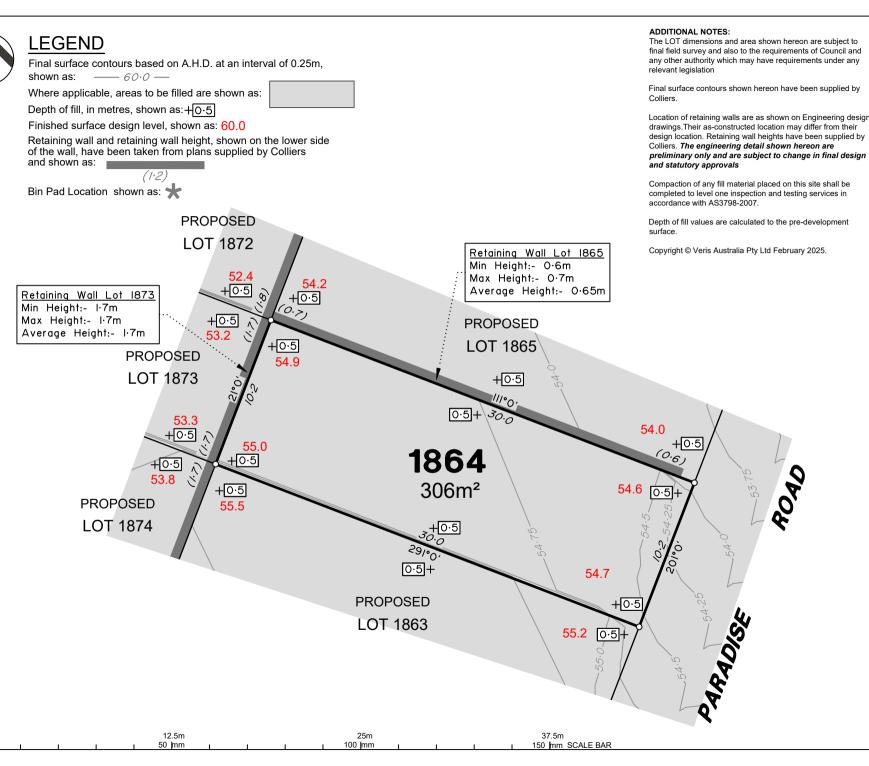
MACKAY CAIRNS

veris.com.au

ACN 615 735 727 Veris Australia Pty Ltd

Drawing No 430109-DP-1863

9-DP-1863 A



For

PEET FLAGSTONE CITY PTY LTD

IMPORTANT NOTES:

(These notes are an integral part of this plan)

This plan has been prepared for <u>PEET</u> FLAGSTONE CITY PTY LTD for the purposes of <u>A Disclosure Plan Under</u> the Land Sales Act 1984 (as amended).

It is not to be used by any other person or corporation or for any other purposes and is subject to the following limitations:

Please refer to the approved Development Application for conditions relating to the LOT and to approved Operational Works drawings for services location and possible easements.

THESE DESIGNS AND DRAWINGS ARE COPYRIGHT AND ARE NOT TO BE USED OR REPRODUCED WITHOUT THE WRITTEN PERMISSION OF VERIS

Data Sources

Cadastral Boundaries 30109-LC-Master(DK) FS94 2014.dwg Engineering Design

24-0160_X_BASE_DESIGN STAGE 4J CAD BASE 20250129.dw

Final Surface Contours
FLAGSTONE - STAGE 4I and 4J - DISCLOSURE
INFO - 29 01 2025 - Design Tin.dwg

Depth of Fill

FLAGSTONE - STAGE 4I and 4J - DISCLOSURE INFO - 29 01 2025 - Depth Contours.dwg

Retaining Wall Heights FLAGSTONE - STAGE 4I and 4J - DISCLOSURE INFO - 29 01 2025 - EW Pads.dwg

	Original		13/02/2025	TE
Issue	Revisions		Date	Dra
Loc	ality:	FLAGS	STONE	
Loc	al Authority:	LOGA	N CITY CC	UN
Hor	izontal Meridian:	MGA 2	one 56	
Verl	tical Level Datun	n: AHD D		
Sca	le:	1:250	@ A4	
Des	igned:	Colliers		
Drav	wn:	TEM 13/02	2/2025	
Che	cked:	PL 24/02/2	2025	
Plot	Date:	24 Feb, 2	025	
Com	nuter File Ref- 30	110-St LD	P-(A) dwa	

DISCLOSURE PLAN of Proposed LOT 1864 being part of Lot 910 on SP346075





BRISBANE (07) 3666 4700

WHITSUNDAYS (07) 4945 6600

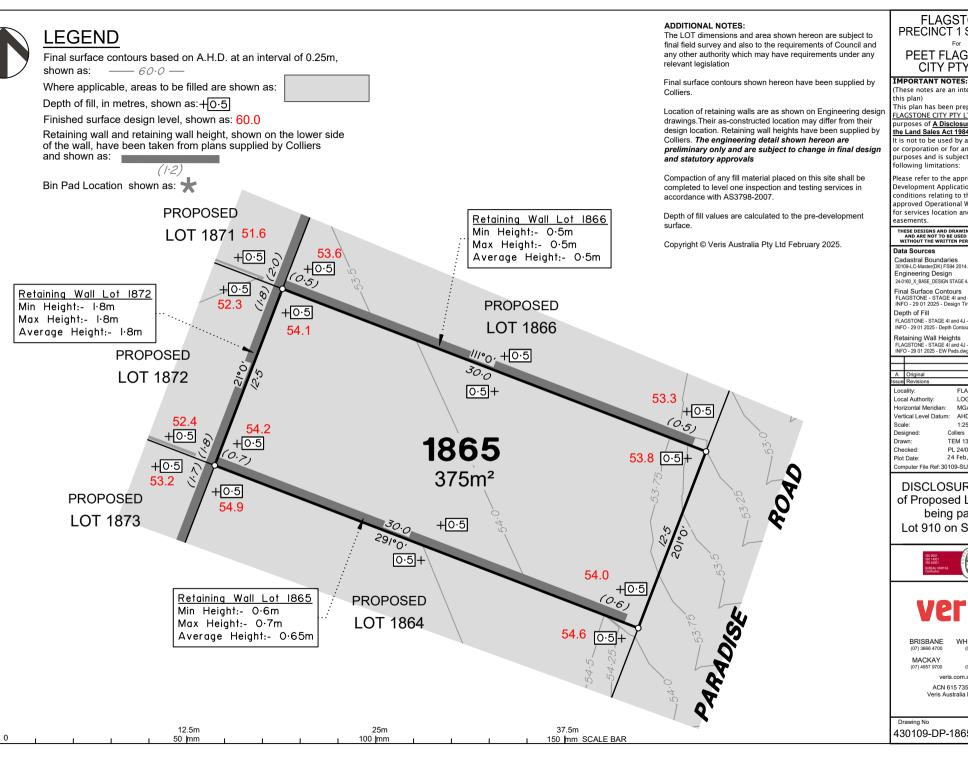
MACKAY (07) 4957 9700

CAIRNS 00 (07) 4252 9400 veris.com.au

ACN 615 735 727 Veris Australia Pty Ltd

Drawing No 430109-DP-1864

64 A



PEET FLAGSTONE CITY PTY LTD

(These notes are an integral part of

This plan has been prepared for PEET LAGSTONE CITY PTY LTD for the ourposes of A Disclosure Plan Under the Land Sales Act 1984 (as amended)

t is not to be used by any other person or corporation or for any other purposes and is subject to the following limitations:

Please refer to the approved Development Application for conditions relating to the LOT and to approved Operational Works drawings for services location and possible

THESE DESIGNS AND DRAWINGS ARE COPYRIGHT AND ARE NOT TO BE USED OR REPRODUCED WITHOUT THE WRITTEN PERMISSION OF VERIS

Cadastral Boundaries 30109-LC-Master(DK) FS94 2014.dwg Engineering Design 24-0160_X_BASE_DESIGN STAGE 4J CAD BASE 20250129.dw

Final Surface Contours
FLAGSTONE - STAGE 4I and 4J - DISCLOSURE
INFO - 29 01 2025 - Design Tin.dwg

FLAGSTONE - STAGE 4I and 4J - DISCLOSURE INFO - 29 01 2025 - Depth Contours.dwg

Retaining Wall Heights FLAGSTONE - STAGE 4I and 4J - DISCLOSURE INFO - 29 01 2025 - EW Pads.dwg

Α	Original		13/02/2025	TE
Issue	Revisions		Date	Dra
Loc	ality:	FLAGS	TONE	
Loc	al Authority:	LOGAN	I CITY CO	UN
Hori	izontal Meridian:	MGA Z	one 56	
Verl	tical Level Datun	n: AHD D		
Sca	le:	1:250 (@ A4	
Des	igned:	Colliers		
Drav	wn:	TEM 13/02	2/2025	
Che	cked:	PL 24/02/2	025	
Plot	Date:	24 Feb, 2	025	
Com	puter File Ref: 30	0109-StJ-DI	P-(A).dwg	

DISCLOSURE PLAN of Proposed LOT 1865 being part of Lot 910 on SP346075





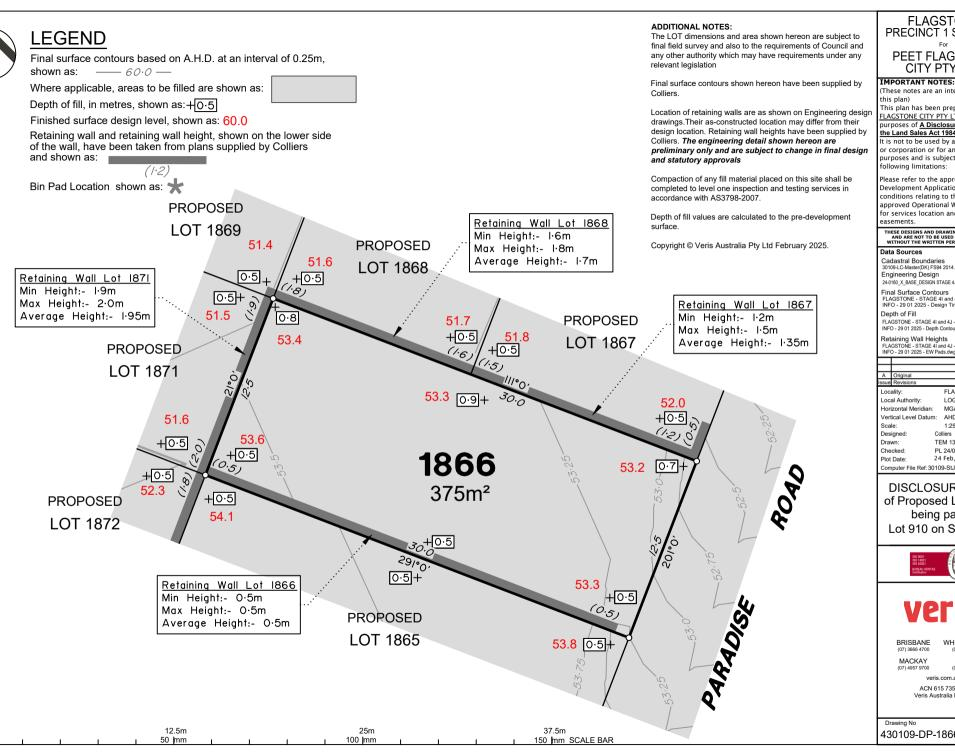
BRISBANE

WHITSUNDAYS CAIRNS

(07) 4252 9400

veris.com.au ACN 615 735 727 Veris Australia Pty Ltd

430109-DP-1865



PEET FLAGSTONE CITY PTY LTD

(These notes are an integral part of

This plan has been prepared for PEET LAGSTONE CITY PTY LTD for the ourposes of A Disclosure Plan Under the Land Sales Act 1984 (as amended)

t is not to be used by any other person or corporation or for any other purposes and is subject to the following limitations:

Please refer to the approved Development Application for conditions relating to the LOT and to approved Operational Works drawings for services location and possible

THESE DESIGNS AND DRAWINGS ARE COPYRIGHT AND ARE NOT TO BE USED OR REPRODUCED WITHOUT THE WRITTEN PERMISSION OF VERIS

Cadastral Boundaries 30109-LC-Master(DK) FS94 2014.dwg Engineering Design

24-0160_X_BASE_DESIGN STAGE 4J CAD BASE 20250129.dw Final Surface Contours
FLAGSTONE - STAGE 4I and 4J - DISCLOSURE
INFO - 29 01 2025 - Design Tin.dwg

FLAGSTONE - STAGE 4I and 4J - DISCLOSURE INFO - 29 01 2025 - Depth Contours.dwg Retaining Wall Heights

FLAGSTONE - STAGE 4I and 4J - DISCLOSURE INFO - 29 01 2025 - EW Pads.dwg

	Original		13/02/2025	TE
Issue	Revisions		Date	Dra
Loc	ality:	FLAGS	TONE	
Loc	al Authority:	LOGAN	CITY CO	UN
Hor	izontal Meridian	MGA Z	one 56	
Ver	tical Level Datur	n: AHD D		
Sca	le:	1:250 (@ A4	
Des	igned:	Colliers		
Dra	wn:	TEM 13/02	2/2025	
Che	cked:	PL 24/02/2	025	
Plot	Date:	24 Feb, 2	025	
Con	nouter File Ref: 30	109-St.I-DE	P-(A).dwa	

DISCLOSURE PLAN of Proposed LOT 1866 being part of Lot 910 on SP346075





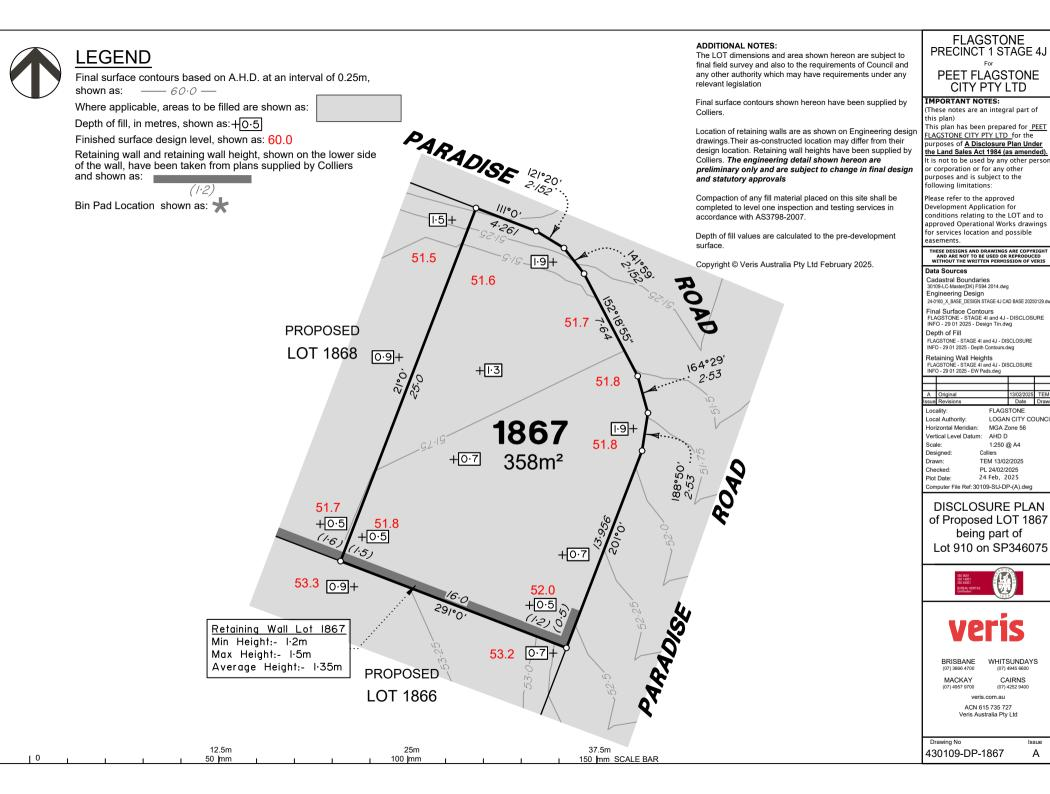
WHITSUNDAYS

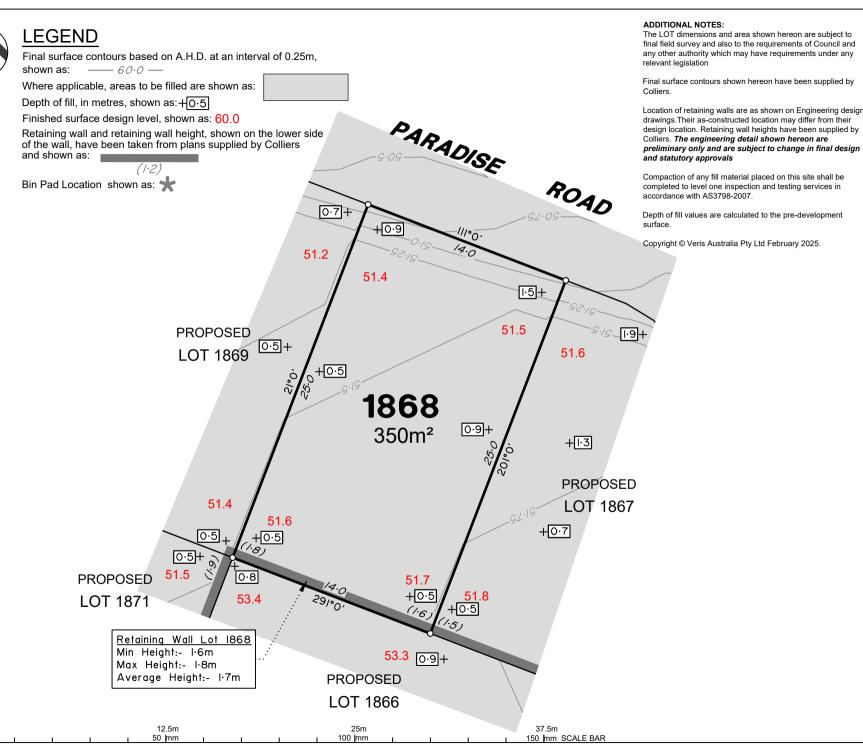
MACKAY

CAIRNS (07) 4252 9400 veris.com.au

ACN 615 735 727 Veris Australia Pty Ltd

430109-DP-1866 Α





PEET FLAGSTONE CITY PTY LTD

IMPORTANT NOTES:

(These notes are an integral part of this plan)

This plan has been prepared for PEET LAGSTONE CITY PTY LTD for the ourposes of A Disclosure Plan Under the Land Sales Act 1984 (as amended).

t is not to be used by any other person or corporation or for any other purposes and is subject to the following limitations:

Please refer to the approved Development Application for conditions relating to the LOT and to approved Operational Works drawings for services location and possible easements.

THESE DESIGNS AND DRAWINGS ARE COPYRIGHT AND ARE NOT TO BE USED OR REPRODUCED WITHOUT THE WRITTEN PERMISSION OF VERIS

Data Sources

Cadastral Boundaries 30109-LC-Master(DK) FS94 2014.dwg Engineering Design

24-0160_X_BASE_DESIGN STAGE 4J CAD BASE 20250129.dw Final Surface Contours
FLAGSTONE - STAGE 4I and 4J - DISCLOSURE
INFO - 29 01 2025 - Design Tin.dwg

Depth of Fill

FLAGSTONE - STAGE 4I and 4J - DISCLOSURE INFO - 29 01 2025 - Depth Contours.dwg

Retaining Wall Heights FLAGSTONE - STAGE 4I and 4J - DISCLOSURE INFO - 29 01 2025 - EW Pads.dwg

Α	Original		13/02/2025	TE
Issue	Revisions		Date	Dra
Loc	ality:	FLAGS	STONE	
Loc	al Authority:	LOGA	N CITY CC	UNO
Hori	izontal Meridian:	MGA Z	one 56	
Verl	tical Level Datur	n: AHD D)	
Sca	le:	1:250	@ A4	
Des	igned:	Colliers		
Drav	wn:	TEM 13/02	2/2025	
Che	cked:	PL 24/02/2	2025	
Plot	Date:	24 Feb, 2	025	
Com	puter File Ref: 30	0109-StJ-D	P-(A).dwg	

DISCLOSURE PLAN of Proposed LOT 1868 being part of Lot 910 on SP346075





BRISBANE (07) 3666 4700

WHITSUNDAYS CAIRNS

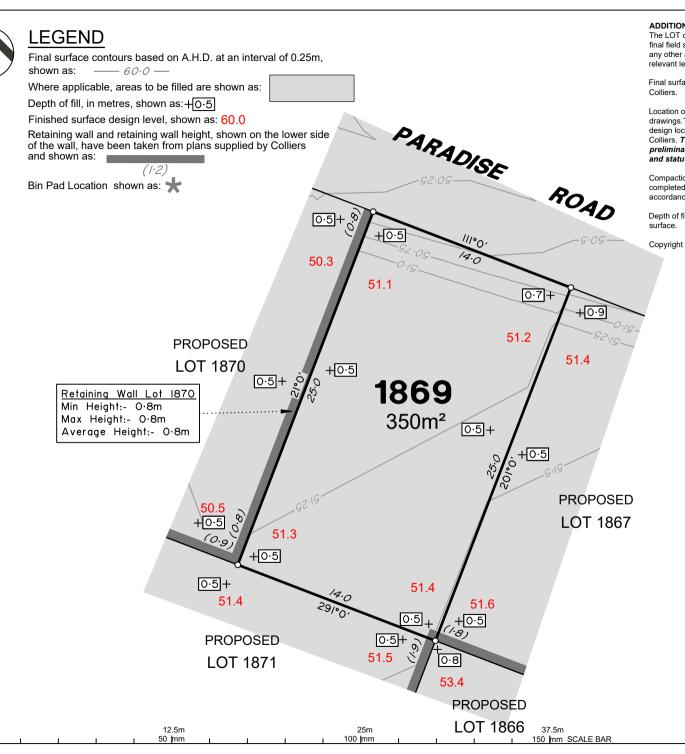
MACKAY (07) 4252 9400

veris.com.au ACN 615 735 727

Veris Australia Pty Ltd

Drawing No 430109-DP-1868

Issue Α



ADDITIONAL NOTES:

The LOT dimensions and area shown hereon are subject to final field survey and also to the requirements of Council and any other authority which may have requirements under any relevant legislation

Final surface contours shown hereon have been supplied by

Location of retaining walls are as shown on Engineering design drawings. Their as-constructed location may differ from their design location. Retaining wall heights have been supplied by Colliers. The engineering detail shown hereon are preliminary only and are subject to change in final design and statutory approvals

Compaction of any fill material placed on this site shall be completed to level one inspection and testing services in accordance with AS3798-2007.

Depth of fill values are calculated to the pre-development

Copyright © Veris Australia Pty Ltd February 2025.

FLAGSTONE PRECINCT 1 STAGE 4J

PEET FLAGSTONE CITY PTY LTD

IMPORTANT NOTES:

(These notes are an integral part of this plan)

This plan has been prepared for PEET LAGSTONE CITY PTY LTD for the ourposes of A Disclosure Plan Under the Land Sales Act 1984 (as amended).

t is not to be used by any other person or corporation or for any other purposes and is subject to the following limitations:

Please refer to the approved Development Application for conditions relating to the LOT and to approved Operational Works drawings for services location and possible easements.

THESE DESIGNS AND DRAWINGS ARE COPYRIGHT AND ARE NOT TO BE USED OR REPRODUCED WITHOUT THE WRITTEN PERMISSION OF VERIS

Data Sources

Cadastral Boundaries 30109-LC-Master(DK) FS94 2014.dwg Engineering Design 24-0160_X_BASE_DESIGN STAGE 4J CAD BASE 20250129.dw

Final Surface Contours
FLAGSTONE - STAGE 4I and 4J - DISCLOSURE
INFO - 29 01 2025 - Design Tin.dwg

Depth of Fill

FLAGSTONE - STAGE 4I and 4J - DISCLOSURE INFO - 29 01 2025 - Depth Contours.dwg

Retaining Wall Heights FLAGSTONE - STAGE 4I and 4J - DISCLOSURE INFO - 29 01 2025 - EW Pads.dwg

Α	Original		13/02/2025	TE
Issue	Revisions		Date	Dra
Loc	ality:	FLAGS	TONE	
Loc	al Authority:	LOGAN	I CITY CO	UN
Hor	izontal Meridian:	MGA Z	one 56	
Ver	tical Level Datun	n: AHD D		
Sca	le:	1:250 (@ A4	
Des	igned:	Colliers		
Dra	wn:	TEM 13/02	2/2025	
Che	cked:	PL 24/02/2	025	
Plot	Date:	24 Feb, 2	025	
Con	nputer File Ref: 30	0109-StJ-DF	P-(A).dwg	

DISCLOSURE PLAN of Proposed LOT 1869 being part of Lot 910 on SP346075





BRISBANE (07) 3666 4700

WHITSUNDAYS CAIRNS

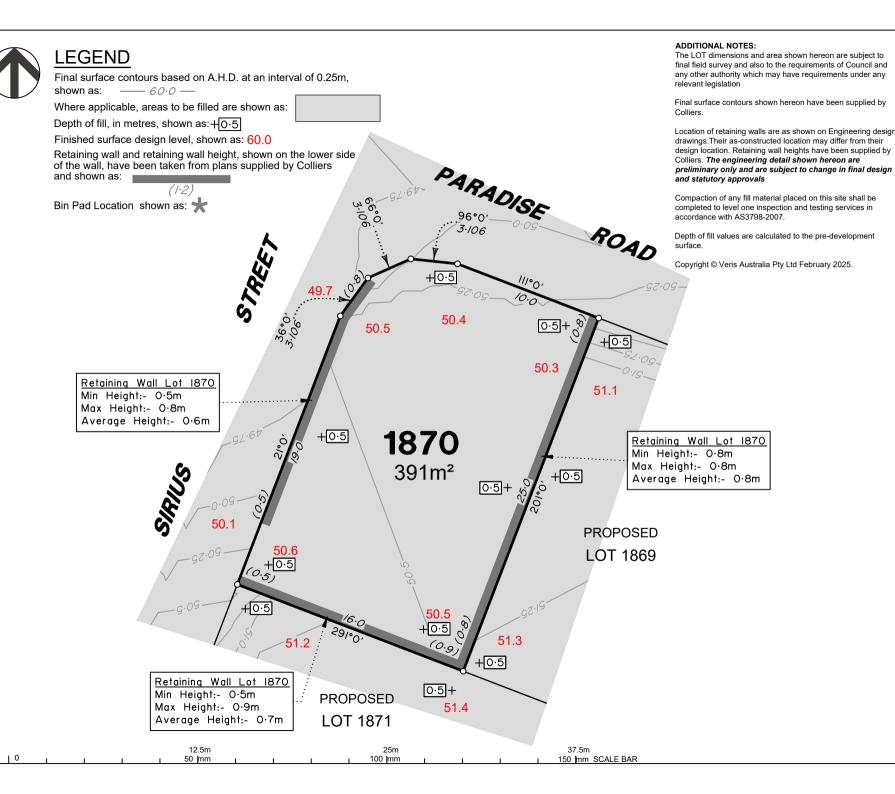
MACKAY (07) 4252 9400 veris.com.au

ACN 615 735 727 Veris Australia Pty Ltd

Drawing No 430109-DP-1869

Α

Issue



PEET FLAGSTONE CITY PTY LTD

IMPORTANT NOTES:

(These notes are an integral part of this plan)

This plan has been prepared for PEET LAGSTONE CITY PTY LTD for the ourposes of A Disclosure Plan Under the Land Sales Act 1984 (as amended).

t is not to be used by any other persor or corporation or for any other purposes and is subject to the following limitations:

Please refer to the approved Development Application for conditions relating to the LOT and to approved Operational Works drawings for services location and possible easements.

THESE DESIGNS AND DRAWINGS ARE COPYRIGHT AND ARE NOT TO BE USED OR REPRODUCED WITHOUT THE WRITTEN PERMISSION OF VERIS

Data Sources

Cadastral Boundaries 30109-LC-Master(DK) FS94 2014.dwg Engineering Design 24-0160_X_BASE_DESIGN STAGE 4J CAD BASE 20250129.dw

Final Surface Contours FLAGSTONE - STAGE 4I and 4J - DISCLOSURE INFO - 29 01 2025 - Design Tin.dwg

Depth of Fill

FLAGSTONE - STAGE 4I and 4J - DISCLOSURE INFO - 29 01 2025 - Depth Contours.dwg

Retaining Wall Heights

FLAGSTONE - STAGE 4I and 4J - DISCLOSURE INFO - 29 01 2025 - EW Pads.dwg

	Original			13/02/2025	TE
Issue	Revisions			Date	Dra
Loc	ality:		FLAGS	STONE	
Loc	al Authority:		LOGA	N CITY CO	UN
Hor	izontal Meridian		MGA Z	one 56	
Verl	tical Level Datur	n:	AHD D		
Sca	le:		1:250 (@ A4	
Des	igned:	Col	liers		
Drav	wn:	TE	M 13/02	2/2025	
Che	cked:	PL	24/02/2	2025	
Plot	Date:	24	Feb, 2	025	
Com	nuter File Ref- 3	าาก	0-St I-DI	P ₋ (A) dwa	

DISCLOSURE PLAN of Proposed LOT 1870 being part of Lot 910 on SP346075





BRISBANE

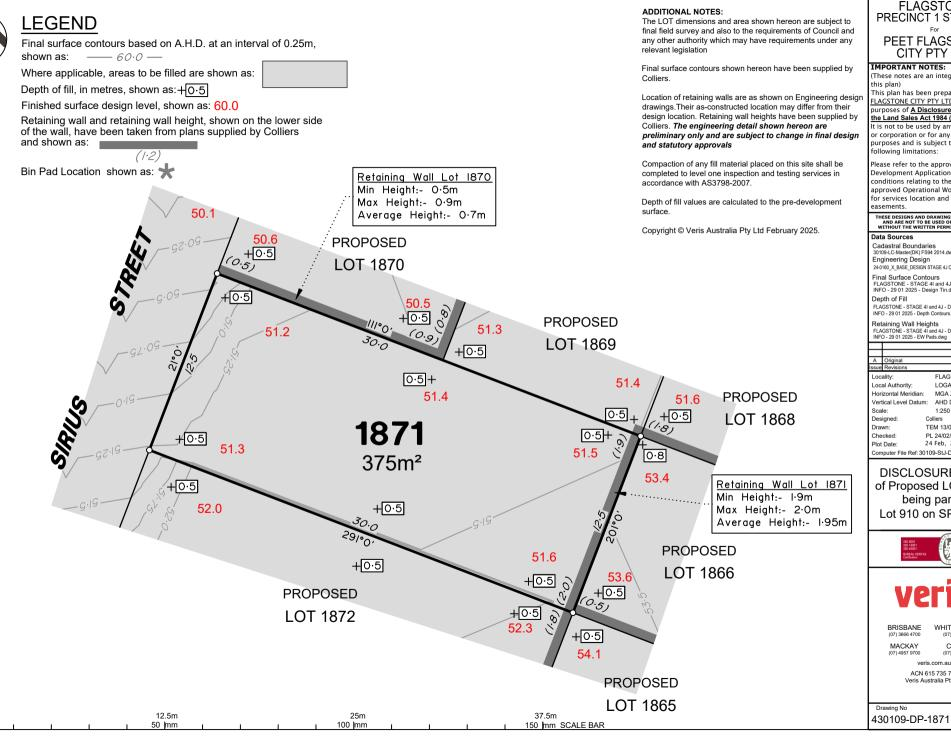
WHITSUNDAYS CAIRNS (07) 4252 9400

MACKAY

veris.com.au ACN 615 735 727

Veris Australia Pty Ltd

Drawing No 430109-DP-1870



PEET FLAGSTONE CITY PTY LTD

IMPORTANT NOTES:

(These notes are an integral part of this plan)

This plan has been prepared for PEET LAGSTONE CITY PTY LTD for the ourposes of A Disclosure Plan Under the Land Sales Act 1984 (as amended).

t is not to be used by any other person or corporation or for any other purposes and is subject to the following limitations:

Please refer to the approved Development Application for conditions relating to the LOT and to approved Operational Works drawings for services location and possible easements.

THESE DESIGNS AND DRAWINGS ARE COPYRIGHT AND ARE NOT TO BE USED OR REPRODUCED WITHOUT THE WRITTEN PERMISSION OF VERIS

Cadastral Boundaries 30109-LC-Master(DK) FS94 2014.dwg Engineering Design 24-0160_X_BASE_DESIGN STAGE 4J CAD BASE 20250129.dw

Final Surface Contours FLAGSTONE - STAGE 4I and 4J - DISCLOSURE INFO - 29 01 2025 - Design Tin.dwg

FLAGSTONE - STAGE 4I and 4J - DISCLOSURE INFO - 29 01 2025 - Depth Contours.dwg

Retaining Wall Heights FLAGSTONE - STAGE 4I and 4J - DISCLOSURE INFO - 29 01 2025 - EW Pads.dwg

Α	Original			13/02/2025	TE
Issue	Revisions			Date	Dra
Loc	ality:		FLAG	STONE	
Loc	al Authority:	- 1	LOGA	N CITY CC	UN
Hor	izontal Meridian:	: 1	MGA 2	Zone 56	
Ver	tical Level Datur	n: /	AHD [)	
Sca	le:		1:250	@ A4	
Des	igned:	Colli	ers		
Dra	wn:	TEN	A 13/0:	2/2025	
Che	cked:	PL 2	24/02/	2025	
Plot	Date:	24 F	Feb, 2	2025	
Con	puter File Ref: 30	0109	-StJ-D	P-(A).dwa	

DISCLOSURE PLAN of Proposed LOT 1871 being part of Lot 910 on SP346075





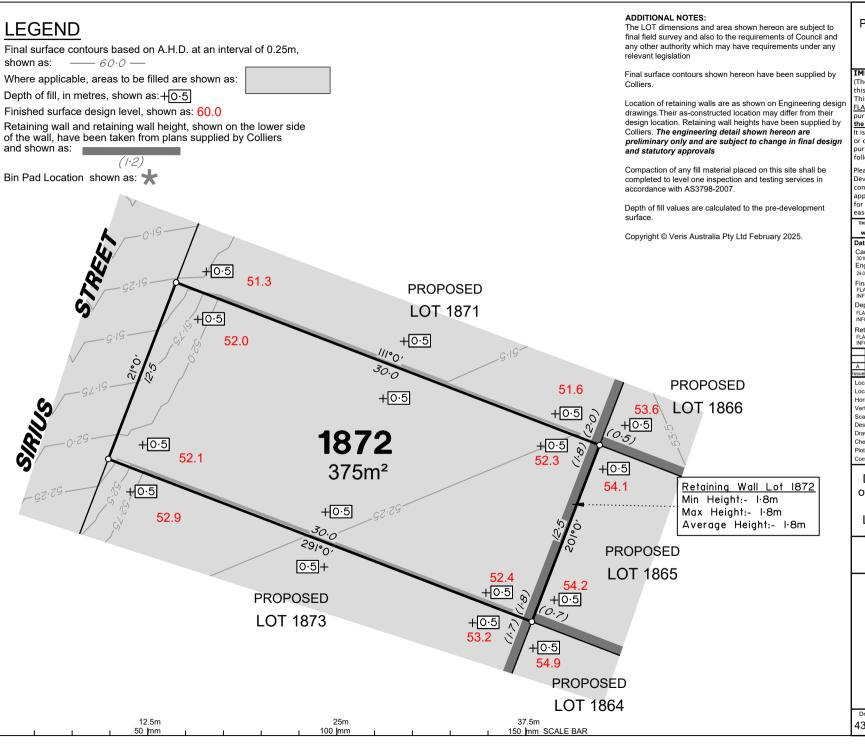
BRISBANE

WHITSUNDAYS CAIRNS

MACKAY (07) 4252 9400 veris.com.au

ACN 615 735 727 Veris Australia Pty Ltd

Drawing No



PEET FLAGSTONE CITY PTY LTD

IMPORTANT NOTES:

(These notes are an integral part of this plan)

This plan has been prepared for PEET LAGSTONE CITY PTY LTD for the ourposes of A Disclosure Plan Under the Land Sales Act 1984 (as amended).

t is not to be used by any other person or corporation or for any other purposes and is subject to the following limitations:

Please refer to the approved Development Application for conditions relating to the LOT and to approved Operational Works drawings for services location and possible easements.

THESE DESIGNS AND DRAWINGS ARE COPYRIGHT AND ARE NOT TO BE USED OR REPRODUCED WITHOUT THE WRITTEN PERMISSION OF VERIS

Data Sources

Cadastral Boundaries 30109-LC-Master(DK) FS94 2014.dwg Engineering Design

24-0160_X_BASE_DESIGN STAGE 4J CAD BASE 20250129.dw Final Surface Contours
FLAGSTONE - STAGE 4I and 4J - DISCLOSURE
INFO - 29 01 2025 - Design Tin.dwg

Depth of Fill

FLAGSTONE - STAGE 4I and 4J - DISCLOSURE INFO - 29 01 2025 - Depth Contours.dwg

Retaining Wall Heights FLAGSTONE - STAGE 4I and 4J - DISCLOSURE INFO - 29 01 2025 - EW Pads.dwg

Α	Original		13/02/2025	TE
Issue	Revisions		Date	Dra
Loc	ality:	FLAGS	TONE	
Loc	al Authority:	LOGAN	CITY CO	UN
Hor	izontal Meridian	MGA Z	one 56	
Ver	tical Level Datur	n: AHD D		
Sca	ile:	1:250 @	@ A4	
Des	signed:	Colliers		
Dra	wn:	TEM 13/02	2/2025	
Che	ecked:	PL 24/02/2	025	
Plot	Date:	24 Feb, 2	025	
Con	nouter File Ref- 30	110-St LDE	D (A) dwa	

DISCLOSURE PLAN of Proposed LOT 1872 being part of Lot 910 on SP346075





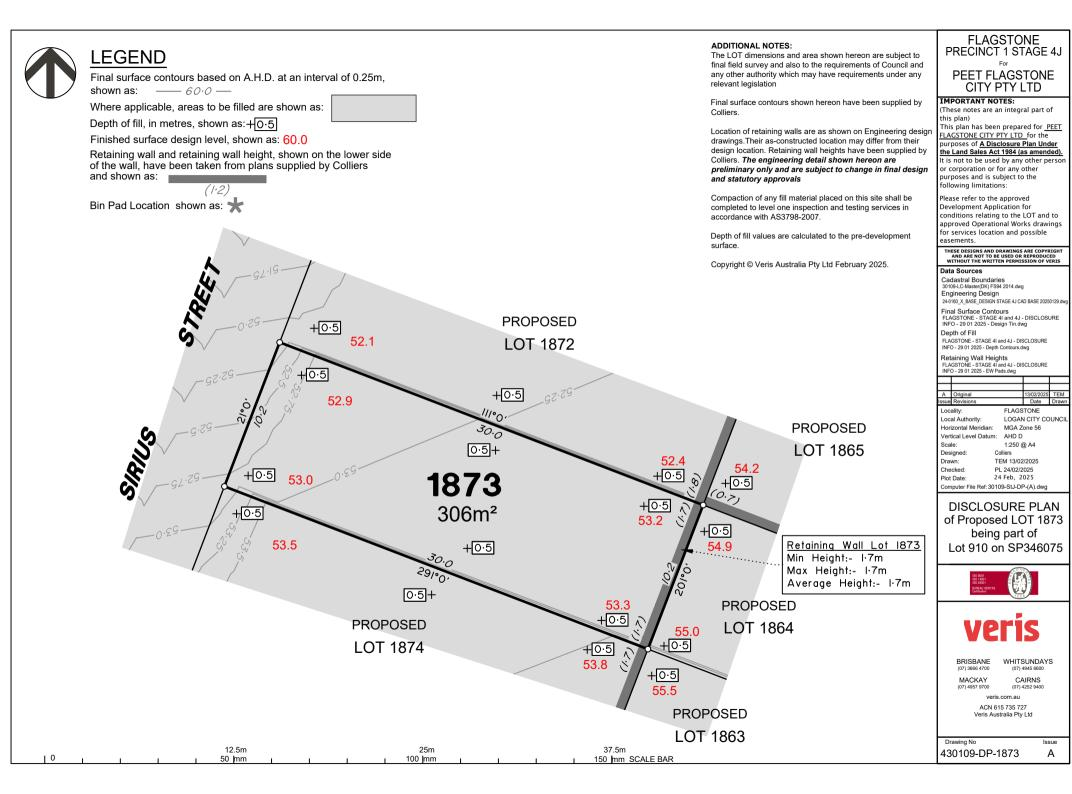
BRISBANE MACKAY

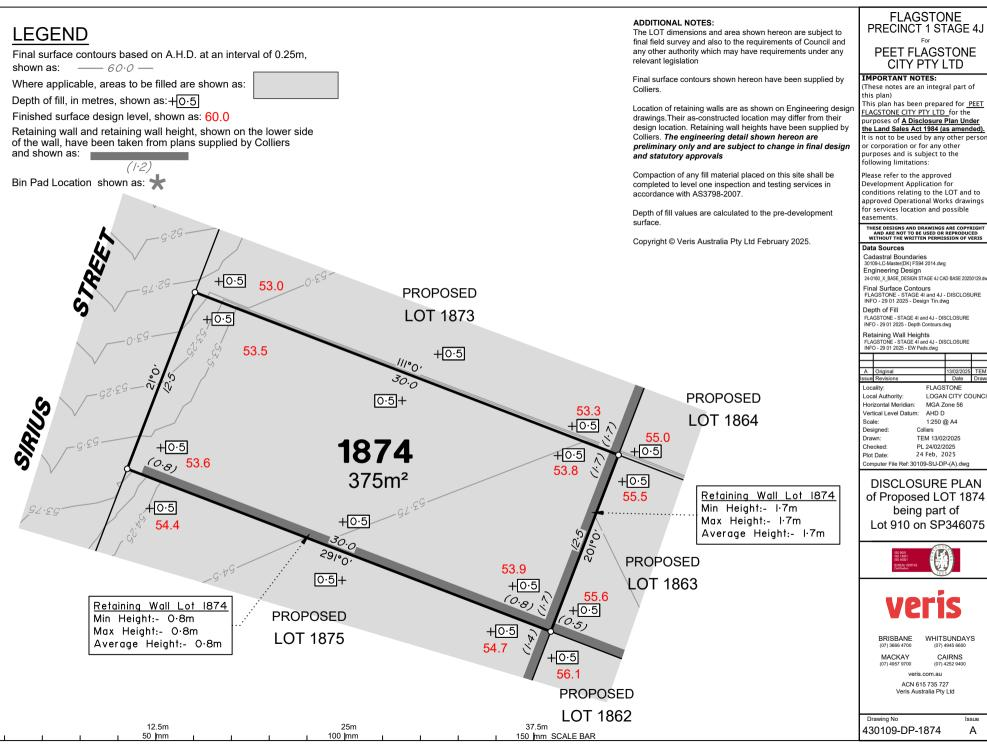
WHITSUNDAYS CAIRNS

(07) 4252 9400 veris.com.au

ACN 615 735 727 Veris Australia Pty Ltd

Drawing No 430109-DP-1872





CITY PTY LTD

LAGSTONE CITY PTY LTD for the ourposes of A Disclosure Plan Under the Land Sales Act 1984 (as amended).

t is not to be used by any other person or corporation or for any other purposes and is subject to the

Please refer to the approved Development Application for conditions relating to the LOT and to approved Operational Works drawings for services location and possible

THESE DESIGNS AND DRAWINGS ARE COPYRIGHT AND ARE NOT TO BE USED OR REPRODUCED WITHOUT THE WRITTEN PERMISSION OF VERIS

FLAGSTONE - STAGE 4I and 4J - DISCLOSURE INFO - 29 01 2025 - EW Pads.dwg

	Original			13/02/2025	TE
Issue	Revisions			Date	Dra
Loc	ality:		FLAGS	STONE	
Loc	al Authority:		LOGA	N CITY CC	UN
Hor	izontal Meridian	:	MGA Z	one 56	
Verl	tical Level Datur	m:	AHD D		
Sca	le:		1:250 (@ A4	
Des	igned:	Colli	iers		
Drav	wn:	TEN	M 13/02	2/2025	
Che	cked:	PL:	24/02/2	2025	
Plot	Date:	24	Feb, 2	025	
Com	puter File Ref: 3	0109	-StJ-DI	P-(A).dwg	

DISCLOSURE PLAN of Proposed LOT 1874 being part of Lot 910 on SP346075

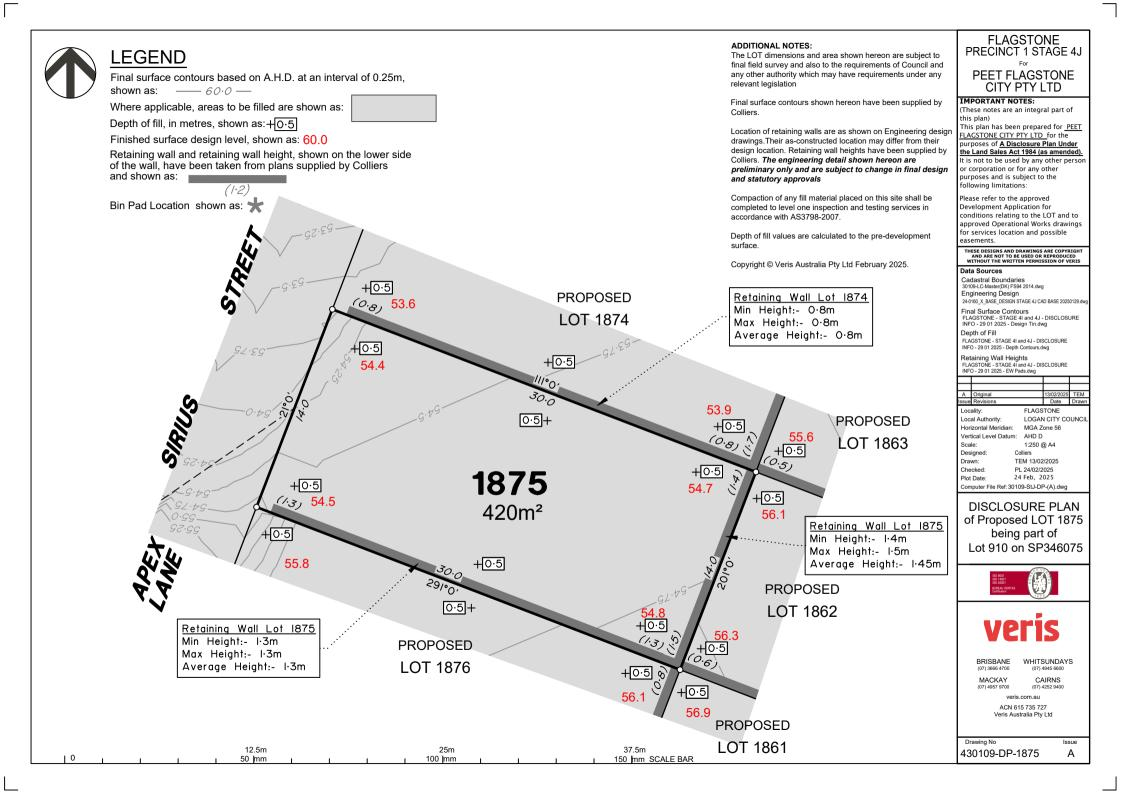


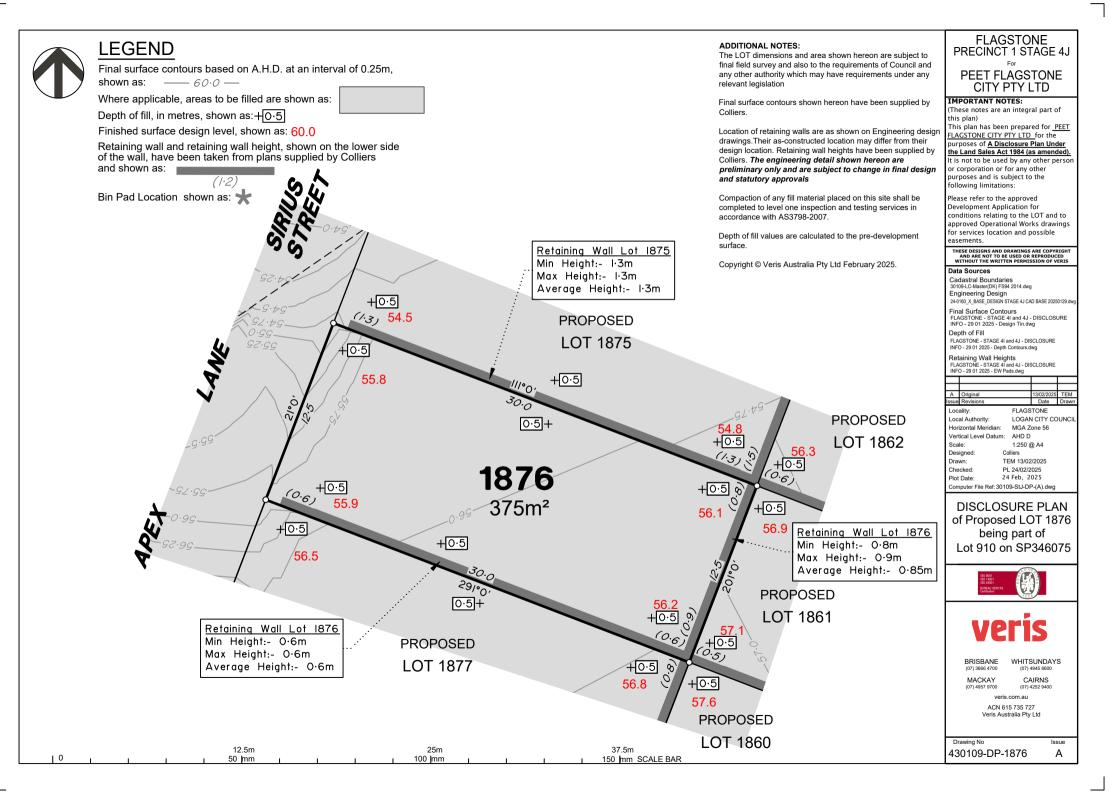


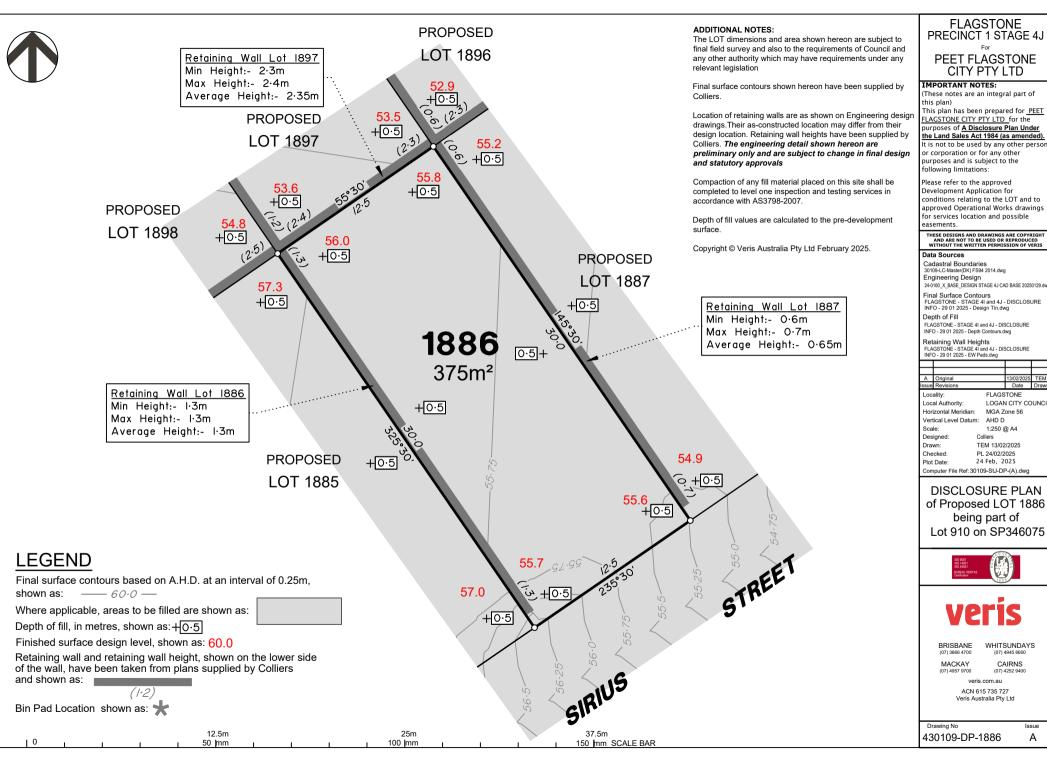
CAIRNS

(07) 4252 9400

ACN 615 735 727 Veris Australia Pty Ltd





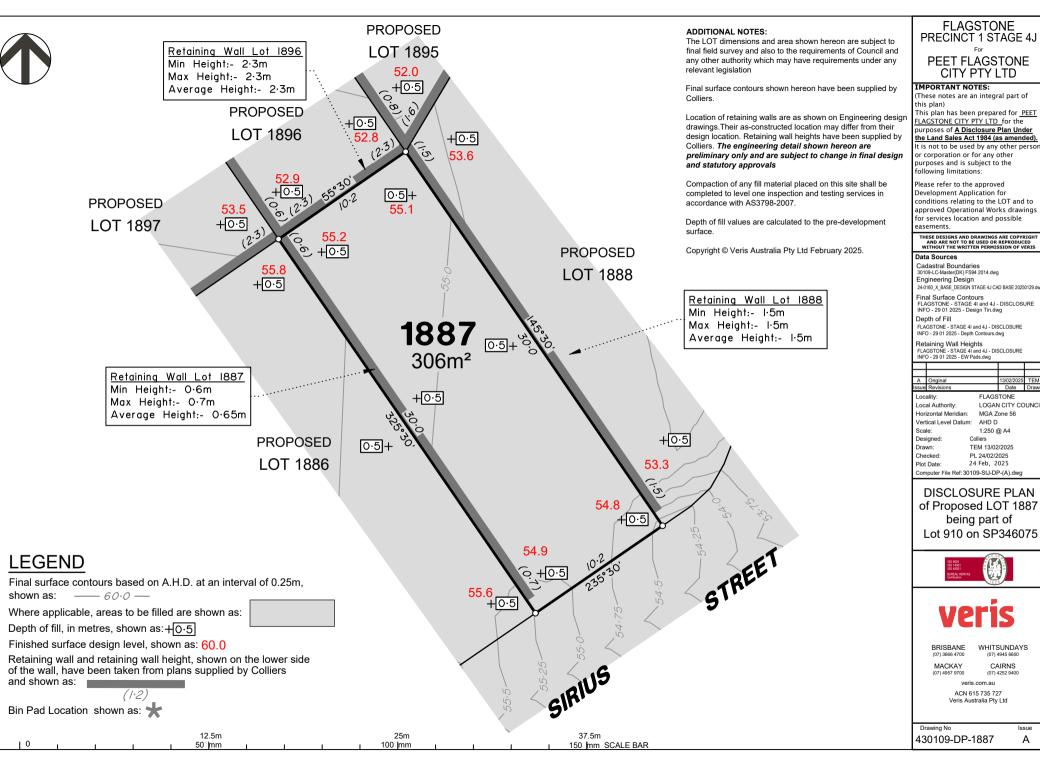


ourposes of A Disclosure Plan Under

conditions relating to the LOT and to approved Operational Works drawings

Α	Original		13/02/2025	TE
Issue	Revisions		Date	Dra
Loc	ality:	FLAGS	STONE	
Loc	al Authority:	LOGA	N CITY CC	UN
Hor	izontal Meridian:	MGA Z	one 56	
Ver	tical Level Datun	n: AHD D		
Sca	le:	1:250 (@ A4	
Des	igned:	Colliers		
Dra	wn:	TEM 13/02	2/2025	
Che	cked:	PL 24/02/2	2025	
Plot	Date:	24 Feb, 2	025	
_	. FI B (0)	400 OLI DI	D (4)	

DISCLOSURE PLAN of Proposed LOT 1886 Lot 910 on SP346075



PEET FLAGSTONE CITY PTY LTD

LAGSTONE CITY PTY LTD for the ourposes of A Disclosure Plan Under the Land Sales Act 1984 (as amended).

t is not to be used by any other person or corporation or for any other purposes and is subject to the

Development Application for conditions relating to the LOT and to approved Operational Works drawings for services location and possible

THESE DESIGNS AND DRAWINGS ARE COPYRIGHT AND ARE NOT TO BE USED OR REPRODUCED WITHOUT THE WRITTEN PERMISSION OF VERIS

FLAGSTONE - STAGE 4I and 4J - DISCLOSURE INFO - 29 01 2025 - EW Pads.dwg

Α	Original			13/02/2025	TE
Issue	Revisions			Date	Dra
Loc	ality:	FLAC	3S	TONE	
Loc	al Authority:	LOG	ΑN	CITY CO	UN
Hor	izontal Meridian:	MGA	Z	one 56	
Ver	tical Level Datun	n: AHD	D		
Sca	le:	1:250	0 () A4	
Des	igned:	Colliers			
Dra	wn:	TEM 13/	02	/2025	
Che	cked:	PL 24/02	2/2	025	
Plot	Date:	24 Feb,	20	025	
	. FI B (0)	400 011	_		

DISCLOSURE PLAN of Proposed LOT 1887 being part of Lot 910 on SP346075



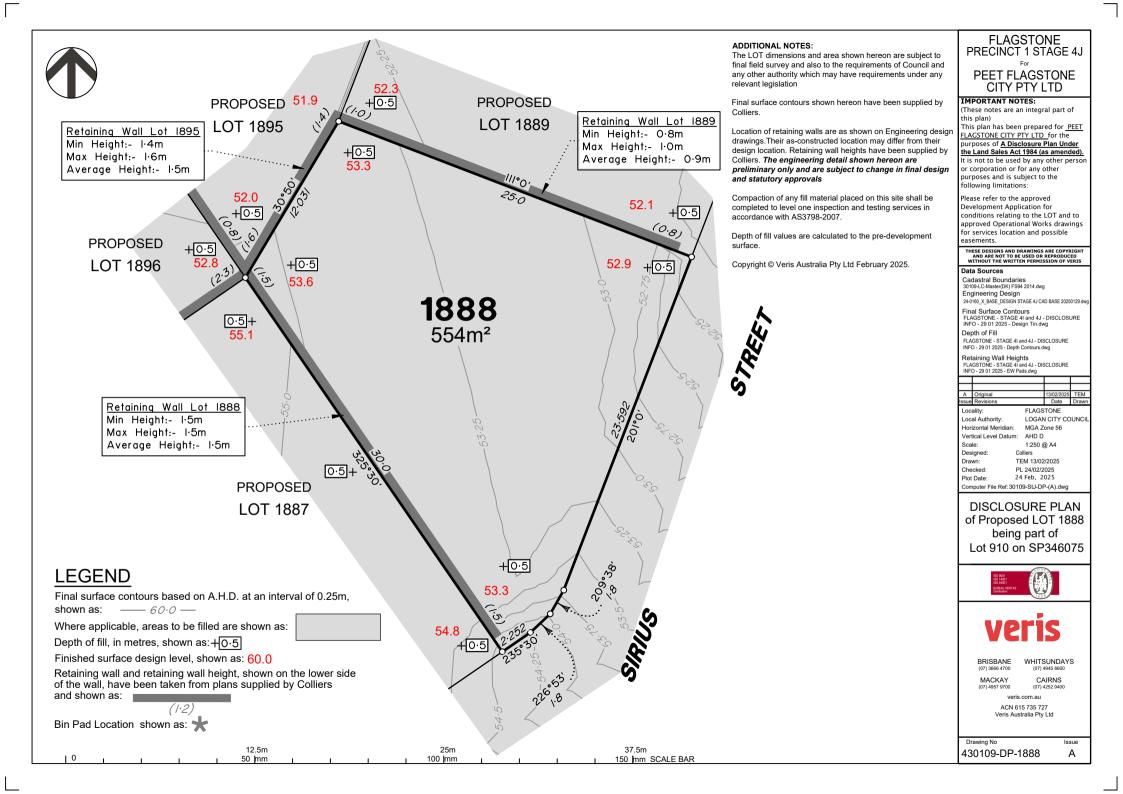


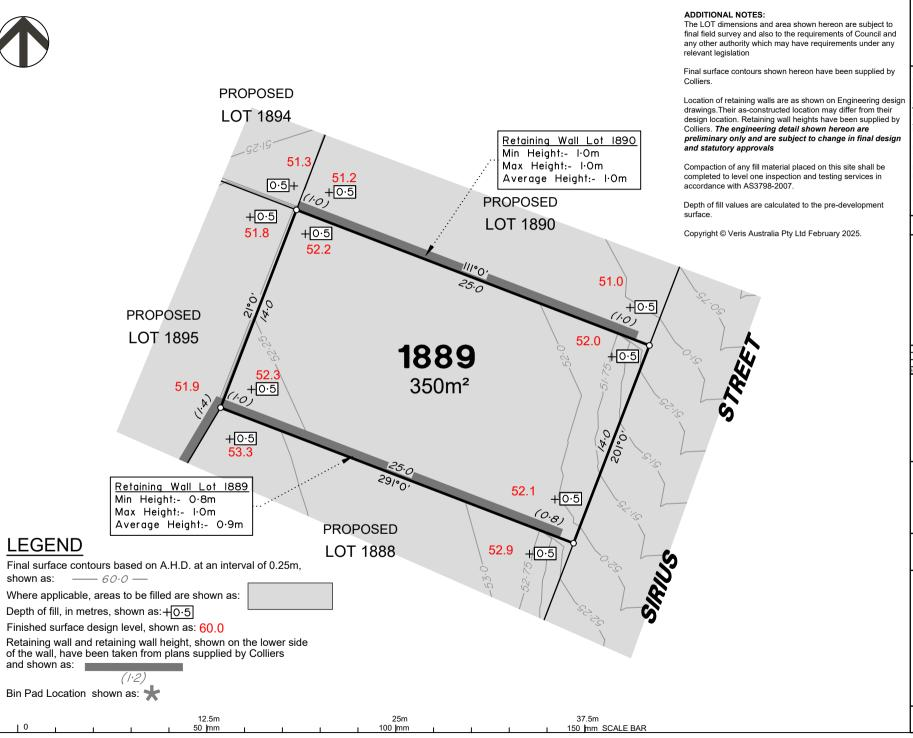
WHITSUNDAYS

CAIRNS (07) 4252 9400

veris.com.au

ACN 615 735 727 Veris Australia Pty Ltd





For

PEET FLAGSTONE CITY PTY LTD

IMPORTANT NOTES:

(These notes are an integral part of this plan)

This plan has been prepared for <u>PEET</u> FLAGSTONE CITY PTY LTD for the purposes of <u>A Disclosure Plan Under</u> the Land Sales Act 1984 (as amended).

It is not to be used by any other person or corporation or for any other purposes and is subject to the following limitations:

Please refer to the approved Development Application for conditions relating to the LOT and to approved Operational Works drawings for services location and possible easements.

THESE DESIGNS AND DRAWINGS ARE COPYRIGHT AND ARE NOT TO BE USED OR REPRODUCED WITHOUT THE WRITTEN PERMISSION OF VERIS

Data Sources

Cadastral Boundaries 30109-LC-Master(DK) FS94 2014.dwg Engineering Design

24-0160_X_BASE_DESIGN STAGE 4J CAD BASE 20250129.dw

Final Surface Contours
FLAGSTONE - STAGE 4I and 4J - DISCLOSURE
INFO - 29 01 2025 - Design Tin.dwg

Depth of Fill

FLAGSTONE - STAGE 4I and 4J - DISCLOSURE INFO - 29 01 2025 - Depth Contours.dwg

Retaining Wall Heights FLAGSTONE - STAGE 4I and 4J - DISCLOSURE INFO - 29 01 2025 - EW Pads.dwg

Α	Original		13/02/2025	TE
Issue	Revisions		Date	Dra
Loc	ality:	FLAGS	TONE	
Loc	al Authority:	LOGAN	I CITY CO	UN
Hor	izontal Meridian:	MGA Z	one 56	
Ver	tical Level Datun	n: AHD D		
Sca	le:	1:250 (@ A4	
Des	igned:	Colliers		
Dra	wn:	TEM 13/02	2/2025	
Che	cked:	PL 24/02/2	025	
Plot	Date:	24 Feb, 2	025	
Con	nputer File Ref: 30	0109-StJ-DF	P-(A).dwg	

DISCLOSURE PLAN of Proposed LOT 1889 being part of Lot 910 on SP346075





BRISBANE (07) 3666 4700

WHITSUNDAYS (07) 4945 6600

MACKAY (07) 4957 9700 CAIRNS (07) 4252 9400

veris.com.au ACN 615 735 727

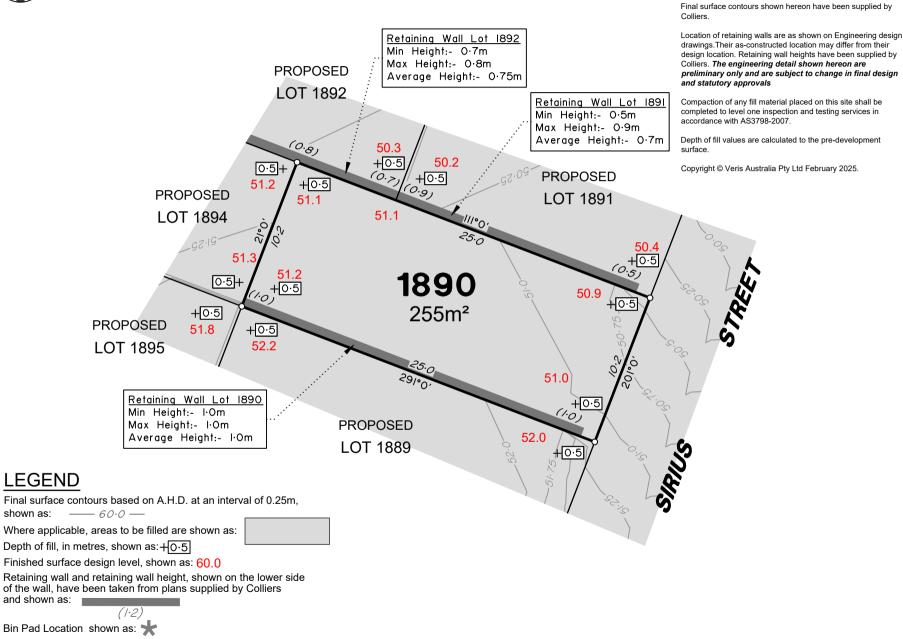
Veris Australia Pty Ltd

Drawing No 430109-DP-1889

A



12.5m



37.5m

150 mm SCALE BAR

25m

100 lmm

FLAGSTONE PRECINCT 1 STAGE 4J

For

PEET FLAGSTONE CITY PTY LTD

IMPORTANT NOTES:

ADDITIONAL NOTES:

relevant legislation

The LOT dimensions and area shown hereon are subject to final field survey and also to the requirements of Council and

any other authority which may have requirements under any

(These notes are an integral part of this plan)

This plan has been prepared for <u>PEET</u> FLAGSTONE CITY PTY LTD for the purposes of <u>A Disclosure Plan Under</u> the Land Sales Act 1984 (as amended).

It is not to be used by any other person or corporation or for any other purposes and is subject to the following limitations:

Please refer to the approved Development Application for conditions relating to the LOT and to approved Operational Works drawings for services location and possible easements.

THESE DESIGNS AND DRAWINGS ARE COPYRIGHT AND ARE NOT TO BE USED OR REPRODUCED WITHOUT THE WRITTEN PERMISSION OF VERIS

Data Sources

Cadastral Boundaries 30109-LC-Master(DK) FS94 2014.dwg Engineering Design

24-0160_X_BASE_DESIGN STAGE 4J CAD BASE 20250129.dw

Final Surface Contours FLAGSTONE - STAGE 4I and 4J - DISCLOSURE INFO - 29 01 2025 - Design Tin.dwg

Depth of Fill

FLAGSTONE - STAGE 4I and 4J - DISCLOSURE INFO - 29 01 2025 - Depth Contours.dwg

Retaining Wall Heights FLAGSTONE - STAGE 4I and 4J - DISCLOSURE INFO - 29 01 2025 - EW Pads.dwg

Α	Original			13/02/2025	TE	
Issue	Revisions			Date	Dr	
Loc	ality:	FLA	GS	TONE		
Loc	al Authority:	LO	1AE	I CITY CO	UN	
Hori	izontal Meridian:	MG	MGA Zone 56			
Verl	tical Level Datur	n: AHI	AHD D			
Sca	le:	1:2	50 (@ A4		
Des	igned:	Colliers				
Drav	wn:	TEM 13	3/02	2/2025		
Che	cked:	PL 24/0)2/2	025		
Plot	Date:	24 Feb	, 2	025		
Com	nputer File Ref: 30	0109-St	J-DF	P-(A).dwg		

DISCLOSURE PLAN of Proposed LOT 1890 being part of Lot 910 on SP346075





BRISBANE (07) 3666 4700 MACKAY

WHITSUNDAYS (07) 4945 6600

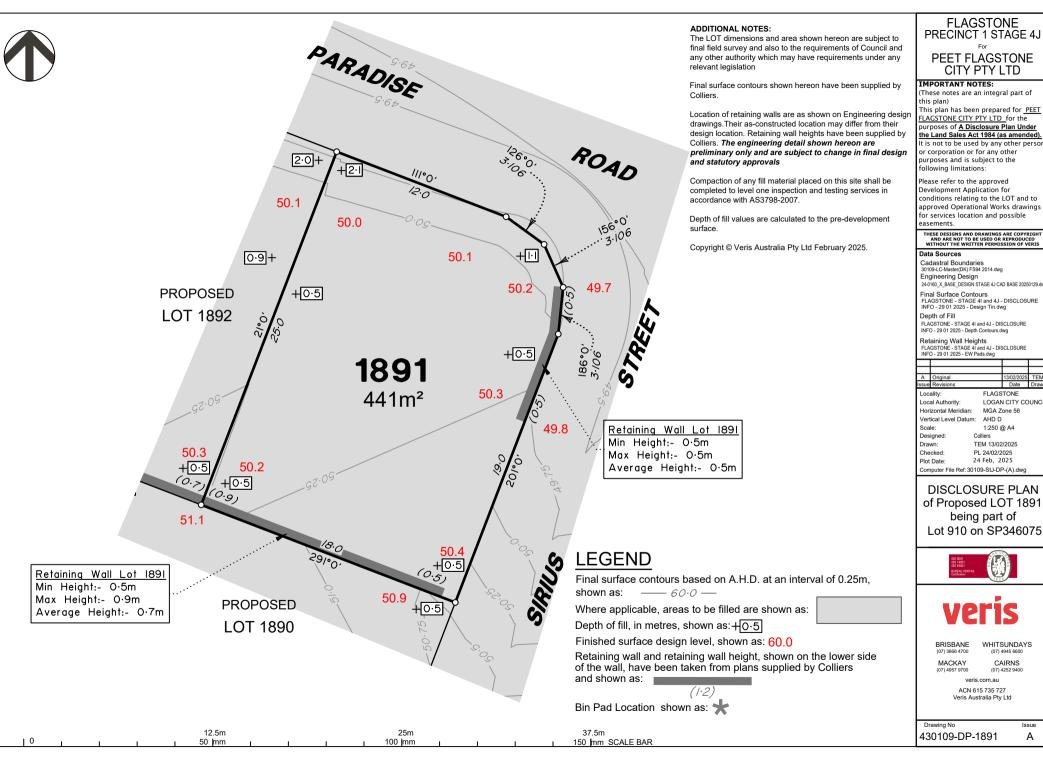
CAIRNS

veris.com.au

ACN 615 735 727 Veris Australia Pty Ltd

Drawing No 430109-DP-1890

09-DP-1890 A



CITY PTY LTD

LAGSTONE CITY PTY LTD for the ourposes of A Disclosure Plan Under the Land Sales Act 1984 (as amended).

t is not to be used by any other person or corporation or for any other purposes and is subject to the

Development Application for conditions relating to the LOT and to approved Operational Works drawings for services location and possible

24-0160_X_BASE_DESIGN STAGE 4J CAD BASE 20250129.dw

FLAGSTONE - STAGE 4I and 4J - DISCLOSURE INFO - 29 01 2025 - EW Pads.dwg

Α	Original			13/02/2025	TEN	
Issue	Revisions			Date	Draw	
Loc	Locality:		FLAGS	FLAGSTONE		
Local Authority:		LOGAN CITY COUNC				
Hor	izontal Meridian:		MGA Z	one 56		
Verl	Vertical Level Datum: AHD		AHD D			
Sca	le:		1:250 @	D A4		
Des	Designed: Coll		liers			
Drav	wn:	TE	M 13/02	/2025		
Che	cked:	PL	24/02/2	025		
Plot	Date:	24	Feb, 2	025		

DISCLOSURE PLAN of Proposed LOT 1891 being part of Lot 910 on SP346075





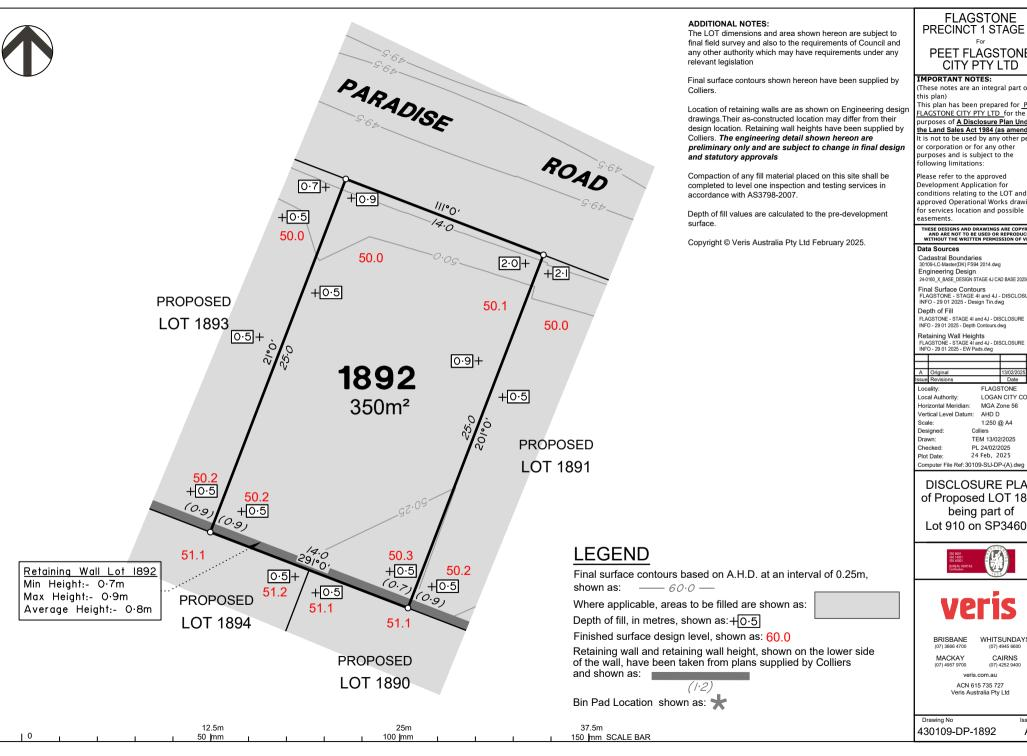
WHITSUNDAYS

CAIRNS (07) 4252 9400

Issue

Α

ACN 615 735 727



PEET FLAGSTONE CITY PTY LTD

IMPORTANT NOTES:

(These notes are an integral part of this plan)

This plan has been prepared for PEET LAGSTONE CITY PTY LTD for the ourposes of A Disclosure Plan Under the Land Sales Act 1984 (as amended).

t is not to be used by any other person or corporation or for any other purposes and is subject to the following limitations:

Please refer to the approved Development Application for conditions relating to the LOT and to approved Operational Works drawings for services location and possible easements.

THESE DESIGNS AND DRAWINGS ARE COPYRIGHT AND ARE NOT TO BE USED OR REPRODUCED WITHOUT THE WRITTEN PERMISSION OF VERIS

Data Sources

Cadastral Boundaries 30109-LC-Master(DK) FS94 2014.dwg Engineering Design

24-0160_X_BASE_DESIGN STAGE 4J CAD BASE 20250129.dw

Final Surface Contours
FLAGSTONE - STAGE 4I and 4J - DISCLOSURE
INFO - 29 01 2025 - Design Tin.dwg

Depth of Fill

FLAGSTONE - STAGE 4I and 4J - DISCLOSURE INFO - 29 01 2025 - Depth Contours.dwg

Retaining Wall Heights FLAGSTONE - STAGE 4I and 4J - DISCLOSURE INFO - 29 01 2025 - EW Pads.dwg

Α	Original		13/02/2025	TEM		
Issue	Revisions		Date	Drawr		
Loc	ality:	FLAGS	STONE			
Loc	al Authority:	LOGAN	N CITY CC	DUNCII		
Hori	izontal Meridian:	MGA Z	IGA Zone 56			
Verl	tical Level Datur	n: AHD D	AHD D			
Sca	le:	1:250 (@ A4			
Des	igned:	Colliers				
Drawn: 1		TEM 13/02	2/2025			
Che	cked:	PL 24/02/2	025			
Plot	Date:	24 Feb, 2	025			

DISCLOSURE PLAN of Proposed LOT 1892 being part of Lot 910 on SP346075





BRISBANE

WHITSUNDAYS CAIRNS

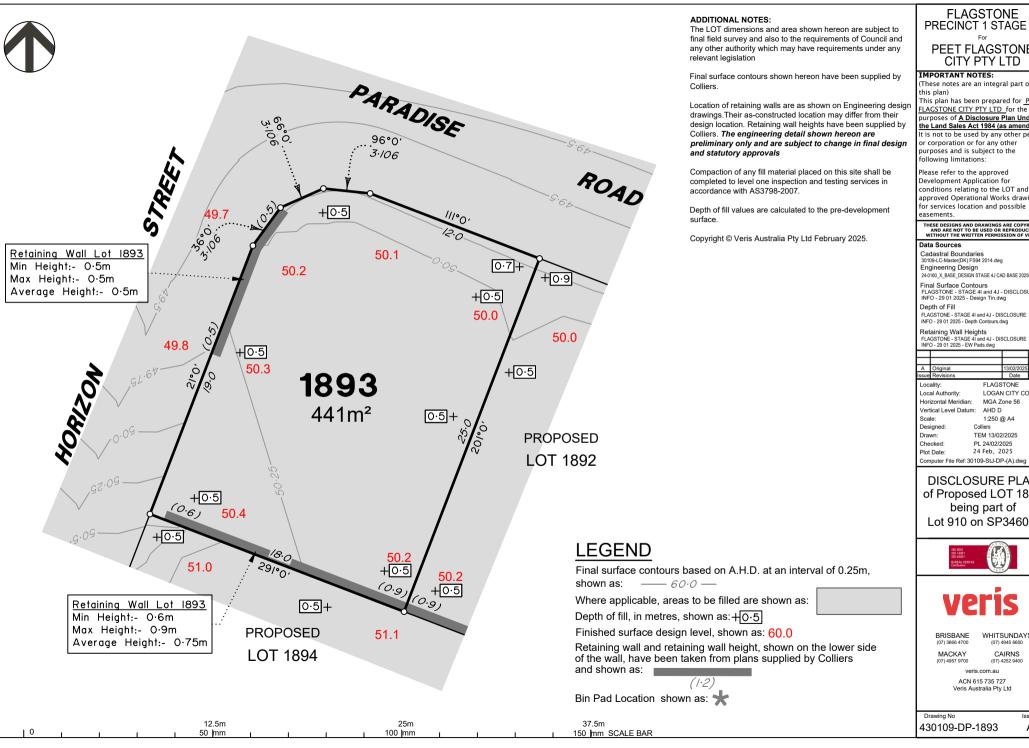
MACKAY

(07) 4252 9400 veris.com.au

ACN 615 735 727 Veris Australia Pty Ltd

Drawing No 430109-DP-1892

Issue



PEET FLAGSTONE CITY PTY LTD

IMPORTANT NOTES:

(These notes are an integral part of this plan)

This plan has been prepared for PEET LAGSTONE CITY PTY LTD for the ourposes of A Disclosure Plan Under the Land Sales Act 1984 (as amended).

t is not to be used by any other person or corporation or for any other purposes and is subject to the following limitations:

Please refer to the approved Development Application for conditions relating to the LOT and to approved Operational Works drawings for services location and possible easements.

THESE DESIGNS AND DRAWINGS ARE COPYRIGHT AND ARE NOT TO BE USED OR REPRODUCED WITHOUT THE WRITTEN PERMISSION OF VERIS

Data Sources

Cadastral Boundaries 30109-LC-Master(DK) FS94 2014.dwg Engineering Design

24-0160_X_BASE_DESIGN STAGE 4J CAD BASE 20250129.dw

Final Surface Contours
FLAGSTONE - STAGE 4I and 4J - DISCLOSURE
INFO - 29 01 2025 - Design Tin.dwg

Depth of Fill

FLAGSTONE - STAGE 4I and 4J - DISCLOSURE INFO - 29 01 2025 - Depth Contours.dwg

Retaining Wall Heights FLAGSTONE - STAGE 4I and 4J - DISCLOSURE INFO - 29 01 2025 - EW Pads.dwg

Α	Original		13/02/2025	TEM		
Issue	Revisions		Date	Draw		
Loc	Locality:		FLAGSTONE			
Local Authority:		LOGAN	LOGAN CITY COUNC			
Horizontal Meridian:		: MGA Z	MGA Zone 56			
Ver	Vertical Level Datum:		AHD D			
Scale:		1:250 (1:250 @ A4			
Des	signed:	Colliers				
Dra	wn:	TEM 13/02/2025				
Che	ecked:	PL 24/02/2	025			
Plot	Date:	24 Feb, 2	025			

DISCLOSURE PLAN of Proposed LOT 1893 being part of Lot 910 on SP346075





BRISBANE

WHITSUNDAYS

MACKAY

CAIRNS (07) 4252 9400 veris.com.au

Issue

ACN 615 735 727 Veris Australia Pty Ltd

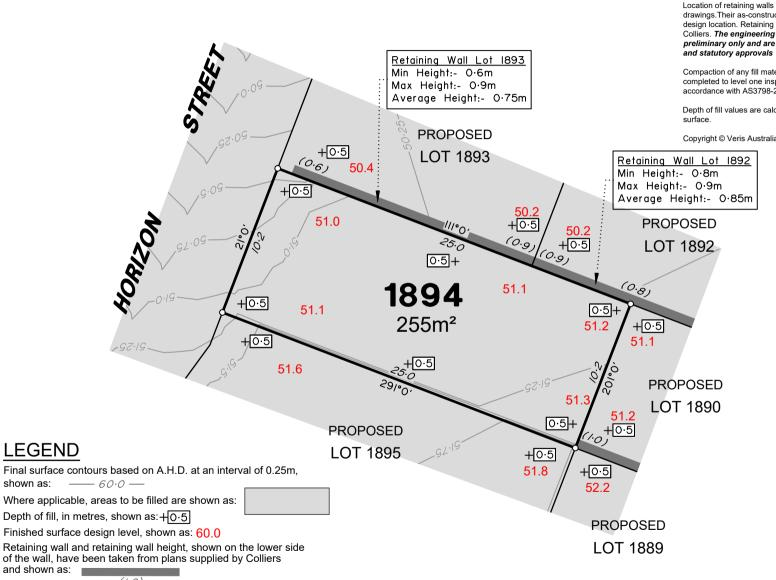
Drawing No 430109-DP-1893

Α



Bin Pad Location shown as: 🖈

12.5m



25m

100 lmm

37.5m

150 mm SCALE BAR

ADDITIONAL NOTES:

The LOT dimensions and area shown hereon are subject to final field survey and also to the requirements of Council and any other authority which may have requirements under any relevant legislation

Final surface contours shown hereon have been supplied by Colliers.

Location of retaining walls are as shown on Engineering design drawings. Their as-constructed location may differ from their design location. Retaining wall heights have been supplied by Colliers. The engineering detail shown hereon are preliminary only and are subject to change in final design

Compaction of any fill material placed on this site shall be completed to level one inspection and testing services in accordance with AS3798-2007.

Depth of fill values are calculated to the pre-development

Copyright © Veris Australia Pty Ltd February 2025.

FLAGSTONE PRECINCT 1 STAGE 4J

PEET FLAGSTONE CITY PTY LTD

IMPORTANT NOTES:

(These notes are an integral part of this plan)

This plan has been prepared for PEET LAGSTONE CITY PTY LTD for the ourposes of A Disclosure Plan Under the Land Sales Act 1984 (as amended).

t is not to be used by any other persor or corporation or for any other purposes and is subject to the following limitations:

Please refer to the approved Development Application for conditions relating to the LOT and to approved Operational Works drawings for services location and possible easements.

THESE DESIGNS AND DRAWINGS ARE COPYRIGHT AND ARE NOT TO BE USED OR REPRODUCED WITHOUT THE WRITTEN PERMISSION OF VERIS

Data Sources

Cadastral Boundaries 30109-LC-Master(DK) FS94 2014.dwg Engineering Design 24-0160_X_BASE_DESIGN STAGE 4J CAD BASE 20250129.dw

Final Surface Contours FLAGSTONE - STAGE 4I and 4J - DISCLOSURE INFO - 29 01 2025 - Design Tin.dwg

Depth of Fill

FLAGSTONE - STAGE 4I and 4J - DISCLOSURE INFO - 29 01 2025 - Depth Contours.dwg

Retaining Wall Heights FLAGSTONE - STAGE 4I and 4J - DISCLOSURE INFO - 29 01 2025 - EW Pads.dwg

	Original		13/02/2025	TEN		
Issue	Revisions	Date	Drav			
Loc	ality:	FLAGS	STONE			
Loc	al Authority:	LOGAN	LOGAN CITY COUNC			
Hori	izontal Meridian:	MGA Z	MGA Zone 56			
Verl	Vertical Level Datum:		AHD D			
Sca	le:	1:250 (1:250 @ A4			
Designed:		Colliers				
Drav	wn:	TEM 13/02	2/2025			
Checked: F		PL 24/02/2				
Plot	Date:	24 Feb, 2	025			
Com	Computer File Ref: 30109-StJ-DP-(A).dwg					

DISCLOSURE PLAN of Proposed LOT 1894 being part of Lot 910 on SP346075





BRISBANE

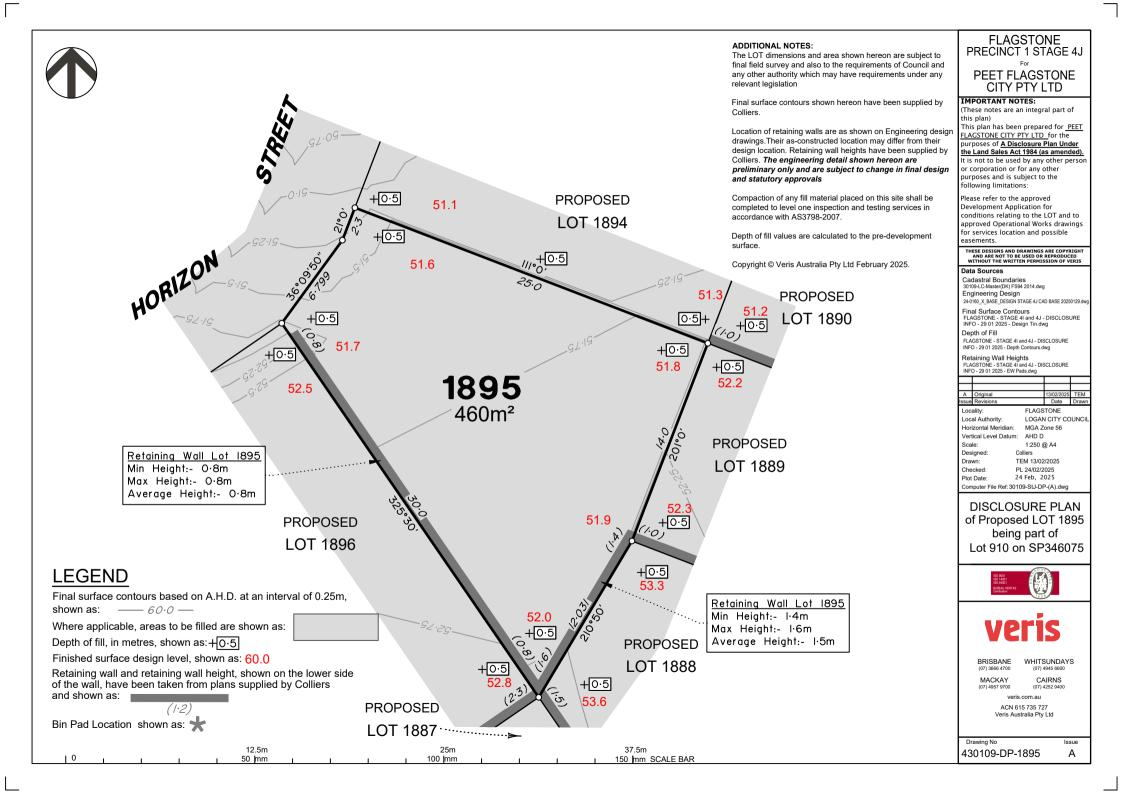
WHITSUNDAYS

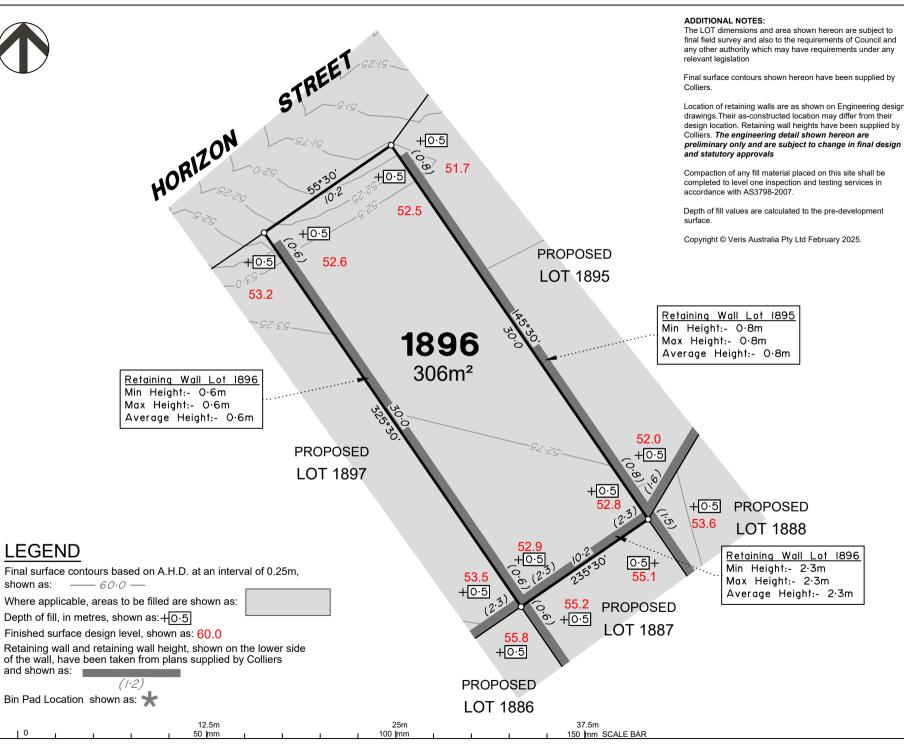
MACKAY CAIRNS (07) 4252 9400

veris.com.au

ACN 615 735 727 Veris Australia Pty Ltd

Drawing No 430109-DP-1894





For

PEET FLAGSTONE CITY PTY LTD

IMPORTANT NOTES:

(These notes are an integral part of this plan)

This plan has been prepared for <u>PEET</u> FLAGSTONE CITY PTY LTD for the purposes of <u>A Disclosure Plan Under</u> the Land Sales Act 1984 (as amended).

It is not to be used by any other persor or corporation or for any other purposes and is subject to the following limitations:

Please refer to the approved Development Application for conditions relating to the LOT and to approved Operational Works drawings for services location and possible easements.

THESE DESIGNS AND DRAWINGS ARE COPYRIGHT AND ARE NOT TO BE USED OR REPRODUCED WITHOUT THE WRITTEN PERMISSION OF VERIS

Data Sources

Cadastral Boundaries 30109-LC-Master(DK) FS94 2014.dwg Engineering Design

24-0160_X_BASE_DESIGN STAGE 4J CAD BASE 20250129.dw

Final Surface Contours FLAGSTONE - STAGE 4I and 4J - DISCLOSURE INFO - 29 01 2025 - Design Tin.dwg

Depth of Fill

FLAGSTONE - STAGE 4I and 4J - DISCLOSURE INFO - 29 01 2025 - Depth Contours.dwg

Retaining Wall Heights FLAGSTONE - STAGE 4I and 4J - DISCLOSURE INFO - 29 01 2025 - EW Pads.dwg

	Α	Original		13/02/2025	TE			
	Issue	Revisions			Date	Dr		
	Locality:			FLAGSTONE				
	Local Authority:			LOGAN CITY COUN				
	Hor	izontal Meridian		MGA Z	one 56			
	Vertical Level Datum:			AHD D)			
	Scale:			1:250	@ A4			
				olliers				
				EM 13/02/2025				
	Che	cked:	PL	24/02/2	2025			
	Plot	Date:	24	Feb, 2	025			
	Computer File Ref: 30109-StJ-DP-(A).dwg							

DISCLOSURE PLAN of Proposed LOT 1896 being part of Lot 910 on SP346075





BRISBANE (07) 3666 4700

WHITSUNDAYS (07) 4945 6600

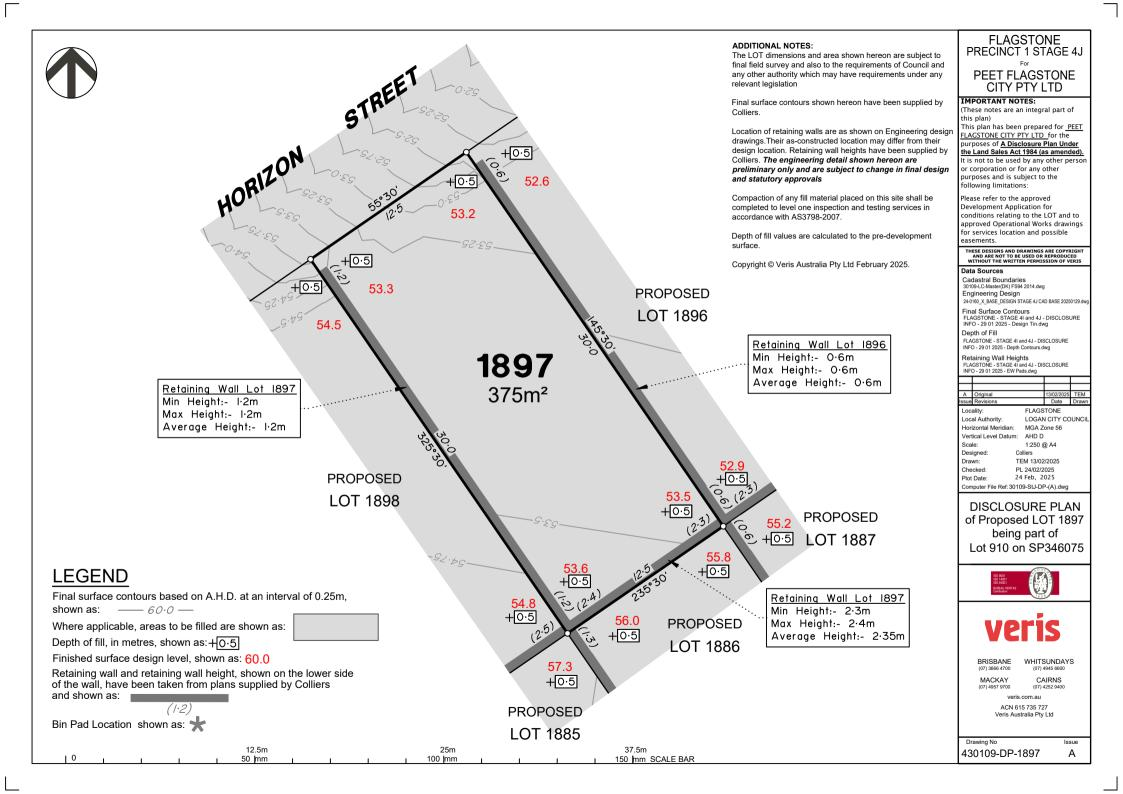
MACKAY CAIRNS

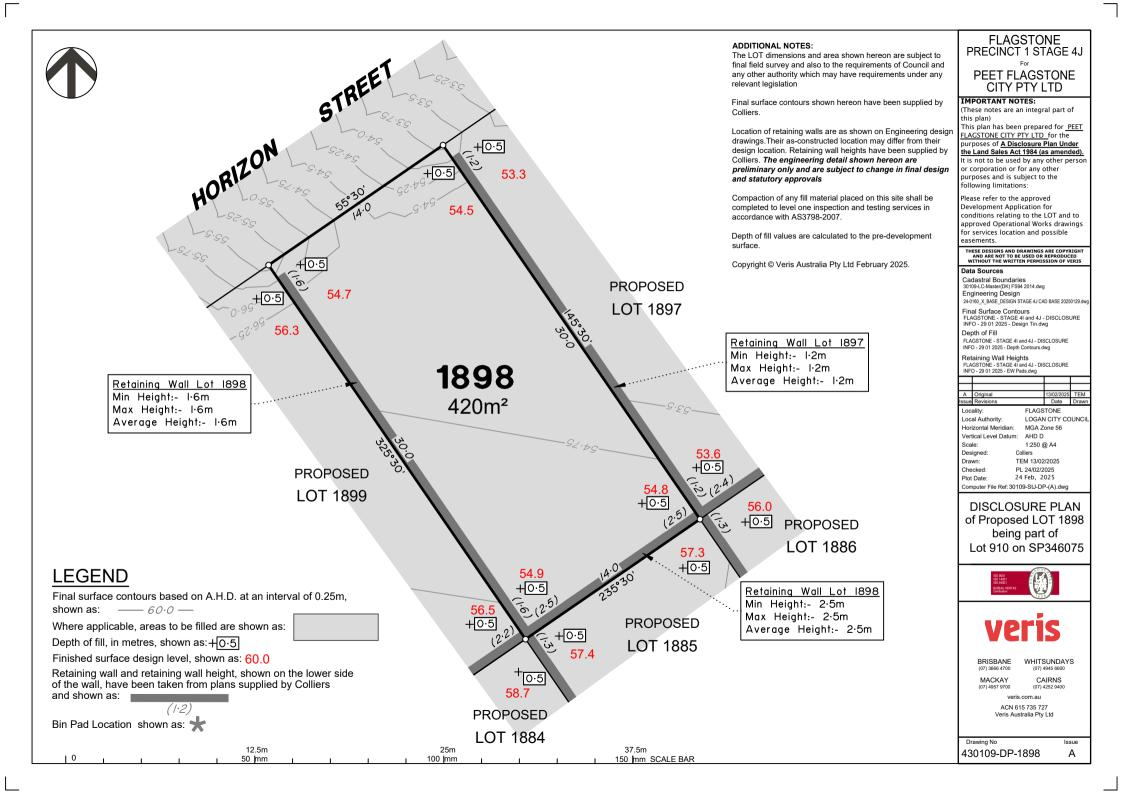
veris.com.au

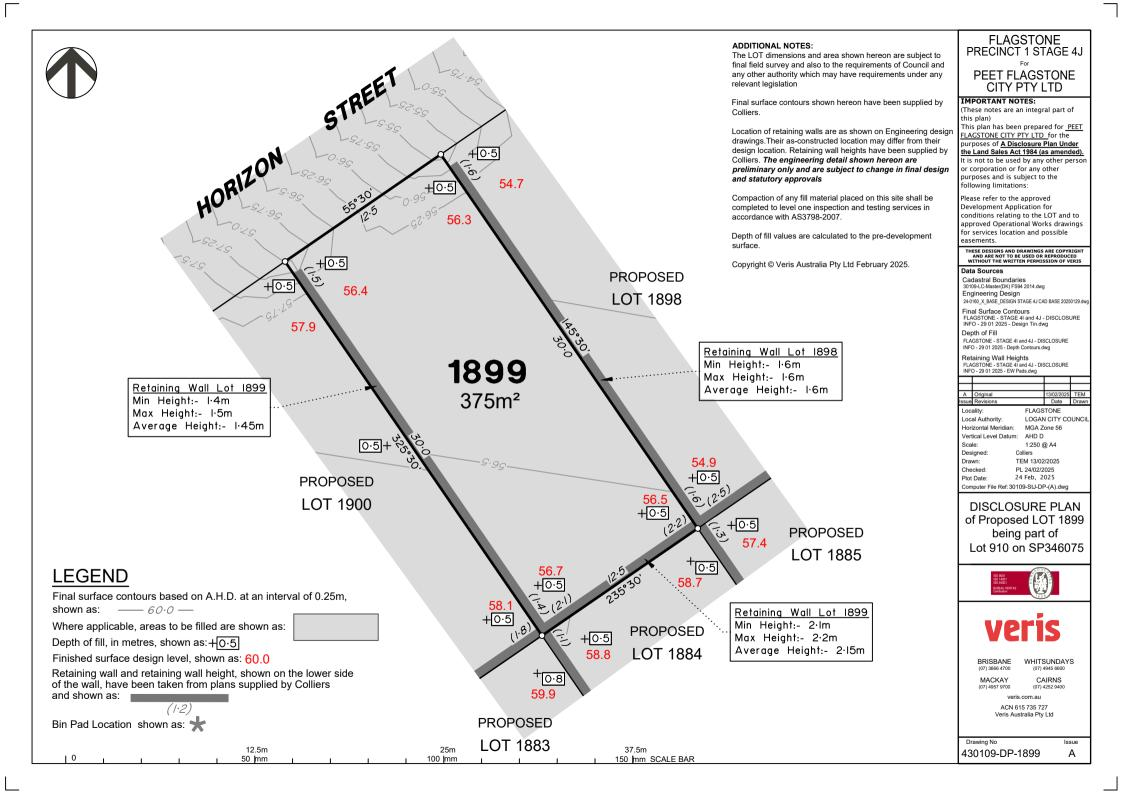
ACN 615 735 727 Veris Australia Pty Ltd

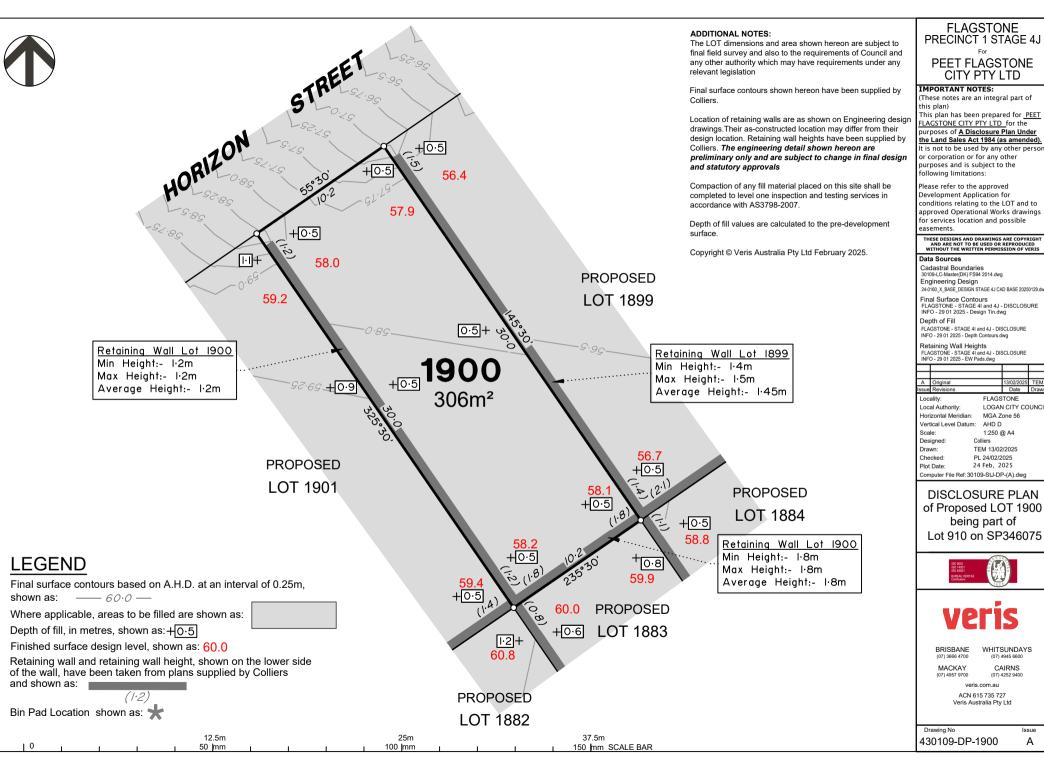
Drawing No

430109-DP-1896 A









CITY PTY LTD

LAGSTONE CITY PTY LTD for the ourposes of A Disclosure Plan Under the Land Sales Act 1984 (as amended)

t is not to be used by any other persor or corporation or for any other purposes and is subject to the

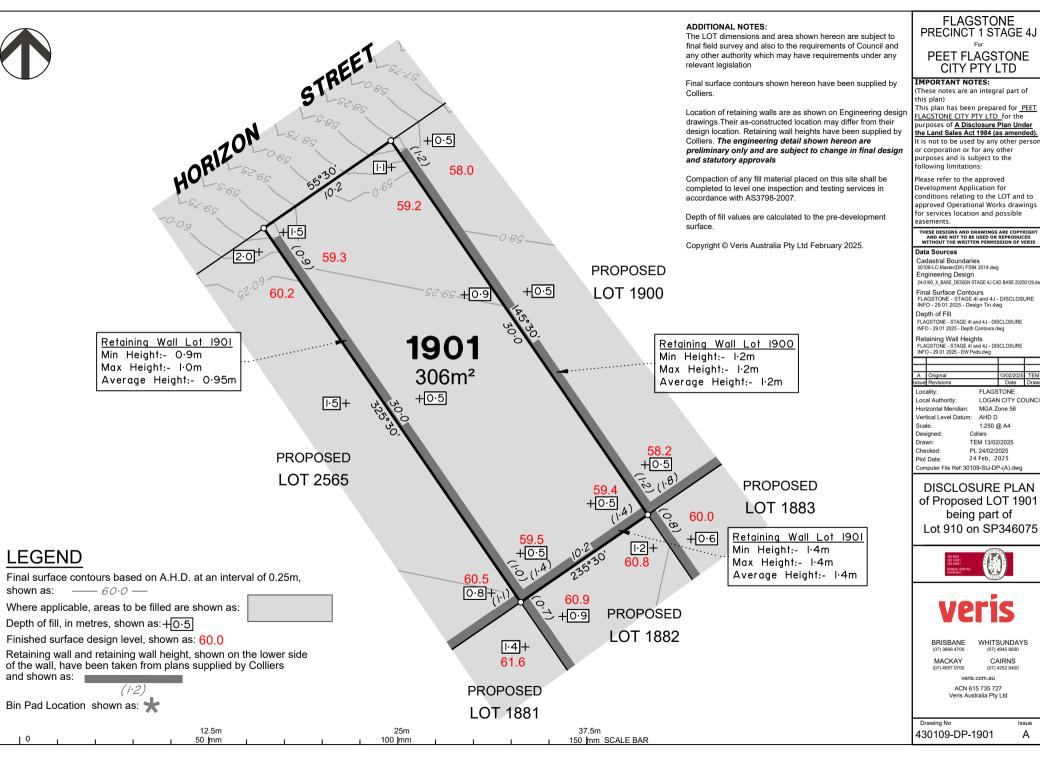
conditions relating to the LOT and to approved Operational Works drawings for services location and possible

Α	Original		13/02/2025	TE	
Issue	Revisions		Date	Dra	
Loc	ality:	FLAGS	FLAGSTONE		
Loc	al Authority:	LOGAN	LOGAN CITY COUN		
Hor	izontal Meridian:	MGA Z	one 56		
Verl	tical Level Datun	n: AHD D			
Sca	le:	1:250 (@ A4		
Des	igned:	Colliers			
Drav	wn:	TEM 13/02	2/2025		
Che	cked:	PL 24/02/2025			
Plot	Date:	24 Feb, 2	025		
		400 011 01	2 (4)		

DISCLOSURE PLAN of Proposed LOT 1900 being part of Lot 910 on SP346075







PEET FLAGSTONE CITY PTY LTD

LAGSTONE CITY PTY LTD for the ourposes of A Disclosure Plan Under the Land Sales Act 1984 (as amended).

t is not to be used by any other persor or corporation or for any other purposes and is subject to the

Please refer to the approved Development Application for conditions relating to the LOT and to approved Operational Works drawings for services location and possible

THESE DESIGNS AND DRAWINGS ARE COPYRIGHT AND ARE NOT TO BE USED OR REPRODUCED WITHOUT THE WRITTEN PERMISSION OF VERIS

FLAGSTONE - STAGE 4I and 4J - DISCLOSURE INFO - 29 01 2025 - Depth Contours.dwg

FLAGSTONE - STAGE 4I and 4J - DISCLOSURE INFO - 29 01 2025 - EW Pads.dwg

Α	Original		13/02/2025	TE	
Issue	Revisions		Date	Dra	
Loc	ality:	FLAGS	FLAGSTONE		
Loc	al Authority:	LOGA	N CITY CC	UN	
Hor	izontal Meridian:	MGA Z	MGA Zone 56		
Ver	tical Level Datun	n: AHD D	AHD D		
Sca	le:	1:250 (@ A4		
Des	igned:	Colliers			
Dra	wn:	TEM 13/02	2/2025		
Checked: F		PL 24/02/2025			
Plot	Date:	24 Feb, 2	025		
_		400 OLI DI	D (4)		

DISCLOSURE PLAN of Proposed LOT 1901 being part of Lot 910 on SP346075

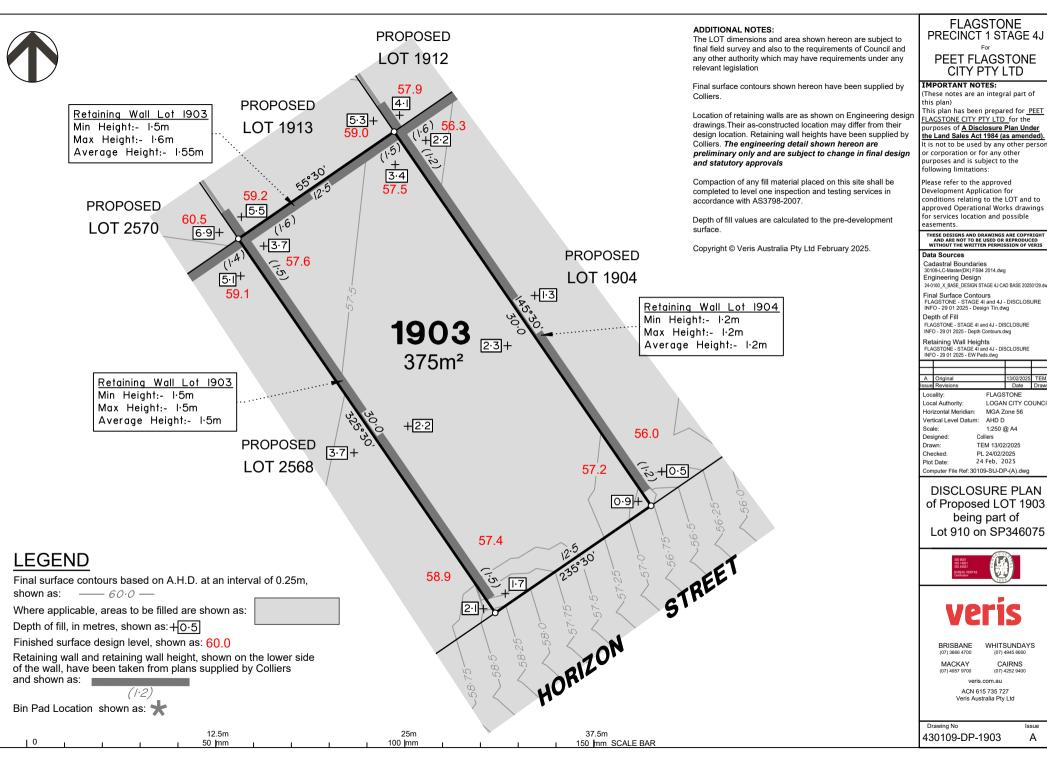




WHITSUNDAYS

veris.com.au

ACN 615 735 727

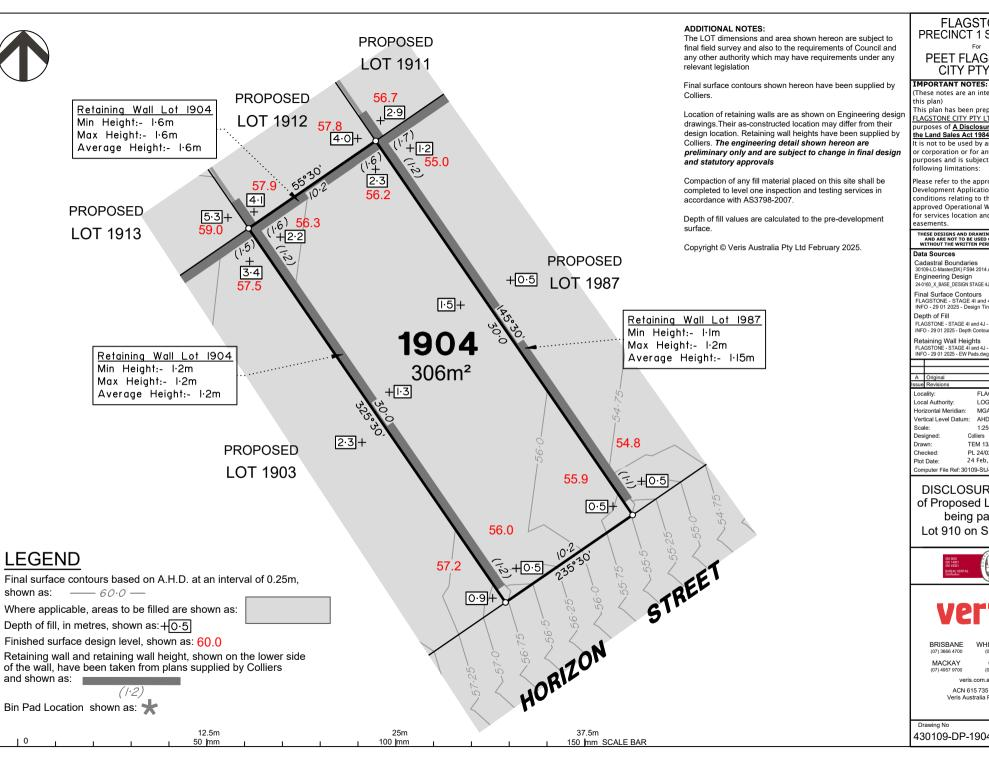


ourposes of A Disclosure Plan Under the Land Sales Act 1984 (as amended).

conditions relating to the LOT and to approved Operational Works drawings for services location and possible

Α	Original		13/02/2025	TE	
Issue	Revisions		Date	Dra	
Loc	ality:	FLAGS	FLAGSTONE		
Loc	al Authority:	LOGA	N CITY CC	UN	
Hor	izontal Meridian:	MGA Z	MGA Zone 56		
Ver	tical Level Datun	n: AHD D	AHD D		
Sca	le:	1:250 (@ A4		
Des	igned:	Colliers			
Dra	wn:	TEM 13/02	2/2025		
Checked: F		PL 24/02/2025			
Plot	Date:	24 Feb, 2	025		
_		400 OLI DI	D (4)		

DISCLOSURE PLAN of Proposed LOT 1903 Lot 910 on SP346075



PEET FLAGSTONE CITY PTY LTD

(These notes are an integral part of

This plan has been prepared for PEET LAGSTONE CITY PTY LTD for the ourposes of A Disclosure Plan Under the Land Sales Act 1984 (as amended).

t is not to be used by any other person or corporation or for any other purposes and is subject to the following limitations:

Please refer to the approved Development Application for conditions relating to the LOT and to approved Operational Works drawings for services location and possible

THESE DESIGNS AND DRAWINGS ARE COPYRIGHT AND ARE NOT TO BE USED OR REPRODUCED WITHOUT THE WRITTEN PERMISSION OF VERIS

Cadastral Boundaries 30109-LC-Master(DK) FS94 2014.dwg Engineering Design

24-0160_X_BASE_DESIGN STAGE 4J CAD BASE 20250129.dw

Final Surface Contours FLAGSTONE - STAGE 4I and 4J - DISCLOSURE INFO - 29 01 2025 - Design Tin.dwg

FLAGSTONE - STAGE 4I and 4J - DISCLOSURE INFO - 29 01 2025 - Depth Contours.dwg

FLAGSTONE - STAGE 4I and 4J - DISCLOSURE INFO - 29 01 2025 - EW Pads.dwg

Α	Original		13/02/2025	TE	
Issue	Revisions		Date	Dr	
Loc	Locality:		GSTONE		
Loc	al Authority:	LOGA	LOGAN CITY COUN		
Hori	izontal Meridian:	MGA	GA Zone 56		
Verl	tical Level Datur	n: AHD	AHD D		
Sca	le:	1:250	@ A4		
Des	igned:	Colliers			
Drav	wn:	TEM 13/0	2/2025		
Che	cked:	PL 24/02	/2025		
Plot	Date:	24 Feb,	2025		
Com	puter File Ref: 30	0109-StJ-E	P-(A).dwg		

DISCLOSURE PLAN of Proposed LOT 1904 being part of Lot 910 on SP346075





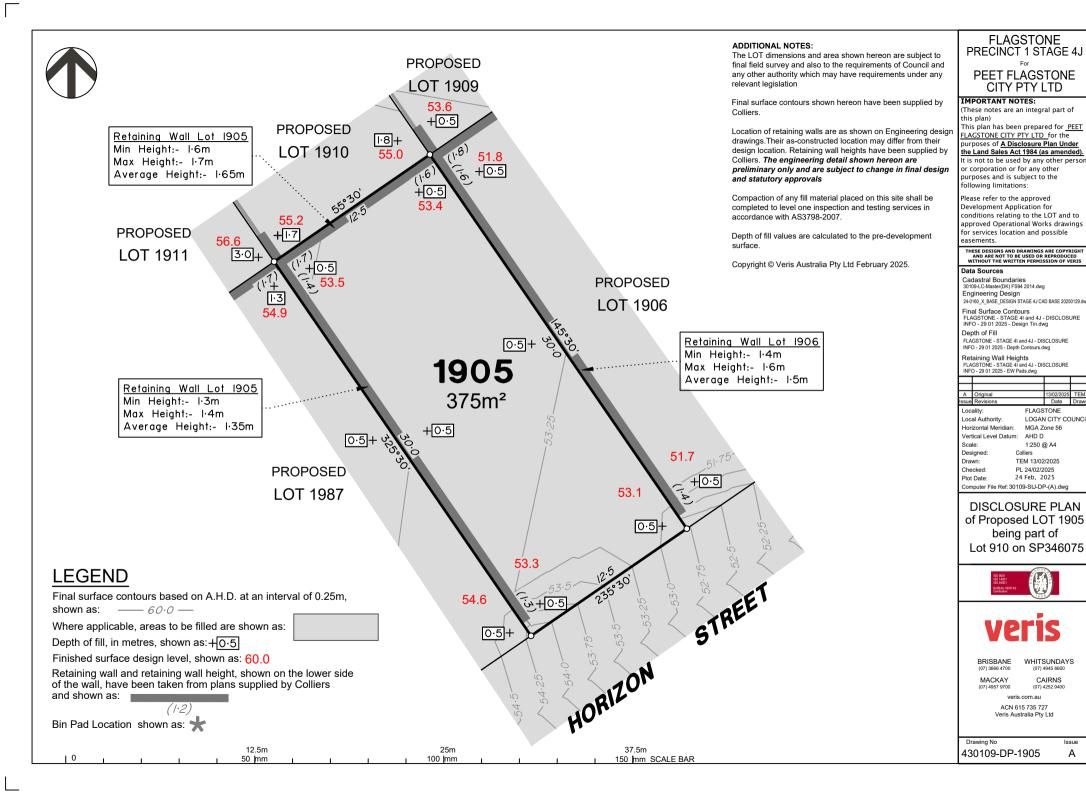
WHITSUNDAYS

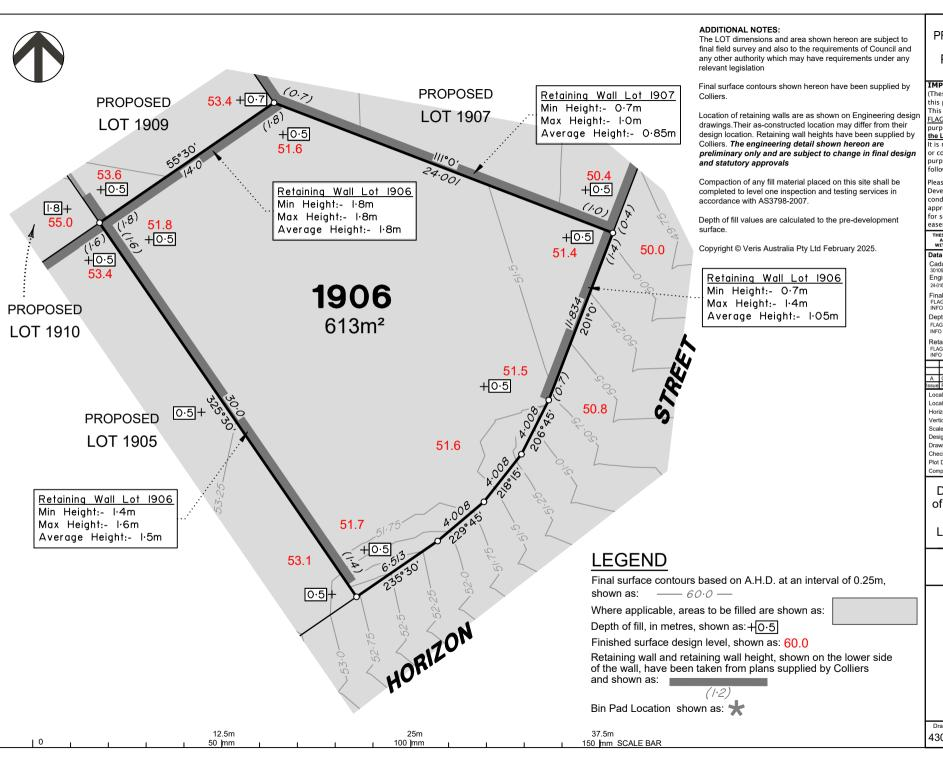
CAIRNS

(07) 4252 9400 veris.com.au

ACN 615 735 727 Veris Australia Pty Ltd

430109-DP-1904





PEET FLAGSTONE

CITY PTY LTD

IMPORTANT NOTES:

(These notes are an integral part of this plan) This plan has been prepared for <u>PEET</u>

FLAGSTONE CITY PTY LTD for the purposes of A Disclosure Plan Under the Land Sales Act 1984 (as amended).

It is not to be used by any other person or corporation or for any other purposes and is subject to the following limitations:

Please refer to the approved Development Application for conditions relating to the LOT and to approved Operational Works drawings for services location and possible easements.

THESE DESIGNS AND DRAWINGS ARE COPYRIGHT AND ARE NOT TO BE USED OR REPRODUCED WITHOUT THE WRITTEN PERMISSION OF VERIS

Data Sources

Cadastral Boundaries 30109-LC-Master(DK) FS94 2014.dwg Engineering Design

24-0160_X_BASE_DESIGN STAGE 4J CAD BASE 20250129.dw

Final Surface Contours
FLAGSTONE - STAGE 4I and 4J - DISCLOSURE
INFO - 29 01 2025 - Design Tin.dwg

Depth of Fill

FLAGSTONE - STAGE 4I and 4J - DISCLOSURE INFO - 29 01 2025 - Depth Contours.dwg

Retaining Wall Heights FLAGSTONE - STAGE 4I and 4J - DISCLOSURE INFO - 29 01 2025 - EW Pads.dwg

Α	Original		13/02/2025	TE
Issue	Revisions		Date	Dra
Loc	ality:	FLAG	STONE	
Loc	al Authority:	LOGA	N CITY CO	DUN
Hor	izontal Meridian:	MGA	Zone 56	
Verl	tical Level Datun	n: AHD	D	
Sca	le:	1:250	@ A4	
Des	igned:	Colliers		
Drav	wn:	TEM 13/0	2/2025	
Che	cked:	PL 24/02	/2025	
Plot	Date:	24 Feb,	2025	
Con	nputer File Ref: 30	109-StJ-E	P-(A).dwg	

DISCLOSURE PLAN of Proposed LOT 1906 being part of Lot 910 on SP346075





BRISBANE (07) 3666 4700

WHITSUNDAYS (07) 4945 6600

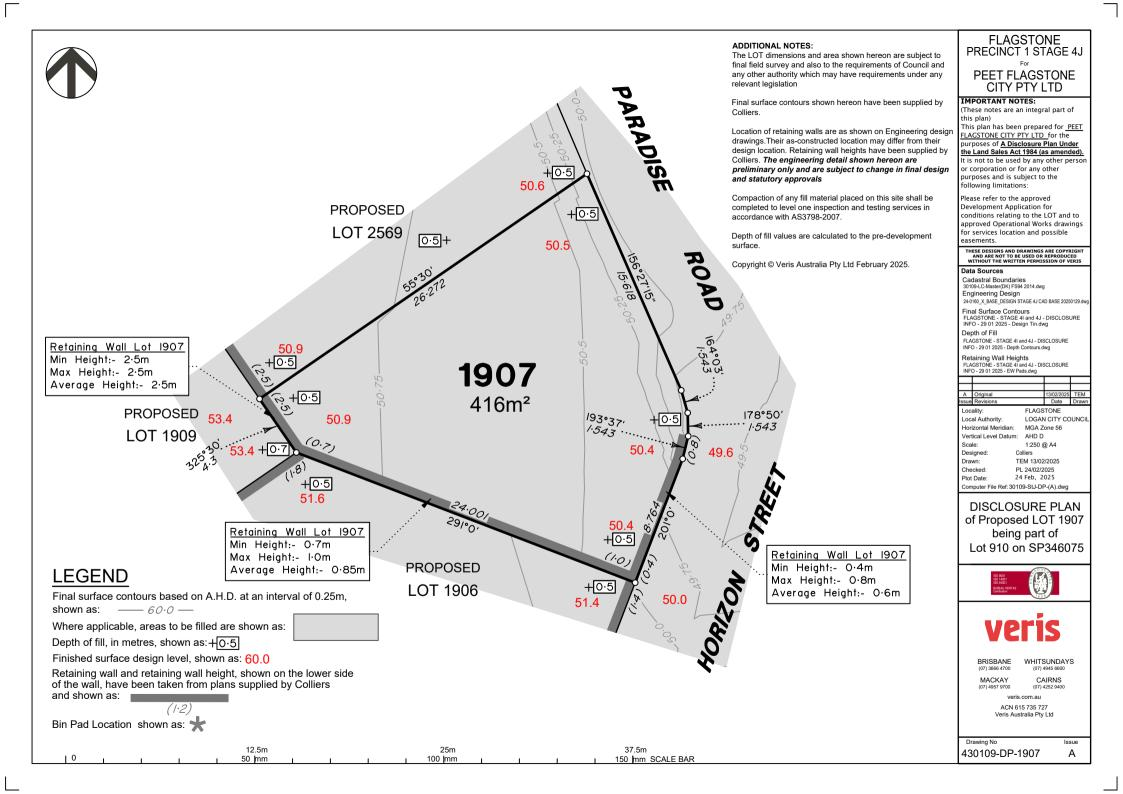
MACKAY (07) 4957 9700

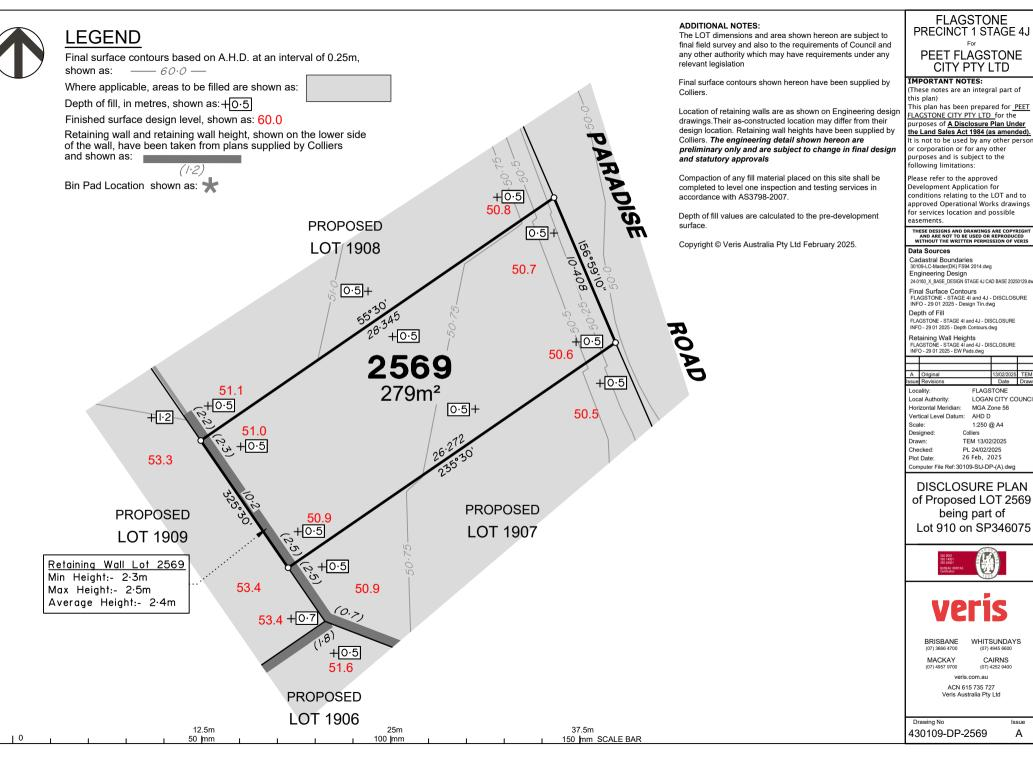
CAIRNS 00 (07) 4252 9400 veris.com.au

ACN 615 735 727 Veris Australia Pty Ltd

Drawing No 430109-DP-1906

6 A





CITY PTY LTD

LAGSTONE CITY PTY LTD for the ourposes of A Disclosure Plan Under the Land Sales Act 1984 (as amended).

t is not to be used by any other person or corporation or for any other purposes and is subject to the

Development Application for conditions relating to the LOT and to approved Operational Works drawings for services location and possible

THESE DESIGNS AND DRAWINGS ARE COPYRIGHT AND ARE NOT TO BE USED OR REPRODUCED WITHOUT THE WRITTEN PERMISSION OF VERIS

FLAGSTONE - STAGE 4I and 4J - DISCLOSURE INFO - 29 01 2025 - Depth Contours.dwg

FLAGSTONE - STAGE 4I and 4J - DISCLOSURE INFO - 29 01 2025 - EW Pads.dwg

	Original			13/02/2025	TEN
Issue	Revisions			Date	Drav
Loc	ality:	F	LAGS	STONE	
Loc	al Authority:	L	OGA	N CITY CC	UNC
Hor	izontal Meridian	٨	IGA Z	one 56	
Ver	tical Level Datur	n: A	HD D		
Sca	le:	1	:250 (@ A4	
Des	igned:	Collie	rs		
Dra	wn:	TEM	13/02	2/2025	
Che	cked:	PL 2	4/02/2	2025	
Plot	Date:	26 F	eb. 2	025	

DISCLOSURE PLAN of Proposed LOT 2569 being part of Lot 910 on SP346075





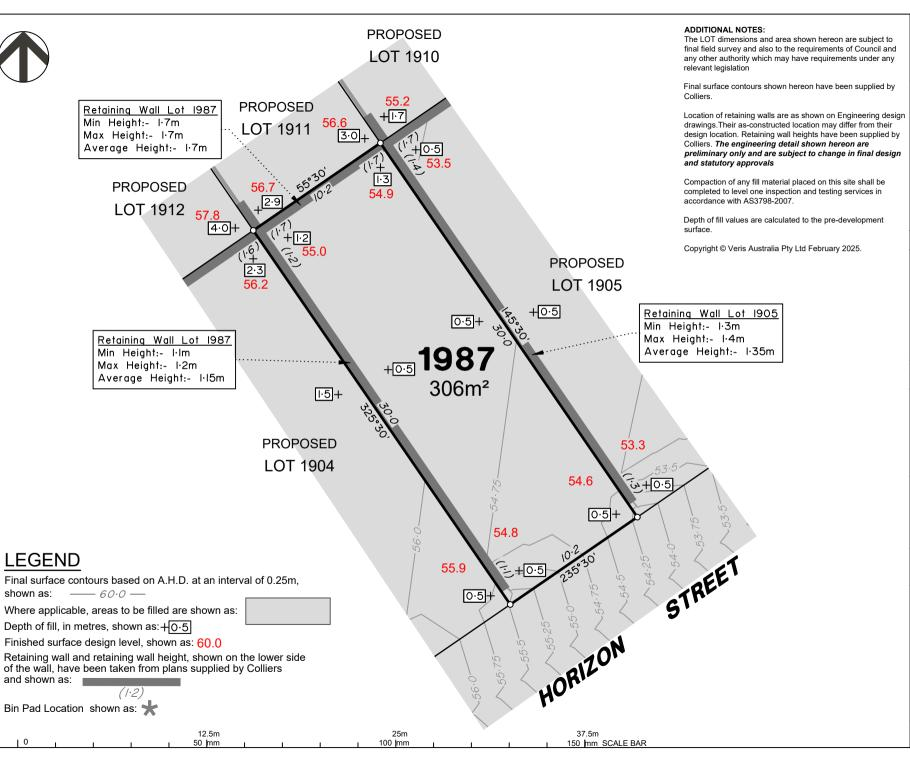
WHITSUNDAYS CAIRNS (07) 4252 9400

Issue

veris.com.au ACN 615 735 727

430109-DP-2569

Α



For

PEET FLAGSTONE CITY PTY LTD

IMPORTANT NOTES:

(These notes are an integral part of this plan)

This plan has been prepared for <u>PEET</u> FLAGSTONE CITY PTY LTD for the purposes of <u>A Disclosure Plan Under</u> the Land Sales Act 1984 (as amended).

It is not to be used by any other person or corporation or for any other purposes and is subject to the following limitations:

Please refer to the approved Development Application for conditions relating to the LOT and to approved Operational Works drawings for services location and possible easements.

THESE DESIGNS AND DRAWINGS ARE COPYRIGHT AND ARE NOT TO BE USED OR REPRODUCED WITHOUT THE WRITTEN PERMISSION OF VERIS

Data Sources

Cadastral Boundaries 30109-LC-Master(DK) FS94 2014.dwg Engineering Design

24-0160_X_BASE_DESIGN STAGE 4J CAD BASE 20250129.dw

Final Surface Contours
FLAGSTONE - STAGE 4I and 4J - DISCLOSURE
INFO - 29 01 2025 - Design Tin.dwg

Depth of Fill

FLAGSTONE - STAGE 4I and 4J - DISCLOSURE INFO - 29 01 2025 - Depth Contours.dwg

Retaining Wall Heights FLAGSTONE - STAGE 4I and 4J - DISCLOSURE INFO - 29 01 2025 - EW Pads.dwg

Α	Original		13/02/2025	TE	
Issue	Revisions		Date	Dra	
Locality:		FLAGS	TONE		
Loc	al Authority:	LOGAN	I CITY CO	UN	
Hor	izontal Meridian:	MGA Z	one 56		
Verl	tical Level Datun	n: AHD D	AHD D		
Sca	le:	1:250 (@ A4		
Des	igned:	Colliers			
Drav	wn:	TEM 13/02	2/2025		
Che	cked:	PL 24/02/2	025		
Plot	Date:	24 Feb, 2	025		
Com	nputer File Ref: 30	0109-StJ-DF	P-(A).dwg		

DISCLOSURE PLAN of Proposed LOT 1987 being part of Lot 910 on SP346075





BRISBANE (07) 3666 4700

WHITSUNDAYS (07) 4945 6600

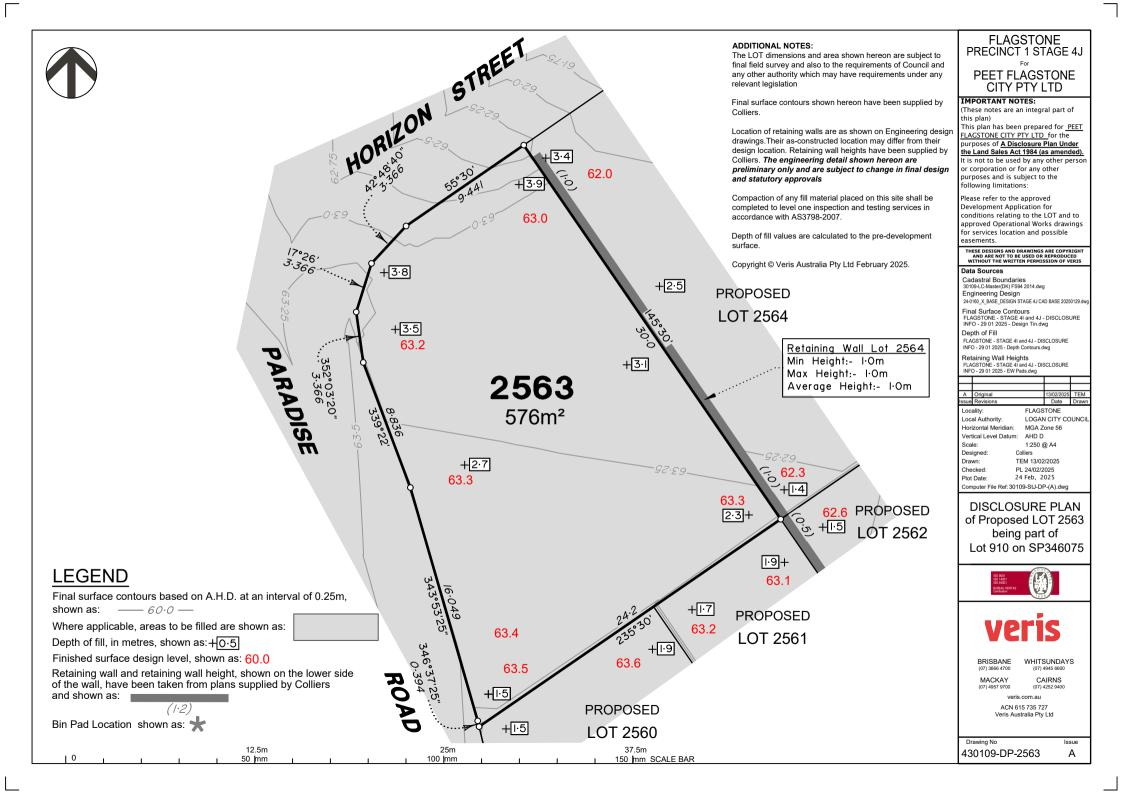
MACKAY CAIRNS (07) 4957 9700 (07) 4252 9400

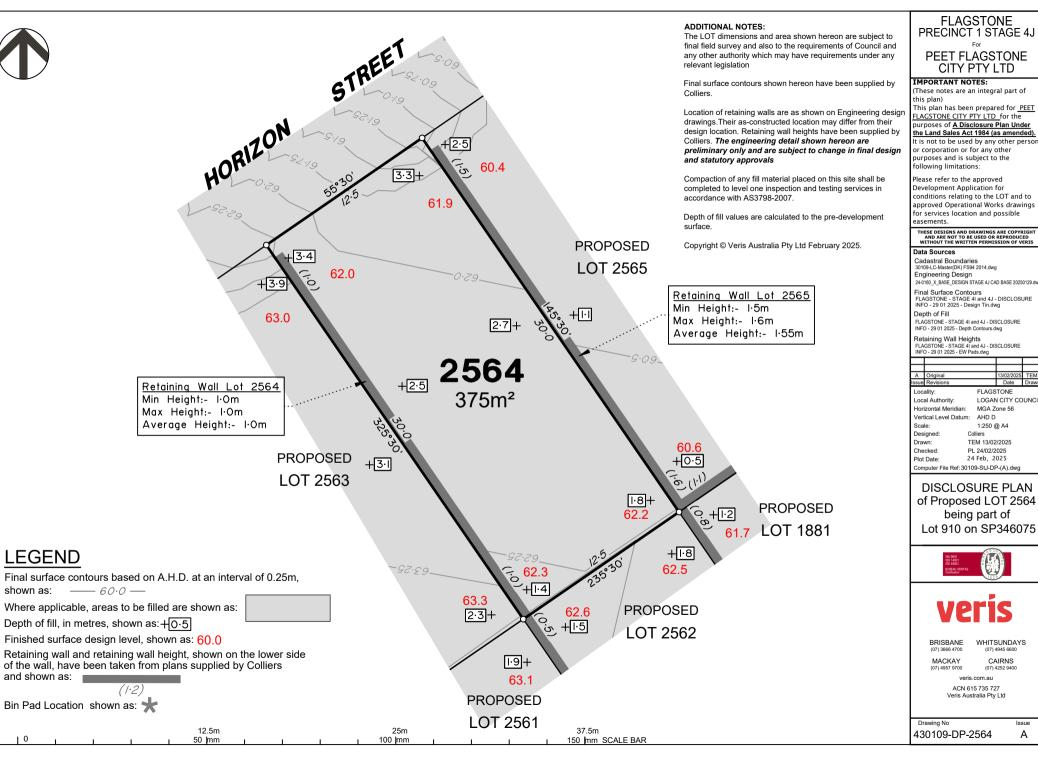
> veris.com.au ACN 615 735 727

ACN 615 735 727 Veris Australia Pty Ltd

Drawing No 430109-DP-1987

A





CITY PTY LTD

(These notes are an integral part of

LAGSTONE CITY PTY LTD for the ourposes of A Disclosure Plan Under the Land Sales Act 1984 (as amended).

t is not to be used by any other persor or corporation or for any other purposes and is subject to the

Please refer to the approved Development Application for conditions relating to the LOT and to approved Operational Works drawings for services location and possible

THESE DESIGNS AND DRAWINGS ARE COPYRIGHT AND ARE NOT TO BE USED OR REPRODUCED WITHOUT THE WRITTEN PERMISSION OF VERIS

FLAGSTONE - STAGE 4I and 4J - DISCLOSURE INFO - 29 01 2025 - Depth Contours.dwg

Retaining Wall Heights

Α	Original		13/02/2025	TE	
Issue	Revisions		Date	Dra	
Loc	ality:	FLAGS	TONE		
Loc	al Authority:	LOGAN	CITY CO	UN	
Hor	Horizontal Meridian:		MGA Zone 56		
Ver	Vertical Level Datum:				
Sca	ile:	1:250 @	@ A4		
Des	signed:	Colliers			
Dra	wn:	TEM 13/02	2/2025		
Che	ecked:	PL 24/02/2	025		

DISCLOSURE PLAN of Proposed LOT 2564 being part of Lot 910 on SP346075



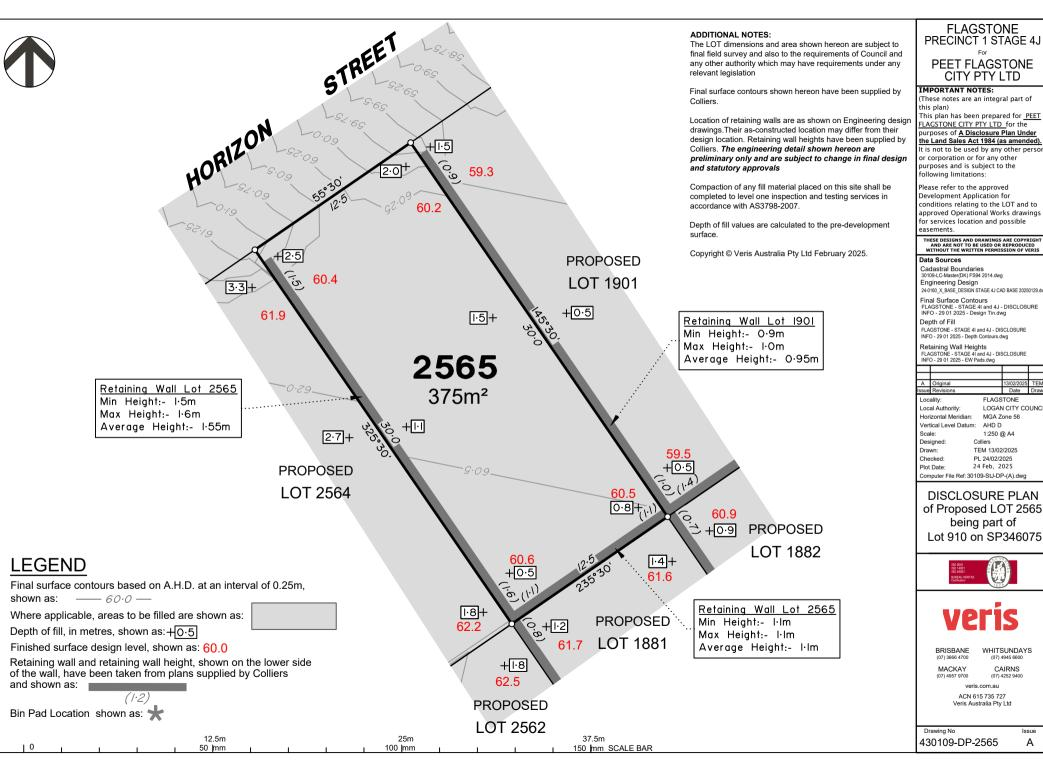


WHITSUNDAYS

CAIRNS (07) 4252 9400

veris.com.au

ACN 615 735 727 Veris Australia Pty Ltd



PEET FLAGSTONE CITY PTY LTD

LAGSTONE CITY PTY LTD for the ourposes of A Disclosure Plan Under

t is not to be used by any other persor or corporation or for any other purposes and is subject to the

Development Application for conditions relating to the LOT and to approved Operational Works drawings for services location and possible

24-0160_X_BASE_DESIGN STAGE 4J CAD BASE 20250129.dw

Α	Original		13/02/2025	TE	
Issue	Revisions		Date	Dra	
Loc	ality:	FLAGS	FLAGSTONE		
Loc	al Authority:	LOGAN	CITY CO	UN	
Hor	izontal Meridian	MGA Z	one 56		
Ver	tical Level Datur	n: AHD D	AHD D		
Sca	le:	1:250 (@ A4		
Des	igned:	Colliers			
Dra	wn:	TEM 13/02	2/2025		
Che	cked:	PL 24/02/2	025		
Plot	Date:	24 Feb, 2	025		
Con	nutor File Bof: 20	1100 C+1 D1	O (A) dwa		

DISCLOSURE PLAN of Proposed LOT 2565 being part of Lot 910 on SP346075





