
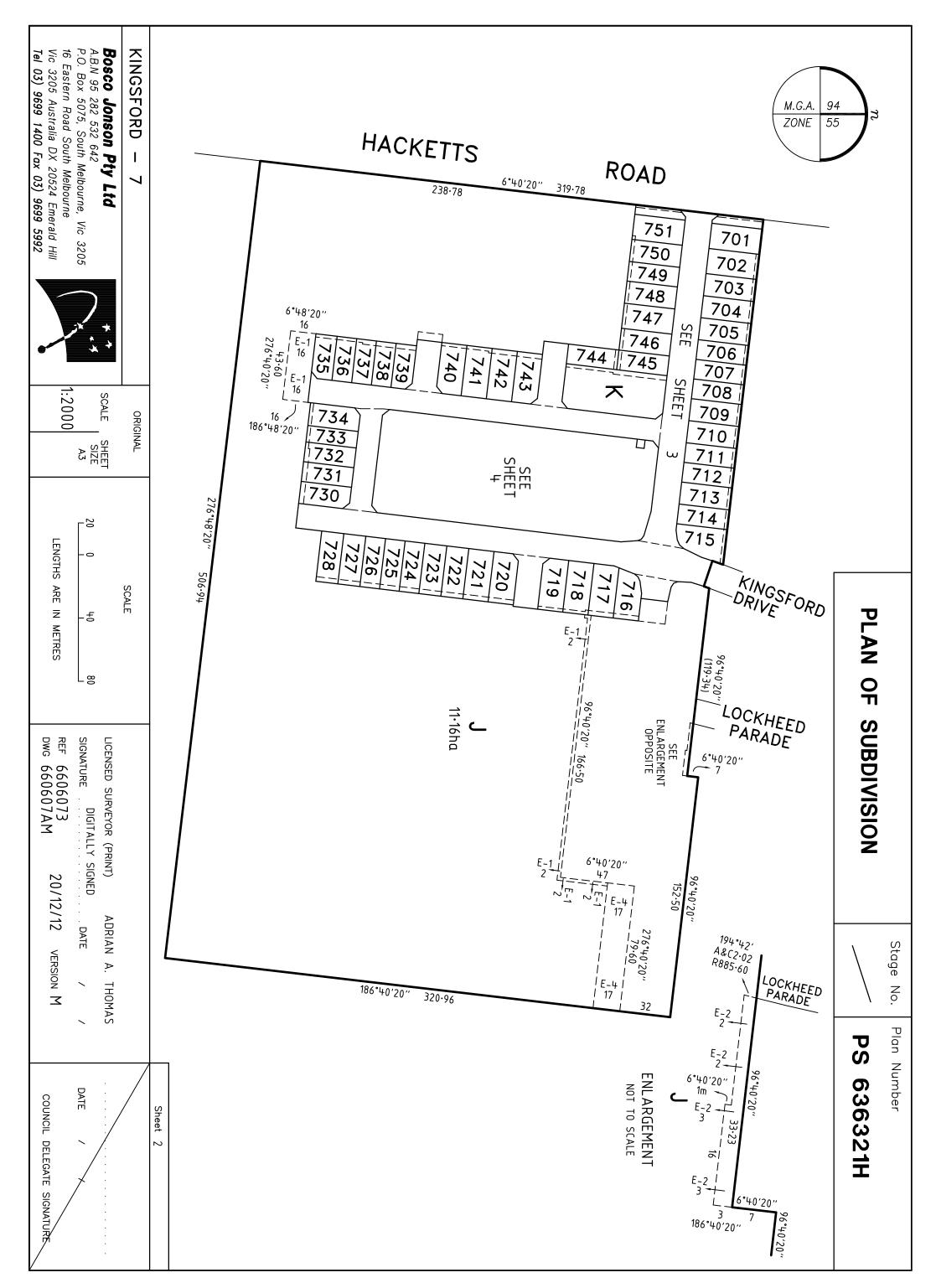
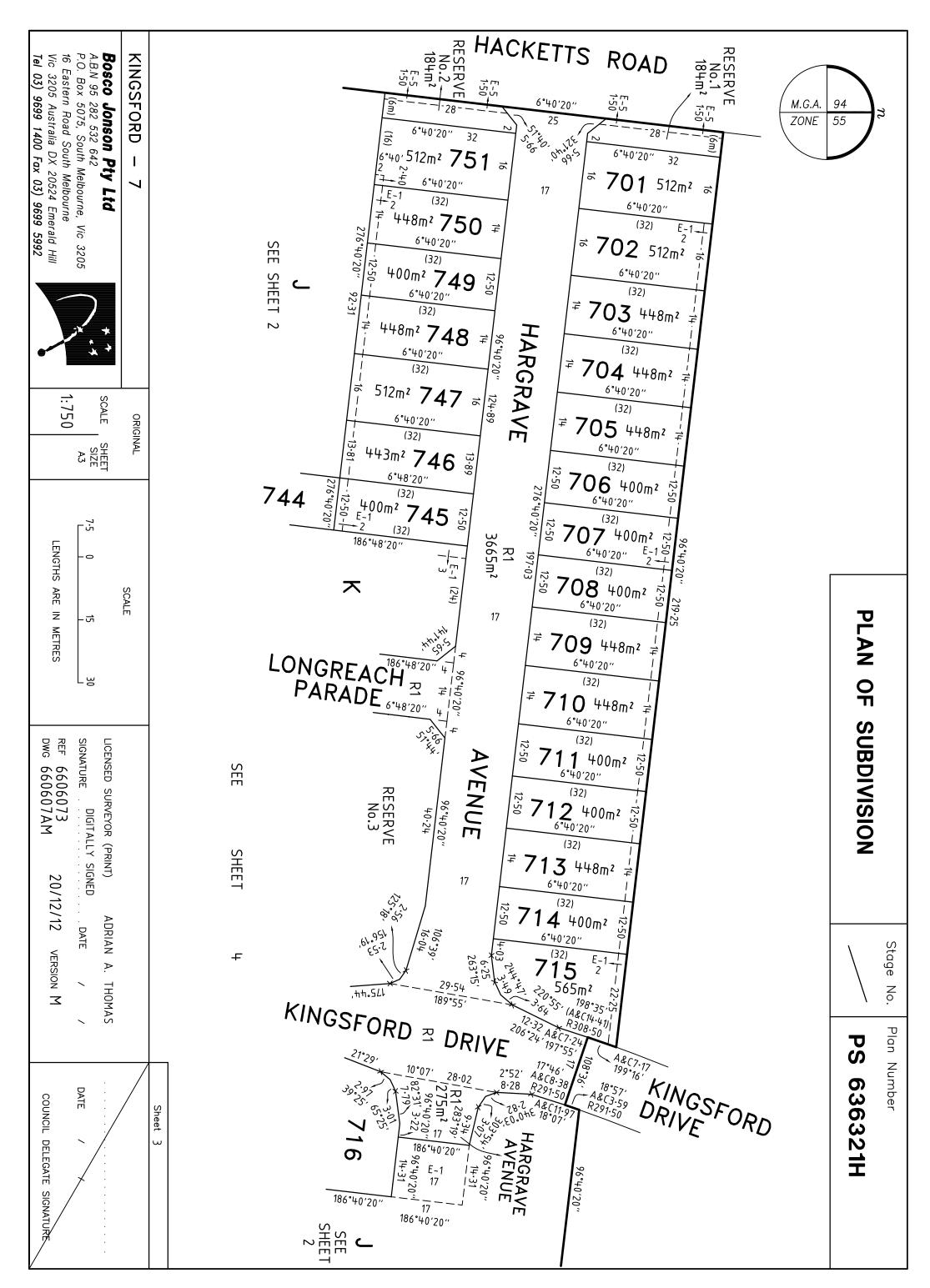
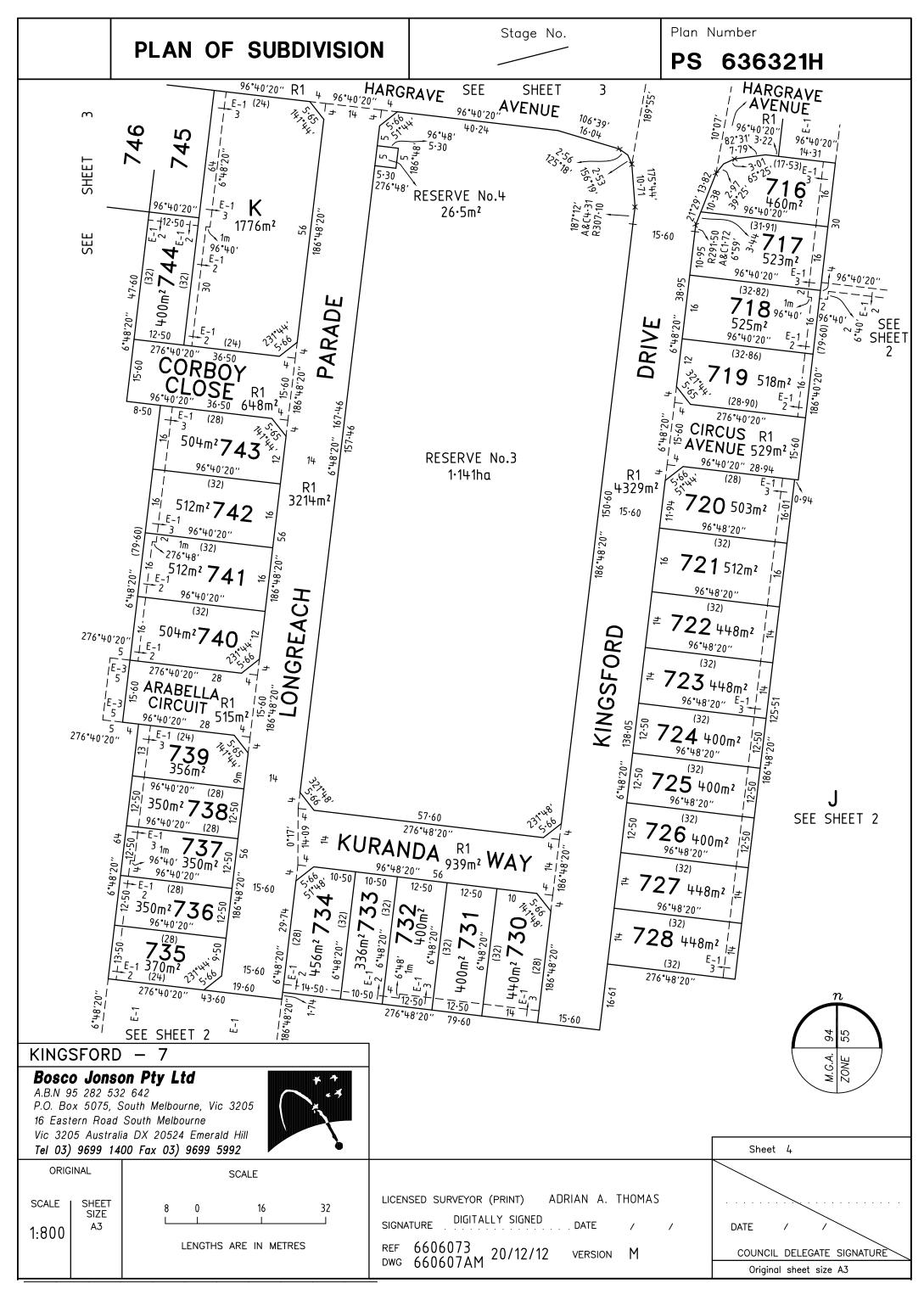
				Stage No.	LRS use only	Plan I	Number
	PLAN OF SU	BDIVIS	SION		EDITION	PS	636321H
Parish:	Location of Lo DEUTGAM	ınd		Council No		COUNCIL	Ref:
Township: Section: Crown Allotme	× ×	TS)		2. This plar Date of		(7) of the Su tion 6	
Crown Portion:					=	under section	18 of the Subdivision Act 1988
Title Reference	e: VOL 11338 F	OL 504		has/has	not been made. irement has been satisfied.		
Last Plan Refe	erence: PS 636320K L	от н		., .	irement is to be satisfied in Delegate	Stage	
Postal Address (at time of subdiv				Date	/ /		
MGA Co-ording (of approx. centre of land in plan)		7	one: 55	Re–certi Council [Council S		e Subdivision	Act 1988
Vesti	ng of Roads and/a		es	Date	/ /		
ldentifier	Council/Body,	/Person					
ROAD R1	WYNDHAM CITY C				Noto	tions	
RESERVE No.1 RESERVE No.2				Staging	This 🏟/is not a stage Planning Permit No. N	d subdivision	8
RESERVE No.3 RESERVE No.4	WYNDHAM CITY C	OUNCIL		Depth Lir	nitation 15.24m BEI		
				LOTS 1 TO 7	700, 729 & A TO I (ALL INCLU	SIVE) HAVE B	EEN OMITTED FROM THIS PLAN
				AREA OF LA	ND SUBDIVIDED (EXCLUDING L	DT J) - 4.9901	ια
			L		NINTS ARE SHOWN THUS:		
				Survey	This plan is/i s_not based o	on survey	
THIS IS A SPE	AR PLAN				has been connected to pened ned Survey Area No.	ermanent ma —	arks no(s) 19 & 73
		Easemer	nt Informa	tion			
Legend: E	— Encumbering Easement, (the Nature of an Easem			A – R –	Appurtenant Easement Encumbering Easement (Road)	LRS use only
Subject Land	Purpose	Width (metres)	Origin		Land Benefited/In Favou	ır Of	Statement of Compliance/
	INAGE 'ERAGE	SEE DIAG SEE DIAG	THIS PLA THIS PLA		WYNDHAM CITY COUNCIL CITY WEST WATER LIMITED		Exemption Statement
	INAGE 'ERAGE	SEE DIAG SEE DIAG	PS63423 PS63423		WYNDHAM CITY COUNCIL CITY WEST WATER LIMITED		Received
E-3 DRAI	INAGE	SEE DIAG	THIS PL	AN	WYNDHAM CITY COUNCIL		Date / /
E-4 SEW	ERAGE	SEE DIAG	THIS PL	AN	CITY WEST WATER LIMITED		
E-5 POW	/ERLINE	SEE DIAG	THIS PLAN - ELECTRICITY I		POWERCOR AUSTRALIA LTE)	









Plan Number

PS 636321H

CREATION OF RESTRICTION

The following restriction is to be created upon registration of Plan of Subdivision No. PS636321H (Plan of Subdivision) by way of a restrictive covenant and as a restriction as defined in the Subdivision Act 1988.

Land to benefit:	Lots 701 to 728 and 730 to 751 (both inclusive) on the Plan of Subdivision	
Land to be burdened:	Lots 701 to 728 and 730 to 751 (both inclusive) on the Plan of Subdivision	

DESCRIPTION OF RESTRICTION

Except with the written consent of Peet Limited and in all other instances with the written consent of each and every registered proprietor of a benefiting Lot on the Plan of Subdivision the registered proprietor or proprietors for the time being of any burdened Lot on the Plan of Subdivision shall not:

Subdivision/Consolidation

- (a) subdivide or allow the Lot to be subdivided on lots 703-714, 717-718, 721-728, 731-733, 736-738, 741-742 and 744-750.
- (b) consolidate or allow the Lot to be consolidated.

Primary Dwelling Construction


- (c) build or allow to be built on the Lot a dwelling that has not been approved by Peet Limited or the Kingsford Design Review Panel in accordance with the Kingsford at Point Cook Design Guidelines.
- (d) build or allow to be built a dwelling house constructed:
 - (i) with no less than two different building materials to the primary facade;
 - (ii) in a style which is a period reproduction;
 - (iii) with window frames and glazing that contrast the colour of facades;
 - (iv) with a roof:
 - (1) if pitched, at a pitch of less than 22 degrees;
 - (2) of any material other than colour bonded steel sheeting or tile, slate or shingles;
 - (3) of a colour not listed in the following table (or a similar colour regardless of whatever product name by which it may be identified); and

Colorbond Windspray	Colorbond Jasper	Colorbond Dune		
Colorbond Bushland	Colorbond Woodland Grey	Colorbond Monument		

Table d(v) Colour palette for colour bonded steel and reference colours for tiles

- (e) on Lots 701, 715, 716, 719, 720, 730 and 751 build or allow to be built a dwelling house without an eave overhang of at least 450 millimetres to the entire dwelling house;
- (f) on Lots 702, 703, 704, 705, 706, 707, 708, 709, 710, 711, 712, 713, 714, 717, 718, 721, 722, 723, 724, 725, 726, 727, 728, 745, 746, 747, 748, 749 and 750 build or allow to be built a dwelling house without an eave overhang of at least 450 millimetres to the front facade;
- (g) on Lots 701, 715, 716, 719, 720, 730, 734, 735, 739, 740, 743 and 751 build or allow to be built a dwelling house which does not address both primary and secondary street frontages with similar architectural designs; except along the Lot boundary where a zero Lot tolerance is approved;
- (h) allow any external plumbing and electrical services (including waste pipes and fittings but not including down pipes and guttering) to be visible from the street.

continued.



PLAN O	F SUBDIVISION
--------	---------------

Plan Number

PS 636321H

CREATION OF RESTRICTION (CONTINUED)

Garage

- (i) build or allow to be built a dwelling house which does not simultaneously have constructed one roofed garage.
- (j) build or allow to be built a garage that is not set back from the primary building line a minimum of 540 millimetres.
- (k) build or allow to be built a carport.
- (l) build or allow to be built a garage with overall external width of 6 metres or more.
- (m) build or allow to be built a garage or garage doors of a colour and style which does not complement the colour and style of the dwelling house.

Outbuildings

- (n) build or allow to be built on the Lot outbuildings (including any garage, workshop, garden shed, storage shed or other outbuilding)
 (i) which exceed 20 square metres in floor area;
 - (ii) which has a maximum height of greater than 3.6 metres;
 - (iii) which is visible from the primary street frontage; and
 - (iv) which are not consistent with the dwelling house in design, colour and materials.
- (o) allow any ancillary items (including but not limited to clothes lines, rainwater tanks, solar hot water panels, hot water services, heating and cooling plants, clothes lines, bins, storage areas or parts thereof to be visible from the street.
- (p) allow any external antennas or external satellite dishes on the Lot.
- (q) build or allow to be built on the Lot any meter enclosures which are not complementary to the overall design of the dwelling house

Fencing

(r) build or allow to be built on the Lot a fence other than a side or rear boundary fence that is situated not less than 840mm from the primary facade of a dwelling house.

Design Plans


(s) commence, carry out, erect, construct or alter any development on the Lot, or enter into any agreement for such action without applicable plans and specifications (including finishes schedules) being first prepared and submitted to and approved by Peet Limited or the Kingsford Design Review Panel and then only in compliance with any condition (consistent with any restrictions affecting the Lot) imposed by Peet Limited or the Kingsford Design Review Panel in respect of that approval.

Landscaping

- (t) allow landscaping to the front street view to remain or be left incomplete for a period of more than six months after the date of issue of the Occupancy Permit for the dwelling house.
- (u) permit the letter box and street numbering to remain uninstalled before occupation of the dwelling house.

Recreational Vehicles

(v) allow any plant or machinery or any recreation vehicle or commercial vehicle, (including without limitation a caravan, boat, box trailer, boat trailer, and car trailer but excluding any motor cycle, motor car, motor station wagon or utility or four wheel drive car registered for use on a highway) to be left or parked on the street or on the Lot between the building line and the front boundary (unless either of those occurs during the normal course of business by a visiting trades person) or on the nature strip or footpath.



	PLAN OF SUBDIVISION	Stage No.	Plan Number	
			PS 636321H	
ſRF	ATION OF RESTRICTION (CONTINUED)			
CIVE				
Driv	veway Construction			
(w)	construct or allow to be constructed any driveway on the Lot of any material other than pavers, exposed aggregate or coloured concrete.			
(x)	leave any driveway incomplete or partly constructed before occupation of the dwelling house or after the issue of an Occupancy Permit for the dwelling house constructed on the Lot.			
(y) (z)	construct or allow to be constructed any driveway that is less than 300 millimetres from the side boundary. construct or allow to be constructed more than one driveway or one motor vehicle crossover per lot without the written approval of Peet Limited or the Kingsford Design Review Panel and in the case of a motor vehicle crossover, which does not match the colour and finish of the original motor vehicle crossover to the Lot as provided by Peet Limited.			
(aa)	construct or allow to be constructed any driveway or cro	ssover with width of more than 40% of	the overall frontage of the Lot.	
Sus	tainability			
(bb)	construct or allow to be constructed on the Lot a dwellin efficient design as specified by the Victorian Government.	ng house which does not achieve minimum	energy rating requirements for energy	

Telstra Smart Community

(cc) construct or allow to be constructed on the Lot a dwelling house which is not equipped and cabled with an Optical Network Terminal for connection to Telstra Smart Community.

Display Homes

(dd) permit any dwelling house constructed on the Lot to be used for the purposes of a display home or for the purposes of marketing display homes unless prior written consent of Peet Limited has first been obtained.

Signage

(ee) erect, permit or allow to be erected or to remain erected on the Lot any advertisement, hoarding, sign or similar structure and will not permit the Lot or any building or buildings constructed thereon to be used for the display of any advertisement, sign or notice provided that this restriction shall not prevent the erection of a signboard that the Lot is for sale and shall not prevent the display of the nameplate or light of any medical practitioner, dentist, legal practitioner or other such professional trade or business nameplate.

Delivery of Building Materials

(ff) allow any building materials to be delivered or stored on the nature strip or anywhere else outside the title boundary of the Lot upon which the dwelling house is being constructed and allow any rubbish to remain unsecured on the Lot

The restrictions specified in paragraphs (a) to (gg) (inclusive) shall cease to burden any Lot on the Plan of Subdivision with effect from 31 December 2020.

For the purposes of this restriction "Peet Limited" means Peet Limited ACN 008 665 834 or any of its related bodies corporate within the meaning of Section 50 of the Corporations Act 2001.

