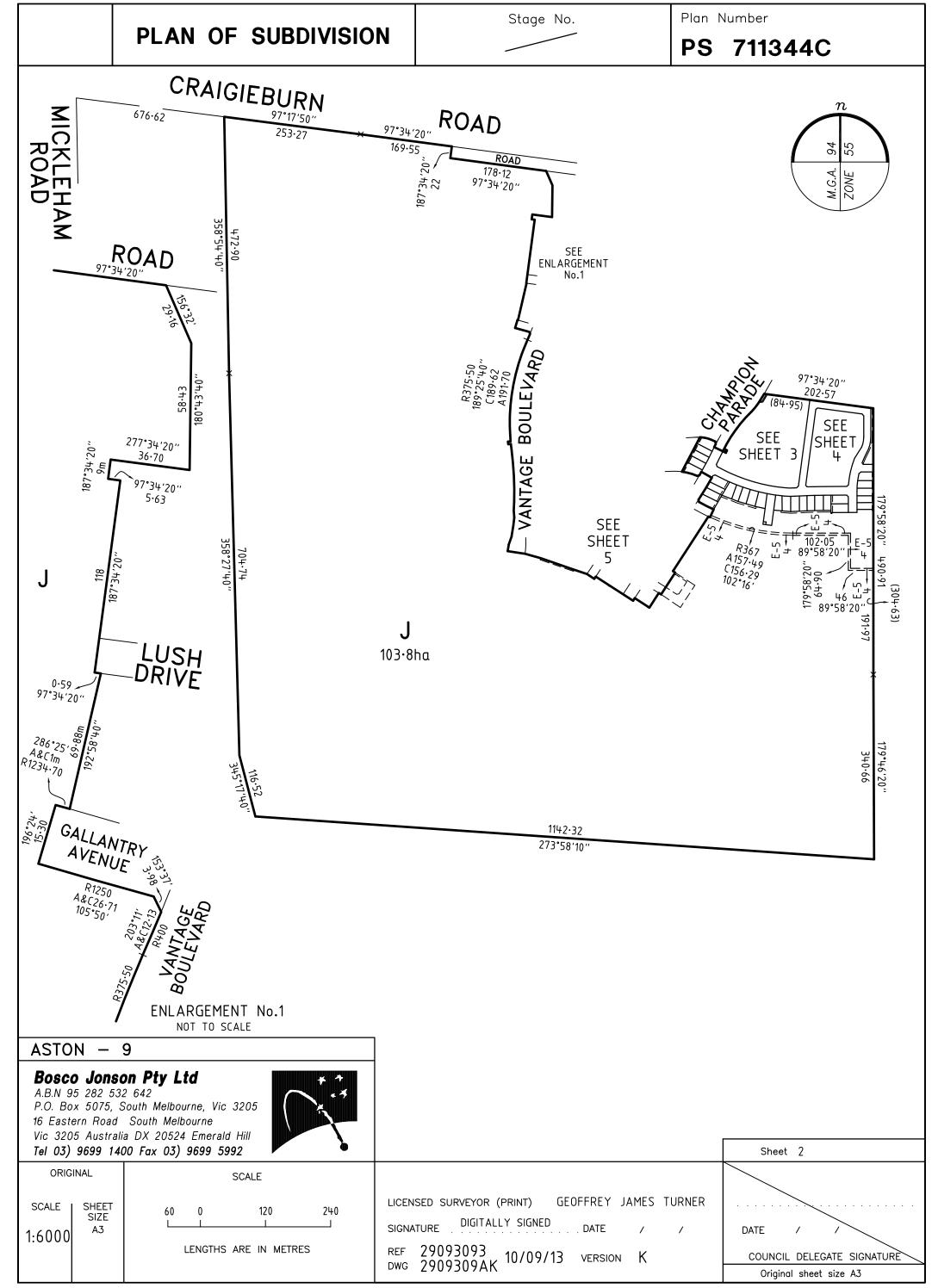
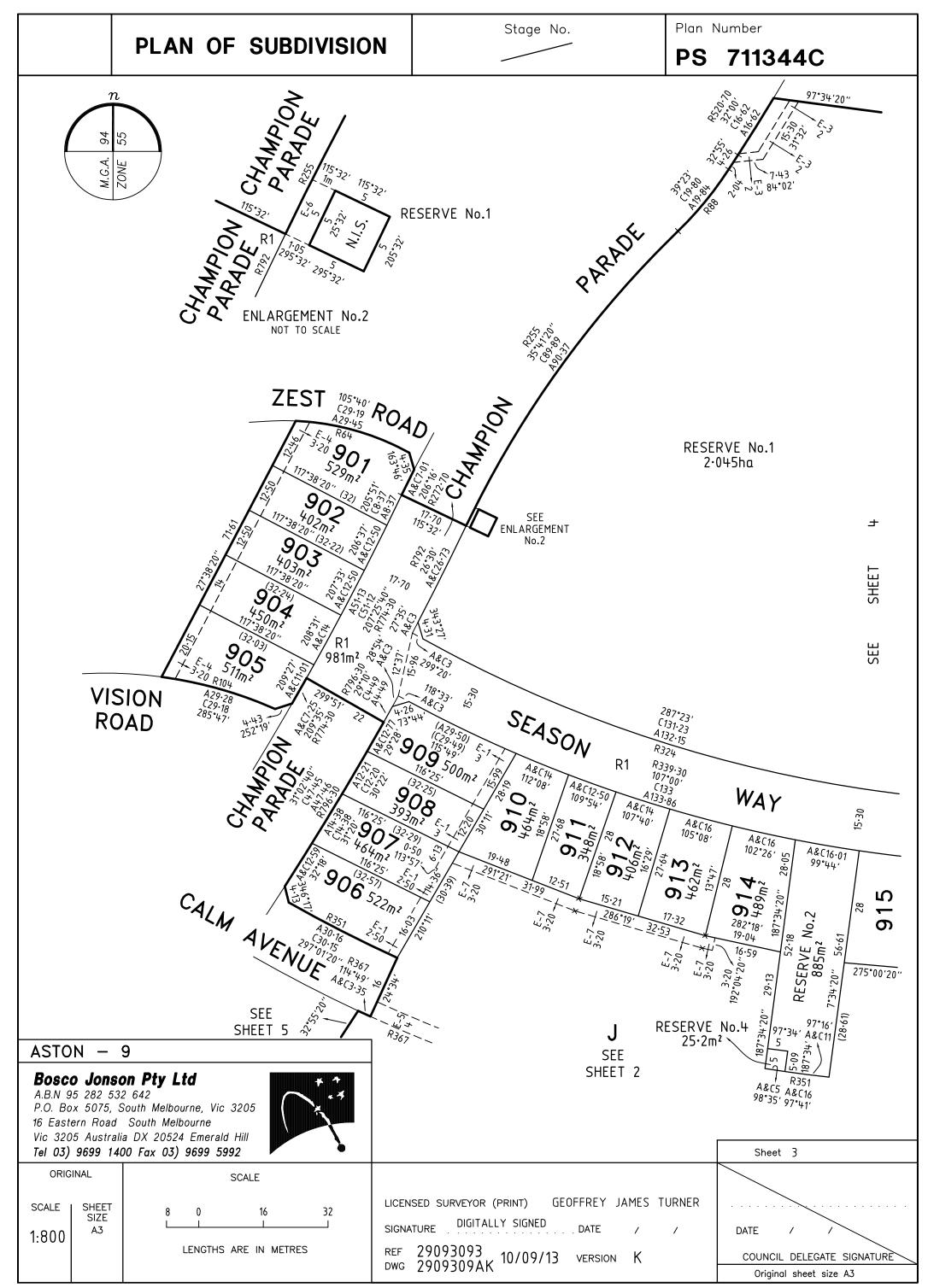
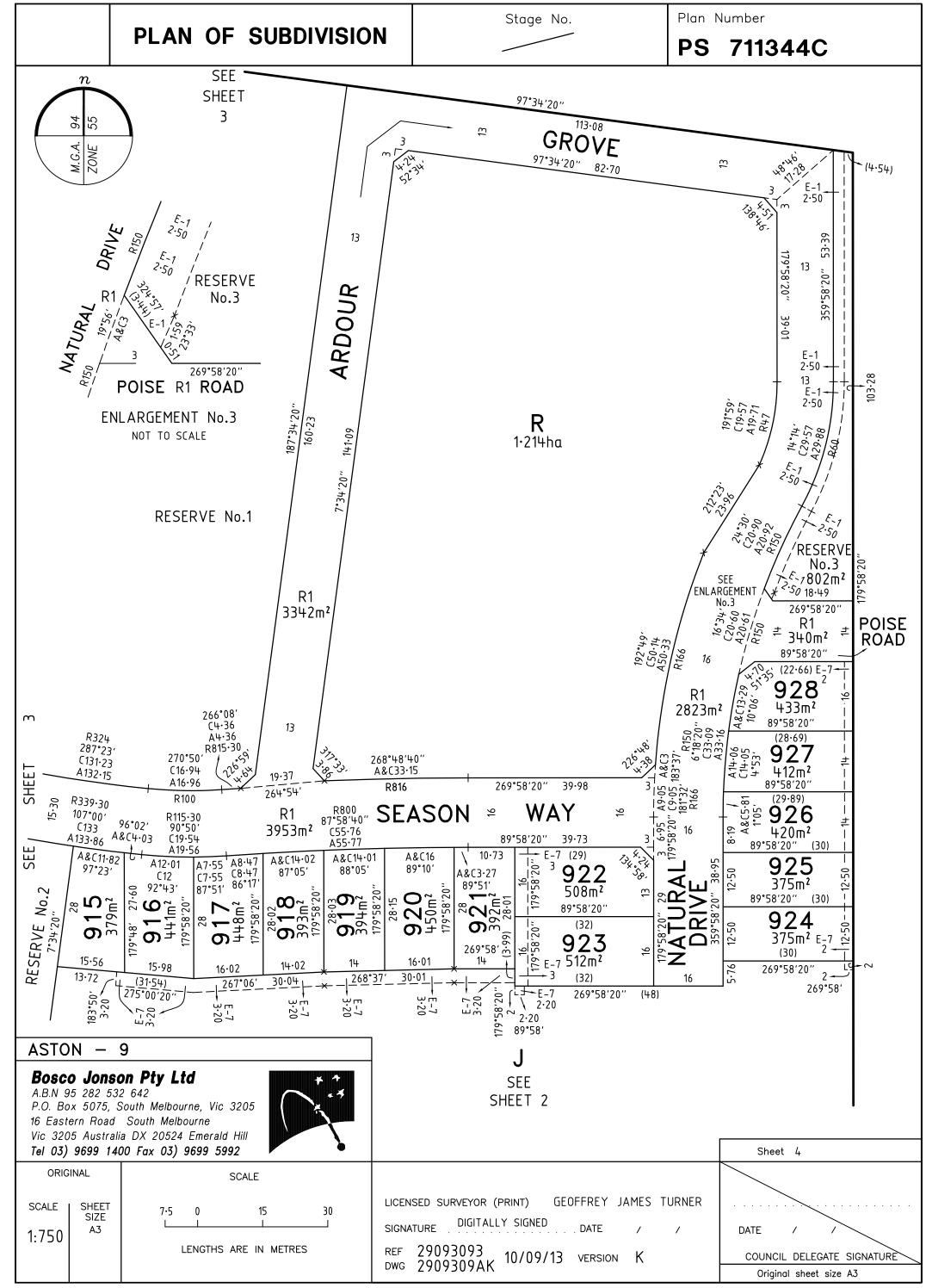
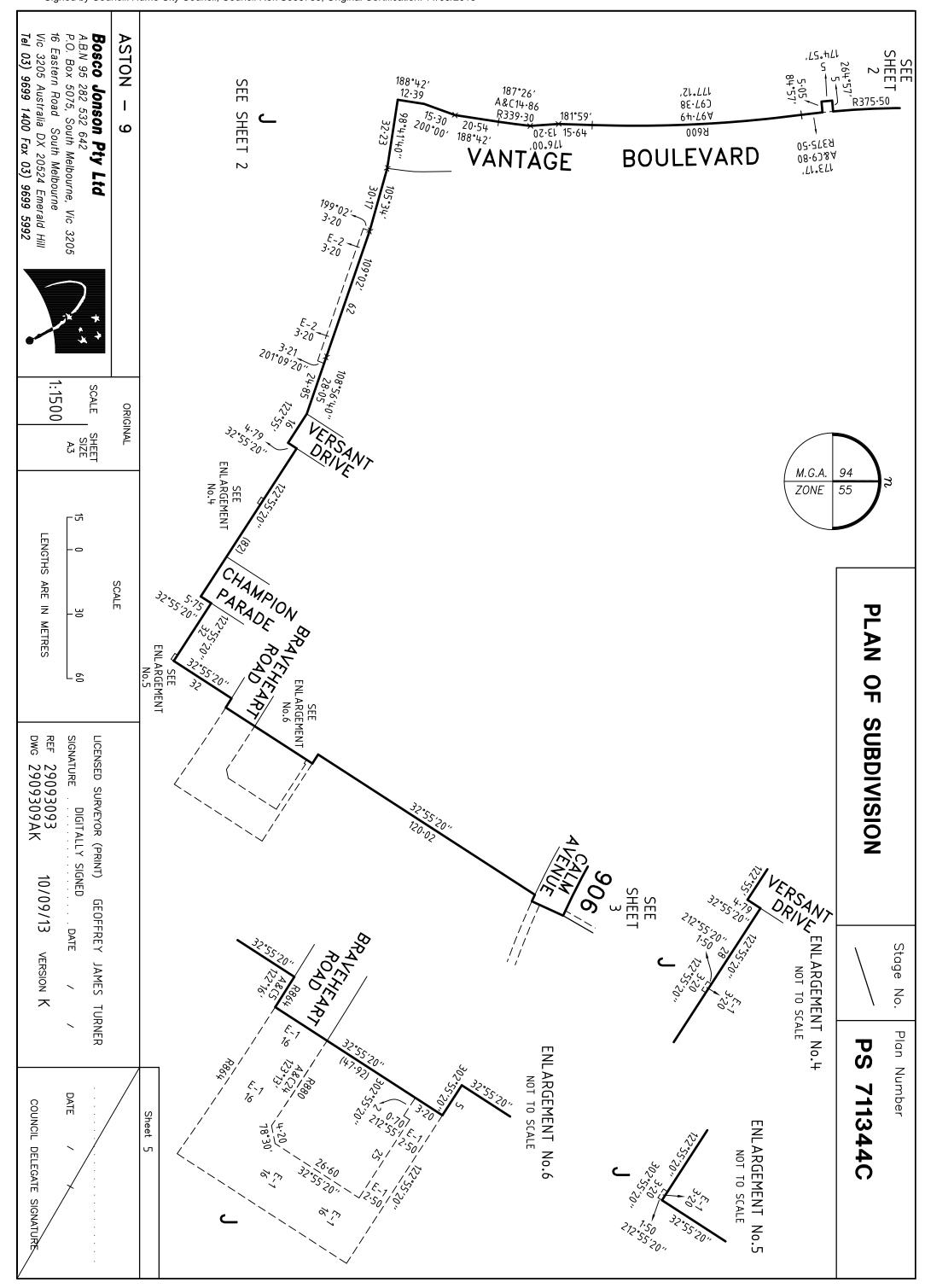
					Stage No.	LRS use only	Plan	Number
	PI	LAN OF SU	BDIVIS	SION		EDITION	PS	711344C
Postal Ac (at time of MGA Co- (of approx. of land in	Ilotment: Ilotment: ortion: erence: n Reference ddress: f subdivision) -ordinates centre plan) Vesting fier		(PARTS)  L 8Y  OAD 064  Zor Reserve /Person	one: 55	2. This plan Date of o 3. This is a  OPEN SPAC  (i) A requiren has/has r  (ii) The requir  (iii) The requir  Council De Council Se Date	Council Certificatione: HUME CITY COUNTS certified under section 6 is sertified under section 11 riginal certification under sectionstatement of compliance issues the section of the sect	ion and NCIL of the Subdivision (7) of the Stion 6 ued under section Stage tions	Endorsement Ref: vision Act 1988. ubdivision Act 1988. / ction 21 of the Subdivision Act 1988.  18 of the Subdivision Act 1988
RESERVI RESERVI  RESERVI  OTHER TO REMOV E-5 IN LC CHAMPION TO REMOV PS718118Y DRIVE & GROUNI BY AGREE	E No.2 E No.4  PURPOSI VE EASEMEN OT L ON PS7 N PARADE. VE THAT PAY Y NOW CONT POISE ROAD.  DS FOR	HUME CITY COUNCIL HUME CITY COUNCIL JEMENA ELECTRICIT  E OF PLAN T E-7 & THAT PART OF 718118Y NOW CONTAINED ART OF EASEMENT E-1 IN AINED WITHIN SEASON W . REMOVAL OF EASI	L Y NETWORK EASEMENT WITHIN LOT L ON JAY, NATURAL	_	Depth Lim  TANGENT POIN  LOTS 1 TO 90  OMITTED FROM  AREA OF LAN  Survey  This survey h	Planning Permit No. F  nitation DOES NOT A  NTS ARE SHOWN THUS: ——  0, A TO I AND K TO Q (ALL	P15546 APPLY  INCLUSIVE)  OT J) - 5.801  on survey Sermanent m	ha EE PS533784N
Legend:	E - E	ncumbering Easement, C	Condition in Cr	nt Informa	A - /	Appurtenant Easement		
Subject	tr	ne Nature of an Easeme	ent or Other Width			Encumbering Easement (Road	•	LRS use only
E-1 E-1 E-2	DRAINAGE SEWERAGE DRAINAGE	Purpose	(metres)  SEE DIAG SEE DIAG SEE DIAG	Origin PS71811: PS71811: PS7146:	8Y HU 8Y Y <i>A</i>	Land Benefited/In Favou  ME CITY COUNCIL  RRA VALLEY WATER CORPO  ME CITY COUNCIL		Statement of Compliance/ Exemption Statement  Received
E-2	SEWERAGE		SEE DIAG	PS71463	36W YA	ARRA VALLEY WATER CORPO		Date / /
E-3 E-4 E-4	SEWERAGE DRAINAGE SEWERAGE		SEE DIAG SEE DIAG SEE DIAG	PS7113 <sup>1</sup> PS7113 <sup>2</sup> PS7113 <sup>2</sup>	39U HU	ARRA VALLEY WATER LIMITEI ME CITY COUNCIL ARRA VALLEY WATER LIMITEI		
E-5 E-5	SUPPLY 0	F WATER BY PIPELINE F GAS	SEE DIAG SEE DIAG	PS6409 PS71811		RRA VALLEY WATER LIMITEI I NETWORKS (GAS) PTY LTD		LRS use only PLAN REGISTERED
E-6	POWERLINE	Ξ	SEE DIAG	PS7113 <sup>1</sup> -SEC 88 ELE INDUSTRY A	CTRICITY	IENA ELECTRICITY NETWORKS	(VIC) LTD	TIME / /
E-7 E-7	DRAINAGE SEWERAGE	:	SEE DIAG SEE DIAG	THIS PI THIS PI		ME CITY COUNCIL IRRA VALLEY WATER CORPO	RATION	Assistant Registrar of Titles
ASTON	<b>–</b> 9			<u> </u>				Sheet 1 of 8 sheets
Bosce A.B.N 9 P.O. Bo 16 Easte Vic 320	O Jonson O5 282 532 6 Ox 5075, Soutern Road Sc O5 Australia D		& R	SIGNA REF	SED SURVEYOR (F TURE DIGITALLY 29093093 2909309AK	PRINT) GEOFFREY JAMES SIGNED DATE / 10/09/13 VERSION	/	DATE / / COUNCIL DELEGATE SIGNATURE Original sheet size A3









# PLAN OF SUBDIVISION

Stage No.

Plan Number

PS 711344C

## CREATION OF RESTRICTION

The following restriction is to be created upon registration of Plan of Subdivision No. PS711344C by way of a restrictive covenant and as a restriction as defined in the Subdivision Act 1988.

Table of land burdened and land benefited:

BURDENED LOT No.	BENEFITING LOTS ON THIS PLAN
901	902
902	901, 903
903	902, 904
904	903, 905
905	904
906	907
907	906, 908
908	907, 909, 910
909	908, 910
910	908, 909, 911
911	910, 912
912	911, 913
913	912, 914
914	913

BURDENED LOT No.	BENEFITING LOTS ON THIS PLAN
915	916
916	915, 917
917	916, 918
918	917, 919
919	918, 920
920	919, 921
921	920, 922, 923
922	921, 923
923	921, 922
924	925
925	924, 926
926	925, 927
927	926, 928
928	927

### DESCRIPTION OF RESTRICTION

Except with the written consent of Peet Craigieburn Pty Ltd and in all other instances with the written consent of each and every registered proprietor of a benefiting Lot on the Plan of Subdivision the registered proprietor or proprietors for the time being of any burdened Lot on the Plan of Subdivision shall not:

### Memorandum of Common Provisions

(a) build or allow to be built on the Lot any building other than a building that has been constructed in accordance with the endorsed memorandum of common provisions (MCP) registered in dealing no AA2192 which MCP is hereby incorporated into the Plan of Subdivision.

### Design Guidelines

(b) build or allow to be built on the Lot any building other than a building that has been approved by Peet or the Peet Craigieburn Pty Ltd Design Review Panel in accordance with the Peet Craigieburn Pty Ltd Design Guidelines.

### Building Envelopes

(c) build or allow to be built on the Lot any building other than in accordance with the building envelope plans shown in the Schedule on sheets 7 and 8.

# Single and Double Storey Construction

(d) build or allow to be built on the Lot any building with a rise of any number of levels other than in accordance with the storey plans shown in the Schedule on sheets 7 and 8.

### Garage

(e) build or allow to be built on the Lot any garage other than in accordance with the garage plans shown in the Schedule on sheets 7 and 8.

### Design Plans

(f) enter into any unconditional domestic building contract with a Builder, commence, carry out, erect, construct, permit or alter any development on the Lot without the applicable plans and specifications (including floor plans and elevations and finishes schedules) being first prepared and submitted to and approved by Peet Craigieburn Pty Ltd and then only in compliance with any condition (consistent with any restrictions affecting the Lot) imposed by Peet Craigieburn Pty Ltd in respect of that approval.

# Expiry

(g) The restrictions specified in paragraphs (a) to (f) (inclusive) shall cease to burden any Lot on the Plan of Subdivision with effect from 10 years from the date of registration.

For the purposes of this restriction "Peet" means Peet Craigieburn Pty Ltd ABN: 88 100 290 640 or any of its related bodies corporate or associated entities within the meaning of the Corporations Act 2001.

DWG 2909309AK

# ## ASTON — 9 ## Bosco Jonson Pty Ltd A.B.N 95 282 532 642 P.O. Box 5075, South Melbourne, Vic 3205 16 Eastern Road South Melbourne Vic 3205 Australia DX 20524 Emerald Hill Tel 03) 9699 1400 Fax 03) 9699 5992 ORIGINAL SCALE SCALE SHEET SIZE A.3

LENGTHS ARE IN METRES

LICENSED SURVEYOR (PRINT) GEOFFREY JAMES TURNER SIGNATURE DIGITALLY SIGNED DATE / /

REF 29093093 10/09/13 VERSION K

