Sheet 1 of 14 sheets

Original sheet size A3

# PLAN OF SUBDIVISION

LV use only

**EDITION** 

Council Ref:

Council Name: HUME CITY COUNCIL

Plan Number

PS 731958B

Location of Land

YUROKE Parish:

Township: Section: Crown Allotment: B (PART)

Section: A, B, C, & D (PARTS) Crown Allotment:

Crown Portion:

Title Reference: VOL FOL

Last Plan Reference: LOT C ON PS728899J

Postal Address: CRAIGIEBURN ROAD CRAIGIEBURN 3064 (at time of subdivision)

MGA 94 Co-ordinates E 314 000

(of approx. centre of land in plan) N 5 836 800 Zone: 55

**Notations** 

Vesting of Roads and/or Reserves This **i**s not a staged subdivision Planning Permit No. **P17477.01** Staging Council/Body/Person Identifier HUME CITY COUNCIL ROAD R1 Depth Limitation DOES NOT APPLY RESERVE No.1 HUME CITY COUNCIL LOTS 1 TO 2200 (BOTH INCLUSIVE), A, B AND C HAVE BEEN OMITTED FROM THIS PLAN AREA OF LAND SUBDIVIDED (EXCLUDING LOT D) - 4.209ha

TANGENT POINTS ARE SHOWN THUS: -

This plan is/ie-net based on survey SEE PS533784N This survey has been connected to permanent marks no(s) 43 In Proclaimed Survey Area No. -

## Easement Information

E - Encumbering Easement, Condition in Crown Grant in A — Appurtenant Easement R — Encumbering Easement (Road) Legend: the Nature of an Easement or Other Encumbrance

Subject Land	Purpose	Width (metres)	Origin	Land Benefited/In Favour Of
E-1	DRAINAGE	SEE DIAG	PS724933J	HUME CITY COUNCIL
E-1	SEWERAGE	SEE DIAG	PS724933J	YARRA VALLEY WATER CORPORATION
E-2	DRAINAGE	SEE DIAG	PS714636W	HUME CITY COUNCIL YARRA VALLEY WATER CORPORATION
E-2	SEWERAGE	SEE DIAG	PS714636W	
E-3	DRAINAGE	SEE DIAG	PS702821U	HUME CITY COUNCIL
E-3	SEWERAGE	SEE DIAG	PS702821U	YARRA VALLEY WATER CORPORATION
E-4	DRAINAGE	SEE DIAG	PS724934G	HUME CITY COUNCIL
E-4	SEWERAGE	SEE DIAG	PS724934G	YARRA VALLEY WATER CORPORATION
E-5	DRAINAGE	SEE DIAG	PS702823Q	HUME CITY COUNCIL
E-5	SEWERAGE	SEE DIAG	PS702823Q	YARRA VALLEY WATER CORPORATION
E-6	POWERLINE	SEE DIAG	PS724934G -SEC 88 ELECTRICITY INDUSTRY ACT 2000	JEMENA ELECTRICITY NETWORKS (VIC) LTD
E-7	POWERLINE	SEE DIAG	PS728899J -SEC 88 ELECTRICITY INDUSTRY ACT 2000	JEMENA ELECTRICITY NETWORKS (VIC) LTD
E-8	DRAINAGE	SEE DIAG	PS728899J	HUME CITY COUNCIL
E-8	SEWERAGE	SEE DIAG	PS728899J	YARRA VALLEY WATER CORPORATION
E-9	DRAINAGE	SEE DIAG	PS728881E	HUME CITY COUNCIL
E-9	SEWERAGE	SEE DIAG	PS728881E	YARRA VALLEY WATER CORPORATION
E-10	SEWERAGE	SEE DIAG	PS728899J	YARRA VALLEY WATER CORPORATION
E-11	SUPPLY OF WATER THROUGH UNDERGROUND PIPES	SEE DIAG	PS728881E	YARRA VALLEY WATER CORPORATION
E-12	DRAINAGE	SEE DIAG	THIS PLAN	HUME CITY COUNCIL
E-12	SEWERAGE	SEE DIAG	THIS PLAN	YARRA VALLEY WATER CORPORATION
E-13	SEWERAGE	SEE DIAG	THIS PLAN	YARRA VALLEY WATER CORPORATION
ACTON	00			

ASTON - 22

74 LOTS & BALANCE LOT D

## Bosco Jonson Pty Ltd

A.B.N 15 169 138 827 P.O. Box 5075, South Melbourne, Vic 3205 16 Eastern Road South Melbourne Vic 3205 Australia

Tel 03) 9699 1400 Fax 03) 9699 5992



GREGORY STUART WILLIAMS LICENSED SURVEYOR (PRINT)

SIGNATURE ..... DIGITALLY SIGNED DATE

REF 29093223 VERSION G 09/09/15

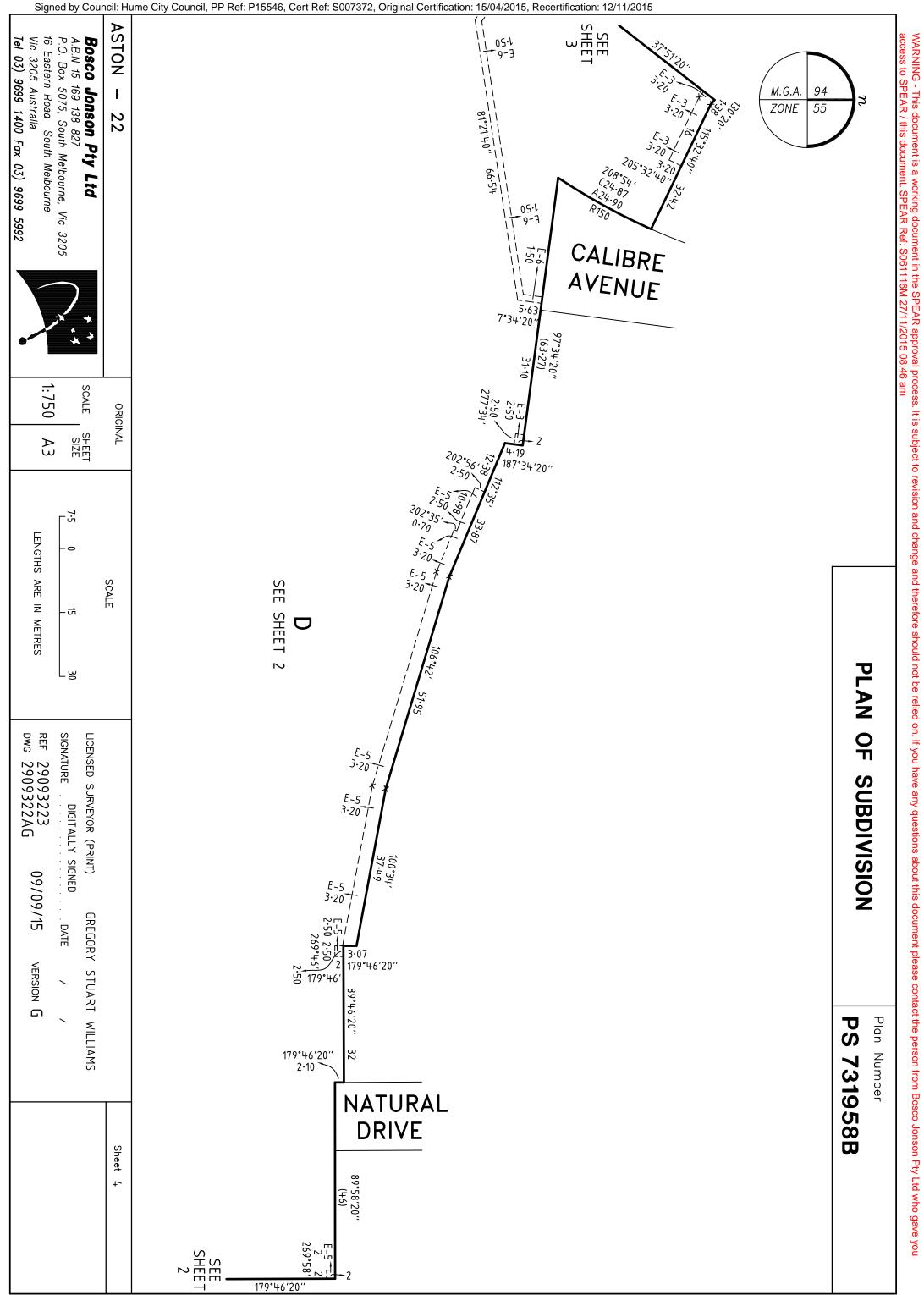
DWG 2909322AG

REF 29093223

DWG 2909322AG

09/09/15 VERSION G

LENGTHS ARE IN METRES



ntact the person from Bosco Jonson Pty Ltd who gave you

Plan Number

## **PS 731958B**

#### CREATION OF RESTRICTION A

The following restriction is to be created upon registration of Plan of Subdivision No. PS731958B by way of a restrictive covenant and as a restriction as defined in the Subdivision Act 1988.

Table of land burdened and land benefited:

BURDENED LOT No.	BENEFITING LOTS ON THIS PLAN
2201	2202, 2211
2202	2201, 2203, 2211
2203	2202, 2204, 2205
2204	2203, 2205
2205	2203, 2204, 2206, 2207, 2208, 201
2211	2201, 2202, 2205, 2208, 2209, 2210
2212	2213
2213	2212, 2214
2214	2213, 2215
2215	2214, 2216
2216	2215
2217	2218, 2219
2218	2217, 2219
2223	2222, 2224
2224	2223, 2225
2225	2224
2226	2227, 2253
2227	2226, 2228, 2252
2228	2227, 2229, 2251
2229	2228, 2230, 2250
2230	2229, 2231, 2249
2231	2230, 2232, 2248

BURDENED LOT No. BENEFITING LOTS ON THIS PLAN  2232 2231, 2233, 2247  2233 2232, 2234, 2246  2234 2233, 2235, 2245  2235 2234, 2236, 2244  2236 2235, 2237, 2243  2237 2236, 2238, 2239, 2242  2238 2237, 2239  2239 2237, 2238, 2240  2240 2239, 2241, 2242  2241 2240, 2242  2241 2240, 2242  2242 2237, 2240, 2241, 2243  2243 2236, 2242, 2244  2244 2235, 2243, 2245  2245 2234, 2244, 2246  2246 2233, 2245, 2247  2247 2232, 2246, 2248  2248 2231, 2247, 2249  2249 2230, 2248, 2250  2250 2229, 2249, 2251  2251 2228, 2250, 2252  2252 2227, 2251, 2253		
2233       2232, 2234, 2246         2234       2233, 2235, 2245         2235       2234, 2236, 2244         2236       2235, 2237, 2243         2237       2236, 2238, 2239, 2242         2238       2237, 2239         2239       2237, 2238, 2240         2240       2239, 2241, 2242         2241       2240, 2242         2242       2237, 2240, 2241, 2243         2243       2236, 2242, 2244         2244       2235, 2243, 2245         2245       2234, 2244, 2246         2246       2233, 2245, 2247         2247       2232, 2246, 2248         2249       2230, 2248, 2250         2250       2229, 2249, 2251         2251       2228, 2250, 2252         2252       2227, 2251, 2253	BURDENED LOT No.	BENEFITING LOTS ON THIS PLAN
2234       2233, 2235, 2245         2235       2234, 2236, 2244         2236       2235, 2237, 2243         2237       2236, 2238, 2239, 2242         2238       2237, 2239         2239       2237, 2238, 2240         2240       2239, 2241, 2242         2241       2240, 2242         2242       2237, 2240, 2241, 2243         2243       2236, 2242, 2244         2244       2235, 2243, 2245         2245       2234, 2244, 2246         2246       2233, 2245, 2247         2247       2232, 2246, 2248         2248       2231, 2247, 2249         2249       2230, 2248, 2250         2250       2229, 2249, 2251         2251       2228, 2250, 2252         2252       2227, 2251, 2253	2232	2231, 2233, 2247
2235       2234, 2236, 2244         2236       2235, 2237, 2243         2237       2236, 2238, 2239, 2242         2238       2237, 2239         2239       2237, 2238, 2240         2240       2239, 2241, 2242         2241       2240, 2242         2242       2237, 2240, 2241, 2243         2243       2236, 2242, 2244         2244       2235, 2243, 2245         2245       2234, 2244, 2246         2246       2233, 2245, 2247         2247       2232, 2246, 2248         2248       2231, 2247, 2249         2249       2230, 2248, 2250         2250       2229, 2249, 2251         2251       2228, 2250, 2252         2252       2227, 2251, 2253	2233	2232, 2234, 2246
2236       2235, 2237, 2243         2237       2236, 2238, 2239, 2242         2238       2237, 2239         2239       2237, 2238, 2240         2240       2239, 2241, 2242         2241       2240, 2242         2242       2237, 2240, 2241, 2243         2243       2236, 2242, 2244         2244       2235, 2243, 2245         2245       2234, 2244, 2246         2246       2233, 2245, 2247         2247       2232, 2246, 2248         2249       2230, 2248, 2250         2250       2229, 2249, 2251         2251       2228, 2250, 2252         2252       2227, 2251, 2253	2234	2233, 2235, 2245
2237       2236, 2238, 2239, 2242         2238       2237, 2239         2239       2237, 2238, 2240         2240       2239, 2241, 2242         2241       2240, 2242         2242       2237, 2240, 2241, 2243         2243       2236, 2242, 2244         2244       2235, 2243, 2245         2245       2234, 2244, 2246         2246       2233, 2245, 2247         2247       2232, 2246, 2248         2249       2230, 2248, 2250         2250       2229, 2249, 2251         2251       2228, 2250, 2252         2252       2227, 2251, 2253	2235	2234, 2236, 2244
2238       2237, 2239         2239       2237, 2238, 2240         2240       2239, 2241, 2242         2241       2240, 2242         2242       2237, 2240, 2241, 2243         2243       2236, 2242, 2244         2244       2235, 2243, 2245         2245       2234, 2244, 2246         2246       2233, 2245, 2247         2247       2232, 2246, 2248         2249       2230, 2248, 2250         2250       2229, 2249, 2251         2251       2228, 2250, 2252         2252       2227, 2251, 2253	2236	2235, 2237, 2243
2239       2237, 2238, 2240         2240       2239, 2241, 2242         2241       2240, 2242         2242       2237, 2240, 2241, 2243         2243       2236, 2242, 2244         2244       2235, 2243, 2245         2245       2234, 2244, 2246         2246       2233, 2245, 2247         2247       2232, 2246, 2248         2248       2231, 2247, 2249         2249       2230, 2248, 2250         2250       2229, 2249, 2251         2251       2228, 2250, 2252         2252       2227, 2251, 2253	2237	2236, 2238, 2239, 2242
2240     2239, 2241, 2242       2241     2240, 2242       2242     2237, 2240, 2241, 2243       2243     2236, 2242, 2244       2244     2235, 2243, 2245       2245     2234, 2244, 2246       2246     2233, 2245, 2247       2247     2232, 2246, 2248       2248     2231, 2247, 2249       2249     2230, 2248, 2250       2250     2229, 2249, 2251       2251     2228, 2250, 2252       2252     2227, 2251, 2253	2238	2237, 2239
2241     2240, 2242       2242     2237, 2240, 2241, 2243       2243     2236, 2242, 2244       2244     2235, 2243, 2245       2245     2234, 2244, 2246       2246     2233, 2245, 2247       2247     2232, 2246, 2248       2248     2231, 2247, 2249       2249     2230, 2248, 2250       2250     2229, 2249, 2251       2251     2228, 2250, 2252       2252     2227, 2251, 2253	2239	2237, 2238, 2240
2242     2237, 2240, 2241, 2243       2243     2236, 2242, 2244       2244     2235, 2243, 2245       2245     2234, 2244, 2246       2246     2233, 2245, 2247       2247     2232, 2246, 2248       2248     2231, 2247, 2249       2249     2230, 2248, 2250       2250     2229, 2249, 2251       2251     2228, 2250, 2252       2252     2227, 2251, 2253	2240	2239, 2241, 2242
2243     2236, 2242, 2244       2244     2235, 2243, 2245       2245     2234, 2244, 2246       2246     2233, 2245, 2247       2247     2232, 2246, 2248       2248     2231, 2247, 2249       2249     2230, 2248, 2250       2250     2229, 2249, 2251       2251     2228, 2250, 2252       2252     2227, 2251, 2253	2241	2240, 2242
2244     2235, 2243, 2245       2245     2234, 2244, 2246       2246     2233, 2245, 2247       2247     2232, 2246, 2248       2248     2231, 2247, 2249       2249     2230, 2248, 2250       2250     2229, 2249, 2251       2251     2228, 2250, 2252       2252     2227, 2251, 2253	2242	2237, 2240, 2241, 2243
2245     2234, 2244, 2246       2246     2233, 2245, 2247       2247     2232, 2246, 2248       2248     2231, 2247, 2249       2249     2230, 2248, 2250       2250     2229, 2249, 2251       2251     2228, 2250, 2252       2252     2227, 2251, 2253	2243	2236, 2242, 2244
2246     2233, 2245, 2247       2247     2232, 2246, 2248       2248     2231, 2247, 2249       2249     2230, 2248, 2250       2250     2229, 2249, 2251       2251     2228, 2250, 2252       2252     2227, 2251, 2253	2244	2235, 2243, 2245
2247     2232, 2246, 2248       2248     2231, 2247, 2249       2249     2230, 2248, 2250       2250     2229, 2249, 2251       2251     2228, 2250, 2252       2252     2227, 2251, 2253	2245	2234, 2244, 2246
2248     2231, 2247, 2249       2249     2230, 2248, 2250       2250     2229, 2249, 2251       2251     2228, 2250, 2252       2252     2227, 2251, 2253	2246	2233, 2245, 2247
2249     2230, 2248, 2250       2250     2229, 2249, 2251       2251     2228, 2250, 2252       2252     2227, 2251, 2253	2247	2232, 2246, 2248
2250     2229, 2249, 2251       2251     2228, 2250, 2252       2252     2227, 2251, 2253	2248	2231, 2247, 2249
2251     2228, 2250, 2252       2252     2227, 2251, 2253	2249	
2252 2227, 2251, 2253		
·		
1 2252   2274   2252		
2220, 2232	2253	2226, 2252

BURDENED LOT No.	BENEFITING LOTS ON THIS PLAN
2254	2255
2255	2254, 2256
2256	2255, 2257
2257	2256, 2258
2258	2257, 2259
2259	2258, 2260
2260	2259, 2261
2261	2260, 2262
2262	2261, 2263
2263	2262, 2264
2264	2263, 2265
2265	2264, 2266
2266	2265, 2267
2267	2266, 2268
2268	2267, 2269
2269	2268, 2270
2270	2269, 2271
2271	2270, 2272, 2274
2274	2271, 2272, 2273

#### DESCRIPTION OF RESTRICTION

Except with the written consent of Peet Craigieburn Pty Ltd and in all other instances with the written consent of each and every registered proprietor of a benefiting Lot on the Plan of Subdivision the registered proprietor or proprietors for the time being of any burdened Lot on the Plan of Subdivision shall not:

#### Memorandum of Common Provisions

(a) build or allow to be built on the Lot any building other than a building that has been constructed in accordance with the endorsed memorandum of common provisions (MCP) registered in dealing no. AA2701 which MCP is hereby incorporated into the Plan of subdivision.

#### Design Guidelines

(b) build or allow to be built on the Lot any building other than a building that has been approved by Peet or the Peet Craigieburn Pty Ltd Design Review Panel in accordance with the Peet Craigieburn Pty Ltd Design Guidelines.

#### Building Envelopes

(c) build or allow to be built on the Lot any building other than in accordance with the building envelope plans shown in the Schedule on sheets 10 and 11.

#### Single and Double Storey Construction

(d) build or allow to be built on the Lot any building with a rise of any number of levels other than in accordance with the storey plans shown in the Schedule on sheets 10 and 11.

#### Garage

(e) build or allow to be built on the Lot any garage other than in accordance with the garage plans shown in the Schedule on sheet 10 and 11.

#### Design Plans

enter into any unconditional domestic building contract with a Builder, commence, carry out, erect, construct, permit or alter any development on the Lot without the applicable plans and specifications (including floor plans and elevations and finishes schedules) being first prepared and submitted to and approved by Peet Craigieburn Pty Ltd and then only in compliance with any condition (consistent with any restrictions affecting the Lot) imposed by Peet Craigieburn Pty Ltd in respect of that approval.

#### ASTON - 22

### **Bosco Jonson Pty Ltd**

A.B.N 15 169 138 827 P.O. Box 5075, South Melbourne, Vic 3205 16 Eastern Road South Melbourne Vic 3205 Australia





Expiry

The restrictions specified in paragraphs (a) to (f) (inclusive) shall cease to burden any Lot on the Plan of Subdivision with effect from 10 years from the date of registration.

For the purposes of this restriction "Peet" means Peet Craigieburn Pty Ltd ABN: 88 100 290 640 or any of its related bodies corporate or associated entities within the meaning of the Corporations Act 2001.

Sheet 9

-		<u> </u>
ORIGINAL		SCALE
SCALE	SHEET SIZE A3	LENGTHS ARE IN METRES

LICENSED SURVEYOR (PRINT) GREGORY STUART WILLIAMS

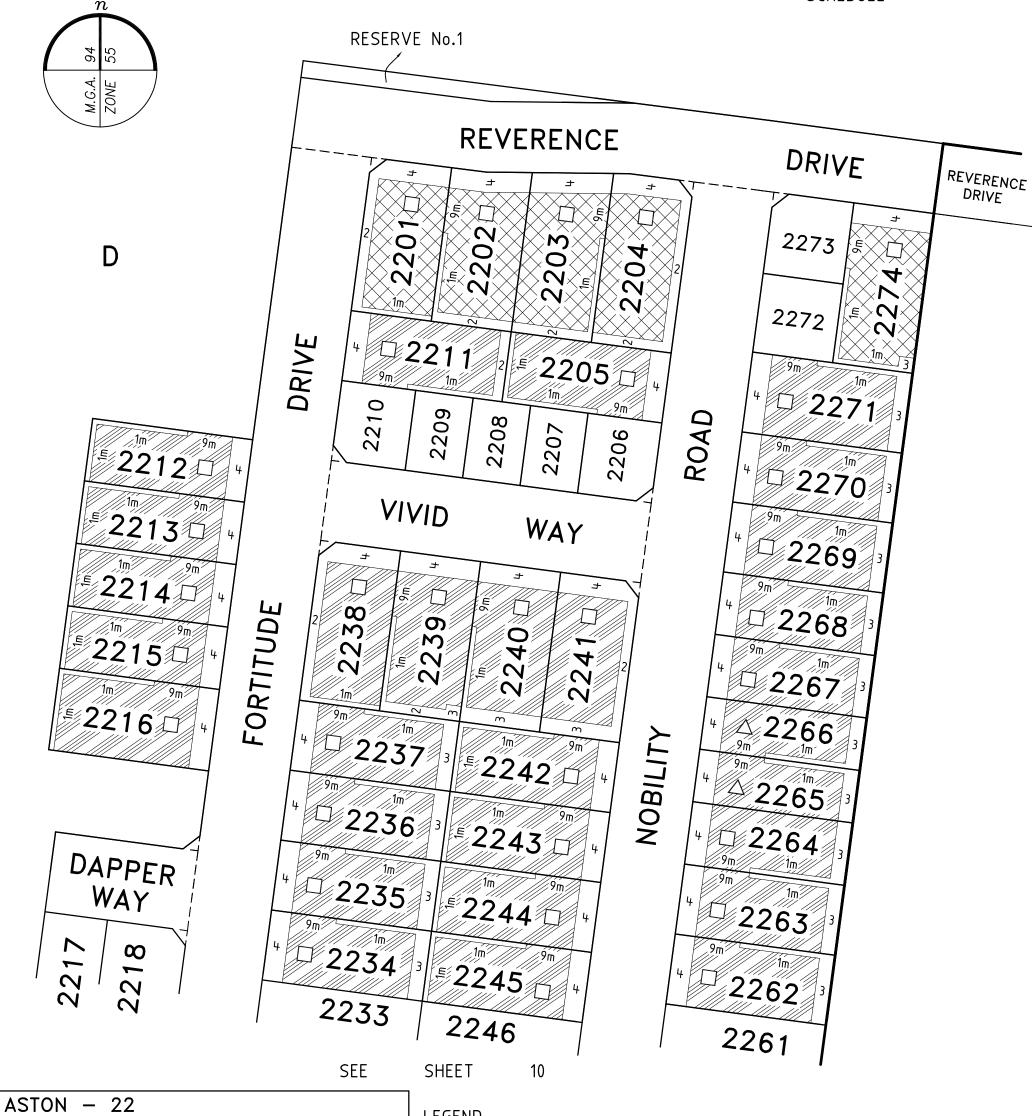
SIGNATURE DIGITALLY SIGNED / /

REF 29093223 09/09/15 VERSION G

Plan Number

PS 731958B

CREATION OF RESTRICTION A (CONTINUED) **SCHEDULE** 



Α3

1:750

# **Bosco Jonson Pty Ltd**

A.B.N 15 169 138 827 P.O. Box 5075, South Melbourne, Vic 3205 16 Eastern Road South Melbourne Vic 3205 Australia

Tel 03) 9699 1400 Fax 03) 9699 5992



#### LEGEND

Minimum Single Garage required

Double Garage required Single or Double Storey

dwelling permitted Double Storey dwelling required

## NOTE

THE BUILDING ENVELOPES OF LOTS 2239 AND 2274 ARE PARTIALLY DEFINED BY EASEMENT BOUNDARIES WHICH ARE SHOWN ON SHEET 5

Sheet 10

**ORIGINAL SCALE SCALE** SHEET 30 15 0 SIZE

LENGTHS ARE IN METRES

DIGITALLY SIGNED DATE

GREGORY STUART WILLIAMS LICENSED SURVEYOR (PRINT) SIGNATURE REF 29093223 09/09/15 VERSION G DWG 2909322AG

Plan Number

## **PS 731958B**

#### CREATION OF RESTRICTION B

The following restriction is to be created upon registration of Plan of Subdivision No. PS731958B by way of a restrictive covenant and as a restriction as defined in the Subdivision Act 1988.

Table of land burdened and land benefited:

BURDENED LOT No.	BENEFITING LOTS ON THIS PLAN
2272	2271, 2273, 2274
2273	2272, 2274

#### DESCRIPTION OF RESTRICTION

Except with the written consent of Peet Craigieburn Pty Ltd and in all other instances with the written consent of each and every registered proprietor of a benefiting Lot on the Plan of Subdivision the registered proprietor or proprietors for the time being of any burdened Lot on the Plan of Subdivision shall not:

#### Design Guidelines

build or allow to be built on the Lot any building other than a building that has been approved by Peet or the Peet Craigieburn Pty Ltd Design Review Panel in accordance with the Peet Craigieburn Pty Ltd Design Guidelines.

#### Building Envelopes

except with the written consent of the Hume City Council, construct, erect or allow construction or erection of any dwelling or garage or any part of any dwelling or garage encroaching in whole or in part outside the area indicated by the building envelopes as shown on the Building Envelope Plan at Sheet 13 and profile diagrams on PS731958B of the Plan of Subdivision unless it is an encroachment by eaves, balconies, bay windows, open verandas, porches, porticos or pergolas by no more than 1.5 metres into the front setback to a maximum height of 6.9 metres and by no more than 1.0 metre into the side setback to a maximum height of 6.9 metres.

#### Design Plans

- build or allow to be built any building with a height exceeding 10 metres unless the slope of the natural ground level at any cross section wider than 8 metres of the site of the building is 7.5 degrees or more, in which case the maximum building height should not exceed 12 metres.
- build or allow to be built a garage and/or carport which is set back between 3.9 metres and 5 metres of the front boundary.
- build or allow to be built a dwelling with a private open space area of less than 25 square metres and a width of less than 3 metres to the side or rear of the dwelling.
- (f) build or allow to be built a dwelling house together with the usual outbuildings which exceed total site coverage of 75 percent.
- enter into any unconditional domestic building contract with a Builder, commence, carry out, erect, construct, permit or alter any development on the Lot without the applicable plans and specifications (including floor plans and elevations and finishes schedules) being first prepared and submitted to and approved by Peet Craigieburn Pty Ltd and then only in compliance with any condition (consistent with any restrictions affecting the Lot) imposed by Peet Craigieburn Pty Ltd in respect of that approval.

#### Expiry

- the restrictions in paragraphs a) and g) shall cease to burden any lot on the Plan of Subdivision with effect from 10 years from the (h) date of registration.
- the restrictions in paragraphs b), c), d), e) and f) shall cease to burden any Lot on the Plan of Subdivision after the issue of a certificate of occupancy for the whole dwelling on the Lot.

For the purposes of this restriction "Peet" means Peet Craigieburn Pty Ltd ABN: 88 100 290 640 or any of its related bodies corporate or associated entities within the meaning of the Corporations Act 2001.

## ASTON - 22 Bosco Jonson Pty Ltd A.B.N 15 169 138 827 P.O. Box 5075, South Melbourne, Vic 3205 16 Eastern Road South Melbourne Vic 3205 Australia Tel 03) 9699 1400 Fax 03) 9699 5992

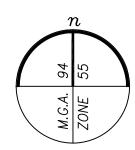
161 00)	3033 140	70 Tux 00) 9099 3992
ORIGINAL		SCALE
SCALE	SHEET SIZE A3	LENGTHS ARE IN METRES

GREGORY STUART WILLIAMS LICENSED SURVEYOR (PRINT) SIGNATURE DIGITALLY SIGNED DATE REF 29093223 DWG 2909322AG

Sheet 12

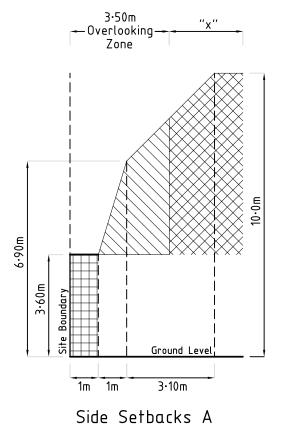
Plan Number

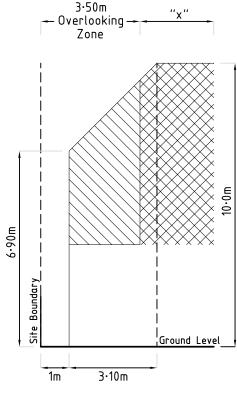
PS 731958B



# CREATION OF RESTRICTION B (CONTINUED) SCHEDULE

# PROFILE DIAGRAMS NOT TO SCALE

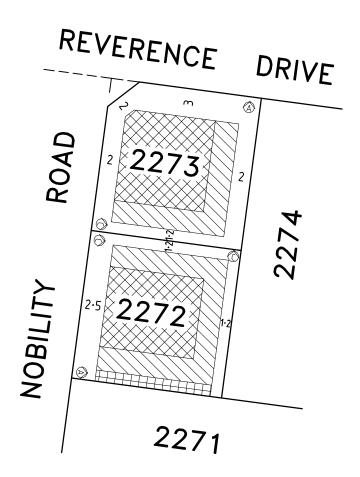




Side/Rear Setbacks C

# BUILDING ENVELOPE

SCALE 1:400



**LEGEND** 

Ove

Overlooking Zone

 $\times\!\!\times\!\!\times$ 

Non Overlooking Zone

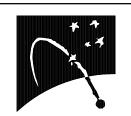
Build To Boundary Zone

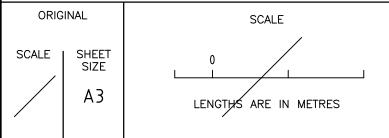
ASTON - 22

## Bosco Jonson Pty Ltd

A.B.N 15 169 138 827 P.O. Box 5075, South Melbourne, Vic 3205 16 Eastern Road South Melbourne Vic 3205 Australia

Tel 03) 9699 1400 Fax 03) 9699 5992





LICENSED SURVEYOR (PRINT) GREGORY STUART WILLIAMS

SIGNATURE DIGITALLY SIGNED DATE / /

REF 29093223
DWG 2909322AG 09/09/15 VERSION G

Sheet 13

Plan Number

# PS 731958B

#### CREATION OF RESTRICTION C

The following restriction is to be created upon registration of Plan of Subdivision No. PS731958B by way of a restrictive covenant and as a restriction as defined in the Subdivision Act 1988.

Table of land burdened and land benefited:

BURDENED LOT No.	BENEFITING LOTS ON THIS PLAN
2206	2205, 2207
2207	2205, 2206, 2208
2208	2205, 2207, 2209, 2211
2209	2208, 2210, 2211
2210	2209, 2211
2219	2217, 2218, 2220
2220	2219, 2221
2221	2220, 2222
2222	2221, 2223

#### DESCRIPTION OF RESTRICTION

(a) Except with the written consent of Peet Craigieburn Pty Ltd and in all other instances with the written consent of each and every registered proprietor of a benefiting Lot on the Plan of Subdivision the registered proprietor or proprietors for the time being of any burdened Lot on the Plan of Subdivision in the table as a lot subject to the 'Small Lot Housing Code (Type A)' must not build or permit to be built or remain on the lot any building or structure that has not been constructed in accordance with the 'Small Lot Housing Code (Type A)' unless in accordance with a planning permit granted to construct a dwelling on the lot.

#### Expiry

(b) the restriction in paragraphs a) shall cease to have effect under the issue of the Certificate of Occupancy for the whole of the dwelling on this lot.

For the purposes of this restriction "Peet" means Peet Craigieburn Pty Ltd ABN: 88 100 290 640 or any of its related bodies corporate or associated entities within the meaning of the Corporations Act 2001.

## ASTON - 22

# Bosco Jonson Pty Ltd

A.B.N 15 169 138 827
P.O. Box 5075, South Melbourne, Vic 3205
16 Eastern Road South Melbourne
Vic 3205 Australia
Tel 03) 9699 1400 Fax 03) 9699 5992



ı	,		
	ORIGINAL		SCALE
	SCALE	SHEET SIZE A3	LENGTHS ARE IN METRES

LICENSED SURVEYOR (PRINT) GREGORY STUART WILLIAMS

SIGNATURE DIGITALLY SIGNED / /

REF 29093223 09/09/15 VERSION G

DWG 2909322AG

Sheet 14