

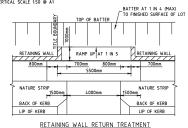
RETAINING WALL - LONGITUDINAL SECTION HORIZONTAL SCALE 1:500 @ A1

ALIGNMENT BWA

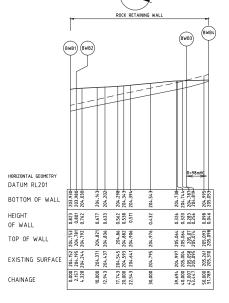
EASTING NORTHING 5835133.514 5835238.437 5835240.492

WARNING

BEWARE OF UNDERGROUND SERVICES ne locations of underground services are approximate only an their exact position should be proven on site. No guarantee is given that all existing services are shown, scate all underground services before commencement of wor DIAL 1100 BEFORE YOU DIG

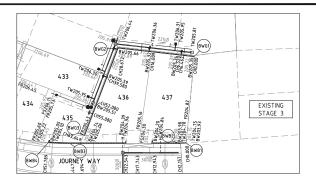


437 JOURNEY WAY EXISTING 442 STAGE 3 438 441 \$ 440 439 443

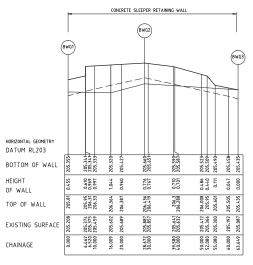


RETAINING WALL - LONGITUDINAL SECTION

ALIGNMENT BWB									
POINT NO	EAST	ING	NORTHING	RL					
BWB1	313440	1.361	5835161.770	203.930					
BWB2	313439	7.758	5835163.841	203.980					
BWB3	313430	0.377	5835204.051	204.819					
BWB4	313428	3.844	5835212.146	205.053					
Curve no	1	Radius	Arc	A	В	х	Υ	Į.	Mid point f
BWB3 - BWB4	4.315	98.000	7.380	0.069	0.052	1.845	1.844	1.845	204.913







RETAINING WALL - LONGITUDINAL SECTION HORIZONTAL SCALE 1:500 @ A1 VERTICAL SCALE 1:50 @ A1

ALIGNMENT BWG

NORTHING 5835166.201 5835194.676 BWG1 BWG2 BWG3 313472.558 313469.213 313434.561 5835199.434

LEGEND - RETAINING WALL PLAN STORMWATER DRAIN, PIT & PROPERTY INLET - SWALE DRAIN S-S-SEWED & MAINTENANCE STRUCTURES ---- HOUSE DRAIN — — AG, DRAIN (INDICATIVE ONLY) EXISTING STORMWATER DRAIN O-Ex S- EXISTING SEWER EXISTING SWALE DRAIN __ RETAINING WALL TW200.250 TO OF RETAINING WALL LEVEL BW200.220 BOTTOM OF RETAINING WALL LEVEL 200.225 EXISTING SURFACE LEVEL

WATER AUTHORITY HYDRANT (ABOVE GROUND)

EXISTING CONTOURS

(BWA1)- SETOUT BUBBLES

Г				
Ε	RETAINING WALL LEVELS AMENDED	04.02.15	SM	AB
D	DRIVEWAYS/RETAINING WALL LEVELS AMENDED	8.12.14	SM	AB
C	ISSUED FOR CONSTRUCTION	6.11.14	SM	AB
В	CONCRETE RETAINING WALL NAME CHANGED	16.10.14	SM/SS	AB
Α	ISSUED TO COUNCIL FOR APPROVAL	15.09.14	SM/SS	AB
RE	VISION	DATE	DES/DFT	APP'D

Peet Limited Level 3, 492 St Kilda Road

All setting out should be carried out n accordance with GAA/Council's standard drawings or as nominated on hard copy plans provided by SMEC. Any digital information supplied by this office is for information only. Any discrepancies should be discussed with the superintendent.

S.Sathasivam S.Cooper Authorised A.Burrows

Date September 2014

Scale @ A1 1:500, H1:500, V1:50

© SMEC Australia Pty Ltd ABN 47 065 475 149 These designs and drawings are the copyright of SMEC Australia Pty Ltd.
The drawing shall not be The drawing shall not be reproduced or copied, in whole or part, without the written permission of SMEC Australia Pty Ltd. The contents of this drawing are

electronically generated, are confidential and may only be used for the purpose for which they are

Local People. Global Experience.

SMEC

URBAN DEVELOPMENT

Level 10, 71 Queens Road, Melbourne VIC 3004 p +61 3 9514 1500 | f +61 3 9514 1502 | www.smec.com

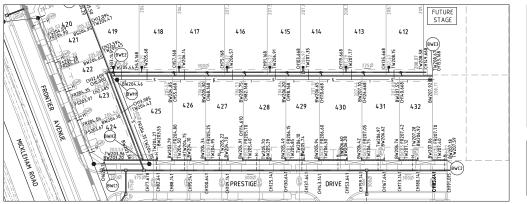
Aspect Estate, Greenvale

Stage 4 Hume City Council Roadworks and Drainage Retaining Wall Layout Plan & Setout Details - 1

Drawing No. 0811E-04-23

For Construction

Rev E



LEGEND - RETAINING WALL PLAN STORMWATER DRAIN, PIT & PROPERTY INLET SWALE DRAIN

● S SEWER & MAINTENANCE STRUCTURES --- H HOUSE DRAIN

- AG. DRAIN (INDICATIVE ONLY) EXISTING STORMWATER DRAIN EXISTING SEWER EXISTING SWALE DRAIN

RETAINING WALL TW200 250 TO DE RETAINING WALL LEVEL BW200.220 BOTTOM OF RETAINING WALL LEVEL

200,225 EXISTING SURFACE LEVEL WATER AUTHORITY HYDRANT (ABOVE GROUND) -0-EXISTING CONTOURS

(BWA1)- SETOUT BUBBLES

CONCRETE SLEEPER RETAINING WALL

WARNING

BEWARE OF UNDERGROUND SERVICES


ne locations of underground services are approximate only a their exact position should be proven on site.

No guarantee is given that all existing services are shown, acate all underground services before commencement of wo DIAL 1100 BEFORE YOU DIG

441 \$ 440 439 443 8W202.28 BW202.13 H12.500 🖂 EXISTING 445 452 448 451 STAGE 3








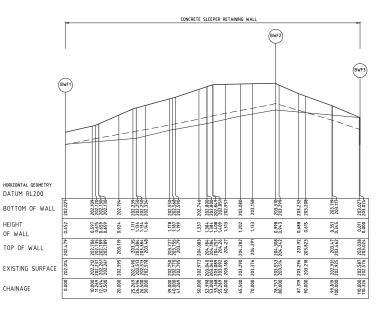
RETAINING WALL - LONGITUDINAL SECTION HORIZONTAL SCALE 1:500 @ A1 VERTICAL SCALE 1:50 @ A1

LIGNMENT BY	<u>ıc</u>		
DINT NO	EASTING	NORTHING	RL
BWC1	313337.658	5835261.695	203.199
BWC2	313465.004	5835244.209	207.184



RETAINING WALL - LONGITUDINAL SECTION HORIZONTAL SCALE 1:500 @ A1 VERTICAL SCALE 1:50 @ A1

ALIGNMENT BWH	<u>l</u>		
POINT NO	EASTING	NORTHING	RL
BWH 1	313344.526	5835292.548	204.44!
BWH 2	313352.116	5835260.013	204.02



RETAINING WALL - LONGITUDINAL SECTION

ALIGNMENT BWF

POINT NO	EASTING	NORTHING	RL
BWF 1	313395.361	5835140.671	202.0
BWF 2	313377.468	5835217.368	203.3
BWF3	313346.192	5835221.662	203.0

Г				
Ε	RETAINING WALL LEVELS AMENDED	04.02.15	SM	AB
D	ISSUED FOR CONSTRUCTION	6.11.14	SM	AB
C	PARKING BAYS CHANGED/DOUBLE DRIVEWAY FOR LOTS 422 & 433	29.10.14	SM	AB
В	CONCRETE RETAINING WALL NAME CHANGED	16.10.14	SM/SS	AB
Α	ISSUED TO COUNCIL FOR APPROVAL	15.09.14	SM/SS	AB
RE	REVISION			APP'D

Peet Limited Level 3, 492 St Kilda Road

All setting out should be carried out n accordance with GAA/Council's standard drawings or as nominated standard drawings or as normatice on hard copy plans provided by SMEC. Any digital information supplied by this office is for information only. Any discrepancies should be discussed with the superintendent.

S.Sathasivam S.Cooper A.Burrows

Date September 2014

Scale @ A1 1:500, H1:500, V1:50

© SMEC Australia Pty Ltd ABN 47 065 475 149 ABN 47 065 475 149
These designs and drawings are the copyright of SMEC Australia Pty Ltd.
The drawing shall not be

The drawing shall not be reproduced or copied, in whole or part, without the written permission of SMEC Australia Pty Ltd. The contents of this drawing are electronically generated, are confidential and may only be used for the purpose for which they are URBAN DEVELOPMENT Level 10, 71 Queens Road, Melbourne VIC 3004 p +61 3 9514 1500 | f +61 3 9514 1502 | www.smec.com



Local People. Global Experience.

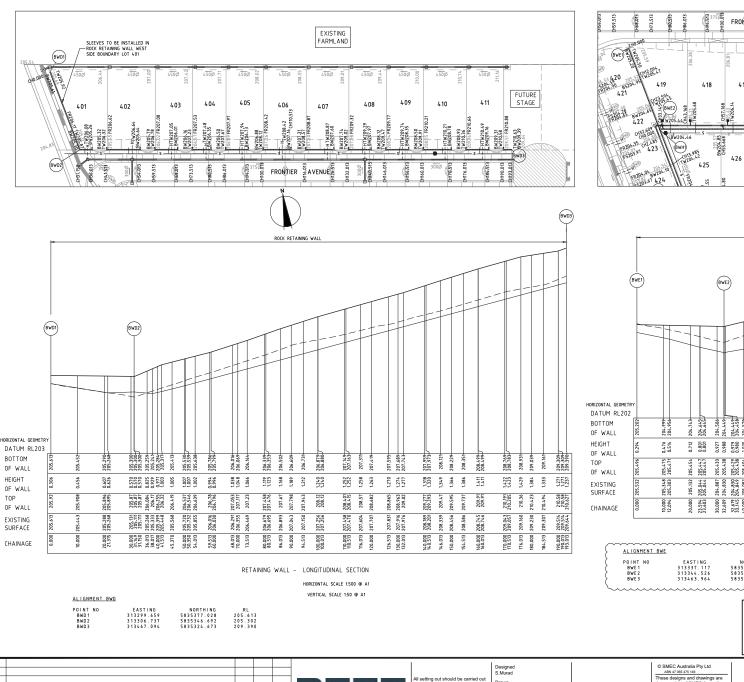
Aspect Estate, Greenvale

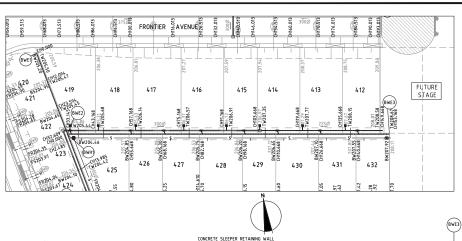
Stage 4 Hume City Council Roadworks and Drainage Retaining Wall Layout Plan & Setout Details - 2

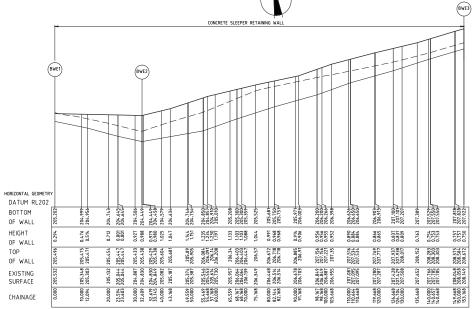
Drawing No. 0811E-04-24

Rev E

For Construction







RETAINING WALL - LONGITUDINAL SECTION

HORIZONTAL SCALE 1:500 @ A1

NORTHING 5835324.304 5835292.548 5835276.148

LEGEND - RETAINING WALL PLAN STORMWATER DRAIN, PIT & PROPERTY INLET
SWALE DRAIN ■ SEWER & MAINTENANCE STRUCTURES --- H HOUSE DRAIN

- - AG. DRAIN (INDICATIVE ONLY) EX D- EXISTING STORMWATER DRAIN

⊙—Ex S—— EXISTING SEWER > EXISTING SWALE DRAIN

RETAINING WALL TW200.250 TO DE RETAINING WALL LEVEL BW200.220 BOTTOM OF RETAINING WALL LEVEL

200 225 EXISTING SURFACE LEVEL -O- WATER AUTHORITY HYDRANT (ABOVE GROUND)

EXISTING CONTOURS

The locations of underground services are approximate only a their exact position should be proven on site. No guarantee is given that all existing services are shown, cate all underground services before commencement of wo **DIAL 1100 BEFORE YOU DIG**

WARNING

BEWARE OF UNDERGROUND SERVICES

(BWA1)- SETOUT BUBBLES

Ε	RETAINING WALL LEVELS AMENDED	04.02.15	SM	AB
D	ISSUED FOR CONSTRUCTION	6.11.14	SM	AB
C	PARKING BAYS CHANGED/DOUBLE DRIVEWAY FOR LOTS 422 & 433	29.10.14	SM	AB
В	CONCRETE RETAINING WALL NAME CHANGED	16.10.14	SM/SS	AB
Α	ISSUED TO COUNCIL FOR APPROVAL	15.09.14	SM/SS	AB
RE	REVISION DATE			APP'D

Peet Limited Level 3, 492 St Kilda Road

All setting out should be carried out n accordance with GAA/Council's standard drawings or as nominated standard drawings or as normatice on hard copy plans provided by SMEC. Any digital information supplied by this office is for information only. Any discrepancies should be discussed with the superintendent.

S.Sathasivam S.Cooper Authorised A.Burrows

Date September 2014

Scale @ A1 1:500, H1:500, V1:51 These designs and drawings are the copyright of SMEC Australia Pty Ltd.
The drawing shall not be

The drawing shall not be reproduced or copied, in whole or part, without the written permission of SMEC Australia Pty Ltd. The contents of this drawing are electronically generated, are confidential and may only be used for the purpose for which they are



Local People. Global Experience.

URBAN DEVELOPMENT Level 10, 71 Queens Road, Melbourne VIC 3004 p +61 3 9514 1500 | f +61 3 9514 1502 | www.smec.com

Aspect Estate, Greenvale

Stage 4 Hume City Council Roadworks and Drainage Retaining Wall Layout Plan & Setout Details - 3

Drawing No. 0811E-04-25

For Construction

Rev E