Po Box 644, Kallangur Qld 4503 Ph. 3285 5583 Fax. 3285 5589

Email: admin@elitesoiltesting.com.au Website: www.elitesoiltesting.com.au

ABN: 97 113 538 748 ACN: 113 538 748

INDUSTRIAL PLANT HIRE



Spring Mountain Estate – Stage 13 Bellbird Drive, Greenbank



Report Date: 17 February 2014

Job Number: J13143

Contractor: Industrial Plant Hire

Superintendent: Yeats

Job No.J13143 Monday, 17 February 2014

Industrial Plant Hire Po Box 20 Jimboomba Q 4280

Attn: Brian Moore

RE: Spring Mountain Estate - Stage 13.

SCOPE

Elite Soil Testing was commissioned by Industrial Plant Hire to provide Geotechnical Inspection and Testing on a "Level 1" basis in accordance with SECTION 8 of AS 3798-2007 "Guidelines on Earthworks for Commercial and Residential Developments".

Site supervision, inspections and testing were carried out in compliance with the Australian Standard, project specifications and the local authority testing requirements.

This report is provided to show conformity with the "Level 1" specification for the various stages of earthworks associated with this project.

The project encompasses the construction of 10 residential building pads.

Some filling was required as part of the development and for this work the scope of the Level 1 inspection and testing was:

- (i) Carry out inspection of proposed cut and fill areas to check adequacy of fill foundation.
- (ii) Provide supervision and compaction control testing of placed fill materials.

SITE INSPECTION AND COMPACTION CONTROL TESTING

The stripped surfaces of proposed fill areas were inspected and proof rolled prior to placement and compaction of fill. Compliance of the fill foundation and approval to begin filling these areas was granted when inspections showed completion of removal of topsoil, organics and remediation of any uncontrolled fill material as well as soundness (minimum deflection) under test rolling.

Material from cut areas of the site was considered suitable for use as controlled fill. This fill material was moisture conditioned and placed in near-horizontal layers of uniform thickness across the fill area. Each fill layer was compacted with a vibrating pad foot roller.

Field density test locations were selected at random, and staggered across the fill areas. The test locations as described on the Field Density Report were not professionally surveyed and should only be considered as the approximate location.

Test results on controlled fill placed under supervision indicate that the minimum specification requirement of greater than 98% Dry Density Ratio in accordance with AS1289 .5.3.1, 5.8.1, 5.1.1, 5.4.1 & 2.1.1 (standard compaction test) was achieved. Refer to Annex A for Individual Lot Certificates.

CONCLUSION

We confirm that vegetation, topsoil, and any unsuitable materials were removed and that a sound base for the proposed filling was provided. We confirm that the results obtained from compaction control testing, together with observations made during supervised earthworks operations, indicate that the fill materials placed to design levels can be termed as "Controlled Fill".

The limitations on Level 1 Certification unless otherwise stated in this report do not address or include; slope stability, soft, reactive or contaminated soils, backfill to trenches and/or retaining walls and topsoil placed after controlled filling.



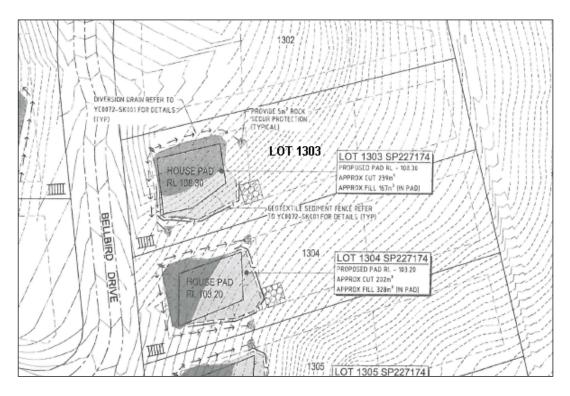
Annex A Level One Certificate

Po Box 644, Kallangur Qld 4503 Ph. 3285 5583 Fax. 3285 5589

Email: admin@elitesoiltesting.com.au Website: www.elitesoiltesting.com.au

ABN: 97 113 538 748 ACN: 113 538 748

CERTIFICATE OF CONTROLLED FILLING EARTHWORKS OPERATIONS (AS3798-2007 SECTION B – Level 1) LOT 1303 Spring Mountain Estate – Stage 13 Bellbird Drive, Greenbank.



Approximate lateral extent and maximum depth of controlled filling to 1.5m. Level 1 Certification is limited to within this area.

Filling in the areas defined above have been carried out to meet the requirements of the specification and Level 1 Certification as per AS3798 – 2007 "Guidelines on Earthworks for Commercial and Residential Developments".

A geotechnical site investigation and foundation design for the specific ground conditions should be carried out on this lot prior to building, when house type and location is known.

NATA
ACCREDITED FOR
TECHNICAL
COMPETENCE

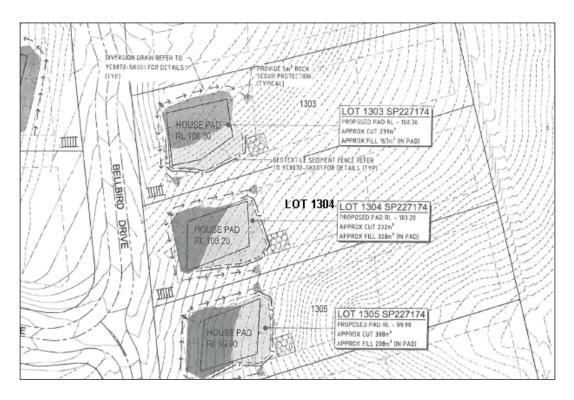
Elite SOIL TESTING PTY LTD

Po Box 644, Kallangur Qld 4503 Ph. 3285 5583 Fax. 3285 5589

Email: admin@elitesoiltesting.com.au Website: www.elitesoiltesting.com.au

ABN: 97 113 538 748 ACN: 113 538 748

CERTIFICATE OF CONTROLLED FILLING EARTHWORKS OPERATIONS (AS3798-2007 SECTION B – Level 1) LOT 1304 Spring Mountain Estate – Stage 13 Bellbird Drive, Greenbank.



Approximate lateral extent and maximum depth of controlled filling to 1.5m. Level 1 Certification is limited to within this area.

Filling in the areas defined above have been carried out to meet the requirements of the specification and Level 1 Certification as per AS3798 – 2007 "Guidelines on Earthworks for Commercial and Residential Developments".

A geotechnical site investigation and foundation design for the specific ground conditions should be carried out on this lot prior to building, when house type and location is known.

NATA

ACCREDITED FOR

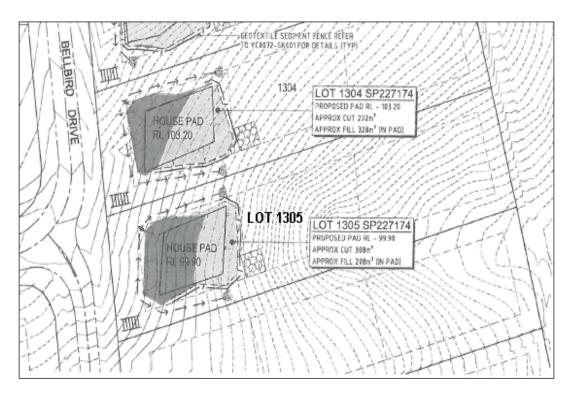
TECHNICAL
COMPETENCE

Po Box 644, Kallangur Qld 4503 Ph. 3285 5583 Fax. 3285 5589

Email: admin@elitesoiltesting.com.au Website: www.elitesoiltesting.com.au

ABN: 97 113 538 748 ACN: 113 538 748

CERTIFICATE OF CONTROLLED FILLING EARTHWORKS OPERATIONS (AS3798-2007 SECTION B – Level 1) LOT 1305 Spring Mountain Estate – Stage 13 Bellbird Drive, Greenbank.



Approximate lateral extent and maximum depth of controlled filling to 1.5m. Level 1 Certification is limited to within this area.

Filling in the areas defined above have been carried out to meet the requirements of the specification and Level 1 Certification as per AS3798 – 2007 "Guidelines on Earthworks for Commercial and Residential Developments".

A geotechnical site investigation and foundation design for the specific ground conditions should be carried out on this lot prior to building, when house type and location is known.

NATA

ACCREDITED FOR

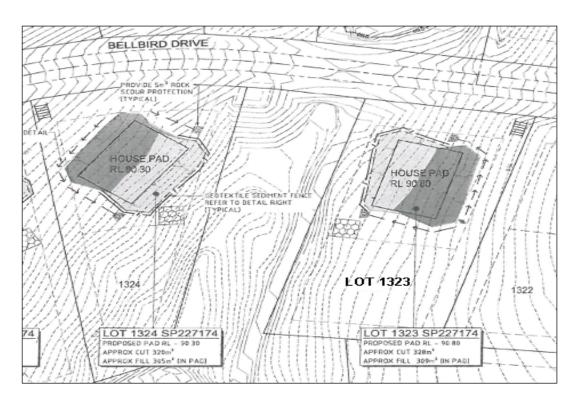
TECHNICAL
COMPETENCE

Po Box 644, Kallangur Qld 4503 Ph. 3285 5583 Fax. 3285 5589

Email: admin@elitesoiltesting.com.au Website: www.elitesoiltesting.com.au

ABN: 97 113 538 748 ACN: 113 538 748

CERTIFICATE OF CONTROLLED FILLING EARTHWORKS OPERATIONS (AS3798-2007 SECTION B – Level 1) LOT 1323 Spring Mountain Estate – Stage 13 Bellbird Drive, Greenbank.



Approximate lateral extent and maximum depth of controlled filling to 1.5m. Level 1 Certification is limited to within this area.

Filling in the areas defined above have been carried out to meet the requirements of the specification and Level 1 Certification as per AS3798 – 2007 "Guidelines on Earthworks for Commercial and Residential Developments".

A geotechnical site investigation and foundation design for the specific ground conditions should be carried out on this lot prior to building, when house type and location is known.

NATA

ACCREDITED FOR

TECHNICAL

COMPETENCE

Po Box 644, Kallangur Qld 4503 Ph. 3285 5583 Fax. 3285 5589

Email: admin@elitesoiltesting.com.au Website: www.elitesoiltesting.com.au

ABN: 97 113 538 748 ACN: 113 538 748

CERTIFICATE OF CONTROLLED FILLING EARTHWORKS OPERATIONS (AS3798-2007 SECTION B – Level 1) LOT 1324 Spring Mountain Estate – Stage 13 Bellbird Drive, Greenbank.



Approximate lateral extent and maximum depth of controlled filling to 1.5m. Level 1 Certification is limited to within this area.

Filling in the areas defined above have been carried out to meet the requirements of the specification and Level 1 Certification as per AS3798 – 2007 "Guidelines on Earthworks for Commercial and Residential Developments".

A geotechnical site investigation and foundation design for the specific ground conditions should be carried out on this lot prior to building, when house type and location is known.

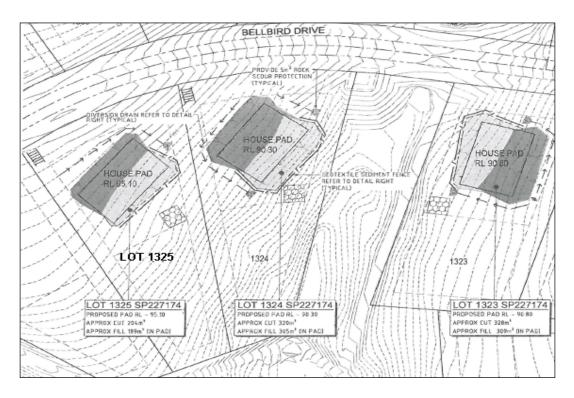
NATA
ACCREDITED FOR
TECHNICAL
COMPETENCE

Po Box 644, Kallangur Qld 4503 Ph. 3285 5583 Fax. 3285 5589

Email: admin@elitesoiltesting.com.au Website: www.elitesoiltesting.com.au

ABN: 97 113 538 748 ACN: 113 538 748

CERTIFICATE OF CONTROLLED FILLING EARTHWORKS OPERATIONS (AS3798-2007 SECTION B – Level 1) LOT 1325 Spring Mountain Estate – Stage 13 Bellbird Drive, Greenbank.



Approximate lateral extent and maximum depth of controlled filling to 1.5m. Level 1 Certification is limited to within this area.

Filling in the areas defined above have been carried out to meet the requirements of the specification and Level 1 Certification as per AS3798 – 2007 "Guidelines on Earthworks for Commercial and Residential Developments".

A geotechnical site investigation and foundation design for the specific ground conditions should be carried out on this lot prior to building, when house type and location is known.

NATA

ACCREDITED FOR

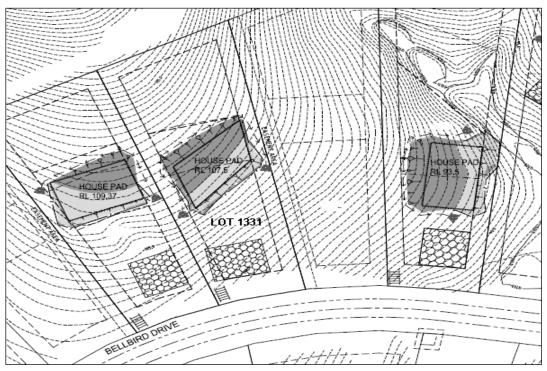
TECHNICAL
COMPETENCE

Po Box 644, Kallangur Qld 4503 Ph. 3285 5583 Fax. 3285 5589

Email: admin@elitesoiltesting.com.au Website: www.elitesoiltesting.com.au

ABN: 97 113 538 748 ACN: 113 538 748

CERTIFICATE OF CONTROLLED FILLING EARTHWORKS OPERATIONS (AS3798-2007 SECTION B – Level 1) LOT 1331Spring Mountain Estate – Stage 13 Bellbird Drive, Greenbank.



Approximate lateral extent and maximum depth of controlled filling to 1.6m. Level 1 Certification is limited to within this area.

Filling in the areas defined above have been carried out to meet the requirements of the specification and Level 1 Certification as per AS3798 – 2007 "Guidelines on Earthworks for Commercial and Residential Developments".

A geotechnical site investigation and foundation design for the specific ground conditions should be carried out on this lot prior to building, when house type and location is known.

NATA

ACCREDITED FOR

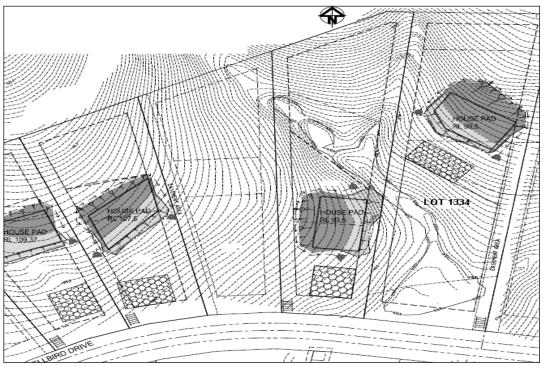
TECHNICAL
COMPETENCE

Po Box 644, Kallangur Qld 4503 Ph. 3285 5583 Fax. 3285 5589

Email: admin@elitesoiltesting.com.au Website: www.elitesoiltesting.com.au

ABN: 97 113 538 748 ACN: 113 538 748

CERTIFICATE OF CONTROLLED FILLING EARTHWORKS OPERATIONS (AS3798-2007 SECTION B – Level 1) LOT 1334 Spring Mountain Estate – Stage 13 Bellbird Drive, Greenbank.



Approximate lateral extent and maximum depth of controlled filling to 1.5m. Level 1 Certification is limited to within this area.

Filling in the areas defined above have been carried out to meet the requirements of the specification and Level 1 Certification as per AS3798 – 2007 "Guidelines on Earthworks for Commercial and Residential Developments".

A geotechnical site investigation and foundation design for the specific ground conditions should be carried out on this lot prior to building, when house type and location is known.

NATA

ACCREDITED FOR

TECHNICAL

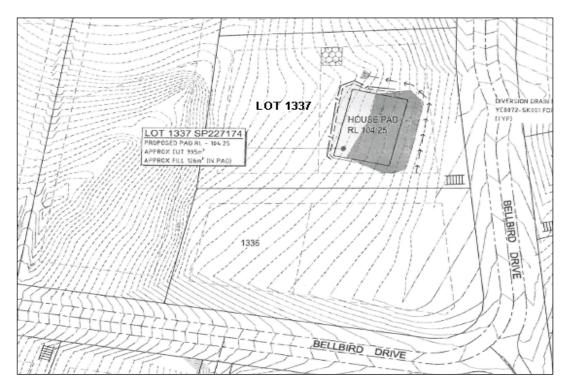
COMPETENCE

Po Box 644, Kallangur Qld 4503 Ph. 3285 5583 Fax. 3285 5589

Email: admin@elitesoiltesting.com.au Website: www.elitesoiltesting.com.au

ABN: 97 113 538 748 ACN: 113 538 748

CERTIFICATE OF CONTROLLED FILLING EARTHWORKS OPERATIONS (AS3798-2007 SECTION B – Level 1) LOT 1337 Spring Mountain Estate – Stage 13 Bellbird Drive, Greenbank.



Approximate lateral extent and maximum depth of controlled filling to 1.5m. Level 1 Certification is limited to within this area.

Filling in the areas defined above have been carried out to meet the requirements of the specification and Level 1 Certification as per AS3798 – 2007 "Guidelines on Earthworks for Commercial and Residential Developments".

A geotechnical site investigation and foundation design for the specific ground conditions should be carried out on this lot prior to building, when house type and location is known.

NATA

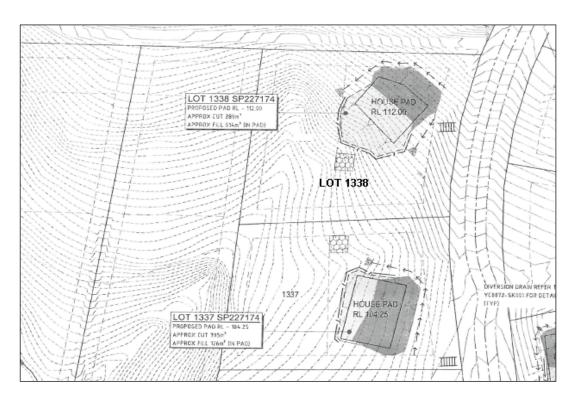
ACCREDITED FOR
TECHNICAL
COMPETENCE

Po Box 644, Kallangur Qld 4503 Ph. 3285 5583 Fax. 3285 5589

Email: admin@elitesoiltesting.com.au Website: www.elitesoiltesting.com.au

ABN: 97 113 538 748 ACN: 113 538 748

CERTIFICATE OF CONTROLLED FILLING EARTHWORKS OPERATIONS (AS3798-2007 SECTION B – Level 1) LOT 1338 Spring Mountain Estate – Stage 13 Bellbird Drive, Greenbank.



Approximate lateral extent and maximum depth of controlled filling to 1.5m. Level 1 Certification is limited to within this area.

Filling in the areas defined above have been carried out to meet the requirements of the specification and Level 1 Certification as per AS3798 – 2007 "Guidelines on Earthworks for Commercial and Residential Developments".

A geotechnical site investigation and foundation design for the specific ground conditions should be carried out on this lot prior to building, when house type and location is known.

NATA

ACCREDITED FOR

TECHNICAL
COMPETENCE

MORRISON GEOTECHNIC PTY LTD

www.morrisongeo.com.au

BRISBANE

 Unit 1 / 35 Limestone Street
 PO Box 3063
 Darra Qld 4076
 P: 07 3279 0900
 F: 07 3279 0955

 brisbanelab@

morrisongeo.com.au

■ GOLD COAST
Unit 5 / 36 Lawrence Drive
PO Bo x 2011
Nerang Qld 4211
P: 07 5596 1599
F: 07 5527 2027
goldcoastlab@
morrisongeo.com.au

CABOOLTURE
 Unit 3 / 42 Aerodrome Road
 Caboolture Qld 4510

P: 07 5499 0755 F: 07 5428 2498 caboolture lab@ morrisongeo.com.au SUNSHINE COAST
 Unit 4 / 81 Wises Road
 Maroochydore Qld 4558

P: 07 5443 9522 F: 07 5479 1633 maroochydorelab@ morrisongeo.com.au

MOR
GEOT
ABN 51 (



Nuclear Hilf Density Ratio Report

Report Number: Client: INDUSTRIAL PLANT HIRE PTY LTD DL13/188 - 3 Client Address: Report Date: P O BOX 20 JIMBOOMBA QLD 4280 16/08/2013 Job Number: Folder Number: DL13/188 **BELLBIRD DRIVE** Test Method: Project: **EARTHWORKS - LOTS 1330 & 1333** AS1289.5.8.1 & 5.7.1 Location: **BELLBIRD DRIVE, SPRING MOUNTAIN** Page 1 of 1

Lab No :	174282	174283	174284	
ID No :	7	8	9	
Lot No :	1333	1333	1333	
Sampling Method :	-	1555	1555	
Date Sampled :	13/8/2013	13/8/2013	13/8/2013	
·				
Date Tested :	13/8/2013	13/8/2013	13/8/2013	
Material Source :	On Site	On Site	On Site	
For Use As :	Allotment Fill	Allotment Fill	Allotment Fill	
Sample Location :	Lot 1333	Lot 1333	Lot 1333	
	4m From South Boundary	9m From South Boundary	3m From North Boundary	
	3m From East Boundary	6m From East Boundary	3m From East Boundary	
	0.5m Below Final Level	Final Level	0.3m Below Final Level	
Test Depth/Layer (mm)	150 /	150 /	150 /	
Max Size (mm) :	19	19	19	
Percent Oversize (%):	0.0	0.0	0.0	
Field Wet Density (t/m³) :	2.08	2.04	2.07	
Field Moisture Cont (%):	14.5	11.8	11.8	
PCWD (t/m³):	2.10	2.05	2.07	
Field Dry Density (t/m³) :	1.82	1.82	1.85	
Optimum Moisture Content (%):	15.0	13.5	13.5	
Apparent OMC (%):	0.7	1.9	1.8	
Compactive Effort :	Standard	Standard	Standard	
Relative Compaction (%):	99.0	99.5	100.0	
Minimum Specification (%) :	95	95	95	
Moisture Ratio / Spec :	96.7 / -	87.4 / -	87.4 / -	
Moisture Variation (%):	0.5% (dry)	2% (dry)	2% (dry)	
Remarks:				

Lab Number:	Soil Description
174282	
174283	
174284	



This document is issued in accordance with NATA's accreditation requirements. Accredited for compliance with ISO/IEC 17025. Corporate Site No: 1162 Darra.

APPROVED SIGNATORY

) KEP AII

REP AHNUC-1-4

FORM NUMBER

Liam Mcdowall (Brisbane) NATA Accred No:1162 / 1169

MORRISON GEOTECHNIC PTY LTD

www.morrisongeo.com.au

BRISBANE

 Unit 1 / 35 Limestone Street
 PO Box 3063
 Darra Qld 4076
 P: 07 3279 0900
 F: 07 3279 0955

 brisbanelab@

morrisongeo.com.au

■ GOLD COAST
Unit 5 / 36 Lawrence Drive
PO Bo x 2011
Nerang Qld 4211
P: 07 5596 1599
F: 07 5527 2027
goldcoastlab@
morrisongeo.com.au

CABOOLTURE
 Unit 3 / 42 Aerodrome Road
 Caboolture Qld 4510

P: 07 5499 0755 F: 07 5428 2498 caboolture lab@ morrisongeo.com.au SUNSHINE COAST
 Unit 4 / 81 Wises Road
 Marooch ydore Qld 4558

P: 07 5443 9522 F: 07 5479 1633 maroochydorelab@ morrisongeo.com.au



Nuclear Hilf Density Ratio Report

Report Number: Client: INDUSTRIAL PLANT HIRE PTY LTD DL13/188 - 2 Client Address: Report Date: P O BOX 20 JIMBOOMBA QLD 4280 15/08/2013 Job Number: Folder Number: DL13/188 **BELLBIRD DRIVE** Project: Test Method: **EARTHWORKS - LOTS 1330 & 1333** AS1289.5.8.1 & 5.7.1 Location: **BELLBIRD DRIVE, SPRING MOUNTAIN** Page 1 of 1

Lab No :	174105	174106	174107	
ID No:	4	5	6	
Lot No :	1330	1330	1330	
Sampling Method :	-	-	-	
Date Sampled :	9/8/2013	9/8/2013	9/8/2013	
Date Tested :	9/8/2013	9/8/2013	9/8/2013	
Material Source :	On Site	On Site	On Site	
For Use As:	Allotment Fill	Allotment Fill	Allotment Fill	
Sample Location :	Lot 1330	Lot 1330	Lot 1330	
	5m From South Boundary	3m From South Boundary	8m From South Boundary	
	6m From East Boundary	10m From East Boundary	5m From West Boundary	
	Final Level	Final Level	Final Level	
Test Depth/Layer (mm)	150 /	150 /	150 /	
Max Size (mm) :	19	19	19	
Percent Oversize (%):	0.0	0.0	0.0	
Field Wet Density (t/m³) :	2.24	2.23	2.20	
Field Moisture Cont (%):	9.7	9.9	10.0	
PCWD (t/m³) :	2.15	2.14	2.14	
Field Dry Density (t/m³) :	2.04	2.03	2.00	
Optimum Moisture Content (%):	11.0	11.5	11.5	
Apparent OMC (%) :	1.6	1.4	1.6	
Compactive Effort :	Standard	Standard	Standard	
Relative Compaction (%) :	104.5	104.0	102.5	
Minimum Specification (%) :	95	95	95	
Moisture Ratio / Spec :	88.2 / -	86.1 / -	87.0 / -	
Moisture Variation (%):	1.5% (dry)	1.5% (dry)	1.5% (dry)	
Remarks:				

Lab Number:	Soil Description
174105	
174106	
174107	



This document is issued in accordance with NATA's accreditation requirements. Accredited for compliance with ISO/IEC 17025.

APPROVED SIGNATORY

Liam Mcdowall (Brisbane) NATA Accred No:1162 / 1169 REP AHNUC-1-4

DED 41111116 4

FORM NUMBER