

Land Title Act 1994; Land Act 1994 Form 21B Version 2		Plans may be rol	WARNING : Folded or Mutilated Plans will not be accepted. Plans may be rolled. Information may not be placed in the outer margins.			
	(Dealing No.)	4. Lodged by				
		(Include address, phone number, reference, and Lodger	Code)			
I. Existing		Create	ed			
Title Reference	Description	New Lots	Road	Secondary Interests		
	Lot 509 on SP313678	1850-1870, 510 & 996	New Rd	Emts BA–BH		

ENCUMBRANCE EASEMENT ALLOCATIONS

Easement	Lots to be Encumbered
702 924 429 (Emts F, G & H on SP103401)	510
719 309 576 (Emt T on SP299030)	510
720 037 711 (Emt AG on SP306795)	510
720 386 652 (Emt AI on SP313678)	510

EXISTING ADMINISTRATIVE ADVICE ALLOCATIONS

Administrative Advice	Lots to be Encumbered	
711479397	1850-1870,510,996	
713760320	1850-1870,510,996	
713923333	1850—1870,510,996	

Easement 720386652 so far as it relates to Emt AH on SP313678 to be fully absorbed by new road.

REINSTATEMENT REPORT:

MGA (Zone 56) Meridian determined by CORS and agrees with Adjacent Survey Plans SP299030 & SP313678 OPM186509 - PM198614: 201°29'37" ~ 567.233 (Auspos); 201°29'42" ~ 567.482, This Plan Stns 1 & 6 fixed by original reference marks from SP299030 (note that line 11-11b on SP299030 should not have the Orig shown on the bearing and distance. Stn 7-8-9-10 fixed by OPs found from SP103401 confirming a 9°34'40"" swing to MGA noted on previous surveys. Stns 14-17 fixed by Original marks as per SP313678 Agreement found with original marks at Stns 18-20, 23-27 As per SP313678.

Creek Points compiled from SP287654, a FNPOS.

In the short time between SP287654 and this plan, there would be no ability for any accretion or depletion and the ambulatory boundary at law would not have changed. Accordingly this plan is a Subsequent Plan of Survey under section 112 of the Surveying & Mapping Infrastructure Act 2003.

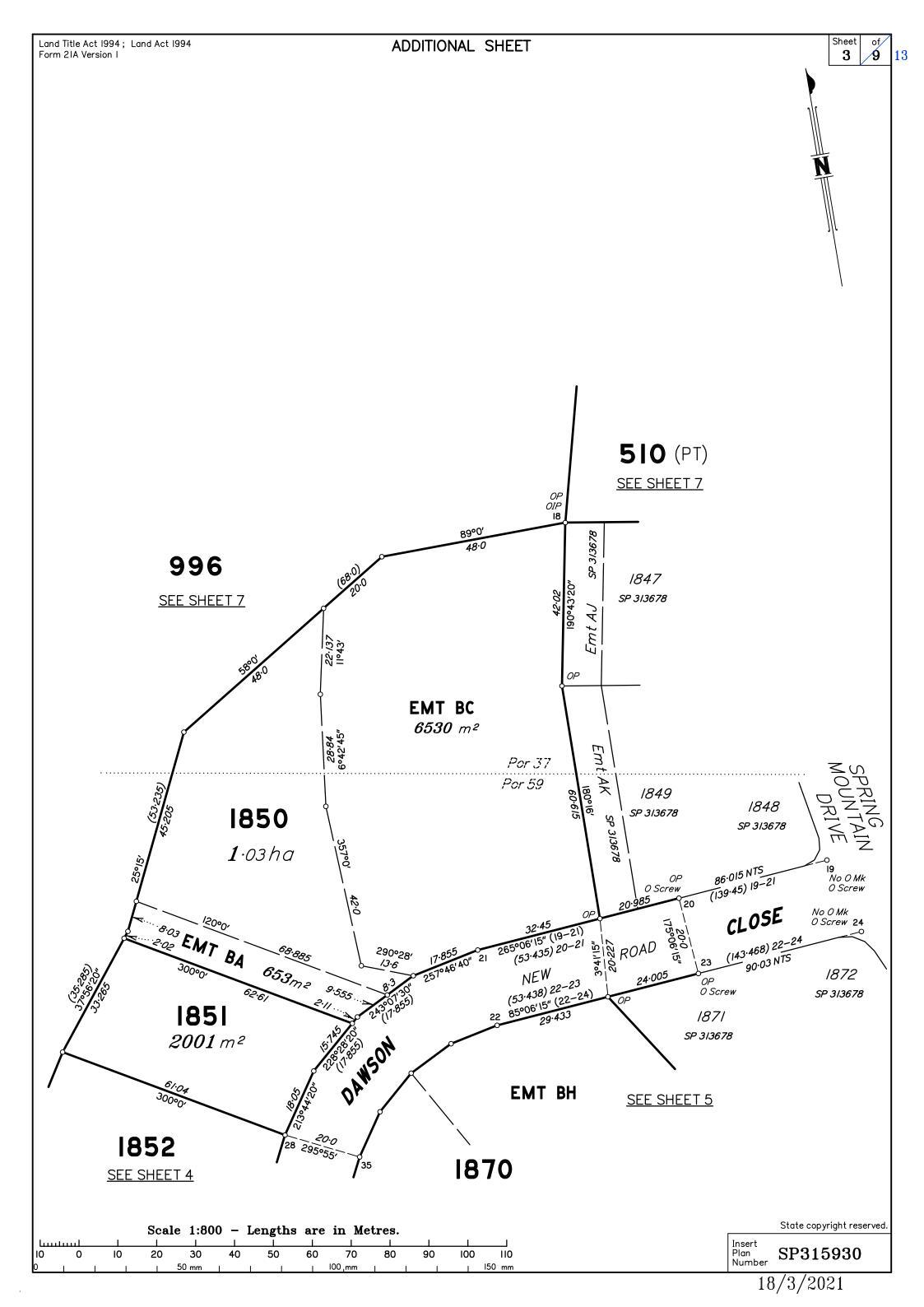


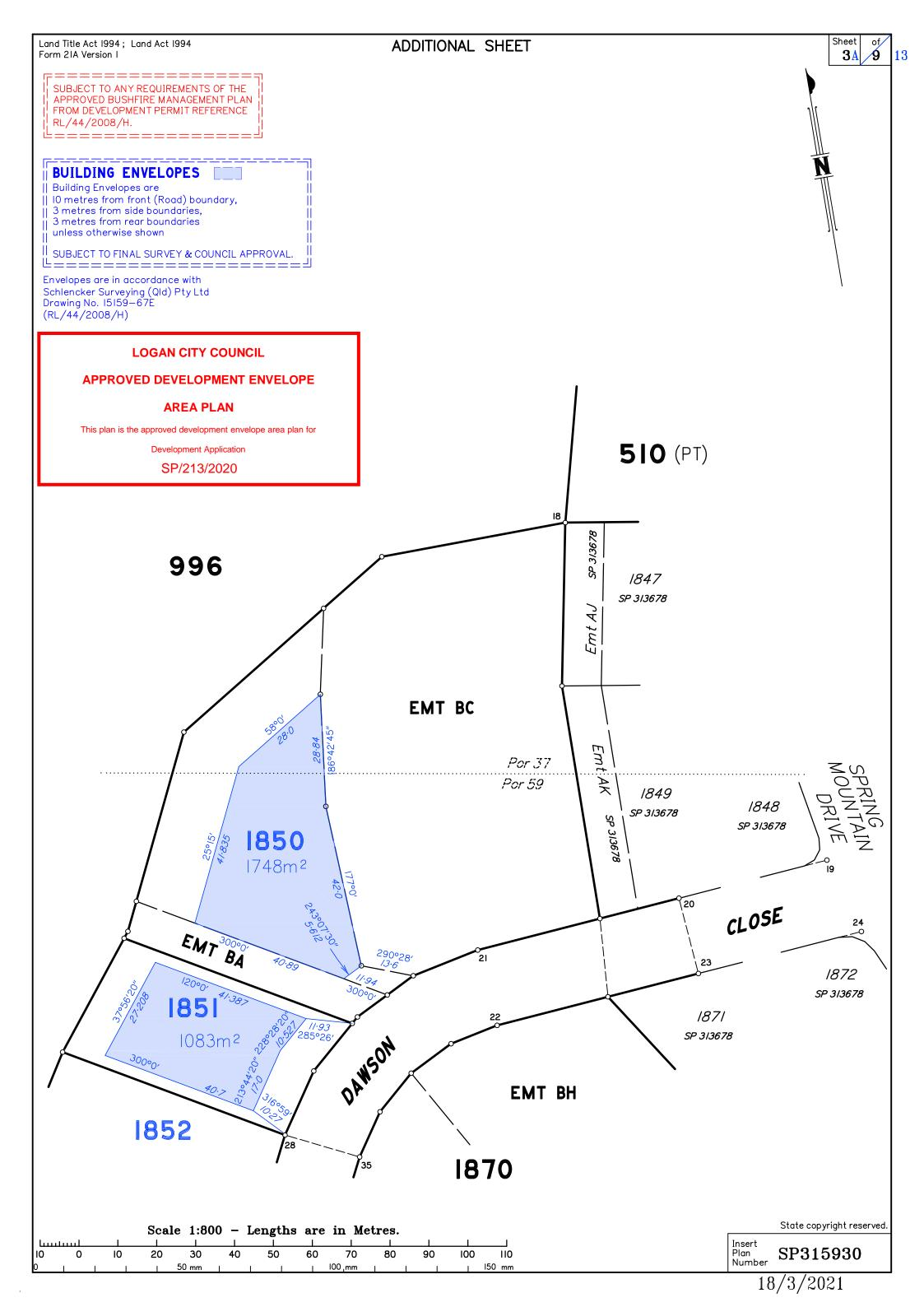
I certify that :

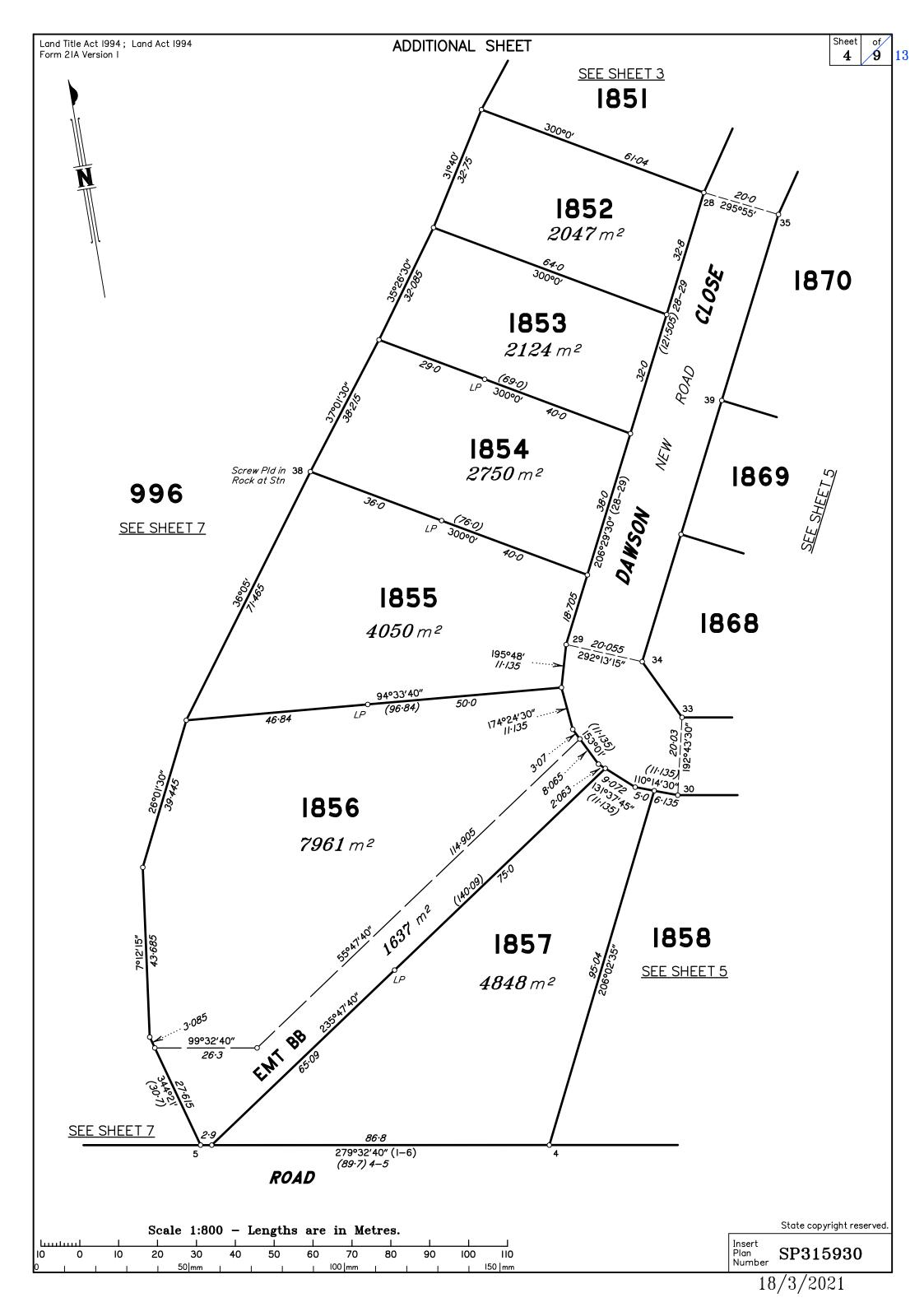
* As far as it is practical to determine, no part

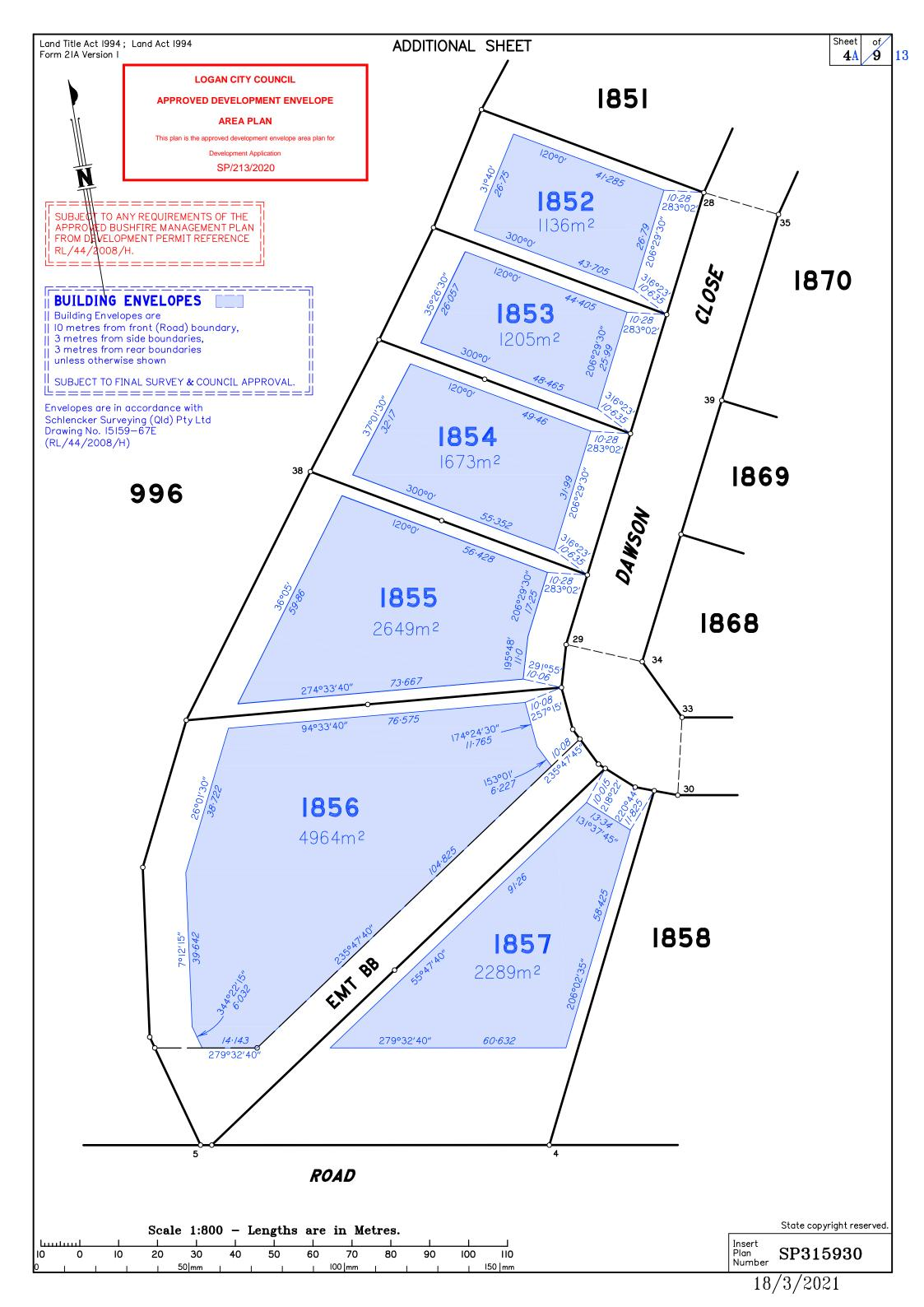
of the building shown on this plan encroaches

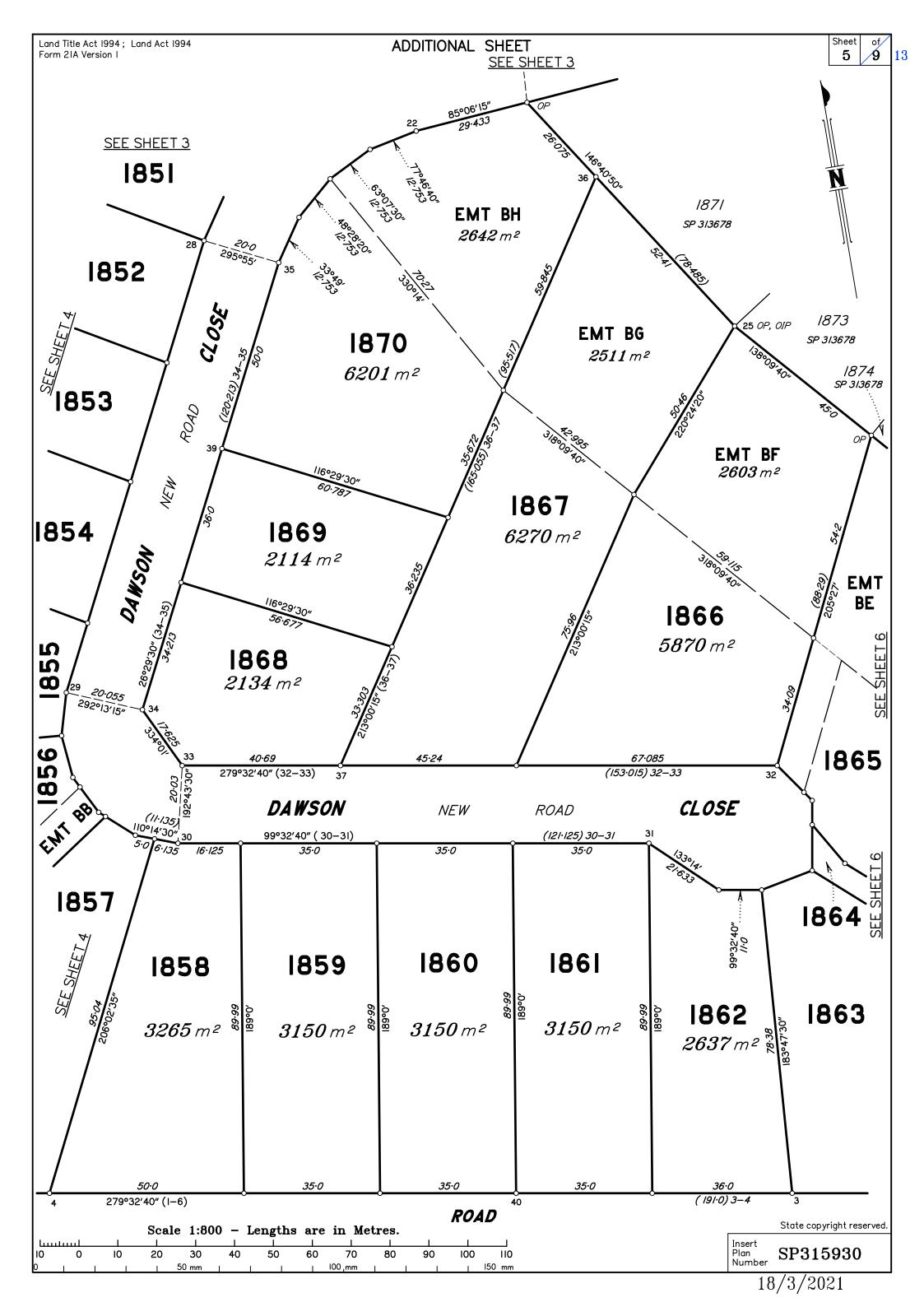
			* Part of the building shown on this ban encroaches * Part of the building shown on this plan encroaches onto adjoining * lots and road Cadastral Surveyor/Director * Date * delete words not required 7. Lodgement Fees :	
1851–1870 1850,996,510	Por 59 Por 37 & 59		Survey Deposit Lodgement	\$ \$
Lots	Orig		Photocopy	\$ \$
 2. Orig Grant Allocation : 3. References : Dept File : 		5. Passed & Endorsed :	Postage	\$
		By: Schlencker Surveying (Qld) Pty Ltd Date:5.3.2021	TOTAL	\$
Local Govt : Surveyor : 15159-88B		Signed : Designation : Cadastral Surveyor	8. Insert Plan Number SP3	15930
			18/	3/2021

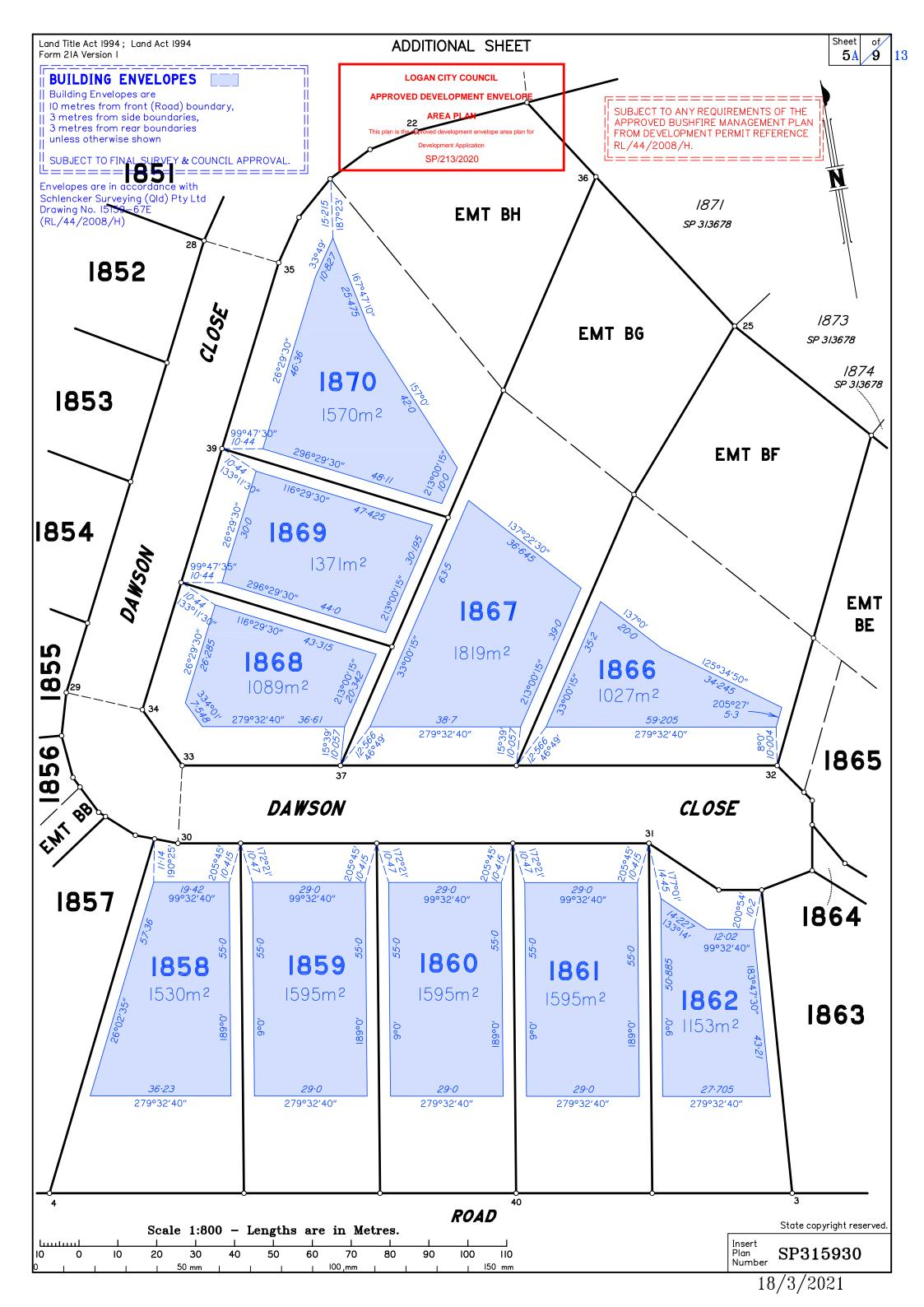


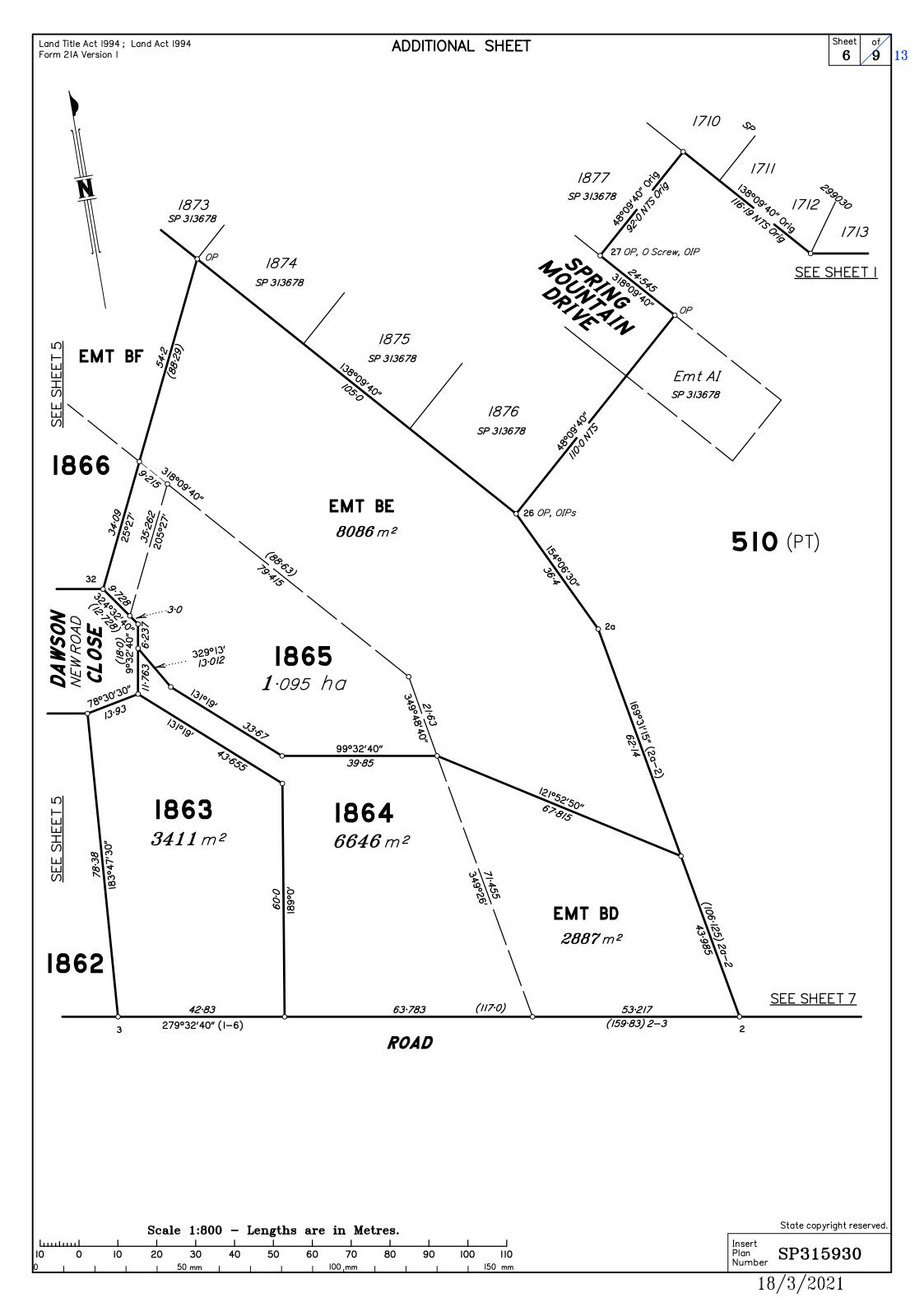


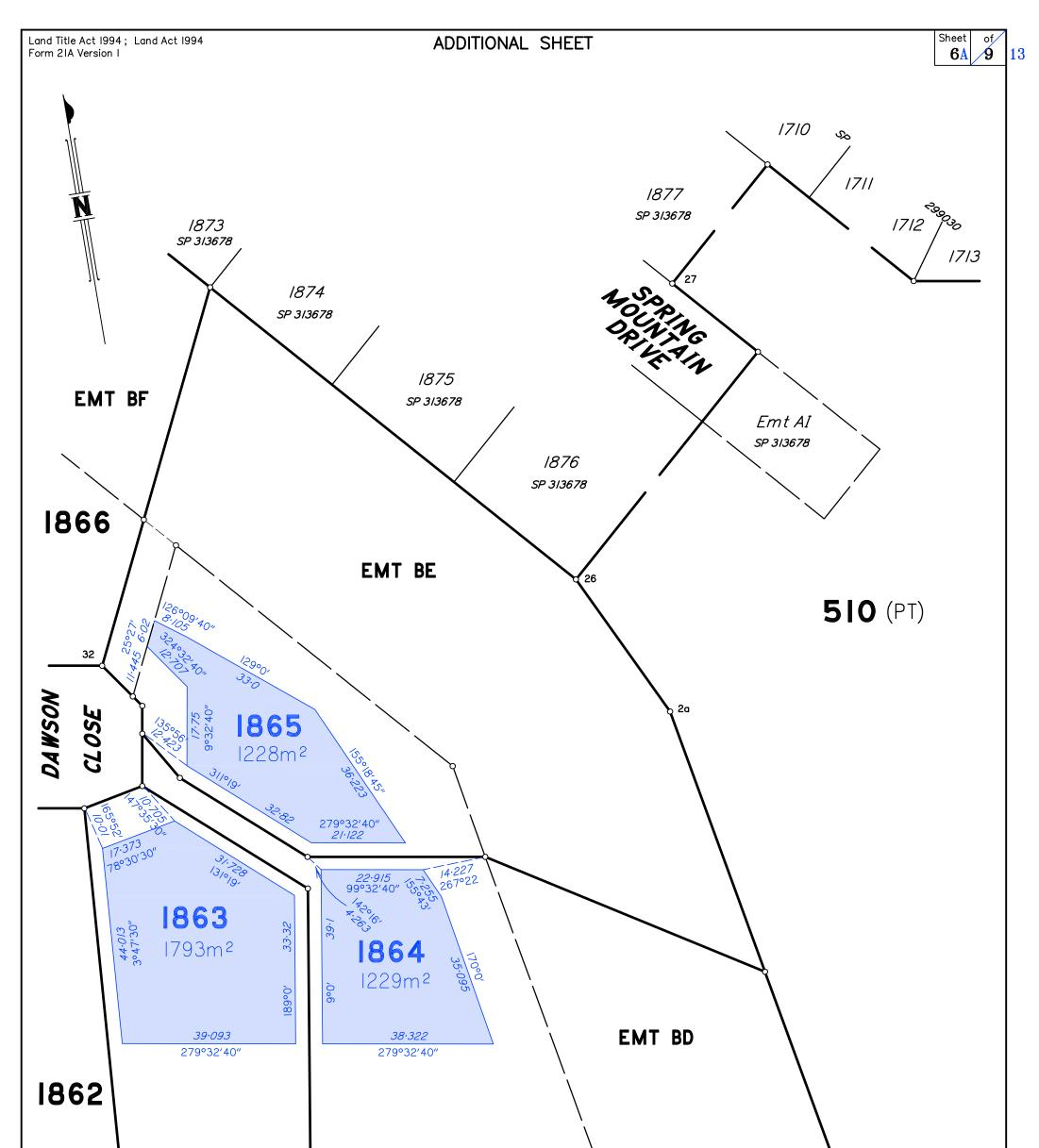


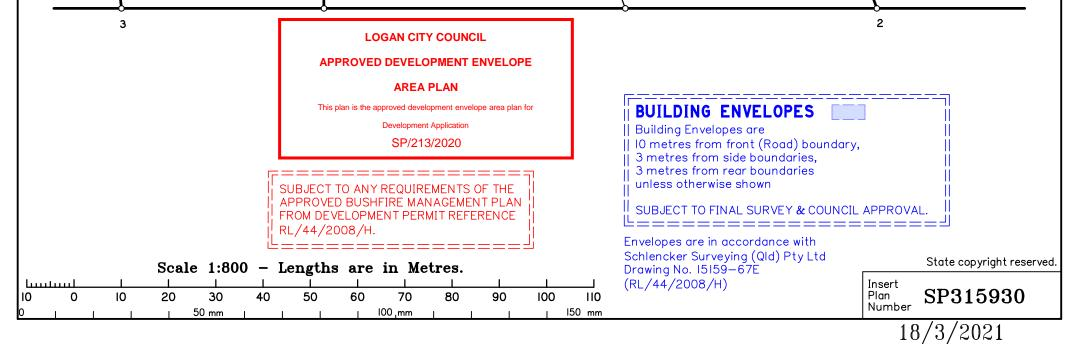


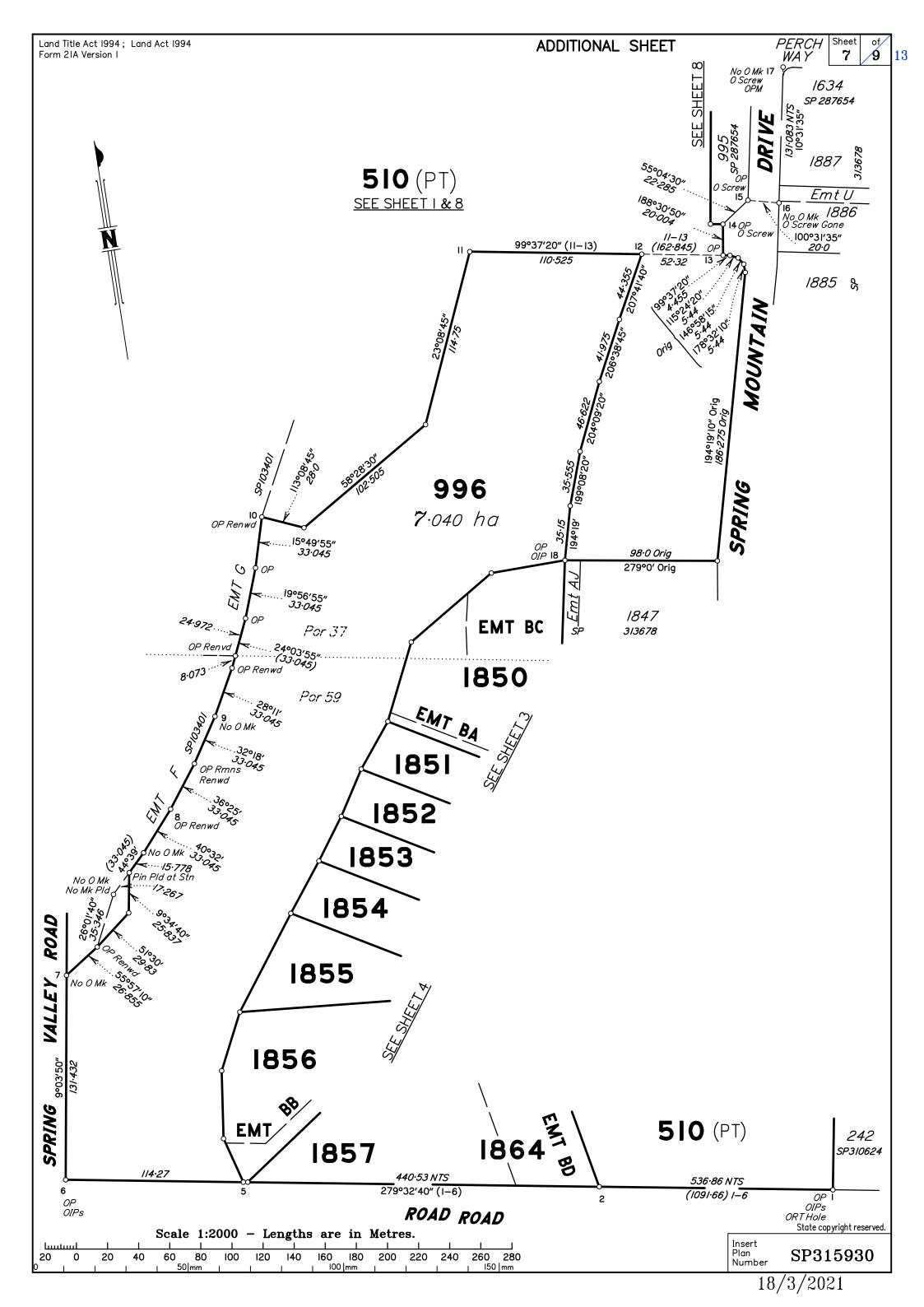


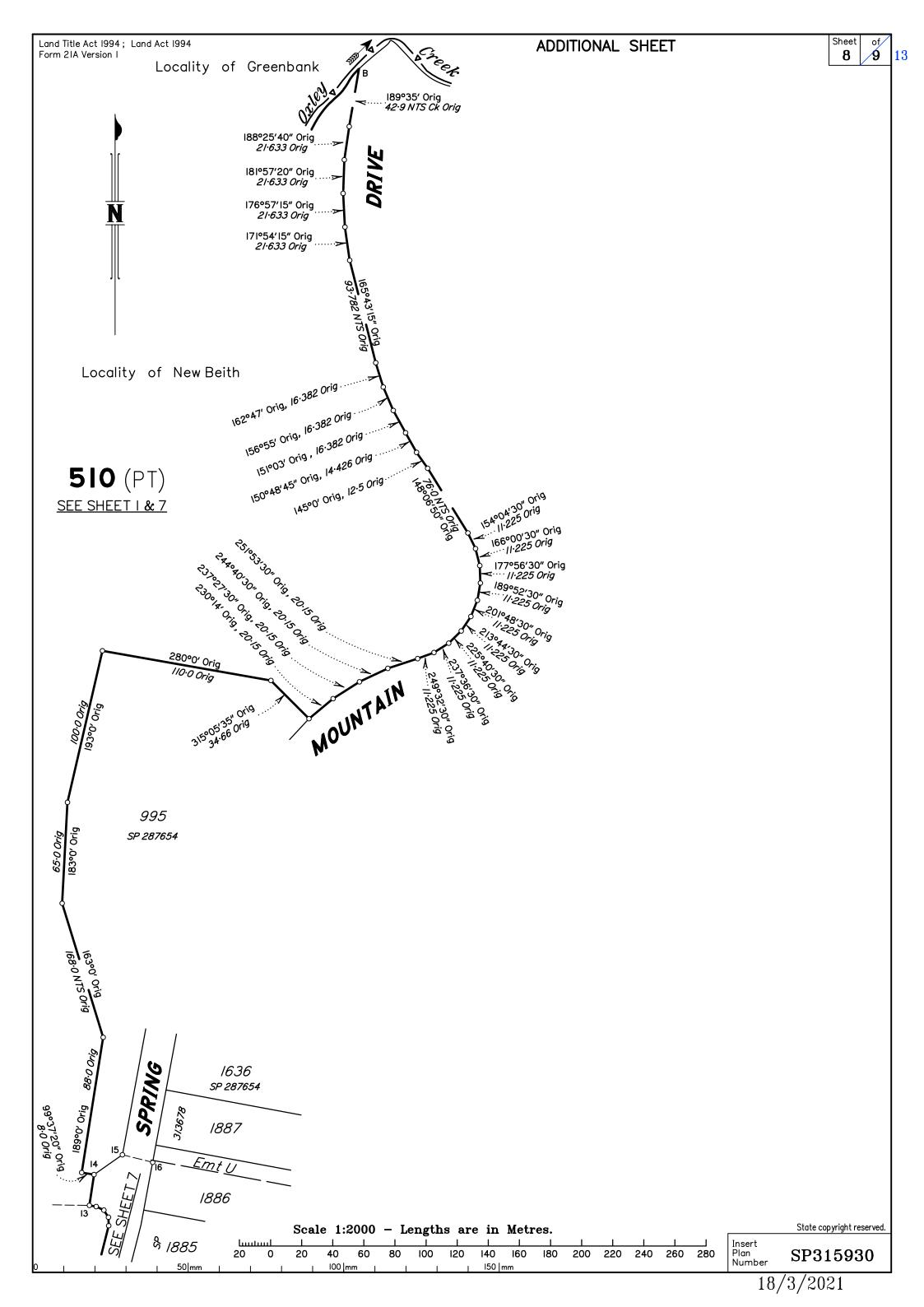


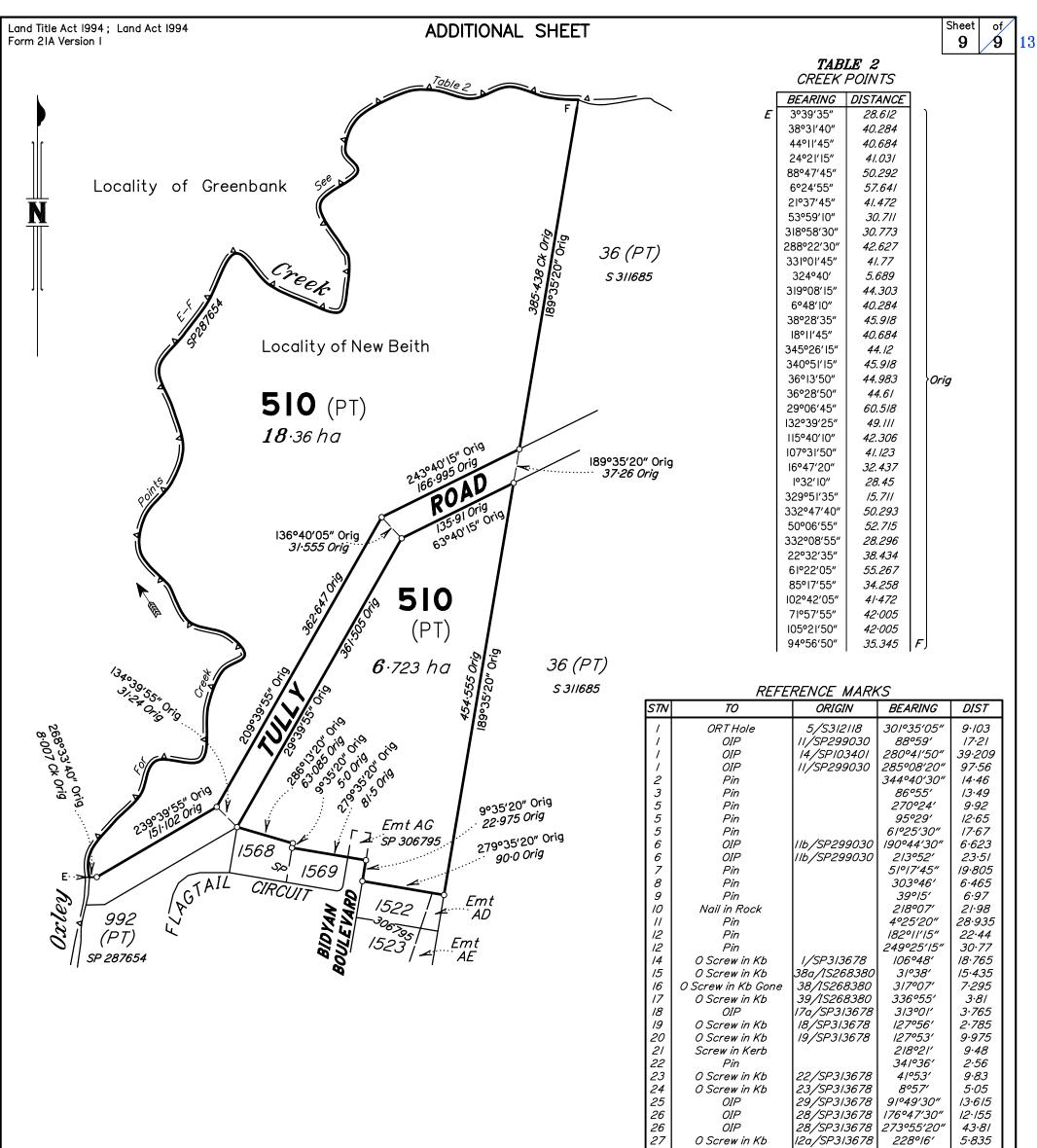












PERMANENT MARKS

РМ	ORIGIN	BEARING	DIST	TYPE
17—ОРМ 186509 27—РМ198614	4a/SP 313678	95°41′45″ 257°11′20″	96·463 6.9 8	Star Picket

M.G.A. COORDINATES GDA-94

	MARK	EASTING	NORTHING	ZONE	<i>P.U</i> .	LINEAGE	METHOD
-	OPM 186509 PM 198614	492 268.328 492 060.496	6 930 28.848 6 929 60 .062				Auspos Auspos

27	OIP	12a/SP313678	56°10′	<i>8</i> ∙465	
28	Screw in Kerb	,	//5°5/′	6.747	
28	Pin		213°06′	<i>16</i> ·34	
29	Screw in Kerb		46°35′	<i>19·585</i>	
30	Screw in Kerb		3 <i>18°37′30″</i>	<i>18•875</i>	
31	Screw in Kerb		23°53′	6·73	
32	Pin		202°19′	<i>\.9</i>	
32	Screw in Kerb		189°50′	9.58	
34	Pin		133°25′	8.1	
37	Screw in Kerb		<i> 54°21′30″</i>	<i>16·23</i>	
38	Screw in Rock		63°33′	5.7	
39	Screw in Kerb		295°56′	6.72	
40	Pin		301°07′	<i>8.78</i>	

State copyright reserved. Scale 1:4000 - Lengths are in Metres. Insert L Plan Number SP315930 50 0 50 100 150 200 250 300 350 400 450 500 550 50|mm 100 mm 150 mm

