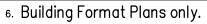


Land Title Act 1994;Lan Form 21B Version 2	nd Act 1994		WARNING : Folded or Mutilated Plans will not be accepted. Sheet of Plans may be rolled. Information may not be placed in the outer margins. 4. Lodged by							
	(Dealii	ng No.)								
			(Include address, phone number, reference, and Lodger Co	ode)						
l.	Exis	ting	Created							
Title Reference	Desc	ription	New Lots	Road	Secondary Interests					
to issue	Lot 510 c	on SP315930	1738–1765 and 511	New Rd	Emts CA, CB & CC					
(Emts F	CUMBRANCE EASE Easement 702 924 429 , G & H on SP103401) 720 037 711 AG on SP306795)	MENT ALLOCATIONS Lots to be Encumbered 511 511	REINSTATEMENT REPORT : MGA (Zone 56) Meridian determined by COF Plans SP299030, SP313678 & SP315930. OPM198614 - OPM198613: 94°18'32" ~ 472.377 Auspos (grid); 94°18'44" ~ 472.571, This Plan The reinstatement of boundaries is as per SF no differences found.							
			Creek Points compiled from SP287654, a FN	IPOS.						
EXISTI										

Easement 720 386 652 (AI on SP313678) and Easement 719 309 576 (T on SP299030) fully absorbed by new road.

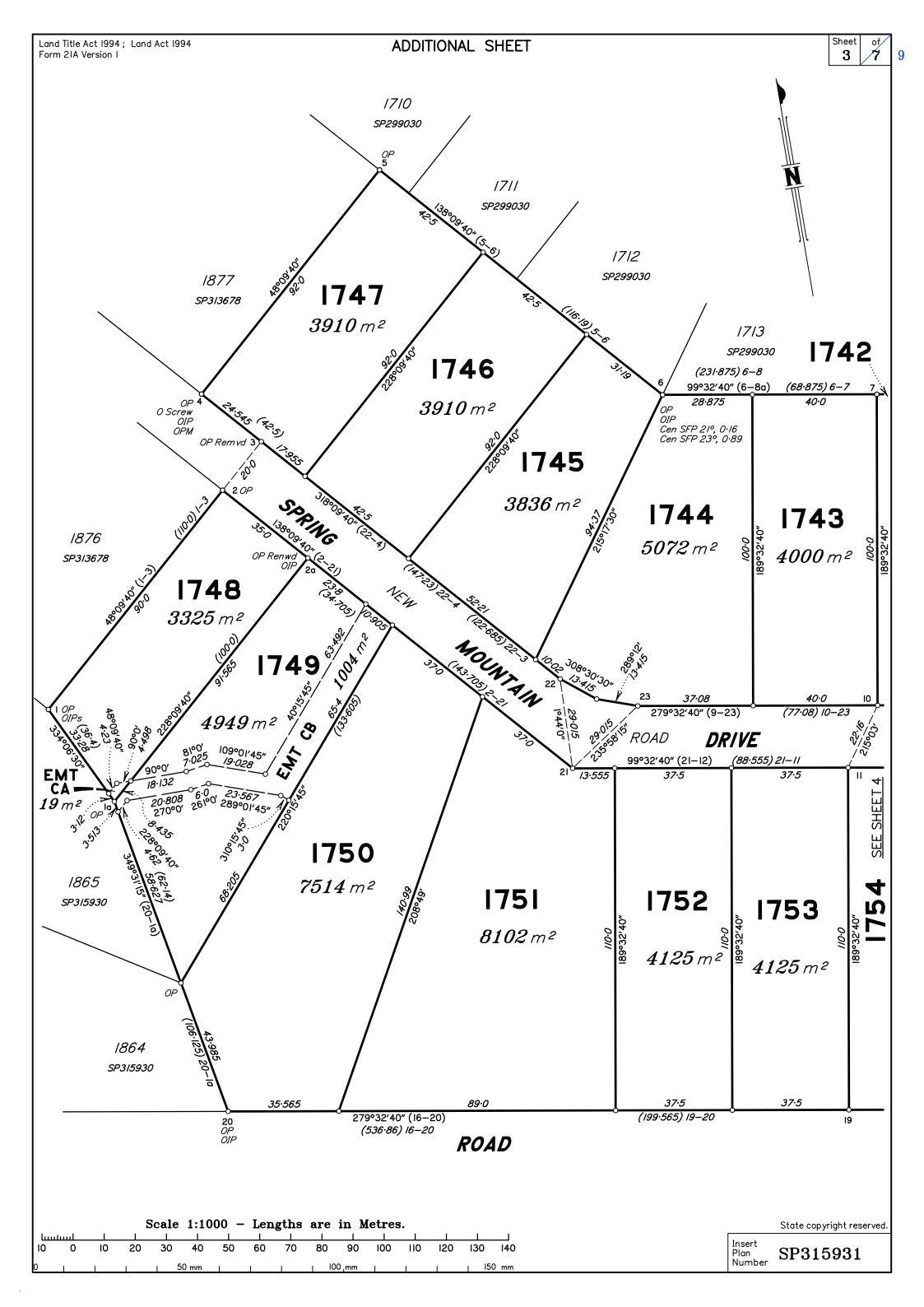


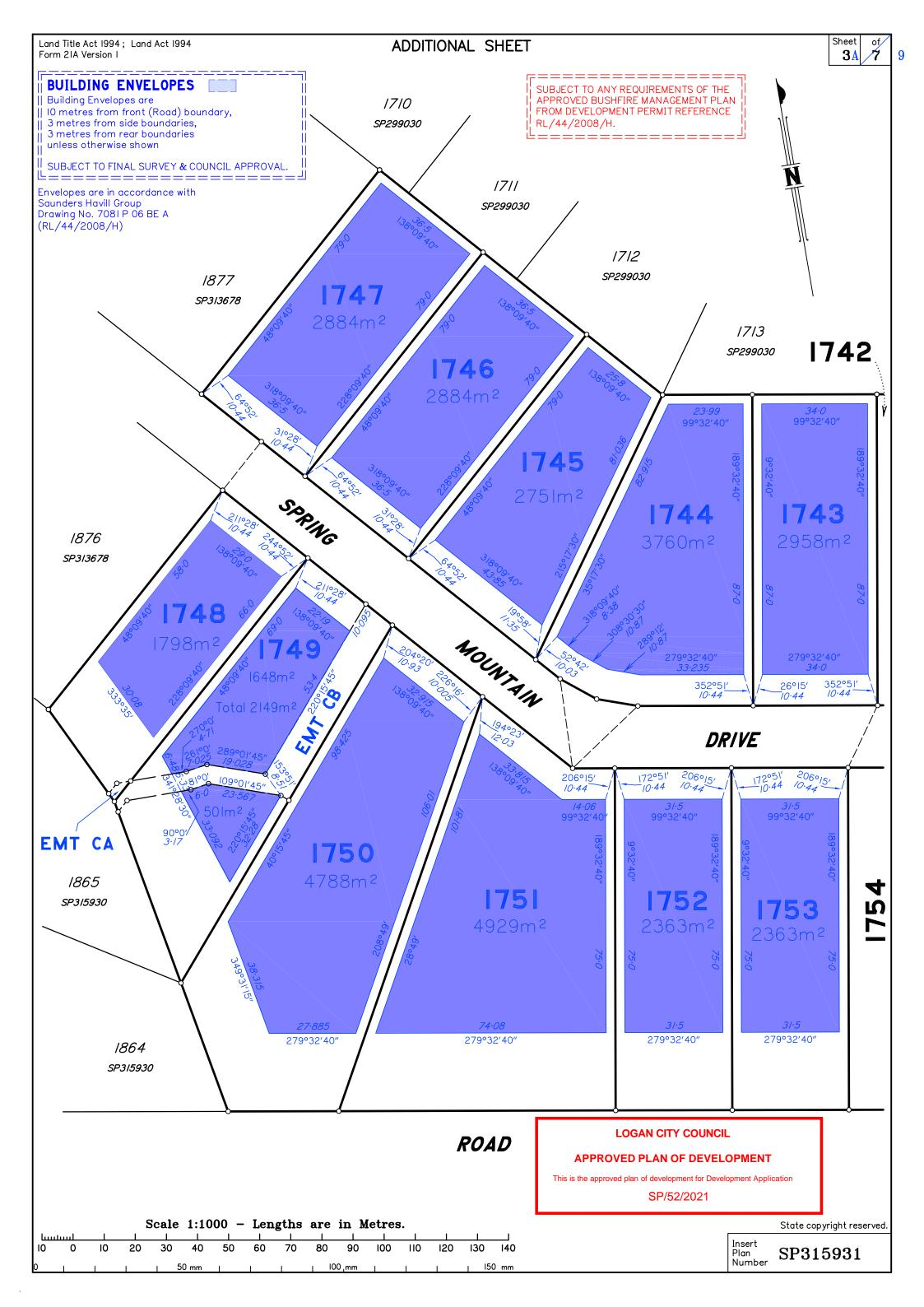
I certify that :

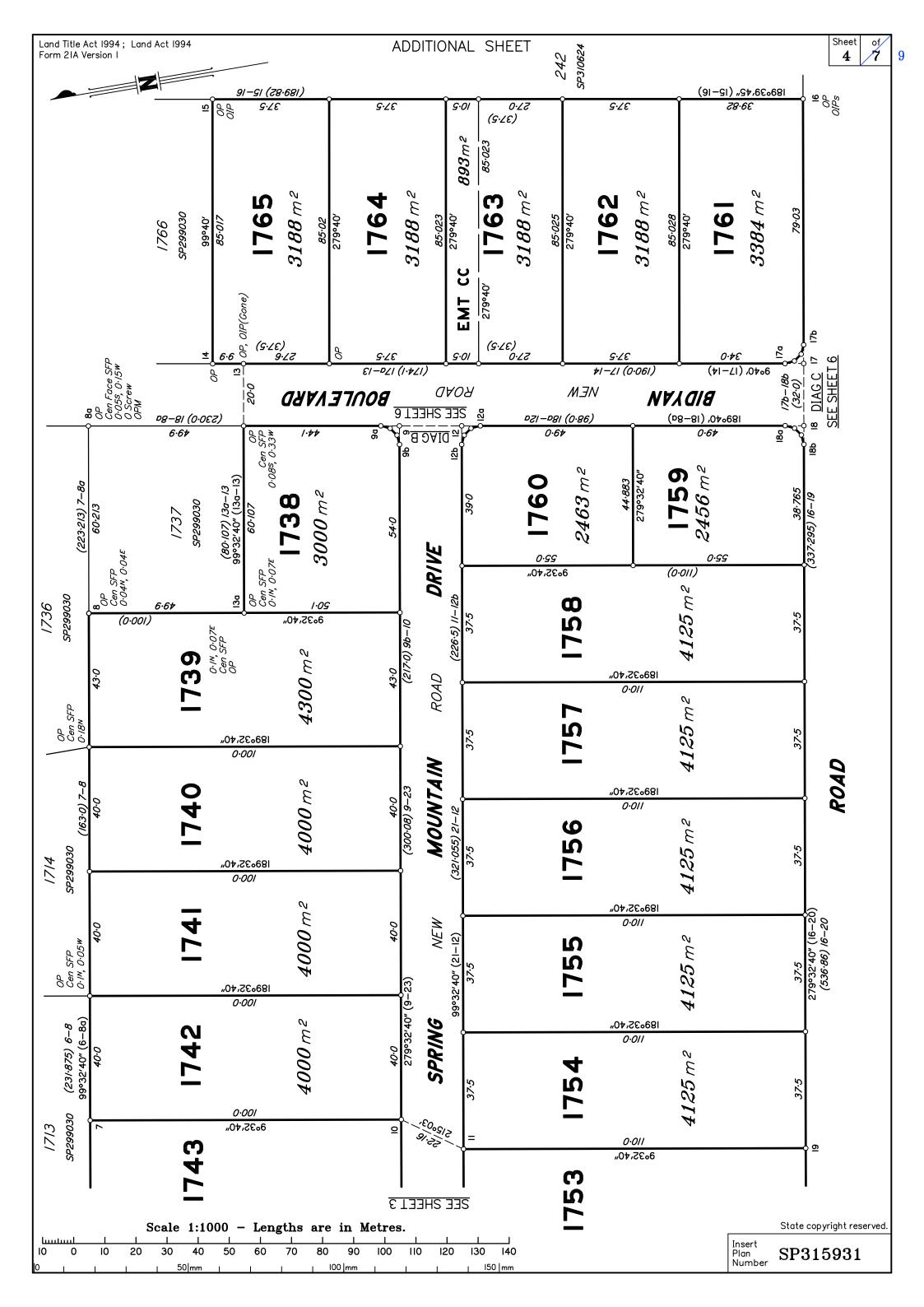
* As far as it is practical to determine, no part of the building shown on this plan encroaches

·

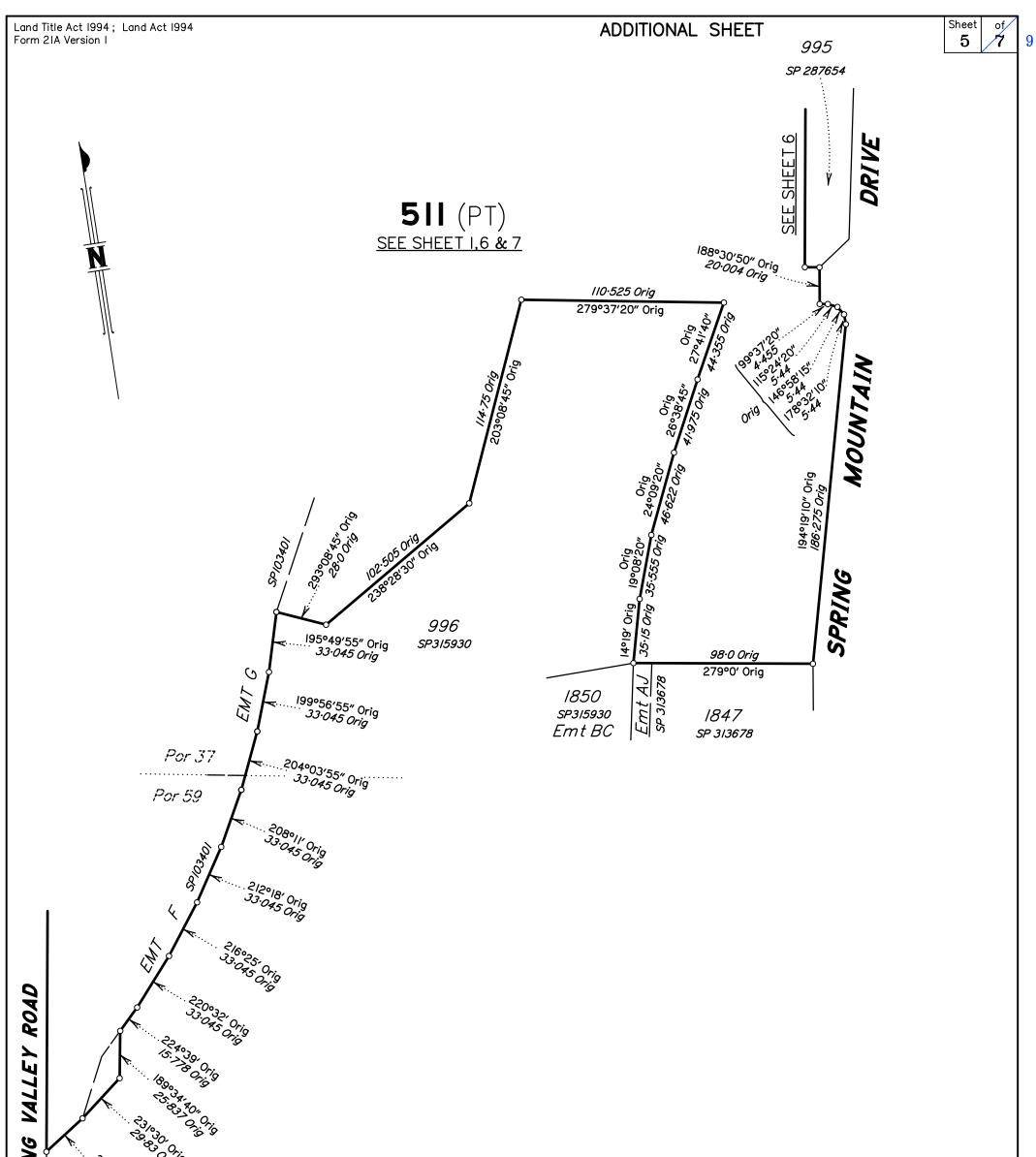
			onto adjoining lots or roo * Part of the building sh encroaches onto adjoinin Cadostral Surveyor/Dire *delete words not required 7. Lodgement Fees	ady iown on this plan ng * lots and road ector * Date	
511 1738–1765	Pors 37 & 59 Por 59		Survey Deposit Lodgement	• \$ \$	
Lots	Orig		New Titles	\$	
2. Orig Grant Allocation :		5. Passed & Endorsed :	Photocopy Postage	\$\$	
3. References : Dept File :		By: Schlencker Surveying (Qld) Pty Ltd Date:	TOTAL	\$	
Local Govt : Surveyor : 15159—87A		Signed : Designation : Cadastral Surveyor	8. Insert Plan Number SP315931		



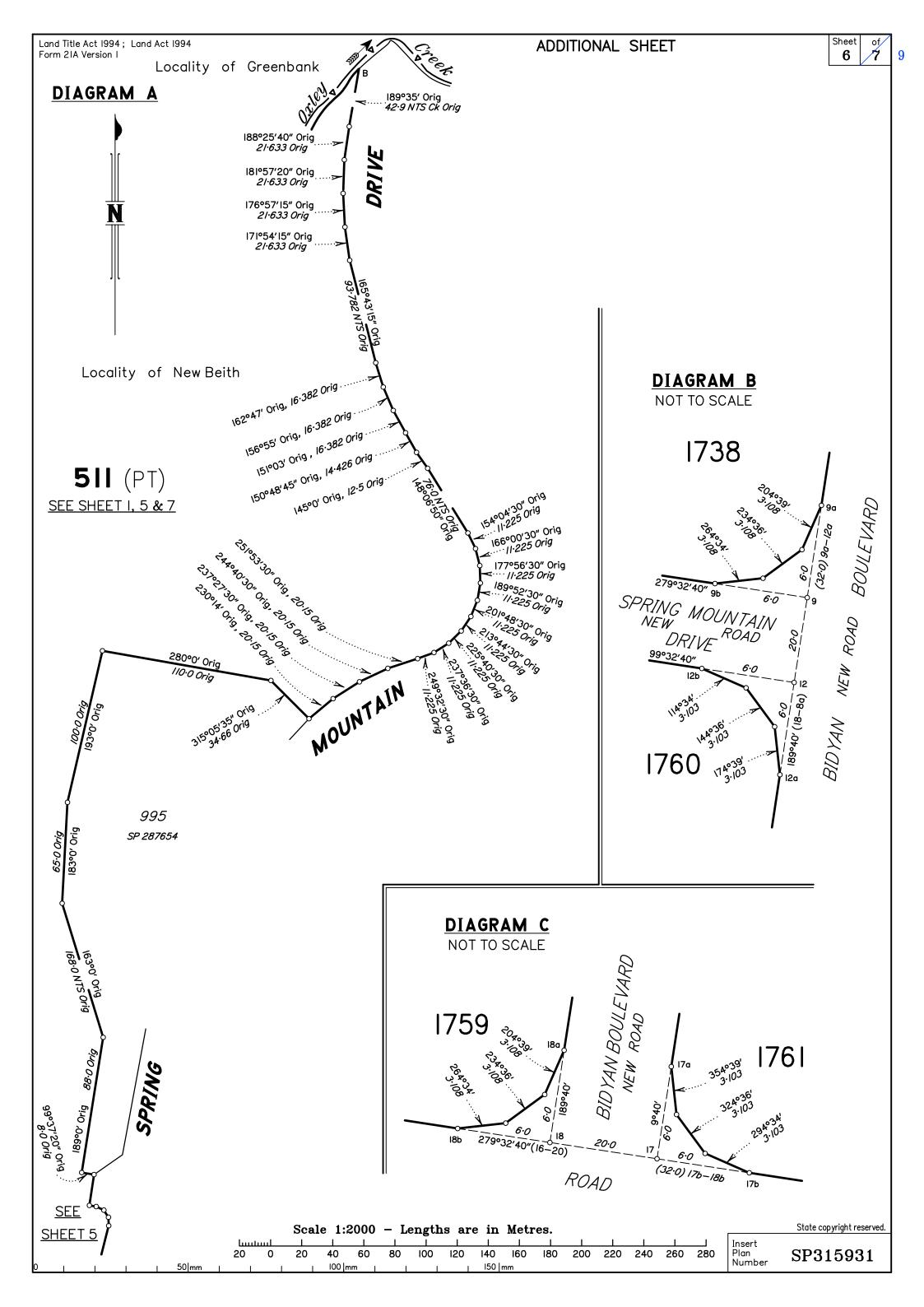


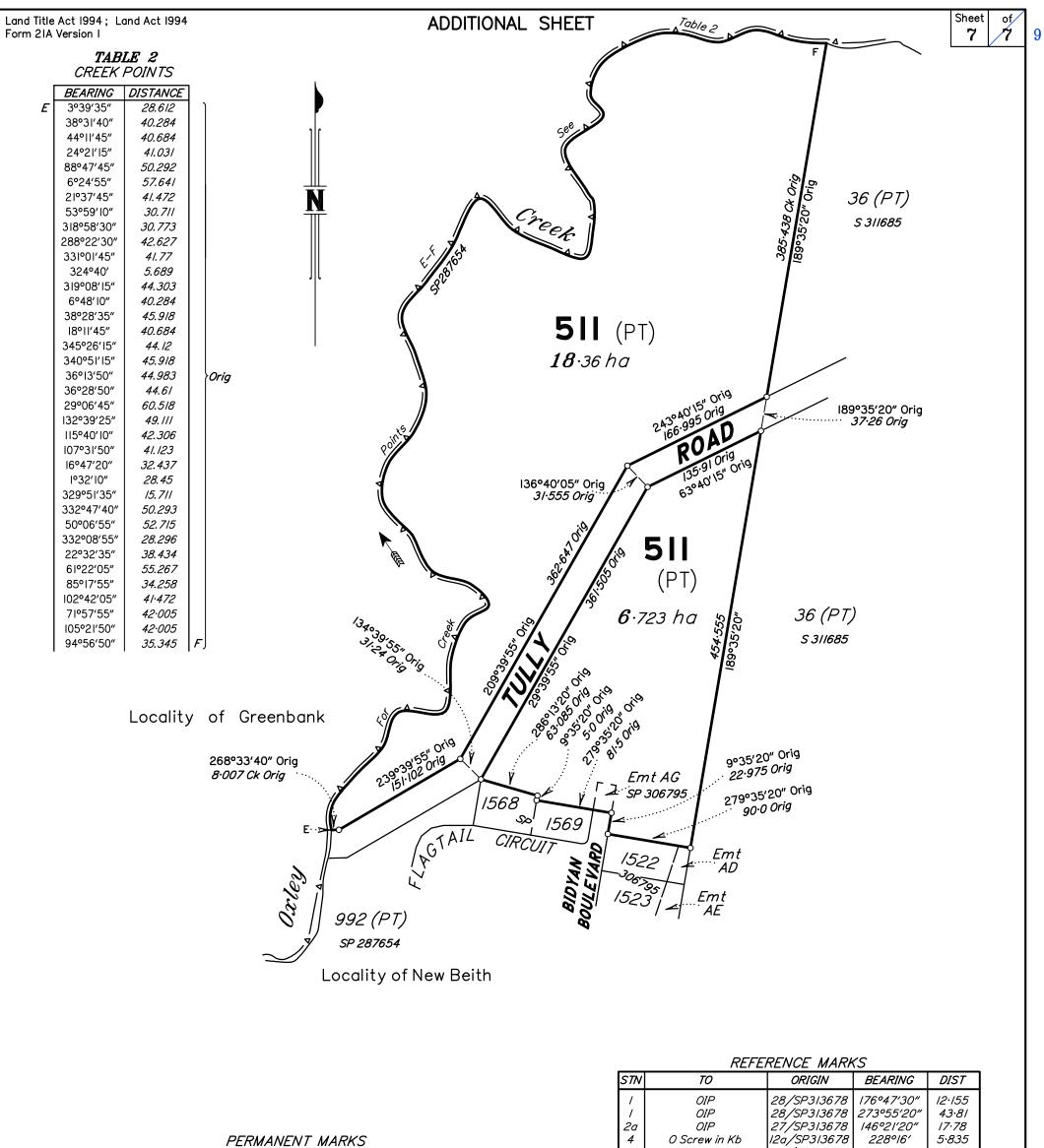






UNIDOS		د م. ر	9,5% 0,1% O(19		0. ???																		
											Seels	1.9	2000	_ T	on at h	in	Votro	_					State copyright rese
0	1	- 1	1	I	50 mm	1	لىسىا 20 ا	0 1	1 20 1	 40 100 mm		80	1000 1 100	– L 120	engths 1 140 150 mm	1 n 80			1 240	1 260] 280	Insert Plan Number	SP31593





					<u></u>				0.00				I
	F	PM	ORIGIN	BEARING	DIST	TYPE		4	OIP OIP	12a/SP313678		8·465	
	8a-0P	MIGREIS	0a/SP 313678	3/º00'45″	40.072	Star Picke	+	6 8a	0 Screw in Kb	26/SP299030 25/SP299030		5·555 5·75	
			27/SP 315930	257°11'20"		Star Picke			Pin	20/3/20000	268°52'	20.93	
		· · · · · · · · · · · · · · · · · · ·						13	OIP (Gone)	19a/SP299030		11.045	
								14	Pin		278°06'	4.973	
								15	OIP	10d/SP299030		47.44	
								16	ORT Hole	5/5312118	30/°35′05″	9.103	
								16	OIP	11/SP299030		17:21	
			M.G.A. COOR	PDINATES	CDA_QA	1		16	OIP	14/SP103401		39.209	
	144.0%					-		16	OIP	11/SP299030		97.56	
	MARK	EASTIN	G NORTI	HING ZOI	VE <i>P.U.</i>	LINEAGE	METHOD	19	Pin		186°26′	1.53	
	OPM 198613	492 531.5				Derived	Auspos	20	OIP	2/SP315930	344°40′30″	4·46	
	OPM 198614	492 060.	484 6 929 6	01.042 5	6 0.023	B Derived	Auspos					i I	
	_										State a	copyright re	served.
	S	cale 1:4	-000 – Ler	ngths are	e in Mo	etres.				.			
ىلىسىيا										In: Plo	sert		ก 1
50	0 50	100 150		50 300	350	400 4	50 500 550				umber SP	P3159	31
0		50 mm			100 mm		150 mm						