

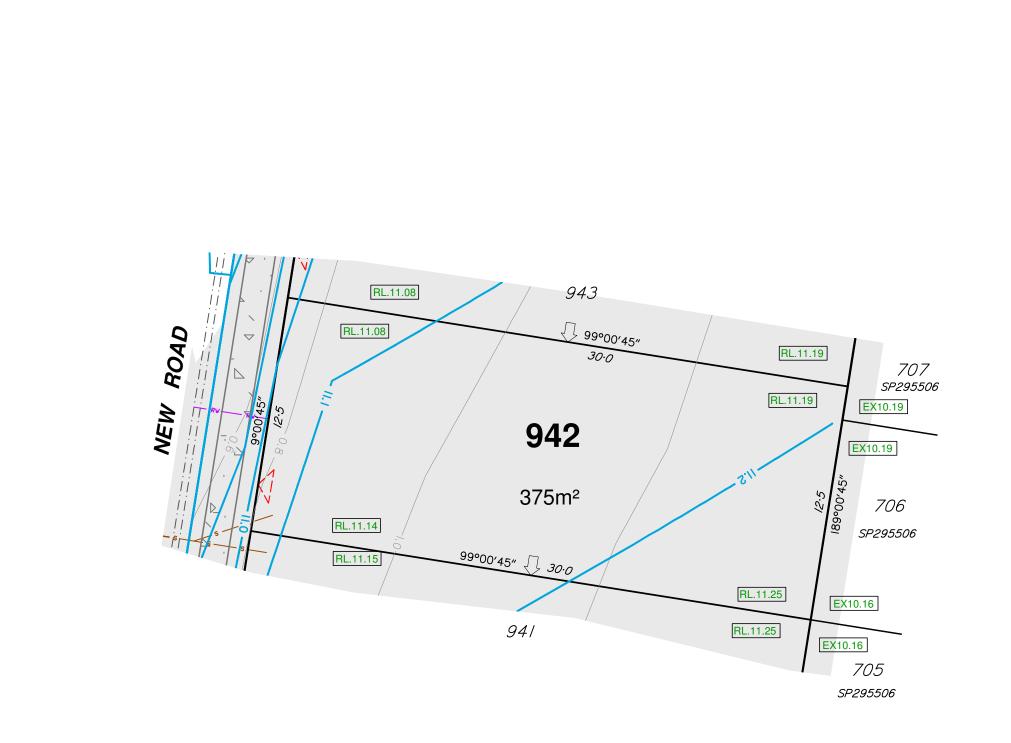
DISCL	OSURE PLAN
	oposed Lot 941
Riverb	oank – Stage 18A
Currently Described / RPD: Locality: Local Authority:	As Part of Lot 1012 on SP300993 Caboolture South Moreton Bay Regional Council
Legend:	
	Finished Surface Contours (0.1m Interval)
I.0	Depth of Fill Contours (0.2m Interval)
	Easement Boundary
<u> </u>	Kerb Line
	Edge of Pad
ss	Sewer/Sewer Manhole
sv svO	Stormwater/Stormwater Manhole
	Stormwater Gully Trap
RV RV	Roofwater/Roofwater Pit
	Area to be Filled
RL57.32	Design Pad Level
	Retaining Wall
RW ARW	Retaining Wall Height Average Retaining Wall Height (Retaining Wall Heights shown on the lowerside of the wall)
~~~~~	Proposed Driveway
$\langle \neg$	Zero Lot Line Boundary
// //	1.8m High Timber Acoustic Fence (Installed by Developer)
Notes:	
<ul> <li>1. This note is an integral part of this plan.</li> <li>2. Finished surface contours, depth of fill contours, retaining wall details and proposed services provided by Calibre on 26-02-2019.</li> <li>3. Location of retaining walls are indicative only. Site</li> </ul>	

conditions will dictate construction limits to the material,

4. This plan has been prepared under the current legislation for the purpose of presales and should not be used for any other purpose. This plan may not contain all services which affect the subject lot and is based on design information only. This plan should not be used for any detailed designs. 5. Compaction of fill to be completed in accordance with AS3798-2007 under Level 1 supervision.

6. This plan has been prepared by Wolter Consulting Group Pty Ltd, Cadastral Surveyor to satisfy Section 11 of the Land Sales Act QLD 1984 (as amended).

RIVERBANK WOLTER consulting group 🖉 Planning 🗗 Urban Design 🌝 Landscape 💭 Environment ٨ Surveying HORIZONTAL MERIDIAN MGA ևսողուղ 2 0 4 LEVEL DATUM AHD. Scale 1:200 @A3 VERSION DATE DRAWN DRAWING NO. 26-06-2019 SB3594-14-941 В



DISCL	OSURE PLAN
	oposed Lot 942
Riverb	oank – Stage 18A
Currently Described / RPD: Locality: Local Authority:	As Part of Lot 1012 on SP300993 Caboolture South Moreton Bay Regional Council
Legend:	
<u> </u>	Finished Surface Contours (0.1m Interval)
I.0	Depth of Fill Contours (0.2m Interval)
	Easement Boundary
<u> </u>	Kerb Line
	Edge of Pad
ss	Sewer/Sewer Manhole
sv svO	Stormwater/Stormwater Manhole
	Stormwater Gully Trap
RV RV	Roofwater/Roofwater Pit
	Area to be Filled
RL57.32	Design Pad Level
	Retaining Wall
RW ARW	Retaining Wall Height Average Retaining Wall Height (Retaining Wall Heights shown on the lowerside of the wall)
~~~~~~~~~~~~~~~~~~~~~~~~~~~~~~~~~~~~~~~	Proposed Driveway
$\langle \neg$	Zero Lot Line Boundary
// //	1.8m High Timber Acoustic Fence (Installed by Developer)
Notes: 1. This note is an integral part of this plan. 2. Finished surface contours, depth of fill contours, retaining wall details and proposed services provided by Calibre on 26-02-2019.	

Location of retaining walls are indicative only. Site conditions will dictate construction limits to the material, location, length & thickness of these walls.
 This plan has been prepared under the current legislation for the purpose of presales and should not be used for any other purpose. This plan may not contain all services which

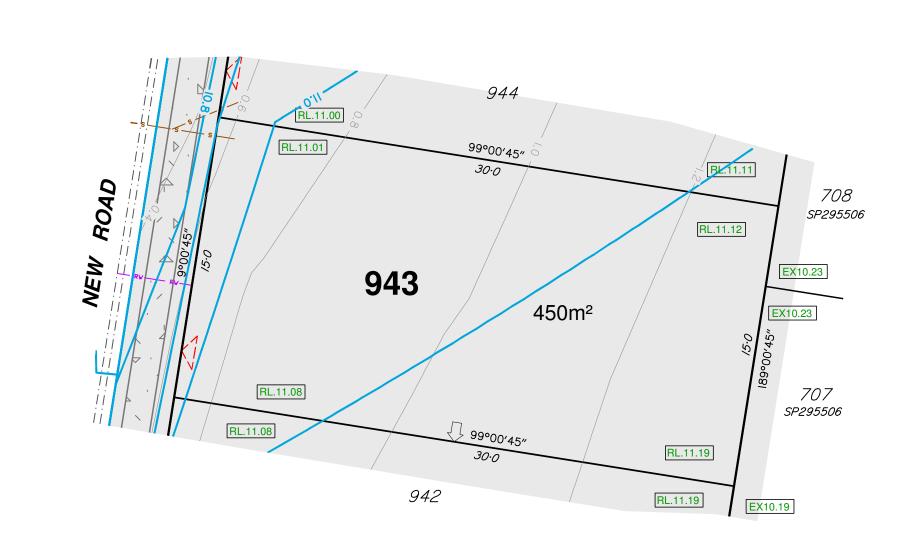
affect the subject lot and is based on design information only. This plan should not be used for any detailed designs. 5. Compaction of fill to be completed in accordance with AS3798-2007 under Level 1 supervision. 6. This plan has been prepared by Wolter Consulting Group Pty

6. This plan has been prepared by Wolter Consulting Group Pty Ltd, Cadastral Surveyor to satisfy Section 11 of the Land Sales Act QLD 1984 (as amended).

RIVERBANK WOLTER Consulting group Planning Urban Design Clandscape Cenvironment Surveying Urban Design Clandscape Cenvironment Surveying HORIZONTAL MERIDIAN MGA LEVEL DATUM AHD. DATE DRAWN DRAWING NO. VERSION

DRAWING NO.	
SB3594-14-942	

В



DISCL	OSURE PLAN
For Pro	oposed Lot 943
Riverb	ank – Stage 18A
Currently Described / RPD: Locality: Local Authority:	As Part of Lot 1012 on SP300993 Caboolture South Moreton Bay Regional Council
Legend:	
	Finished Surface Contours (0.1m Interval)
I.0	Depth of Fill Contours (0.2m Interval)
	Easement Boundary
· · · ·	Kerb Line
	Edge of Pad
ss	Sewer/Sewer Manhole
sv svO	Stormwater/Stormwater Manhole
	Stormwater Gully Trap
RV RV	Roofwater/Roofwater Pit
	Area to be Filled
RL57.32	Design Pad Level
	Retaining Wall
RW ARW	Retaining Wall Height Average Retaining Wall Height (Retaining Wall Heights shown on the lowerside of the wall)
~~~~~~~~~~~~~~~~~~~~~~~~~~~~~~~~~~~~~~~	Proposed Driveway
$\langle \neg$	Zero Lot Line Boundary
// // //	1.8m High Timber Acoustic Fence (Installed by Developer)
2. Finished surface of wall details and prop 26-02-2019.	ntegral part of this plan. contours, depth of fill contours, retaining osed services provided by Calibre on

 Location of retaining walls are indicative only. Site conditions will dictate construction limits to the material, location, length & thickness of these walls.
 This plan has been prepared under the current legislation for the purpose of presales and should not be used for any other purpose. This plan may not contain all services which

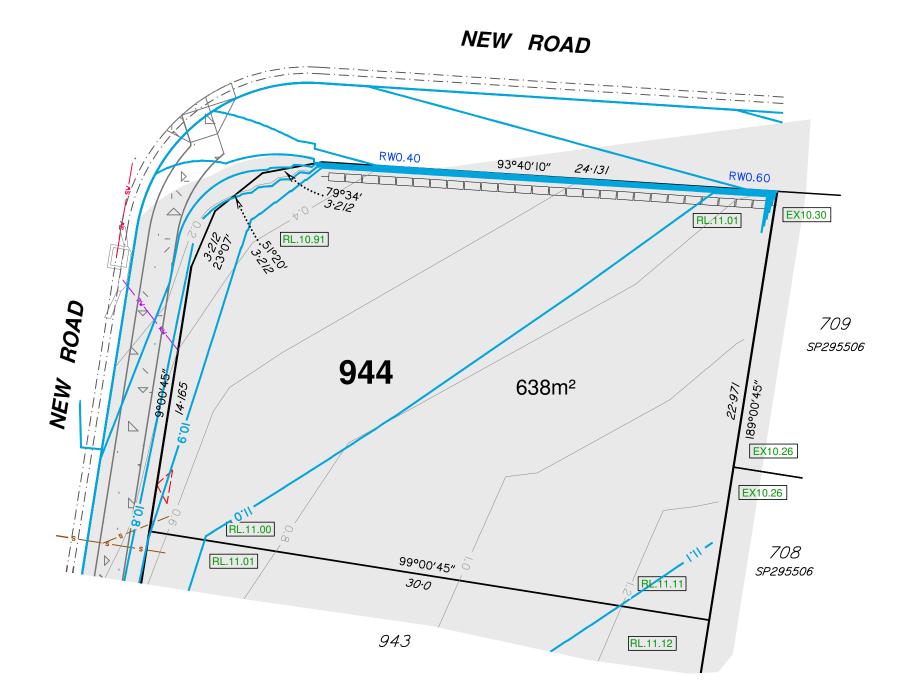
other purpose. This plan may not contain all services which affect the subject lot and is based on design information only. This plan should not be used for any detailed designs. 5. Compaction of fill to be completed in accordance with AS3798-2007 under Level 1 supervision. 6. This plan has been prepared by Wolter Consulting Group Pty

 6. This plan has been prepared by Wolter Consulting Group Pty Ltd, Cadastral Surveyor to satisfy Section 11 of the Land Sales Act QLD 1984 (as amended).

RIVERBANK WOLTER Consulting group Planning Urban Design Clandscape Cenvironment Surveying Urban Design Clandscape Cenvironment Surveying HORIZONTAL MERIDIAN MGA LEVEL DATUM AHD. DATE DRAWN DRAWING NO. VERSION

SB3594-14-943

В



DISCL	OSURE PLAN
For Pro	oposed Lot 944
Riverb	ank – Stage 18A
Currently Described / RPD: Locality: Local Authority:	As Part of Lot 1012 on SP300993 Caboolture South Moreton Bay Regional Council
Legend:	
	Finished Surface Contours (0.1m Interval)
I.0	Depth of Fill Contours (0.2m Interval)
	Easement Boundary
· · · ·	Kerb Line
	Edge of Pad
ss	Sewer/Sewer Manhole
sv svO	Stormwater/Stormwater Manhole
	Stormwater Gully Trap
RV RV	Roofwater/Roofwater Pit
	Area to be Filled
RL57.32	Design Pad Level
	Retaining Wall
RW ARW	Retaining Wall Height Average Retaining Wall Height (Retaining Wall Heights shown on the lowerside of the wall)
~~~~~~~~~~~~~~~~~~~~~~~~~~~~~~~~~~~~~~~	Proposed Driveway
$\langle \neg$	Zero Lot Line Boundary
// // //	1.8m High Timber Acoustic Fence (Installed by Developer)
2. Finished surface of wall details and prop 26-02-2019.	ntegral part of this plan. contours, depth of fill contours, retaining osed services provided by Calibre on

 Location of retaining walls are indicative only. Site conditions will dictate construction limits to the material, location, length & thickness of these walls.
 This plan has been prepared under the current legislation for the purpose of presales and should not be used for any

other purpose. This plan may not contain all services which affect the subject lot and is based on design information only. This plan should not be used for any detailed designs. 5. Compaction of fill to be completed in accordance with AS3798-2007 under Level 1 supervision. 6. This plan been prepared by Wolter Consulting Group Pty

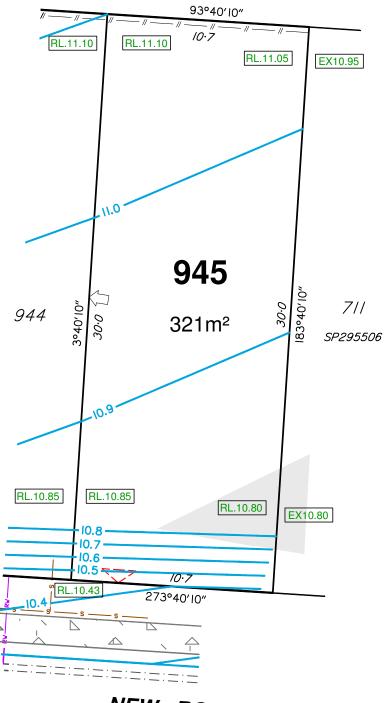
 6. This plan has been prepared by Wolter Consulting Group Pty Ltd, Cadastral Surveyor to satisfy Section 11 of the Land Sales Act QLD 1984 (as amended).

# RIVERBANK WOLTER Consulting group Planning Urban Design Clandscape Cenvironment Surveying HORIZONTAL MERIDIAN MGA LEVEL DATUM AHD. DATE DRAWN DRAWING NO. VERSION

SB3594-14-944

В







DISCL	OSURE PLAN
For Pro	oposed Lot 945
Riverb	oank – Stage 18A
Currently Described / RPD: Locality: Local Authority:	As Part of Lot 1012 on SP300993 Caboolture South Moreton Bay Regional Council
Legend:	
	Finished Surface Contours (0.1m Interval)
I.0	Depth of Fill Contours (0.2m Interval)
	Easement Boundary
· · · ·	Kerb Line
	Edge of Pad
ss	Sewer/Sewer Manhole
sv	Stormwater/Stormwater Manhole
	Stormwater Gully Trap
RV RV	Roofwater/Roofwater Pit
	Area to be Filled
RL57.32	Design Pad Level
	Retaining Wall
RW ARW	Retaining Wall Height Average Retaining Wall Height (Retaining Wall Heights shown on the lowerside of the wall)
~~~~~~~~~~~~~~~~~~~~~~~~~~~~~~~~~~~~~~~	Proposed Driveway
$\langle \neg$	Zero Lot Line Boundary
// //	1.8m High Timber Acoustic Fence (Installed by Developer)
Notes: 1. This note is an integral part of this plan. 2. Finished surface contours, depth of fill contours, retaining wall details and proposed services provided by Calibre on 26-02-2019.	

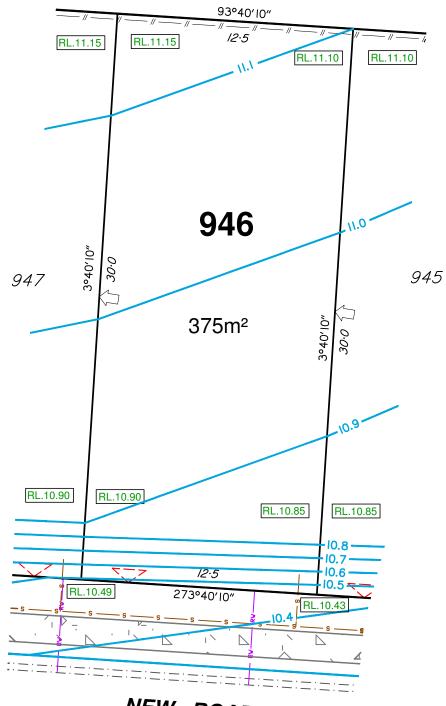
 Location of retaining walls are indicative only. Site conditions will dictate construction limits to the material, location, length & thickness of these walls.
 This plan has been prepared under the current legislation for the purpose of presales and should not be used for any

other purpose. This plan may not contain all services which affect the subject lot and is based on design information only. This plan should not be used for any detailed designs. 5. Compaction of fill to be completed in accordance with AS3798-2007 under Level 1 supervision. 6. This plan has been prepared by Wolter Consulting Group Pty

6. This plan has been prepared by Wolter Consulting Group Pty Ltd, Cadastral Surveyor to satisfy Section 11 of the Land Sales Act QLD 1984 (as amended).

RIVERBANK WOLTER consulting group 🖉 Planning 🗗 Urban Design 🌝 Landscape 💭 Environment ٨ Surveying HORIZONTAL MERIDIAN MGA ևսողուղ 2 0 LEVEL DATUM AHD. Scale 1:200 @A3 DATE DRAWN DRAWING NO. VERSION 26-06-2019 SB3594-14-945 В





NEW ROAD

DISCL	OSURE PLAN
For Pre	oposed Lot 946
Riverb	oank – Stage 18A
Currently Described / RPD: Locality: Local Authority:	As Part of Lot 1012 on SP300993 Caboolture South Moreton Bay Regional Council
Legend:	
	Finished Surface Contours (0.1m Interval)
I.0	Depth of Fill Contours (0.2m Interval)
	Easement Boundary
· · · · ·	Kerb Line
	Edge of Pad
ss	Sewer/Sewer Manhole
sv	Stormwater/Stormwater Manhole
	Stormwater Gully Trap
RV RV	Roofwater/Roofwater Pit
	Area to be Filled
RL57.32	Design Pad Level
	Retaining Wall
RW ARW	Retaining Wall Height Average Retaining Wall Height (Retaining Wall Heights shown on the lowerside of the wall)
~~~~~~~~~~~~~~~~~~~~~~~~~~~~~~~~~~~~~~~	Proposed Driveway
$\langle \neg$	Zero Lot Line Boundary
// //	1.8m High Timber Acoustic Fence (Installed by Developer)
Notes: 1. This note is an integral part of this plan. 2. Finished surface contours, depth of fill contours, retaining wall details and proposed services provided by Calibre on 26-02-2019.	

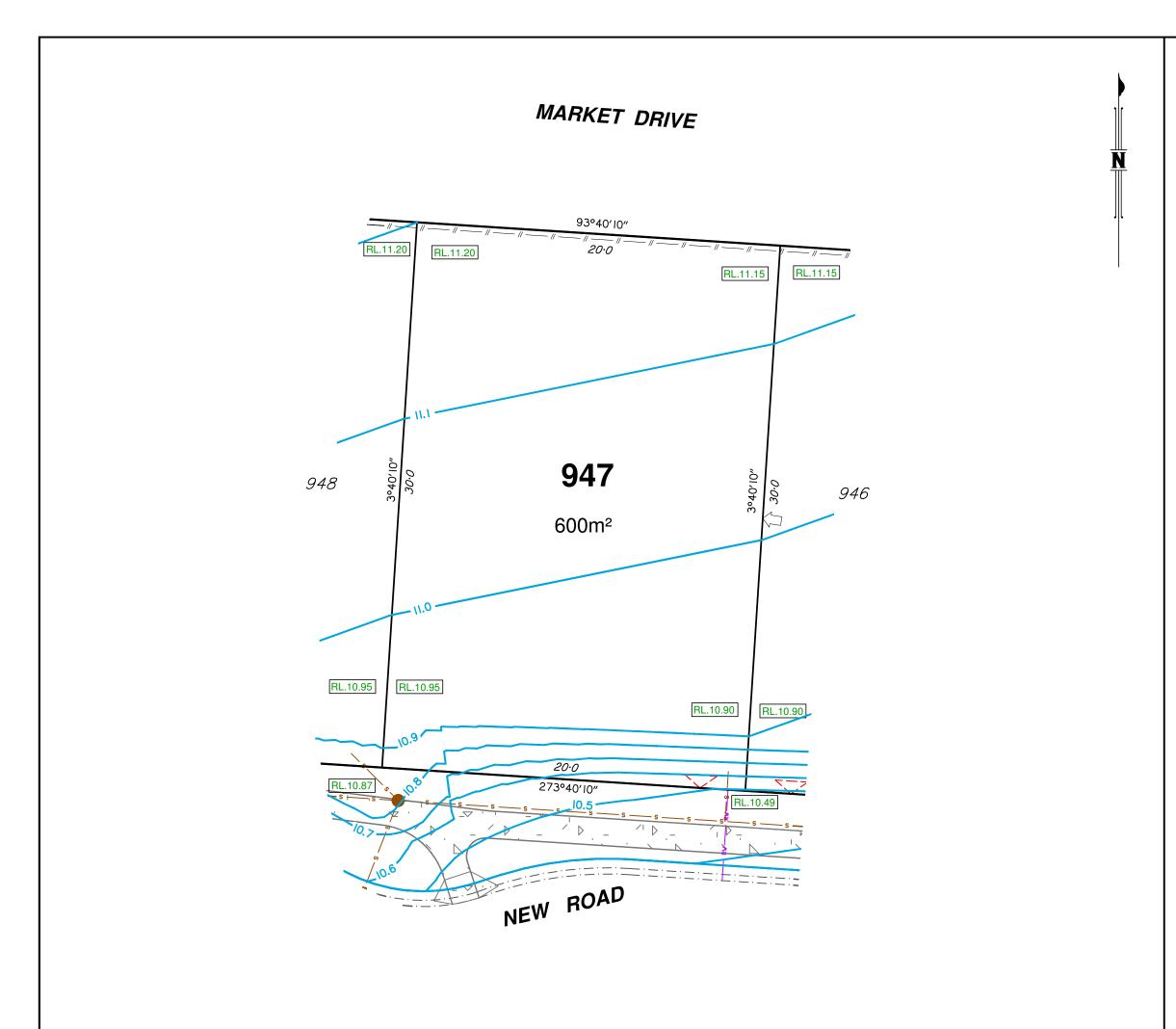
N

 Location of retaining walls are indicative only. Site conditions will dictate construction limits to the material, location, length & thickness of these walls.
 This plan has been prepared under the current legislation for the purpose of presales and should not be used for any

other purpose. This plan may not contain all services which affect the subject lot and is based on design information only. This plan should not be used for any detailed designs. 5. Compaction of fill to be completed in accordance with AS3798-2007 under Level 1 supervision. 6. This plan has been prepared by Wolter Consulting Group Pty

6. This plan has been prepared by Wolter Consulting Group Pty Ltd, Cadastral Surveyor to satisfy Section 11 of the Land Sales Act QLD 1984 (as amended).

RIVERBANK WOLTER consulting group 🖉 Planning 🗗 Urban Design 🌝 Landscape 💭 Environment ٨ Surveying HORIZONTAL MERIDIAN MGA ևսողուղ 2 0 4 LEVEL DATUM AHD. Scale 1:200 @A3 DATE DRAWN DRAWING NO. VERSION 26-06-2019 SB3594-14-946 В



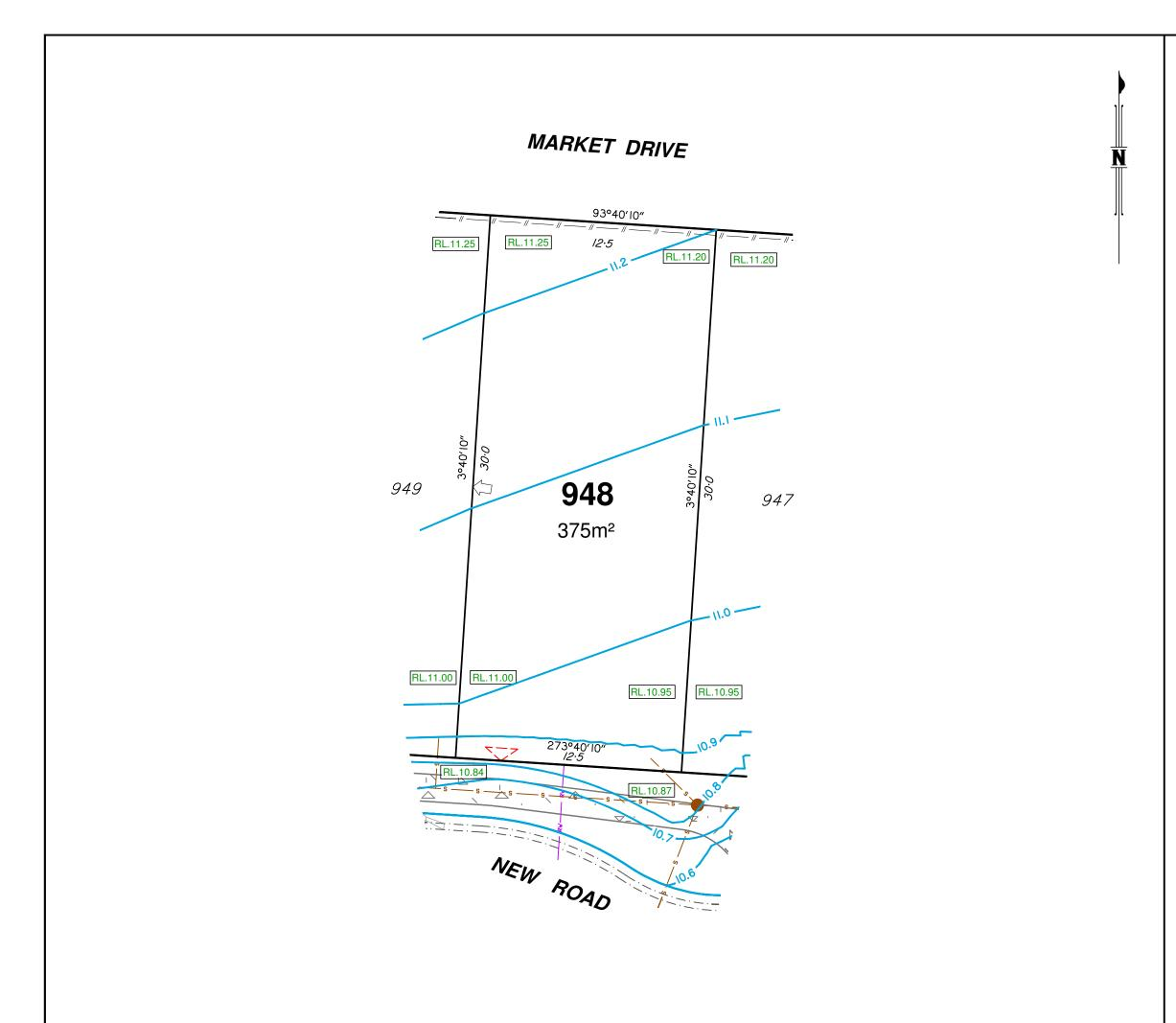
DISCL	OSURE PLAN
	oposed Lot 947
Riverb	oank – Stage 18A
Currently Described / RPD: Locality: Local Authority:	As Part of Lot 1012 on SP300993 Caboolture South Moreton Bay Regional Council
Legend:	
	Finished Surface Contours (0.1m Interval)
I.0	Depth of Fill Contours (0.2m Interval)
	Easement Boundary
· · · ·	Kerb Line
	Edge of Pad
s	Sewer/Sewer Manhole
sv sv	Stormwater/Stormwater Manhole
	Stormwater Gully Trap
RV RV	Roofwater/Roofwater Pit
	Area to be Filled
RL57.32	Design Pad Level
	Retaining Wall
RW ARW	Retaining Wall Height Average Retaining Wall Height (Retaining Wall Heights shown on the lowerside of the wall)
~~~~~	Proposed Driveway
$\langle \neg$	Zero Lot Line Boundary
// // //	1.8m High Timber Acoustic Fence (Installed by Developer)
Notes: 1. This note is an integral part of this plan. 2. Finished surface contours, depth of fill contours, retaining wall details and proposed services provided by Calibre on 26-02-2019. 3. Location of retaining walls are indicative only. Site	

Cocation of retaining wais are indicative only. Site conditions will dictate construction limits to the material, location, length & thickness of these walls.
 This plan has been prepared under the current legislation

4. This plan has been prepared under the current registation for the purpose of presales and should not be used for any other purpose. This plan may not contain all services which affect the subject lot and is based on design information only. This plan should not be used for any detailed designs. 5. Compaction of fill to be completed in accordance with AS3798-2007 under Level 1 supervision.

6. This plan has been prepared by Wolter Consulting Group Pty Ltd, Cadastral Surveyor to satisfy Section 11 of the Land Sales Act QLD 1984 (as amended).

RIVERBANK WOLTER consulting group 🖉 Planning 🗗 Urban Design 🌝 Landscape 💭 Environment ٨ Surveying HORIZONTAL MERIDIAN MGA ևսողուղ 2 0 LEVEL DATUM AHD. Scale 1:200 @A3 DATE DRAWN DRAWING NO. VERSION 11-11-2019 SB3594-14-947 С



DISCL	OSURE PLAN
For Pro	oposed Lot 948
	ank – Stage 18A
Currently Described / RPD: Locality: Local Authority:	As Part of Lot 1012 on SP300993 Caboolture South Moreton Bay Regional Council
Legend:	
	Finished Surface Contours (0.1m Interval)
I.0	Depth of Fill Contours (0.2m Interval)
	Easement Boundary
	Kerb Line
	Edge of Pad
ss	Sewer/Sewer Manhole
sv svO	Stormwater/Stormwater Manhole
	Stormwater Gully Trap
RV RV	Roofwater/Roofwater Pit
	Area to be Filled
RL57.32	Design Pad Level
	Retaining Wall
RW ARW	Retaining Wall Height Average Retaining Wall Height (Retaining Wall Heights shown on the lowerside of the wall)
~~~~~~~~~~~~~~~~~~~~~~~~~~~~~~~~~~~~~~~	Proposed Driveway
$\langle \neg$	Zero Lot Line Boundary
// // //	1.8m High Timber Acoustic Fence (Installed by Developer)
2. Finished surface of wall details and prop 26-02-2019.	ntegral part of this plan. contours, depth of fill contours, retaining osed services provided by Calibre on

 Location of retaining walls are indicative only. Site conditions will dictate construction limits to the material, location, length & thickness of these walls.
 This plan has been prepared under the current legislation for the purpose of presales and should not be used for any

other purpose of plesales and should not be used for any other purpose. This plan may not contain all services which affect the subject lot and is based on design information only. This plan should not be used for any detailed designs. 5. Compaction of fill to be completed in accordance with AS3798-2007 under Level 1 supervision.

6. This plan has been prepared by Wolter Consulting Group Pty Ltd, Cadastral Surveyor to satisfy Section 11 of the Land Sales Act QLD 1984 (as amended).

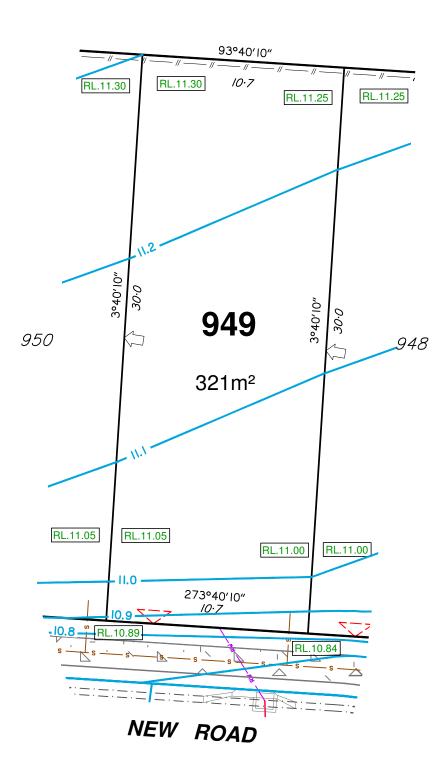
RIVERBANK WOLTER Consulting group Planning Urban Design Clandscape Cenvironment Surveying HORIZONTAL MERIDIAN MGA LEVEL DATUM AHD. DATE DRAWN DRAWING NO. VERSION

SB3594-14-948

С

11-11-2019





DISCL	OSURE PLAN
For Pro	oposed Lot 949
Riverb	oank – Stage 18A
Currently Described / RPD: Locality: Local Authority:	As Part of Lot 1012 on SP300993 Caboolture South Moreton Bay Regional Council
Legend:	
	Finished Surface Contours (0.1m Interval)
I.0	Depth of Fill Contours (0.2m Interval)
	Easement Boundary
· · · ·	Kerb Line
	Edge of Pad
ss	Sewer/Sewer Manhole
sv	Stormwater/Stormwater Manhole
	Stormwater Gully Trap
RV RV	Roofwater/Roofwater Pit
	Area to be Filled
RL57.32	Design Pad Level
	Retaining Wall
RW ARW	Retaining Wall Height Average Retaining Wall Height (Retaining Wall Heights shown on the lowerside of the wall)
~~~~~~~~~~~~~~~~~~~~~~~~~~~~~~~~~~~~~~~	Proposed Driveway
$\langle \neg$	Zero Lot Line Boundary
// //	1.8m High Timber Acoustic Fence (Installed by Developer)
Notes: 1. This note is an integral part of this plan. 2. Finished surface contours, depth of fill contours, retaining wall details and proposed services provided by Calibre on 26-02-2019.	

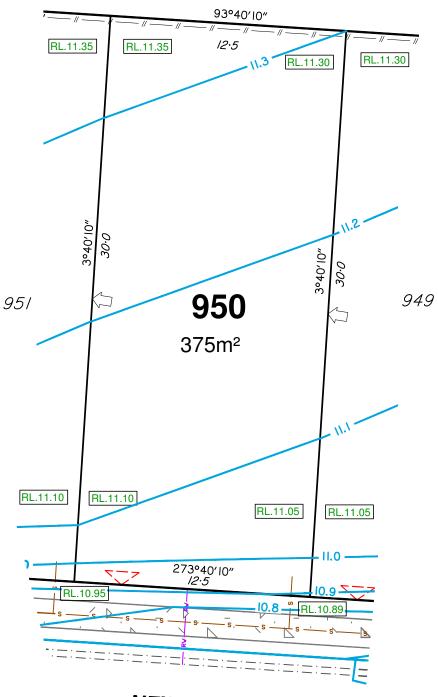
 Location of retaining walls are indicative only. Site conditions will dictate construction limits to the material, location, length & thickness of these walls.
 This plan has been prepared under the current legislation for the purpose of presales and should not be used for any

other purpose. This plan may not contain all services which affect the subject lot and is based on design information only. This plan should not be used for any detailed designs. 5. Compaction of fill to be completed in accordance with AS3798-2007 under Level 1 supervision. 6. This plan has been prepared by Wolter Consulting Group Pty

6. This plan has been prepared by Wolter Consulting Group Pty Ltd, Cadastral Surveyor to satisfy Section 11 of the Land Sales Act QLD 1984 (as amended).

RIVERBANK WOLTER consulting group 🖉 Planning 🗗 Urban Design 🌝 Landscape 💭 Environment ٨ Surveying HORIZONTAL MERIDIAN MGA ևսողուղ 2 0 LEVEL DATUM AHD. Scale 1:200 @A3 DATE DRAWN DRAWING NO. VERSION 26-06-2019 SB3594-14-949 В

# MARKET DRIVE



NEW ROAD

DISCL	OSURE PLAN
For Pro	oposed Lot 950
Riverb	oank – Stage 18A
Currently Described / RPD: Locality: Local Authority:	As Part of Lot 1012 on SP300993 Caboolture South Moreton Bay Regional Council
Legend:	
	Finished Surface Contours (0.1m Interval)
I.0	Depth of Fill Contours (0.2m Interval)
	Easement Boundary
· · · ·	Kerb Line
	Edge of Pad
ss	Sewer/Sewer Manhole
sv svO	Stormwater/Stormwater Manhole
	Stormwater Gully Trap
RV RV	Roofwater/Roofwater Pit
	Area to be Filled
RL57.32	Design Pad Level
	Retaining Wall
RW ARW	Retaining Wall Height Average Retaining Wall Height (Retaining Wall Heights shown on the lowerside of the wall)
~~~~	Proposed Driveway
$\langle \neg$	Zero Lot Line Boundary
// //	1.8m High Timber Acoustic Fence (Installed by Developer)
Notes:	
<ol> <li>This note is an integral part of this plan.</li> <li>Finished surface contours, depth of fill contours, retaining wall details and proposed services provided by Calibre on 26-02-2019.</li> </ol>	

N

Location of retaining walls are indicative only. Site conditions will dictate construction limits to the material, location, length & thickness of these walls.
 This plan has been prepared under the current legislation for the purpose of presales and should not be used for any other purpose. This plan may not contain all services which

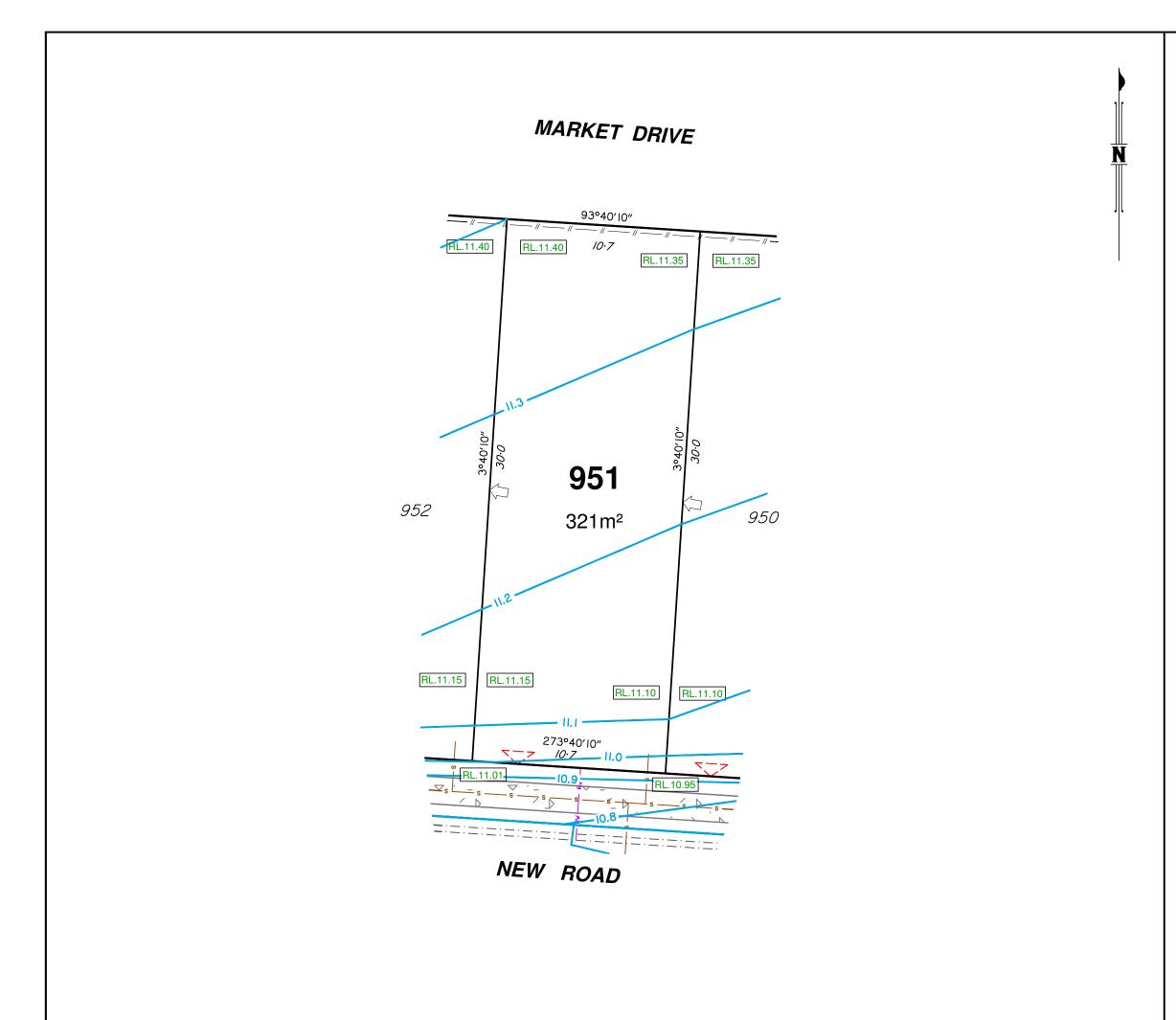
affect the subject lot and is based on design information only. This plan should not be used for any detailed designs. 5. Compaction of fill to be completed in accordance with AS3798-2007 under Level 1 supervision. 6. This plan has been prepared by Wolter Consulting Group Pty the Cadetral Supervision satisfy Section 11 of the Land Salor

6. This plan has been prepared by Wolter Consulting Group Pty Ltd, Cadastral Surveyor to satisfy Section 11 of the Land Sales Act QLD 1984 (as amended).

RIVERBANK WOLTER Consulting group Planning Urban Design Clandscape Cenvironment Surveying HORIZONTAL MERIDIAN MGA LEVEL DATUM AHD. DATE DRAWN DRAWING NO. VERSION

SB3594-14-950

В



DISCL	OSURE PLAN
For Pro	oposed Lot 951
Riverb	ank – Stage 18A
Currently Described / RPD: Locality: Local Authority:	As Part of Lot 1012 on SP300993 Caboolture South Moreton Bay Regional Council
Legend:	
	Finished Surface Contours (0.1m Interval)
I.0	Depth of Fill Contours (0.2m Interval)
	Easement Boundary
	Kerb Line
	Edge of Pad
ss	Sewer/Sewer Manhole
sv svO	Stormwater/Stormwater Manhole
	Stormwater Gully Trap
RV RV	Roofwater/Roofwater Pit
	Area to be Filled
RL57.32	Design Pad Level
	Retaining Wall
RW ARW	Retaining Wall Height Average Retaining Wall Height (Retaining Wall Heights shown on the lowerside of the wall)
~~~~~	Proposed Driveway
$\langle \neg$	Zero Lot Line Boundary
// //	1.8m High Timber Acoustic Fence (Installed by Developer)
Notes: 1. This note is an integral part of this plan. 2. Finished surface contours, depth of fill contours, retaining wall details and proposed services provided by Calibre on 26-02-2019. 3. Location of retaining walls are indicative only. Site	

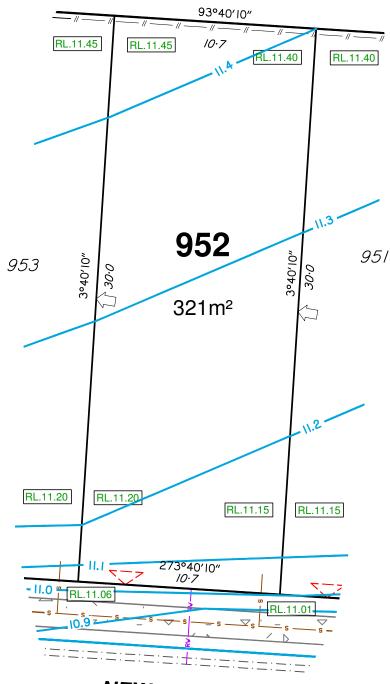
 Location of retaining walls are indicative only. Site conditions will dictate construction limits to the material, location length & thickness of these walls

Iocation, length & thickness of these walls.
This plan has been prepared under the current legislation for the purpose of presales and should not be used for any other purpose. This plan may not contain all services which affect the subject lot and is based on design information only. This plan should not be used for any detailed designs.
Compaction of fill to be completed in accordance with AS3798-2007 under Level 1 supervision.

6. This plan has been prepared by Wolter Consulting Group Pty Ltd, Cadastral Surveyor to satisfy Section 11 of the Land Sales Act QLD 1984 (as amended).

RIVERBANK WOLTER consulting group 🖉 Planning 🗗 Urban Design 🌝 Landscape 💭 Environment ٨ Surveying HORIZONTAL MERIDIAN MGA ևսողուղ 2 0 LEVEL DATUM AHD. Scale 1:200 @A3 DATE DRAWN DRAWING NO. VERSION 26-06-2019 SB3594-14-951 В







DISCL	OSURE PLAN
	oposed Lot 952
Riverb	oank – Stage 18A
Currently Described / RPD: Locality: Local Authority:	As Part of Lot 1012 on SP300993 Caboolture South Moreton Bay Regional Council
Legend:	
	Finished Surface Contours (0.1m Interval)
I.0	Depth of Fill Contours (0.2m Interval)
	Easement Boundary
<u> </u>	Kerb Line
	Edge of Pad
ss	Sewer/Sewer Manhole
sv	Stormwater/Stormwater Manhole
	Stormwater Gully Trap
RV RV	Roofwater/Roofwater Pit
	Area to be Filled
RL57.32	Design Pad Level
	Retaining Wall
RW ARW	Retaining Wall Height Average Retaining Wall Height (Retaining Wall Heights shown on the lowerside of the wall)
~~~~~	Proposed Driveway
$\langle \neg$	Zero Lot Line Boundary
// //	1.8m High Timber Acoustic Fence (Installed by Developer)
Notes:	
<ol> <li>This note is an integral part of this plan.</li> <li>Finished surface contours, depth of fill contours, retaining wall details and proposed services provided by Calibre on 26-02-2019.</li> </ol>	

3. Location of retaining walls are indicative only. Site conditions will dictate construction limits to the material, location, length & thickness of these walls. 4. This plan has been prepared under the current legislation for the purpose of presales and should not be used for any other purpose. This plan may not contain all services which

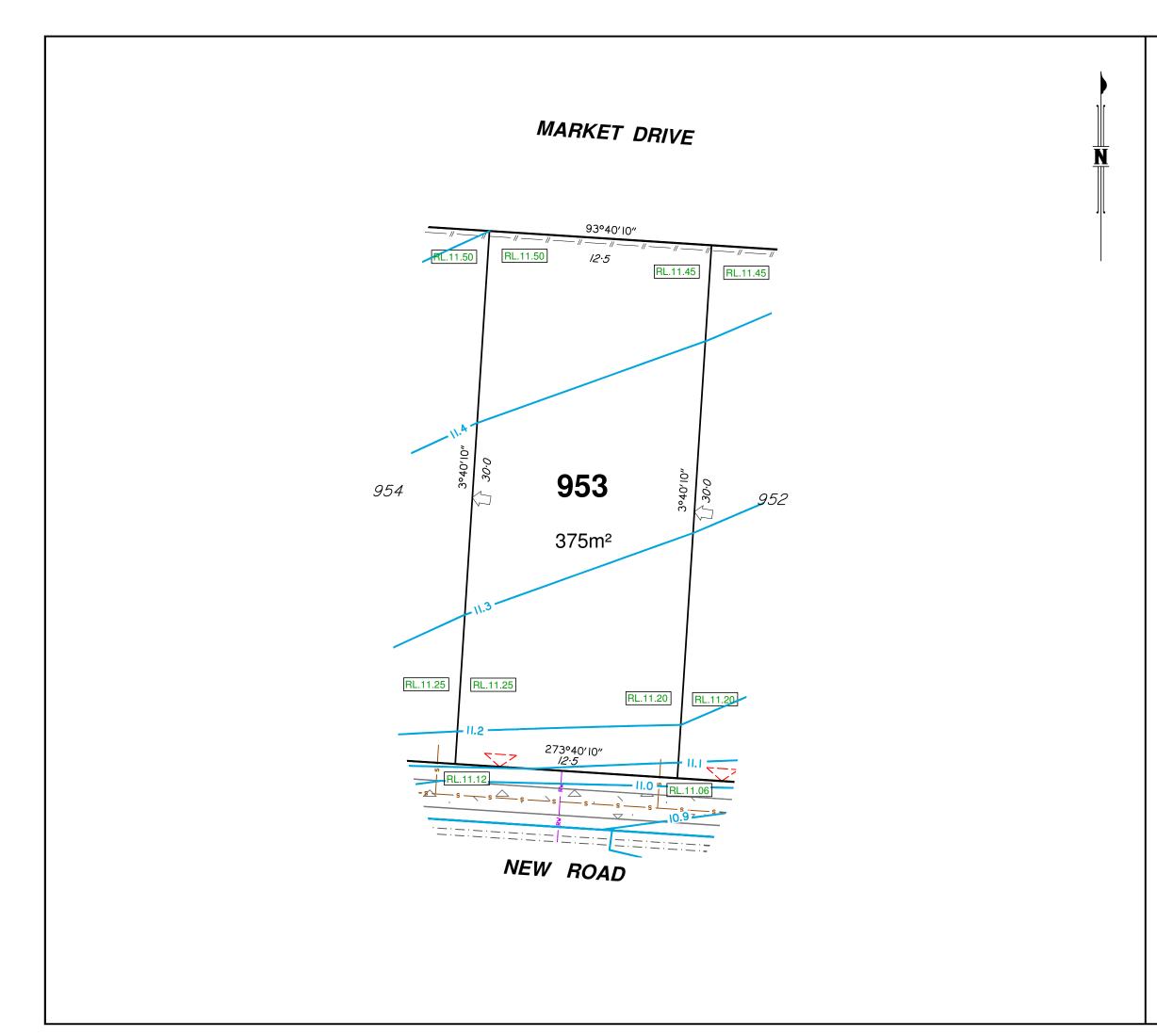
affect the subject lot and is based on design information only. This plan should not be used for any detailed designs. 5. Compaction of fill to be completed in accordance with AS3798-2007 under Level 1 supervision. 6. This plan has been prepared by Wolter Consulting Group Pty Ltd, Cadastral Surveyor to satisfy Section 11 of the Land Sales

Act QLD 1984 (as amended).

RIVERBANK WOLTER consulting group 🖉 Planning 🗗 Urban Design 🌝 Landscape 💭 Environment ٨ Surveying HORIZONTAL MERIDIAN MGA ևսողուղ 2 4 0 LEVEL DATUM AHD. Scale 1:200 @A3 DATE DRAWN VERSION

DRAWING NO.	
SB3594-14-952	

В



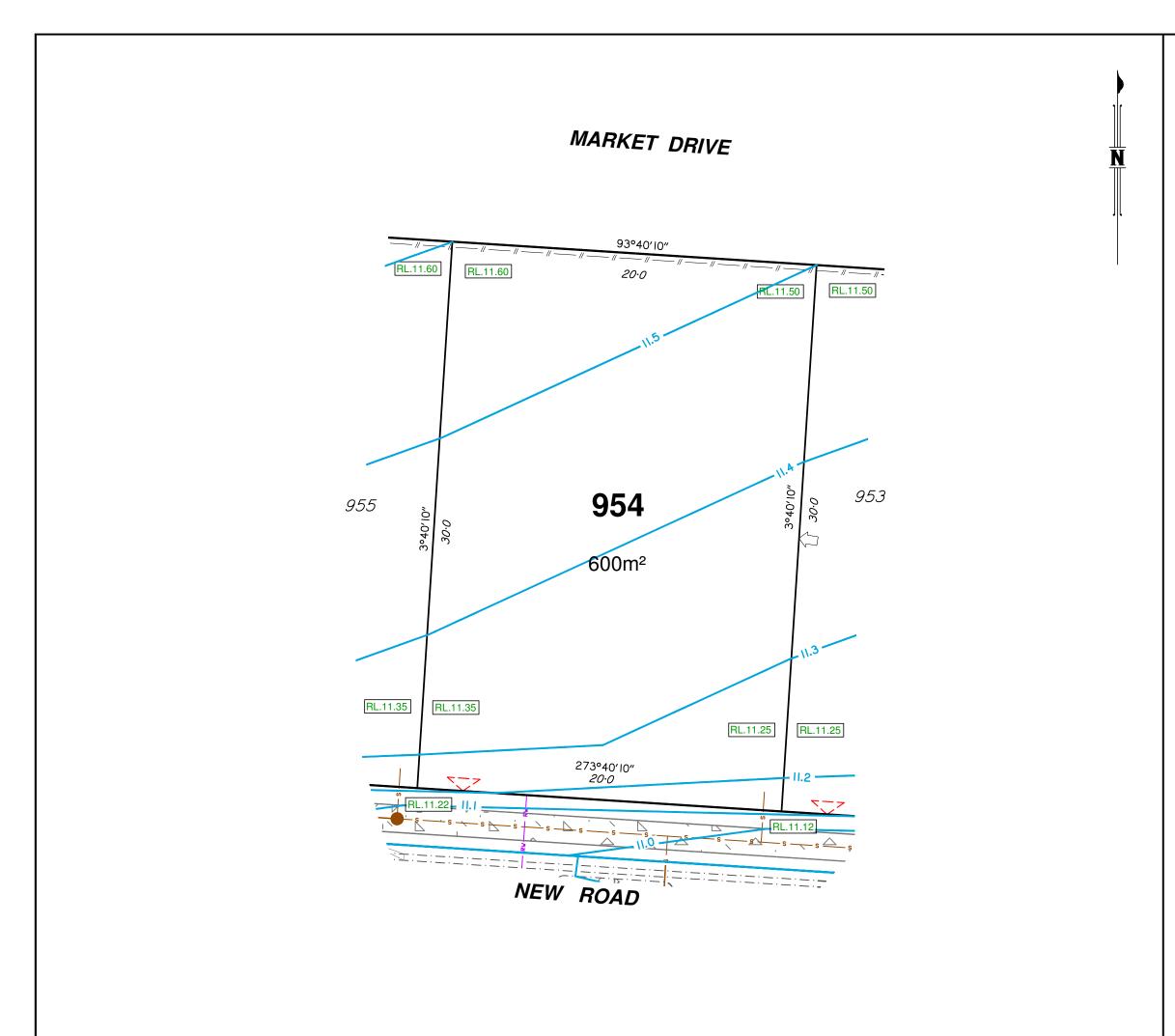
DISCL	OSURE PLAN
	oposed Lot 953
Riverb	oank – Stage 18A
Currently Described / RPD: Locality: Local Authority:	As Part of Lot 1012 on SP300993 Caboolture South Moreton Bay Regional Council
Legend:	
<u> </u>	Finished Surface Contours (0.1m Interval)
I.0	Depth of Fill Contours (0.2m Interval)
	Easement Boundary
<u> </u>	Kerb Line
	Edge of Pad
ss	Sewer/Sewer Manhole
sv svO	Stormwater/Stormwater Manhole
	Stormwater Gully Trap
RV RV	Roofwater/Roofwater Pit
	Area to be Filled
RL57.32	Design Pad Level
	Retaining Wall
RW ARW	Retaining Wall Height Average Retaining Wall Height (Retaining Wall Heights shown on the lowerside of the wall)
~~~~	Proposed Driveway
$\langle \neg$	Zero Lot Line Boundary
// //	1.8m High Timber Acoustic Fence (Installed by Developer)
Notes:	
<ol> <li>This note is an integral part of this plan.</li> <li>Finished surface contours, depth of fill contours, retaining wall details and proposed services provided by Calibre on 26-02-2019.</li> </ol>	

Location of retaining walls are indicative only. Site conditions will dictate construction limits to the material, location, length & thickness of these walls.
 This plan has been prepared under the current legislation for the purpose of presales and should not be used for any

other purpose. This plan may not contain all services which affect the subject lot and is based on design information only. This plan should not be used for any detailed designs. 5. Compaction of fill to be completed in accordance with AS3798-2007 under Level 1 supervision. 6. This plan has been prepared by Wolter Consulting Group Pty Ltd, Cadastral Surveyor to satisfy Section 11 of the Land Sales

Ltd, Cadastral Surveyor to satisfy Section 11 of the Land Sales Act QLD 1984 (as amended).

RIVERBANK WOLTER consulting group 🖉 Planning 🗗 Urban Design 🌝 Landscape 💭 Environment ٨ Surveying HORIZONTAL MERIDIAN MGA ևսողուղ 2 0 LEVEL DATUM AHD. Scale 1:200 @A3 DATE DRAWN DRAWING NO. VERSION 26-06-2019 SB3594-14-953 В



DISCL	OSURE PLAN
For Pro	oposed Lot 954
Riverb	ank - Stage 18A
Currently Described / RPD: Locality: Local Authority:	As Part of Lot 1012 on SP300993 Caboolture South Moreton Bay Regional Council
Legend:	
	Finished Surface Contours (0.1m Interval)
I.0	Depth of Fill Contours (0.2m Interval)
	Easement Boundary
· · · ·	Kerb Line
	Edge of Pad
ss	Sewer/Sewer Manhole
sv svO	Stormwater/Stormwater Manhole
	Stormwater Gully Trap
RV RV	Roofwater/Roofwater Pit
	Area to be Filled
RL57.32	Design Pad Level
	Retaining Wall
RW ARW	Retaining Wall Height Average Retaining Wall Height (Retaining Wall Heights shown on the lowerside of the wall)
~~~~	Proposed Driveway
$\langle \neg$	Zero Lot Line Boundary
// //	1.8m High Timber Acoustic Fence (Installed by Developer)
Notes: 1. This note is an integral part of this plan. 2. Finished surface contours, depth of fill contours, retaining wall details and proposed services provided by Calibre on 26-02-2019.	

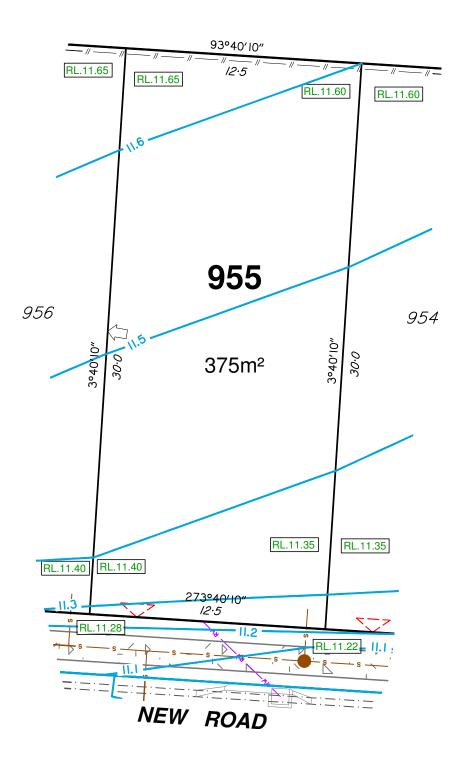
3. Location of retaining walls are indicative only. Site conditions will dictate construction limits to the material, location, length & thickness of these walls. 4. This plan has been prepared under the current legislation for the purpose of presales and should not be used for any

other purpose. This plan may not contain all services which affect the subject lot and is based on design information only. This plan should not be used for any detailed designs. 5. Compaction of fill to be completed in accordance with AS3798-2007 under Level 1 supervision. 6. This plan has been prepared by Wolter Consulting Group Pty Ltd, Cadastral Surveyor to satisfy Section 11 of the Land Sales

Act QLD 1984 (as amended).

RIVERBANK WOLTER consulting group 🖉 Planning 🗗 Urban Design 🌝 Landscape 💭 Environment ٨ Surveying HORIZONTAL MERIDIAN MGA ևսողուղ 2 0 LEVEL DATUM AHD. Scale 1:200 @A3 DATE DRAWN DRAWING NO. VERSION 26-06-2019 SB3594-14-954 В





DISCL	OSURE PLAN
	oposed Lot 955
Riverb	oank – Stage 18A
Currently Described / RPD: Locality: Local Authority:	As Part of Lot 1012 on SP300993 Caboolture South Moreton Bay Regional Council
Legend:	
<u> </u>	Finished Surface Contours (0.1m Interval)
I.0	Depth of Fill Contours (0.2m Interval)
	Easement Boundary
<u> </u>	Kerb Line
	Edge of Pad
s	Sewer/Sewer Manhole
sv svO	Stormwater/Stormwater Manhole
	Stormwater Gully Trap
RV RV	Roofwater/Roofwater Pit
	Area to be Filled
RL57.32	Design Pad Level
	Retaining Wall
RW ARW	Retaining Wall Height Average Retaining Wall Height (Retaining Wall Heights shown on the lowerside of the wall)
~~~~	Proposed Driveway
$\langle \neg$	Zero Lot Line Boundary
// //	1.8m High Timber Acoustic Fence (Installed by Developer)
Notes: 1. This note is an integral part of this plan. 2. Finished surface contours, depth of fill contours, retaining wall details and proposed services provided by Calibre on 26-02-2019.	

Location of retaining walls are indicative only. Site conditions will dictate construction limits to the material, location, length & thickness of these walls.
 This plan has been prepared under the current legislation for the purpose of presales and should not be used for any

other purpose. This plan may not contain all services which affect the subject lot and is based on design information only. This plan should not be used for any detailed designs. 5. Compaction of fill to be completed in accordance with AS3798-2007 under Level 1 supervision. 6. This plan has been prepared by Wolter Consulting Group Pty

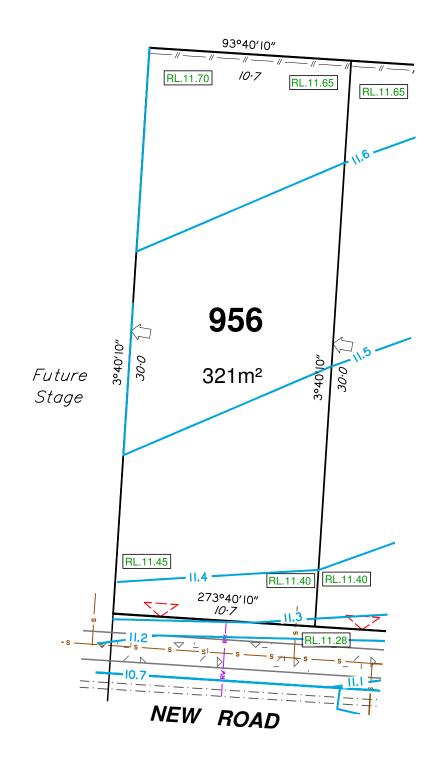
 6. This plan has been prepared by Wolter Consulting Group Pty Ltd, Cadastral Surveyor to satisfy Section 11 of the Land Sales Act QLD 1984 (as amended).

# RIVERBANK WOLTER Consulting group Planning Urban Design Clandscape Cenvironment Surveying HORIZONTAL MERIDIAN MGA LEVEL DATUM AHD. DATE DRAWN DRAWING NO. VERSION

SB3594-14-955

В

# MARKET DRIVE



DISCL	OSURE PLAN
For Pro	oposed Lot 956
	ank – Stage 18A
Currently Described / RPD: Locality: Local Authority:	As Part of Lot 1012 on SP300993 Caboolture South Moreton Bay Regional Council
Legend:	
	Finished Surface Contours (0.1m Interval)
I.0	Depth of Fill Contours (0.2m Interval)
	Easement Boundary
	Kerb Line
	Edge of Pad
ss	Sewer/Sewer Manhole
sv svO	Stormwater/Stormwater Manhole
	Stormwater Gully Trap
RV RV	Roofwater/Roofwater Pit
	Area to be Filled
RL57.32	Design Pad Level
	Retaining Wall
RW ARW	Retaining Wall Height Average Retaining Wall Height (Retaining Wall Heights shown on the lowerside of the wall)
~~~~	Proposed Driveway
$\langle \neg$	Zero Lot Line Boundary
// // //	1.8m High Timber Acoustic Fence (Installed by Developer)
Notes:	
<ol> <li>This note is an integral part of this plan.</li> <li>Finished surface contours, depth of fill contours, retaining wall details and proposed services provided by Calibre on 26-02-2019.</li> </ol>	

N

Location of retaining walls are indicative only. Site conditions will dictate construction limits to the material, location, length & thickness of these walls.
 This plan has been prepared under the current legislation for the purpose of presales and should not be used for any other purpose. This plan may not contain all services which

affect the subject lot and is based on design information only. This plan should not be used for any detailed designs. 5. Compaction of fill to be completed in accordance with AS3798-2007 under Level 1 supervision. 6. This plan has been prepared by Wolter Consulting Group Pty

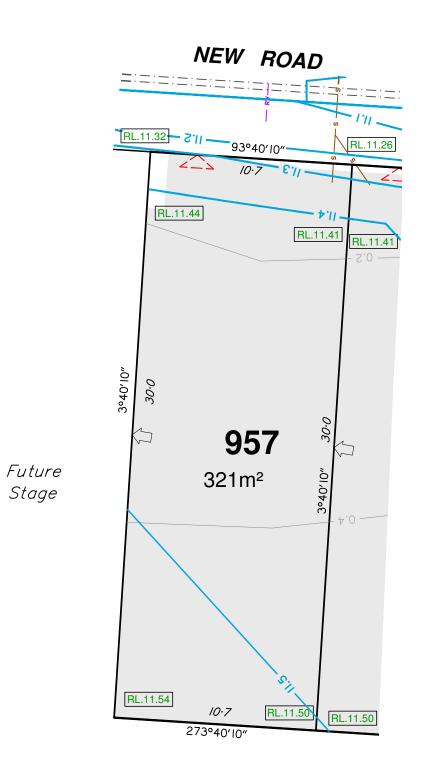
6. This plan has been prepared by Wolter Consulting Group Pty Ltd, Cadastral Surveyor to satisfy Section 11 of the Land Sales Act QLD 1984 (as amended).

RIVERBANK WOLTER Consulting group Planning Urban Design Clandscape Cenvironment Surveying HORIZONTAL MERIDIAN MGA LEVEL DATUM AHD. DATE DRAWN DRAWING NO. VERSION

SB3594-14-956

С

15-08-2019



DISCL	OSURE PLAN
	oposed Lot 957
Riverb	oank – Stage 18A
Currently Described / RPD: Locality: Local Authority:	As Part of Lot 1012 on SP300993 Caboolture South Moreton Bay Regional Council
Legend:	
<u> </u>	Finished Surface Contours (0.1m Interval)
I.0	Depth of Fill Contours (0.2m Interval)
	Easement Boundary
<u> </u>	Kerb Line
	Edge of Pad
ss	Sewer/Sewer Manhole
sv	Stormwater/Stormwater Manhole
	Stormwater Gully Trap
RV RV	Roofwater/Roofwater Pit
	Area to be Filled
RL57.32	Design Pad Level
	Retaining Wall
RW ARW	Retaining Wall Height Average Retaining Wall Height (Retaining Wall Heights shown on the lowerside of the wall)
~~~~	Proposed Driveway
$\langle \neg$	Zero Lot Line Boundary
// // //	1.8m High Timber Acoustic Fence (Installed by Developer)
Notes:	
<ol> <li>This note is an integral part of this plan.</li> <li>Finished surface contours, depth of fill contours, retaining wall details and proposed services provided by Calibre on 26-02-2019.</li> </ol>	

Location of retaining walls are indicative only. Site conditions will dictate construction limits to the material, location, length & thickness of these walls.
 This plan has been prepared under the current legislation for the purpose of presales and should not be used for any other purpose. This plan may not contain all services which

affect the subject lot and is based on design information only. This plan should not be used for any detailed designs. 5. Compaction of fill to be completed in accordance with AS3798-2007 under Level 1 supervision. 6. This plan has been prepared by Wolter Consulting Group Pty

6. This plan has been prepared by Wolter Consulting Group Pty Ltd, Cadastral Surveyor to satisfy Section 11 of the Land Sales Act QLD 1984 (as amended).

RIVERBANK WOLTER consulting group 🖉 Planning 🗗 Urban Design 🌝 Landscape 💭 Environment ٨ Surveying HORIZONTAL MERIDIAN MGA ևսողուղ 2 0 4 LEVEL DATUM AHD. Scale 1:200 @A3 DATE DRAWN DRAWING NO. VERSION 26-06-2019 SB3594-14-957 В



DISCL	OSURE PLAN
For Pro	oposed Lot 958
	ank – Stage 18A
Currently Described / RPD: Locality: Local Authority:	As Part of Lot 1012 on SP300993 Caboolture South Moreton Bay Regional Council
Legend:	
	Finished Surface Contours (0.1m Interval)
I.0	Depth of Fill Contours (0.2m Interval)
	Easement Boundary
	Kerb Line
	Edge of Pad
ss	Sewer/Sewer Manhole
sv svO	Stormwater/Stormwater Manhole
	Stormwater Gully Trap
RV RV	Roofwater/Roofwater Pit
	Area to be Filled
RL57.32	Design Pad Level
	Retaining Wall
RW ARW	Retaining Wall Height Average Retaining Wall Height (Retaining Wall Heights shown on the lowerside of the wall)
~~~~	Proposed Driveway
$\langle \neg$	Zero Lot Line Boundary
// //	1.8m High Timber Acoustic Fence (Installed by Developer)
Notes:	
<ol> <li>This note is an integral part of this plan.</li> <li>Finished surface contours, depth of fill contours, retaining wall details and proposed services provided by Calibre on 26-02-2019.</li> </ol>	

Location of retaining walls are indicative only. Site conditions will dictate construction limits to the material, location, length & thickness of these walls.
 This plan has been prepared under the current legislation for the purpose of presales and should not be used for any other purpose. This plan may not contain all services which

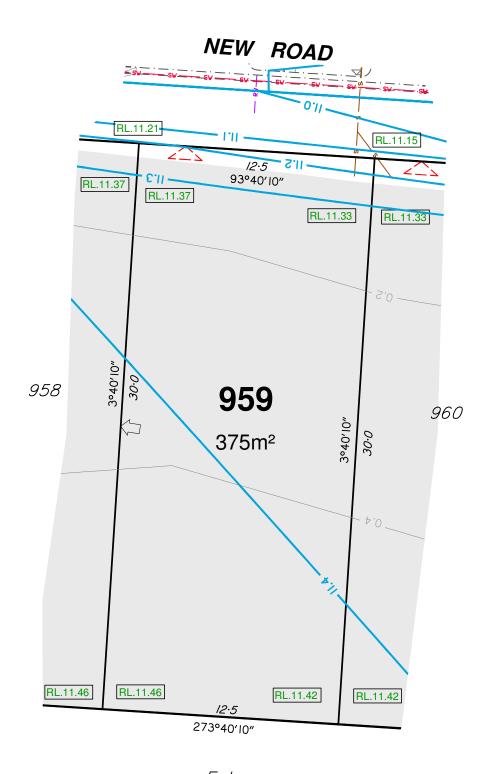
affect the subject lot and is based on design information only. This plan should not be used for any detailed designs. 5. Compaction of fill to be completed in accordance with AS3798-2007 under Level 1 supervision. 6. This plan has been prepared by Wolter Consulting Group Pty

6. This plan has been prepared by Wolter Consulting Group Pty Ltd, Cadastral Surveyor to satisfy Section 11 of the Land Sales Act QLD 1984 (as amended).

RIVERBANK WOLTER Consulting group Planning Urban Design Clandscape Cenvironment Surveying HORIZONTAL MERIDIAN MGA LEVEL DATUM AHD. DATE DRAWN DRAWING NO. VERSION

SB3594-14-958

В



Future Stage

DISCL	OSURE PLAN
For Pro	oposed Lot 959
Riverb	ank - Stage 18A
Currently Described / RPD: Locality: Local Authority:	As Part of Lot 1012 on SP300993 Caboolture South Moreton Bay Regional Council
Legend:	
	Finished Surface Contours (0.1m Interval)
I.0	Depth of Fill Contours (0.2m Interval)
	Easement Boundary
· · · ·	Kerb Line
	Edge of Pad
ss	Sewer/Sewer Manhole
sv svO	Stormwater/Stormwater Manhole
	Stormwater Gully Trap
RV RV	Roofwater/Roofwater Pit
	Area to be Filled
RL57.32	Design Pad Level
	Retaining Wall
RW ARW	Retaining Wall Height Average Retaining Wall Height (Retaining Wall Heights shown on the lowerside of the wall)
~~~~	Proposed Driveway
$\langle \neg$	Zero Lot Line Boundary
// // //	1.8m High Timber Acoustic Fence (Installed by Developer)
Notes:	
<ol> <li>This note is an integral part of this plan.</li> <li>Finished surface contours, depth of fill contours, retaining wall details and proposed services provided by Calibre on 26-02-2019.</li> </ol>	

N

Location of retaining walls are indicative only. Site conditions will dictate construction limits to the material, location, length & thickness of these walls.
 This plan has been prepared under the current legislation for the purpose of presales and should not be used for any other purpose. This plan may not contain all services which

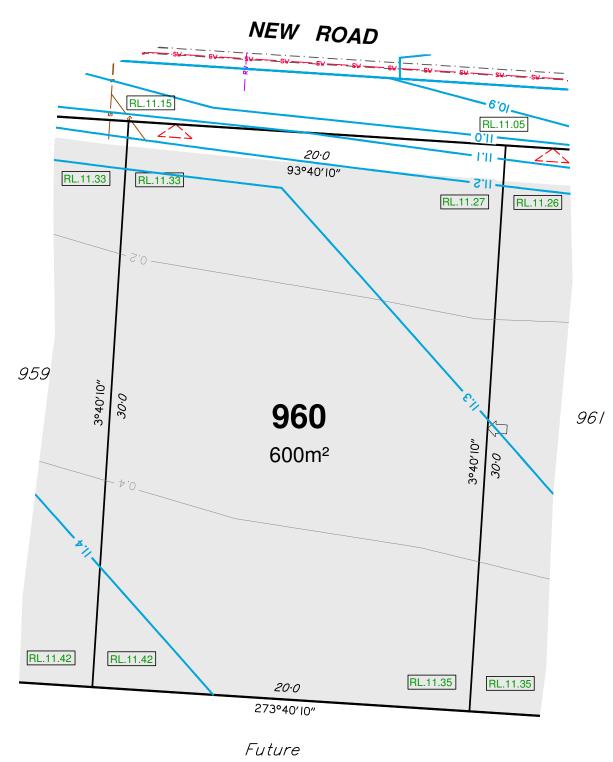
affect the subject lot and is based on design information only. This plan should not be used for any detailed designs. 5. Compaction of fill to be completed in accordance with AS3798-2007 under Level 1 supervision. 6. This plan has been prepared by Wolter Consulting Group Pty Ind Casteral Supervision satisfy Section 11 of the Land Salar

6. This plan has been prepared by Wolter Consulting Group Pty Ltd, Cadastral Surveyor to satisfy Section 11 of the Land Sales Act QLD 1984 (as amended).

RIVERBANK WOLTER Consulting group Planning Urban Design Clandscape Cenvironment Surveying HORIZONTAL MERIDIAN MGA LEVEL DATUM AHD. DATE DRAWN DRAWING NO. VERSION

SB3594-14-959

В



Stage

DISCL	OSURE PLAN
For Pro	oposed Lot 960
Riverb	ank – Stage 18A
Currently Described / RPD: Locality: Local Authority:	As Part of Lot 1012 on SP300993 Caboolture South Moreton Bay Regional Council
Legend:	
	Finished Surface Contours (0.1m Interval)
I.0	Depth of Fill Contours (0.2m Interval)
	Easement Boundary
· · · ·	Kerb Line
	Edge of Pad
ss	Sewer/Sewer Manhole
sv	Stormwater/Stormwater Manhole
	Stormwater Gully Trap
RV RV	Roofwater/Roofwater Pit
	Area to be Filled
RL57.32	Design Pad Level
	Retaining Wall
RW ARW	Retaining Wall Height Average Retaining Wall Height (Retaining Wall Heights shown on the lowerside of the wall)
~~~~	Proposed Driveway
$\langle \neg$	Zero Lot Line Boundary
// //	1.8m High Timber Acoustic Fence (Installed by Developer)
Notes:	
<ol> <li>This note is an integral part of this plan.</li> <li>Finished surface contours, depth of fill contours, retaining wall details and proposed services provided by Calibre on 26-02-2019.</li> </ol>	

Location of retaining walls are indicative only. Site conditions will dictate construction limits to the material, location, length & thickness of these walls.
 This plan has been prepared under the current legislation for the purpose of presales and should not be used for any other prepared under the statement of the purpose.

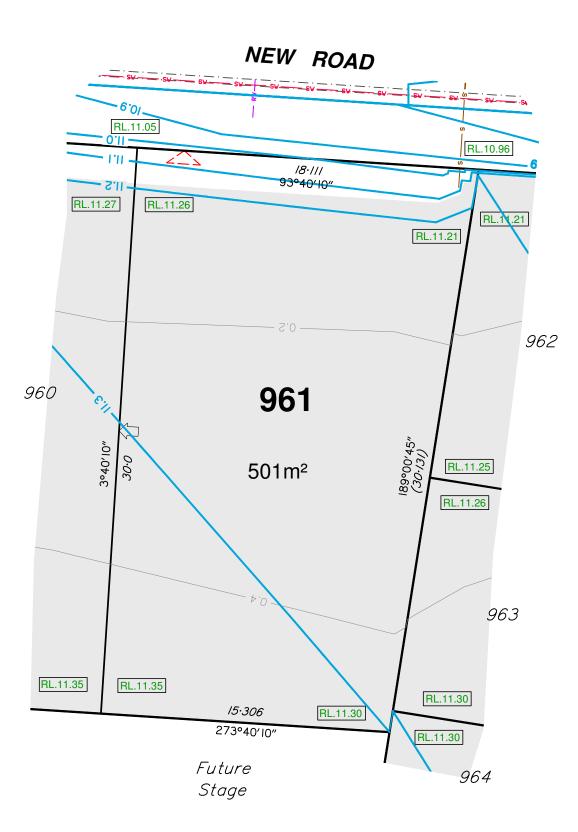
other purpose. This plan may not contain all services which affect the subject lot and is based on design information only. This plan should not be used for any detailed designs. 5. Compaction of fill to be completed in accordance with AS3798-2007 under Level 1 supervision. 6. This plan has been prepared by Wolter Consulting Group Pty

6. This plan has been prepared by Wolter Consulting Group Pty Ltd, Cadastral Surveyor to satisfy Section 11 of the Land Sales Act QLD 1984 (as amended).

RIVERBANK WOLTER Consulting group Planning Urban Design Clandscape Cenvironment Surveying HORIZONTAL MERIDIAN MGA LEVEL DATUM AHD. DATE DRAWN DRAWING NO. VERSION

SB3594-14-960

В



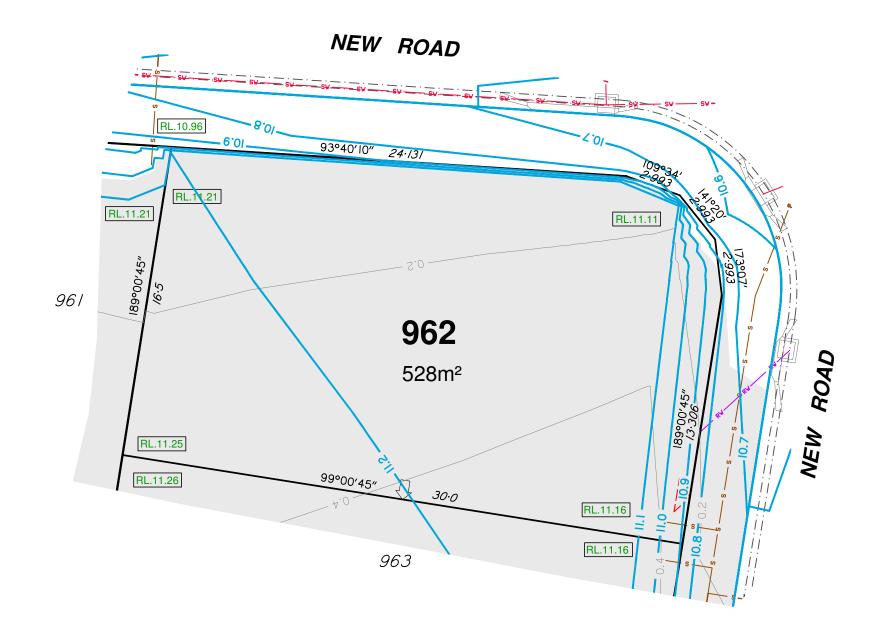
DISCL	OSURE PLAN
For Pro	oposed Lot 961
Riverb	ank – Stage 18A
Currently Described / RPD: Locality: Local Authority:	As Part of Lot 1012 on SP300993 Caboolture South Moreton Bay Regional Council
Legend:	
	Finished Surface Contours (0.1m Interval)
I.0	Depth of Fill Contours (0.2m Interval)
	Easement Boundary
	Kerb Line
	Edge of Pad
ss	Sewer/Sewer Manhole
sv svO	Stormwater/Stormwater Manhole
	Stormwater Gully Trap
RV RV	Roofwater/Roofwater Pit
	Area to be Filled
RL57.32	Design Pad Level
	Retaining Wall
RW ARW	Retaining Wall Height Average Retaining Wall Height (Retaining Wall Heights shown on the lowerside of the wall)
~~~~~	Proposed Driveway
$\langle \neg$	Zero Lot Line Boundary
// //	1.8m High Timber Acoustic Fence (Installed by Developer)
Notes: 1. This note is an integral part of this plan. 2. Finished surface contours, depth of fill contours, retaining wall details and proposed services provided by Calibre on 26-02-2019. 3. Location of retaining walls are indicative only. Site	

3. Location of retaining walls are indicative only. Site conditions will dictate construction limits to the material, location, length & thickness of these walls.

4. This plan has been prepared under the current legislation for the purpose of presales and should not be used for any other purpose. This plan may not contain all services which affect the subject lot and is based on design information only. This plan should not be used for any detailed designs.
5. Compaction of fill to be completed in accordance with AS3798-2007 under Level 1 supervision.

6. This plan has been prepared by Wolter Consulting Group Pty Ltd, Cadastral Surveyor to satisfy Section 11 of the Land Sales Act QLD 1984 (as amended).

RIVERBANK WOLTER consulting group 🖉 Planning 🗗 Urban Design 🌝 Landscape 💭 Environment ٨ Surveying HORIZONTAL MERIDIAN MGA ևսողուղ 0 2 4 LEVEL DATUM AHD. Scale 1:200 @A3 DATE DRAWN DRAWING NO. VERSION 26-06-2019 SB3594-14-961 В



DISCL	OSURE PLAN
For Pro	oposed Lot 962
Riverb	ank - Stage 18A
Currently Described / RPD: Locality: Local Authority:	As Part of Lot 1012 on SP300993 Caboolture South Moreton Bay Regional Council
Legend:	
	Finished Surface Contours (0.1m Interval)
I.0	Depth of Fill Contours (0.2m Interval)
	Easement Boundary
<u> </u>	Kerb Line
	Edge of Pad
ss	Sewer/Sewer Manhole
sv	Stormwater/Stormwater Manhole
	Stormwater Gully Trap
RV	Roofwater/Roofwater Pit
	Area to be Filled
RL57.32	Design Pad Level
	Retaining Wall
RW ARW	Retaining Wall Height Average Retaining Wall Height (Retaining Wall Heights shown on the lowerside of the wall)
~~~~~~~~~~~~~~~~~~~~~~~~~~~~~~~~~~~~~~~	Proposed Driveway
$\langle \neg$	Zero Lot Line Boundary
// // //	1.8m High Timber Acoustic Fence (Installed by Developer)
Notes: 1. This note is an integral part of this plan. 2. Finished surface contours, depth of fill contours, retaining wall details and proposed services provided by Calibre on 26-02-2019.	

 Location of retaining walls are indicative only. Site conditions will dictate construction limits to the material, location, length & thickness of these walls.
 This plan has been prepared under the current legislation for the purpose of presales and should not be used for any other purpose. This plan may not contain all services which

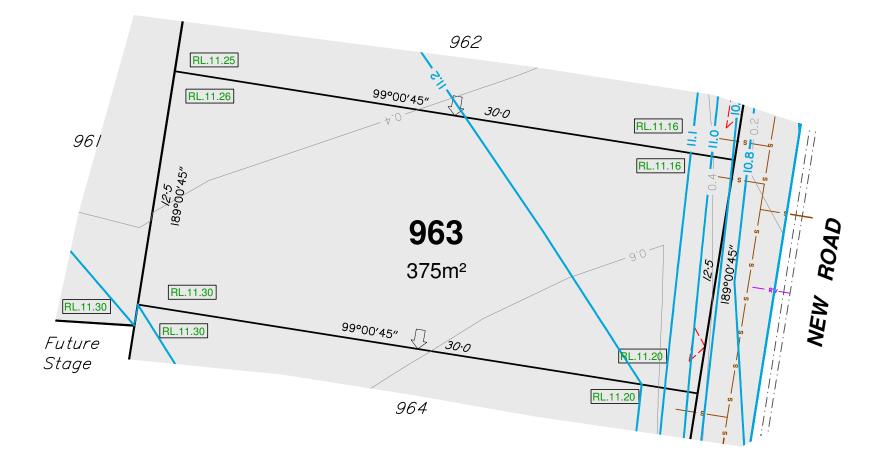
other purpose. This plan may not contain all services which affect the subject lot and is based on design information only. This plan should not be used for any detailed designs. 5. Compaction of fill to be completed in accordance with AS3798-2007 under Level 1 supervision. 6. This plan has been prepared by Wolter Consulting Group Pty

 This plan has been prepared by Wolter Consulting Group Pty Ltd, Cadastral Surveyor to satisfy Section 11 of the Land Sales Act QLD 1984 (as amended).

## RIVERBANK WOLTER ONSULTING GROUP Planning Urban Design Clandscape Cenvironment Surveying Urban Design Clandscape Cenvironment Surveying HORIZONTAL MERIDIAN MGA LEVEL DATUM AHD. DATE DRAWN DRAWING NO. VERSION

SB3594-14-962

В



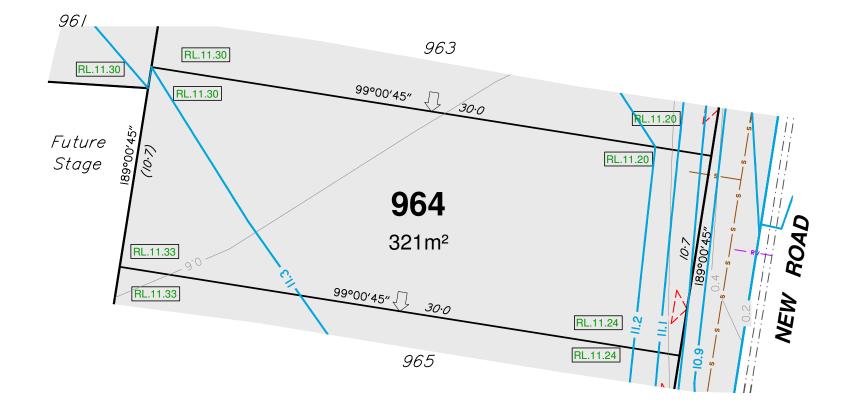
DISCL	OSURE PLAN	
For Pro	oposed Lot 963	
Riverb	ank – Stage 18A	
Currently Described / RPD: Locality: Local Authority:	As Part of Lot 1012 on SP300993 Caboolture South Moreton Bay Regional Council	
Legend:		
	Finished Surface Contours (0.1m Interval)	
I.0	Depth of Fill Contours (0.2m Interval)	
	Easement Boundary	
<u> </u>	Kerb Line	
	Edge of Pad	
ss	Sewer/Sewer Manhole	
sv	Stormwater/Stormwater Manhole	
	Stormwater Gully Trap	
RV RV	Roofwater/Roofwater Pit	
	Area to be Filled	
RL57.32	Design Pad Level	
	Retaining Wall	
RW ARW	Retaining Wall Height Average Retaining Wall Height (Retaining Wall Heights shown on the lowerside of the wall)	
~~~~	Proposed Driveway	
$\langle \neg$	Zero Lot Line Boundary	
// // //	1.8m High Timber Acoustic Fence (Installed by Developer)	
Notes:		
<ol> <li>This note is an integral part of this plan.</li> <li>Finished surface contours, depth of fill contours, retaining wall details and proposed services provided by Calibre on 26-02-2019.</li> </ol>		

Location of retaining walls are indicative only. Site conditions will dictate construction limits to the material, location, length & thickness of these walls.
 This plan has been prepared under the current legislation for the purpose of presales and should not be used for any other purpose. This plan may not contain all services which

other purpose. This plan may not contain all services which affect the subject lot and is based on design information only. This plan should not be used for any detailed designs. 5. Compaction of fill to be completed in accordance with AS3798-2007 under Level 1 supervision. 6. This plan has been prenared by Wolter Consulting Group Pty

 This plan has been prepared by Wolter Consulting Group Pty Ltd, Cadastral Surveyor to satisfy Section 11 of the Land Sales Act QLD 1984 (as amended).

#### RIVERBANK WOLTER consulting group 🖉 Planning 🗗 Urban Design 🌝 Landscape 💭 Environment ٨ Surveying HORIZONTAL MERIDIAN MGA ևսողուղ 2 0 4 LEVEL DATUM AHD. Scale 1:200 @A3 VERSION DATE DRAWN DRAWING NO. 26-06-2019 SB3594-14-963 В



DISCL	OSURE PLAN	
For Pro	oposed Lot 964	
Riverb	ank – Stage 18A	
Currently Described / RPD: Locality: Local Authority:	As Part of Lot 1012 on SP300993 Caboolture South Moreton Bay Regional Council	
Legend:		
	Finished Surface Contours (0.1m Interval)	
I.0	Depth of Fill Contours (0.2m Interval)	
	Easement Boundary	
· · · ·	Kerb Line	
	Edge of Pad	
ss	Sewer/Sewer Manhole	
sv svO	Stormwater/Stormwater Manhole	
	Stormwater Gully Trap	
RV RV	Roofwater/Roofwater Pit	
	Area to be Filled	
RL57.32	Design Pad Level	
	Retaining Wall	
RW ARW	Retaining Wall Height Average Retaining Wall Height (Retaining Wall Heights shown on the lowerside of the wall)	
~~~~	Proposed Driveway	
$\langle \neg$	Zero Lot Line Boundary	
// //	1.8m High Timber Acoustic Fence (Installed by Developer)	
Notes:		
<ol> <li>This note is an integral part of this plan.</li> <li>Finished surface contours, depth of fill contours, retaining wall details and proposed services provided by Calibre on 26-02-2019.</li> </ol>		

Location of retaining walls are indicative only. Site conditions will dictate construction limits to the material, location, length & thickness of these walls.
 This plan has been prepared under the current legislation for the purpose of presales and should not be used for any other purpose. This plan may not contain all services which

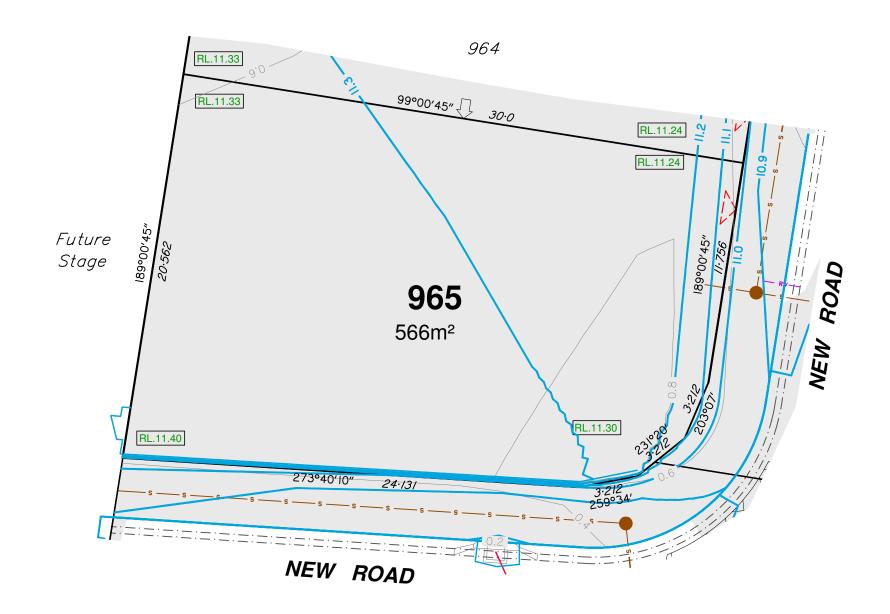
affect the subject lot and is based on design information only. This plan should not be used for any detailed designs. 5. Compaction of fill to be completed in accordance with AS3798-2007 under Level 1 supervision. 6. This plan has been prepared by Wolter Consulting Group Pty

6. This plan has been prepared by Wolter Consulting Group Pty Ltd, Cadastral Surveyor to satisfy Section 11 of the Land Sales Act QLD 1984 (as amended).

RIVERBANK WOLTER ONSULTING GROUP Planning Urban Design Clandscape Cenvironment Surveying Urban Design Clandscape Cenvironment Surveying HORIZONTAL MERIDIAN MGA LEVEL DATUM AHD. DATE DRAWN DRAWING NO. VERSION

SB3594-14-964

В



DISCL	OSURE PLAN	
	oposed Lot 965	
Riverb	ank – Stage 18A	
Currently Described / RPD: Locality: Local Authority:	As Part of Lot 1012 on SP300993 Caboolture South Moreton Bay Regional Council	
Legend:		
	Finished Surface Contours (0.1m Interval)	
I.0	Depth of Fill Contours (0.2m Interval)	
	Easement Boundary	
<u> </u>	Kerb Line	
	Edge of Pad	
ss	Sewer/Sewer Manhole	
sv svO	Stormwater/Stormwater Manhole	
	Stormwater Gully Trap	
RV RV	Roofwater/Roofwater Pit	
	Area to be Filled	
RL57.32	Design Pad Level	
	Retaining Wall	
RW ARW	Retaining Wall Height Average Retaining Wall Height (Retaining Wall Heights shown on the lowerside of the wall)	
~~~~	Proposed Driveway	
$\langle \neg$	Zero Lot Line Boundary	
// //	1.8m High Timber Acoustic Fence (Installed by Developer)	
Notes: 1. This note is an integral part of this plan. 2. Finished surface contours, depth of fill contours, retaining wall details and proposed services provided by Calibre on 26-02-2019.		

 Location of retaining walls are indicative only. Site conditions will dictate construction limits to the material, location, length & thickness of these walls.
 This plan has been prepared under the current legislation for the purpose of presales and should not be used for any other purpose. This plan may not contain all services which

other purpose. This plan may not contain all services which affect the subject lot and is based on design information only. This plan should not be used for any detailed designs. 5. Compaction of fill to be completed in accordance with AS3798-2007 under Level 1 supervision. 6. This plan has been prepared by Wolter Consulting Group Pty

 This plan has been prepared by Wolter Consulting Group Pty Ltd, Cadastral Surveyor to satisfy Section 11 of the Land Sales Act QLD 1984 (as amended).

## RIVERBANK WOLTER Consulting group Planning Urban Design Clandscape Cenvironment Surveying Urban Design Clandscape Cenvironment Surveying HORIZONTAL MERIDIAN MGA LEVEL DATUM AHD. DATE DRAWN DRAWING NO. VERSION

SB3594-14-965

В