

# FLAGSTONE PRECINCT 1 STAGE 5G

#### PEET FLAGSTONE CITY PTY LTD

#### IMPORTANT NOTES:

(These notes are an integral part of this

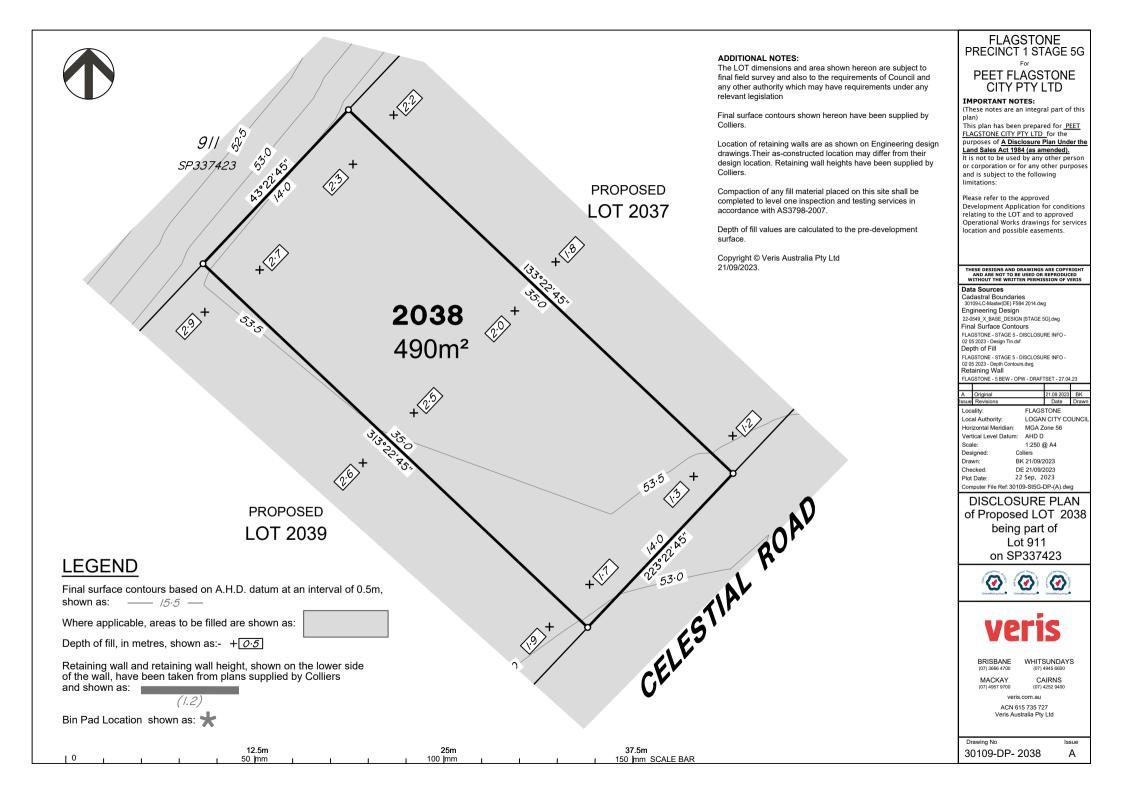
This plan has been prepared for <u>PEET</u> FLAGSTONE CITY PTY LTD for the purposes of <u>A Disclosure Plan Under the</u> Land Sales Act 1984 (as amended). It is not to be used by any other person or corporation or for any other purposes and is subject to the following

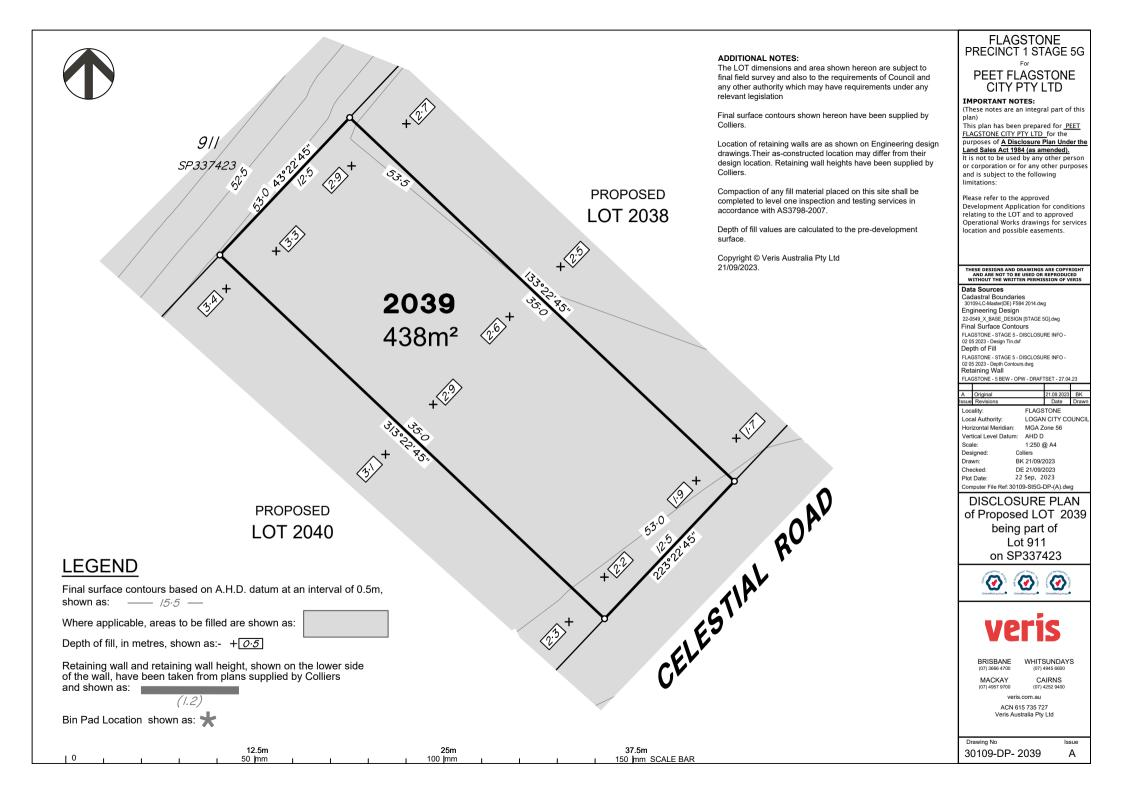
Please refer to the approved Development Application for conditions relating to the LOT and to approved Operational Works drawings for services location and possible easements.


THESE DESIGNS AND DRAW AND ARE NOT TO BE US WITHOUT THE WRITTEN P	ED OR REPRODUCED
Data Sources Cadastral Boundaries 30109-LC-Master(DE) FS94 20 Engineering Design 22-0549_X_BASE_DESIGN [S1 Final Surface Contours	AGE 5G].dwg
FLAGSTONE - STAGE 5 - DISC 02 05 2023 - Design Tin.dxf Depth of Fill FLAGSTONE - STAGE 5 - DISC 02 05 2023 - Depth Contours.dw Retaining Wall	LOSURE INFO -
FLAGSTONE - 5 BEW - OPW -	DRAFTSET - 27.04.23
A Original	21.09.2023 BK
Issue Revisions	Date Drawn
Local Authority: LU Horizontal Meridian: M Vertical Level Datum: A Scale: 1: Designed: Collie Drawn: BK 2 Checked: DE 2	1/09/2023 1/09/2023 sp, 2023 SIG-DP-(A).dwg ERE PLAN LOT 2037 art of 211
<b>19V</b>	'is
BRISBANE W (07) 3666 4700	(HITSUNDAYS (07) 4945 6600
MACKAY (07) 4957 9700	CAIRNS (07) 4252 9400

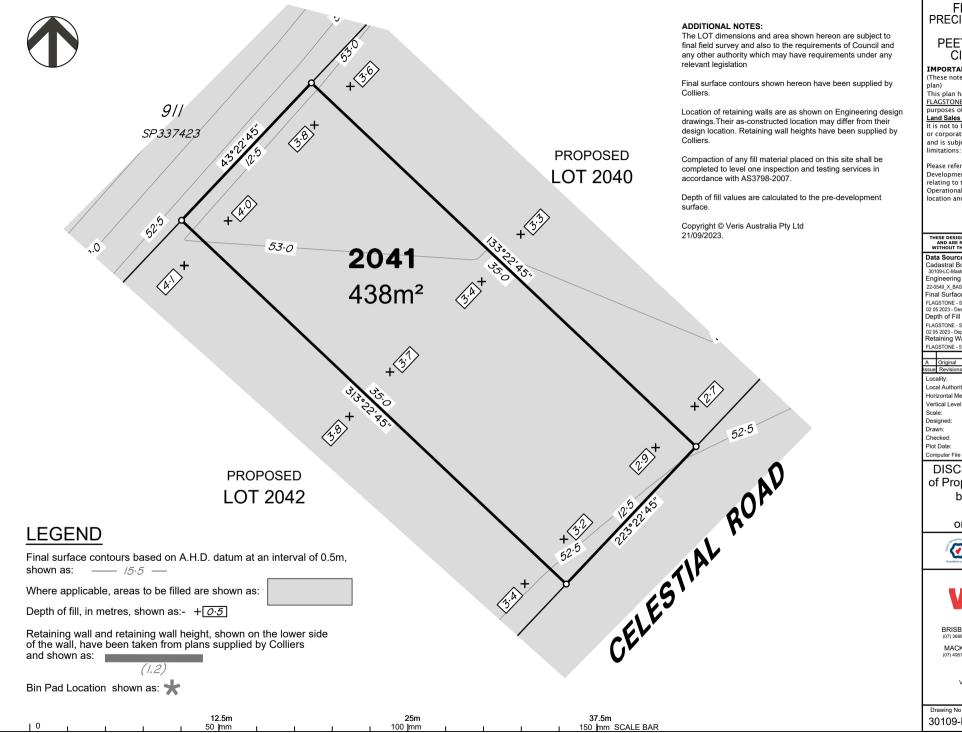
# Issue

А









### FLAGSTONE PRECINCT 1 STAGE 5G

#### PEET FLAGSTONE CITY PTY LTD

#### IMPORTANT NOTES:

(These notes are an integral part of this plan)


This plan has been prepared for <u>PEET</u> <u>FLAGSTONE CITY PTY LTD</u> for the purposes of <u>A Disclosure Plan Under the</u> <u>Land Sales Act 1984 (as amended)</u>. It is not to be used by any other person or corporation or for any other purposes and is subject to the following limitations:

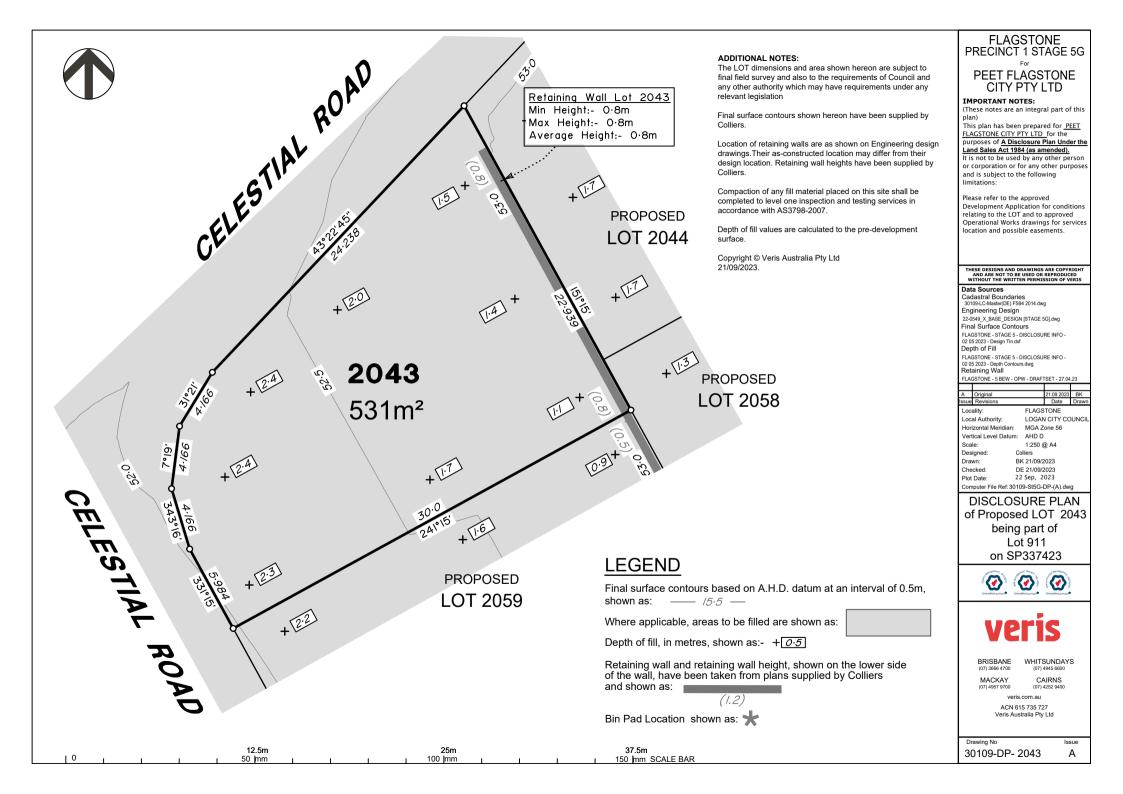
Please refer to the approved Development Application for conditions relating to the LOT and to approved Operational Works drawings for services location and possible easements.

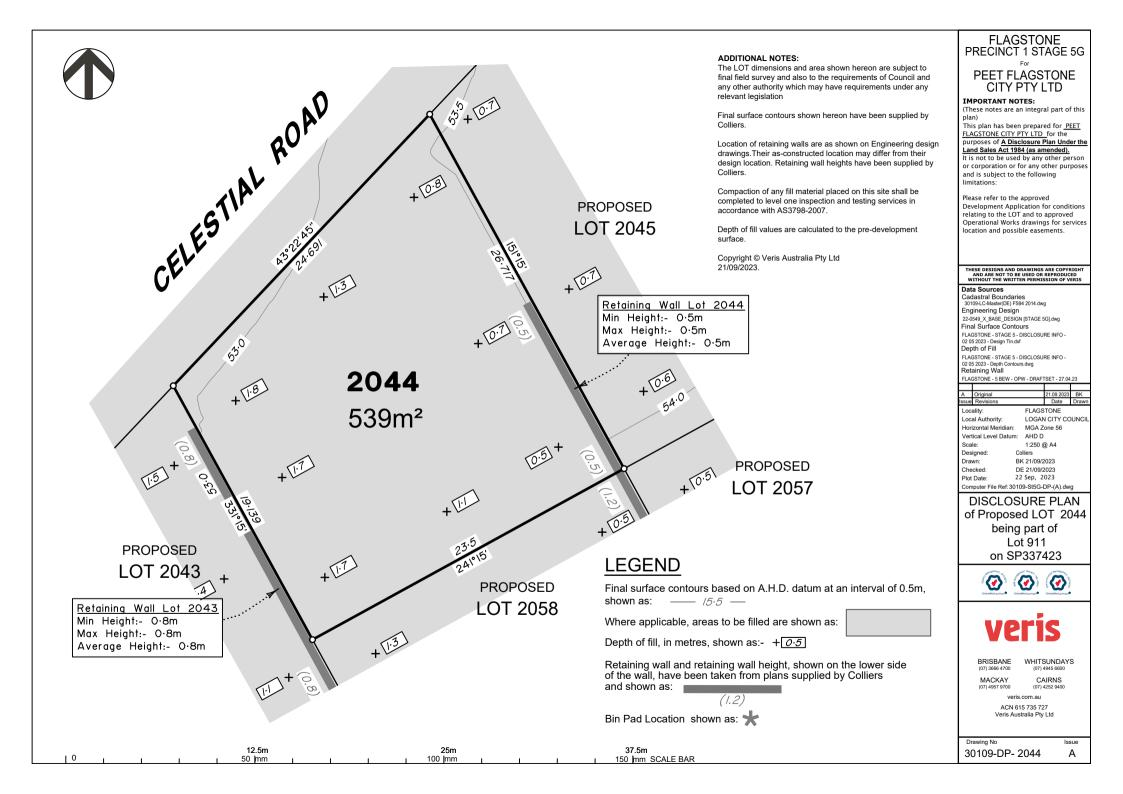
	ESE DESIGNS AND E AND ARE NOT TO B VITHOUT THE WRITT	E USED OR	REPRODUC	ED
Dat	a Sources			
	dastral Boundari			
	09-LC-Master(DE) FS		9	
	gineering Design			
	549_X_BASE_DESIG		iG].dwg	
	al Surface Conto GSTONE - STAGE 5 -			
02.0	5 2023 - Design Tin.dx oth of Fill		RE INFO -	
		B10.01 0.011		
	GSTONE - STAGE 5 - 5 2023 - Depth Contou		RE INFO -	
	aining Wall			
FLAG	GSTONE - 5 BEW - OI	PW - DRAF	ISET - 27.04	.23
	Original		21.09.2023	BK
Issue	Revisions		Date	Drawn
Loc	ality:	FLAGS	TONE	
Loc	al Authority:	LOGAN	I CITY CC	UNCIL
Hor	izontal Meridian:	MGA Z	one 56	
Ver	tical Level Datum:	AHD D		
Sca	le:	1:250 (	D A4	
Des	igned: C	Colliers	-	
Dra	wn: E	3K 21/09/2	023	
Che	cked: D	DE 21/09/2	2023	
Plot	Date: 2	2 Sep, 2	023	
Con	nputer File Ref: 301	09-St5G-	DP-(A).dw	a
				-
	DISCLOS	SURE	: PLA	N
0	f Propose	d I C	NT 20	1/1
0	-			
	being	ı part	of	
	LC	ot 911		
	on SF	2337	123	
	511 01	001	120	
	ve	ri	S	
	BRISBANE (07) 3666 4700		SUNDAY 1945 6600	s
	MACKAY (07) 4957 9700		ARNS 1252 9400	
		s.com.au		
		du		

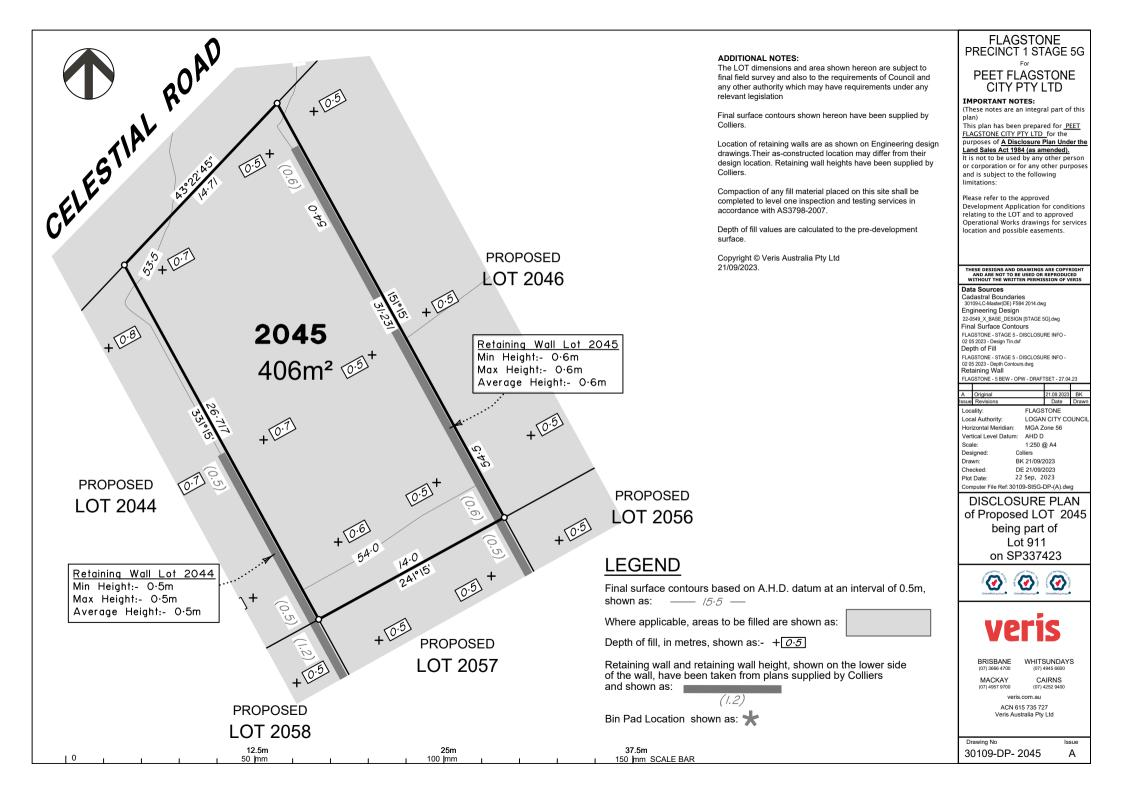
veris.com.au ACN 615 735 727 Veris Australia Pty Ltd


Drawing No Issue 30109-DP- 2041 A

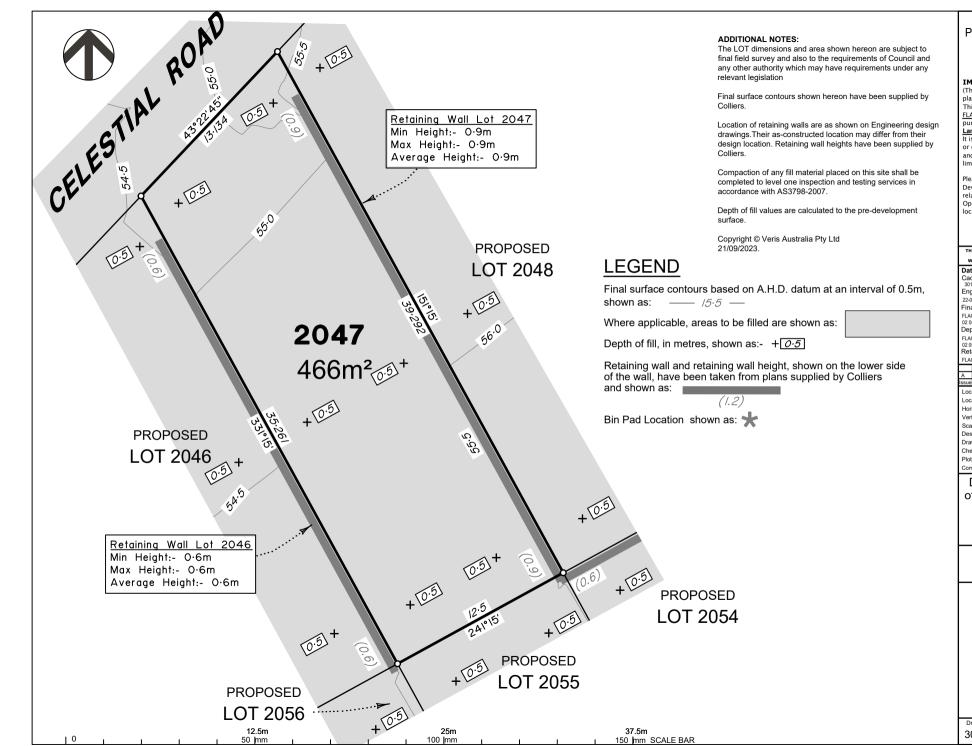












# FLAGSTONE PRECINCT 1 STAGE 5G

## PEET FLAGSTONE CITY PTY LTD

#### IMPORTANT NOTES:

(These notes are an integral part of this plan)

This plan has been prepared for <u>PEET</u> FLACSTONE CITY PTY LTD\_for the purposes of A Disclosure Plan Under the Land Sales Act 1984 (as amended). It is not to be used by any other person or corporation or for any other purposes and is subject to the following limitations:

Please refer to the approved Development Application for conditions relating to the LOT and to approved Operational Works drawings for services location and possible easements.

THESE D AND WITHO	DESIGNS AND ARE NOT TO I	DRAV BE USI	INGS D OR ERMI	ARE CO REPRO	DPYF DUC DF V	RIGHT ED ERIS
Data So						
Cadastr	al Boundar	ries				
	C-Master(DE) F		)14.dw	g		
	ering Desig					
	x_BASE_DESI		AGE	6G].dwg		
	INE - STAGE 5		1 091		h.	
	3 - Design Tin.o					
Depth o						
FLAGSTO	NE - STAGE 5	- DISC	LOSU	RE INFO	) - C	
Retainir	3 - Depth Conto no Wall	ours.dv	/g			
	NE - 5 BEW - 0	OPW -	DRAF	ISET - 2	7.04	.23
					-	
A Orig	inal			21.09.2		BK
ssue Rev	isions			Date		Drawr
Locality:				TONE		
Local Au	,			I CITY		UNCI
	al Meridian:			one 56	5	
	Level Datum		HD D			
Scale:	<i></i>		250 (	ழ A4		
Designe Drawn:		Collier BK 2		0022		
Checked		DE 2				
Plot Date		22 Se				
	e. r File Ref: 30		• •		dw	a
				- (**)		5
_ <b>D</b> 10	SCI OS					
	JOLO	SU	RE	E PL	_A	N
			• •-			
	ropos	ed	LC	DT .		
		ed	LC	DT .		
	ropos bein	ed g p	LC	DT of		
	ropos bein Lo	ed g p ot §	LC art	DT of	20	
	ropos bein	ed g p ot §	LC art	DT of	20	
	ropos bein Lo	ed g p ot §	LC art	DT of	20	
	ropos bein Lo	ed g p ot 9 P3	LC art 37	DT of	20	
of P	Propos being Lo on S	ed g p ot 9 P3		DT of	20	047
of P	on Si VCC VCC VCC VCC VCC VCC VCC VC	ed g p ot 9 P3		OT of 423 Q S UND 4945 660	20 AY	047
of P	Con Si Con Si	ed g p ot § P3		of 423 (0 423 (0 5 5 5 5 5 5 5 5 5 5 5 5 5 5 5 5 5 5	20 AY	047
of P	Propos being don S CO CO CO CO CO CO CO CO CO CO CO CO CO	ed g p ot § P3	(HITS (07) (07) (07) (07)	of 423 60 423 60 5000 19945 660 AIRNS 84252 940	20 AY	047
of P	Con Si Con Si Co	ed g p ot { P3 (C) w	(HITS (07) (07) (07) (07) (07) (07) (07) (07)	423 423 5 5 5 5 5 5 5 5 5 5 5 5 5 5 5 5 5 5 5	20 AY	047
of P	Propos being don S CO CO CO CO CO CO CO CO CO CO CO CO CO	ed g p ot { P3 (C) w	(HITS (07) (07) (07) (07) (07) (07) (07) (07)	423 423 5 5 5 5 5 5 5 5 5 5 5 5 5 5 5 5 5 5 5	20 AY	
BF (C) (C) (C)	ropos being on Si ver vi 3066 4700 ACKAY veris Ar	ed g p ot { P3 (C) w	(HITS (07) (07) (07) (07) (07) (07) (07) (07)	423 423 5 5 5 5 5 5 5 5 5 5 5 5 5 5 5 5 5 5 5	20	s
of P	ropos being on Si ver vi 3066 4700 ACKAY veris Ar	ed g p ot § P3	/HIT: (07):	423 423 5 5 5 5 5 5 5 5 5 5 5 5 5 5 5 5 5 5 5		047

