

Final surface contours based on A.H.D. datum at an interval of 0.5m. shown as: ---- 59.5---

Final surface level shown as:-

ADDITIONAL NOTES:

relevant legislation

Bradlees Meinhardt.

surface.

The LOT dimensions and area shown hereon are subject to

final field survey and also to the requirements of Council and any other authority which may have requirements under any

Final surface contours shown hereon have been supplied by

Location of retaining walls are as shown on Engineering design drawings. Their as-constructed location may differ from their design location. Retaining wall heights have

Compaction of any fill material placed on this site shall be

completed to level one inspection and testing services in

Depth of fill values are calculated to the pre-development

Copyright © Queensland Surveying Pty Ltd a Veris

been supplied by Bradlees Meinhardt.

accordance with AS3798-2007.

Company 14/5/2018.

Where applicable, areas to be filled are shown as:

Depth of fill, in metres, shown as:- +1.9

Retaining wall and retaining wall height, shown on the lower side of the wall, have been drawn from plans supplied by Bradlees Meinhardt shown as:

(1.2)

FLAGSTONE PRECINCT 1 STAGE 1Q

PEET FLAGSTONE CITY PTY LTD

IMPORTANT NOTES:

(These notes are an integral part of this plan)

This plan has been prepared for PEET FLAGSTONE CITY PTY LTD for the purposes of A Disclosure Plan Under the Land Sales Act 1984 (as amended).

It is not to be used by any other person or corporation or for any other purposes and is subject to the following limitations:

Please refer to the approved Development Application for conditions relating to the LOT and to approved Operational Works drawings for services location and possible easements.

THESE DESIGNS AND DRAWINGS ARE COPYRIGHT AND ARE NOT TO BE USED OR REPRODUCED WITHOUT THE WRITTEN PERMISSION OF VERIS

Data Sources Cadastral Boundaries 30109-LC-Master(BB) FS94 2014.dwg GUID9-LC-Master(BB) F594 2014.dwg
Final Surface Contours
20180416 Stage 1X Des Tin.dwg
Pre-development Surface
THG survey 24/11/2016.

Α	Original	14.05.2018	RCS
Issue	Revisions	Date	Drawn

FLAGSTONE I ocality: Local Authority LOGAN CITY COUNCIL Horizontal Meridian: MGA Vide IS221510 Vertical Level Datum: AHD D

1:250 @ A4 Scale: Bradlees Meinhardt Designed Drawn: PCS Checked: MMR

21 Jun, 2018 Plot Date: Computer File Ref: 30109-St1Q-DP(A).dwg

DISCLOSURE PLAN of Proposed LOT 504 being part of

Lot 908 on SP300639









BRISBANE (07) 3666 4700

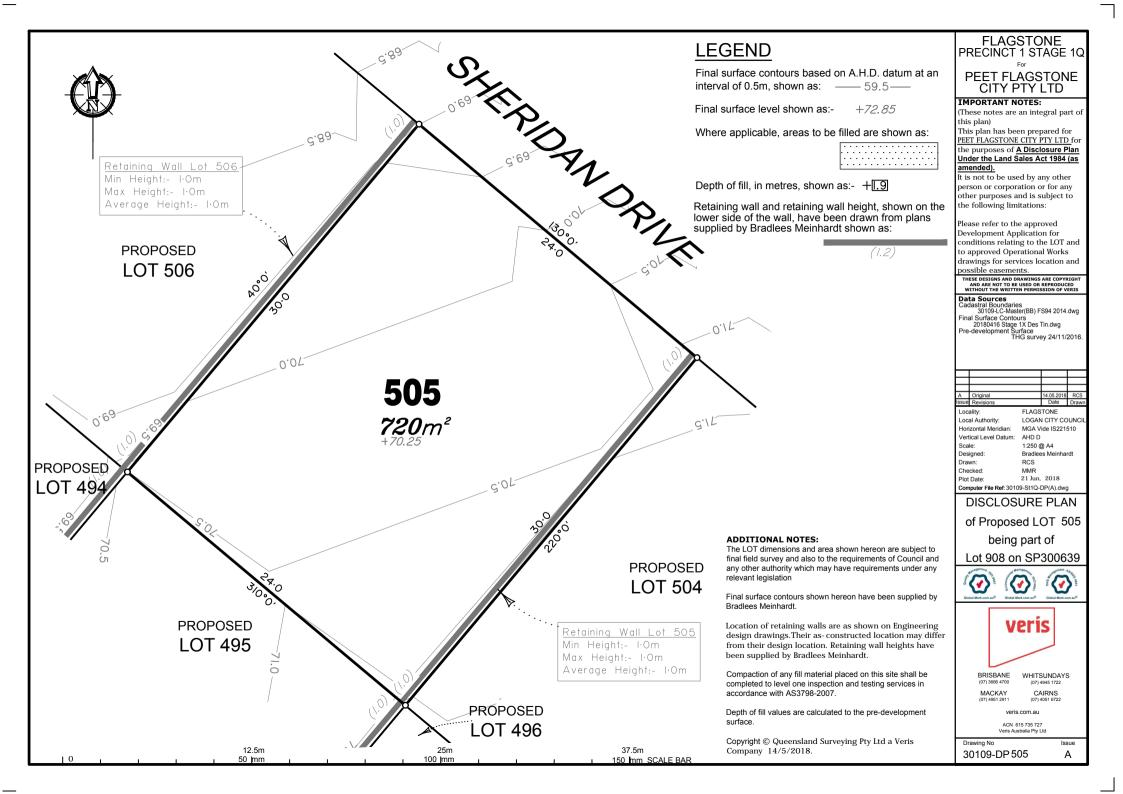
WHITSUNDAYS CAIRNS

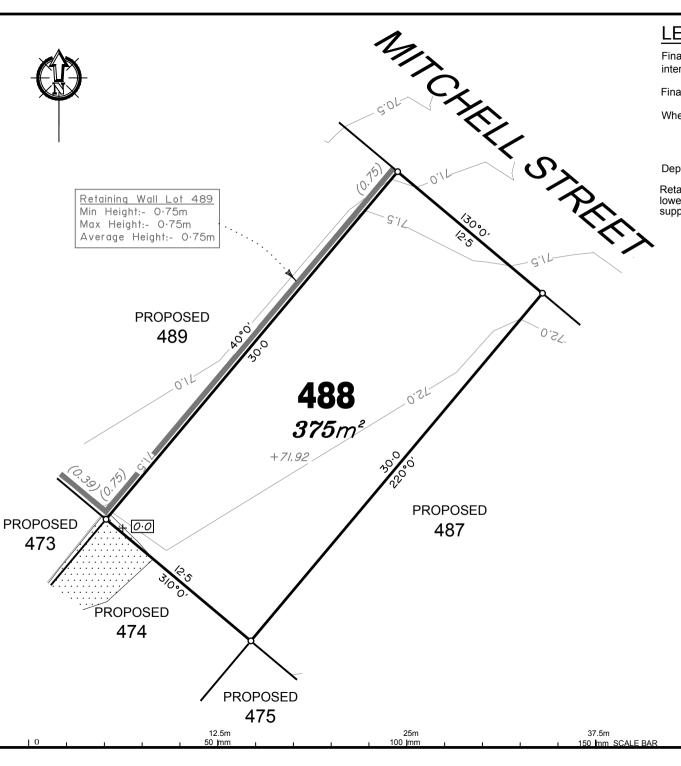
MACKAY

Issue

ACN 615 735 727

Drawing No





Final surface contours based on A.H.D. datum at an interval of 0.5m. shown as: ---- 59.5---

Final surface level shown as: +72.85

Where applicable, areas to be filled are shown as:

Depth of fill, in metres, shown as:- +1.9

Retaining wall and retaining wall height, shown on the lower side of the wall, have been drawn from plans supplied by Bradlees Meinhardt shown as:

(1.2)

FLAGSTONE PRECINCT 1 STAGE 1Q

PEET FLAGSTONE CITY PTY LTD

IMPORTANT NOTES:

(These notes are an integral part of this plan)

This plan has been prepared for PEET FLAGSTONE CITY PTY LTD for the purposes of A Disclosure Plan Under the Land Sales Act 1984 (as amended).

It is not to be used by any other person or corporation or for any other purposes and is subject to the following limitations:

Please refer to the approved Development Application for conditions relating to the LOT and to approved Operational Works drawings for services location and possible easements.

THESE DESIGNS AND DRAWINGS ARE COPYRIGHT AND ARE NOT TO BE USED OR REPRODUCED WITHOUT THE WRITTEN PERMISSION OF VERIS

Data Sources Cadastral Boundaries 30109-LC-Master(BB) FS94 2014.dwg GUID9-LC-Master(BB) F594 2014.dwg
Final Surface Contours
20180416 Stage 1X Des Tin.dwg
Pre-development Surface
THG survey 24/11/2016.

В	Add walls 488-494, 506-515	14.11.2018	RCS
Α	Original	14.05.2018	RCS
Issue	Revisions	Date	Drawn

FLAGSTONE Locality LOGAN CITY COUNCIL Local Authority Horizontal Meridian: MGA Vide IS221510

Vertical Level Datum: AHD D 1:250 @ A4 Scale: Bradlees Meinhardt Designed Drawn: PCS Checked: MMR

22 Nov. 2018 Plot Date: Computer File Ref: 30109-St1Q-DP(C).dwa

DISCLOSURE PLAN

of Proposed LOT 488 being part of

Lot 908 on SP303113







BRISBANE (07) 3666 4700

WHITSUNDAYS

MACKAY

CAIRNS

Issue

ACN 615 735 727

Drawing No 30109-DP 488

Copyright © Veris Australia Pty Ltd 16/10/2018.

been supplied by Bradlees Meinhardt.

accordance with AS3798-2007.

ADDITIONAL NOTES:

relevant legislation

Bradlees Meinhardt.

surface.

The LOT dimensions and area shown hereon are subject to

final field survey and also to the requirements of Council and any other authority which may have requirements under any

Final surface contours shown hereon have been supplied by

Location of retaining walls are as shown on Engineering

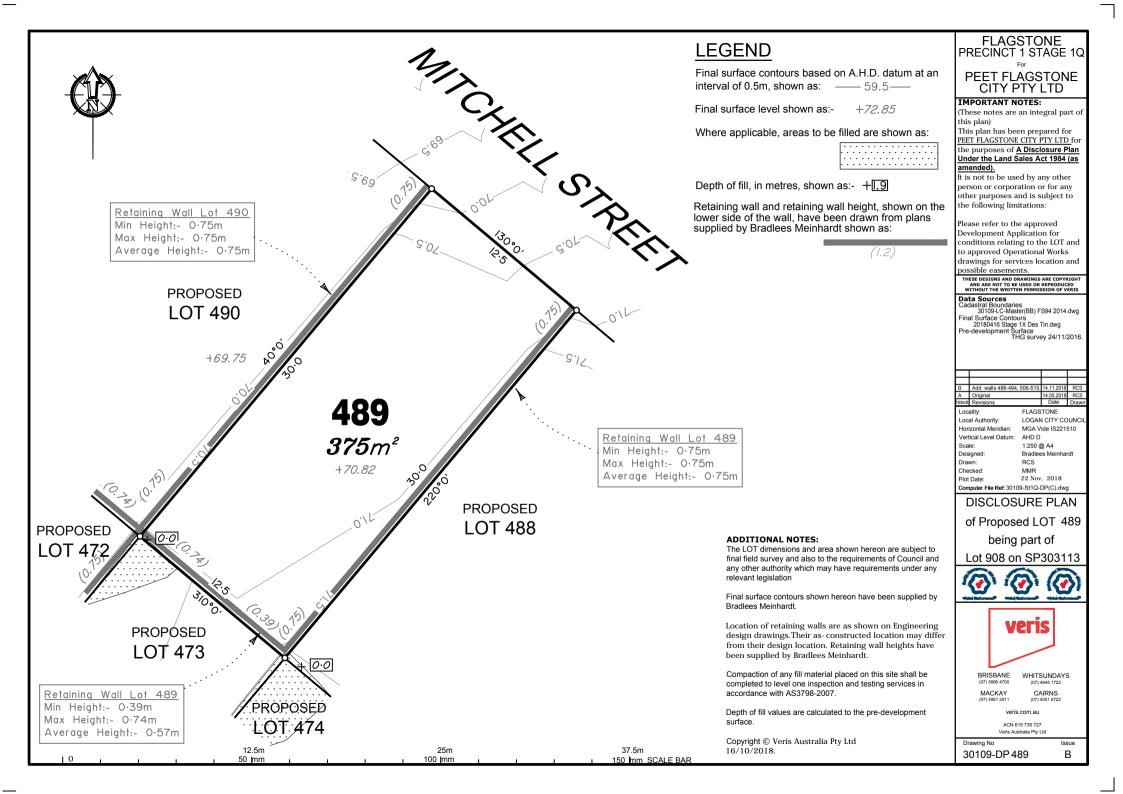
from their design location. Retaining wall heights have

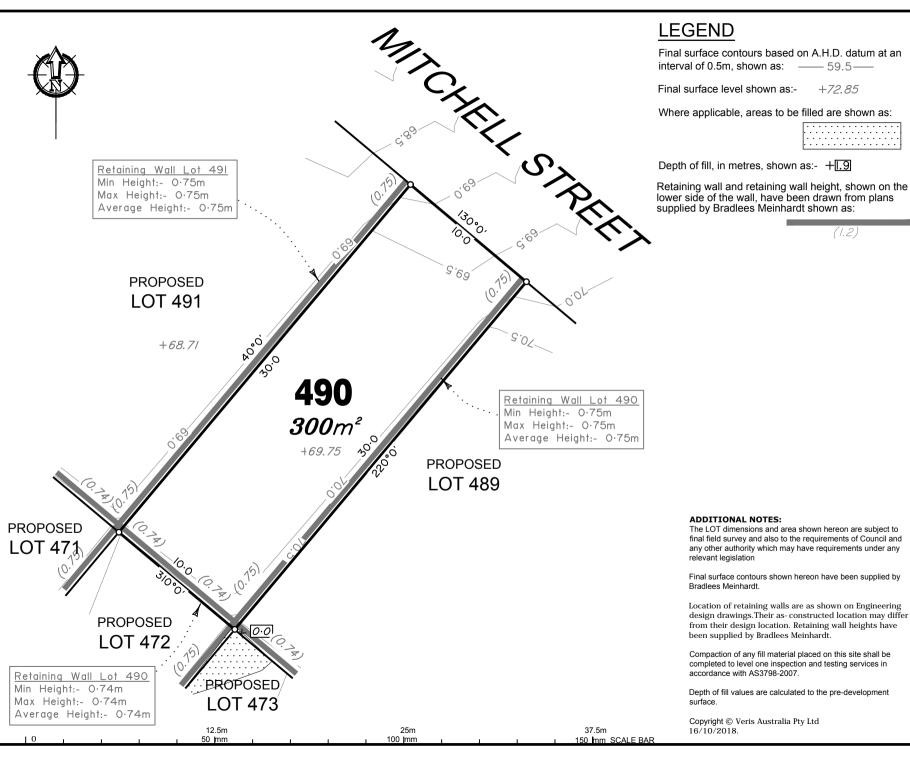
Compaction of any fill material placed on this site shall be

completed to level one inspection and testing services in

Depth of fill values are calculated to the pre-development

design drawings. Their as-constructed location may differ





Final surface contours based on A.H.D. datum at an interval of 0.5m. shown as: ---- 59.5---

Final surface level shown as: +72.85

Where applicable, areas to be filled are shown as:

Depth of fill, in metres, shown as:- +1.9

Retaining wall and retaining wall height, shown on the lower side of the wall, have been drawn from plans supplied by Bradlees Meinhardt shown as:

(1.2)

FLAGSTONE PRECINCT 1 STAGE 1Q

PEET FLAGSTONE CITY PTY LTD

IMPORTANT NOTES:

(These notes are an integral part of this plan)

This plan has been prepared for PEET FLAGSTONE CITY PTY LTD for the purposes of A Disclosure Plan Under the Land Sales Act 1984 (as amended).

It is not to be used by any other person or corporation or for any other purposes and is subject to the following limitations:

Please refer to the approved Development Application for conditions relating to the LOT and to approved Operational Works drawings for services location and possible easements.

THESE DESIGNS AND DRAWINGS ARE COPYRIGHT AND ARE NOT TO BE USED OR REPRODUCED WITHOUT THE WRITTEN PERMISSION OF VERIS

Data Sources Cadastral Boundaries 30109-LC-Master(BB) FS94 2014.dwg GUID9-LC-Master(BB) F594 2014.dwg
Final Surface Contours
20180416 Stage 1X Des Tin.dwg
Pre-development Surface
THG survey 24/11/2016.

В	Add walls 488-494, 506-515	14.11.2018	RCS
Α	Original	14.05.2018	RCS
Issue	Revisions	Date	Drawn
Locality: FLAGS		TONE	

Local Authority LOGAN CITY COUNCI Horizontal Meridian: MGA Vide IS221510

Vertical Level Datum: AHD D 1:250 @ A4 Scale: Bradlees Meinhardt Designed Drawn: PCS Checked MMR

22 Nov. 2018 Computer File Ref: 30109-St1Q-DP(C).dwa

DISCLOSURE PLAN of Proposed LOT 490 being part of

Lot 908 on SP303113







BRISBANE (07) 3666 4700

WHITSUNDAYS

Issue

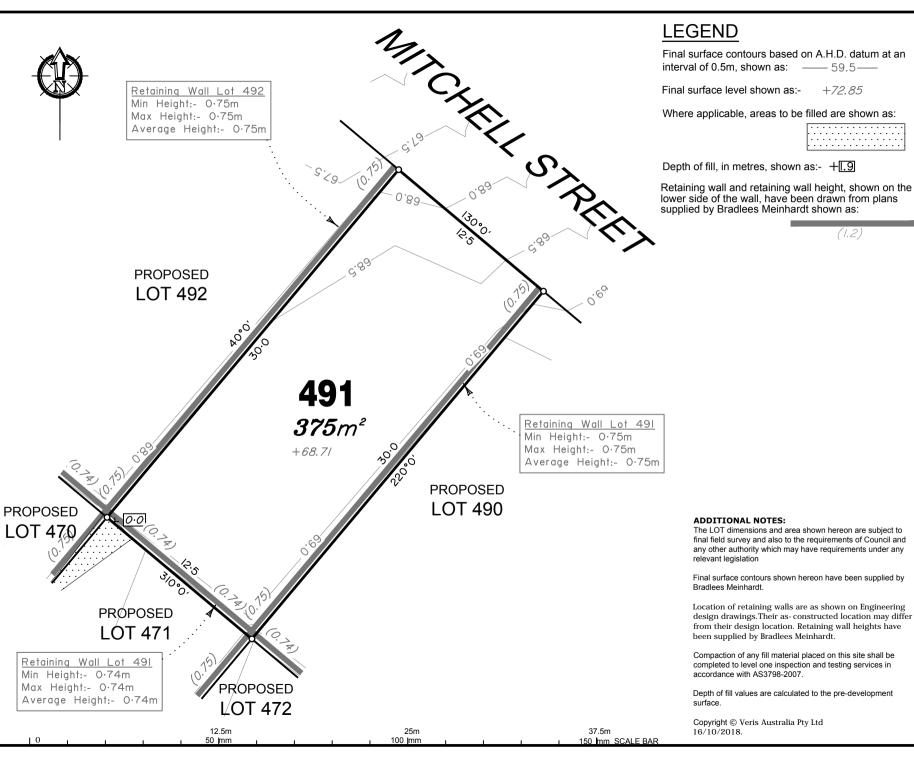
MACKAY CAIRNS

ACN 615 735 727

Drawing No 30109-DP 490

Depth of fill values are calculated to the pre-development surface.

Copyright © Veris Australia Pty Ltd 16/10/2018.



Final surface contours based on A.H.D. datum at an interval of 0.5m. shown as: ---- 59.5---

Final surface level shown as: +72.85

Where applicable, areas to be filled are shown as:

Depth of fill, in metres, shown as:- +1.9

Retaining wall and retaining wall height, shown on the lower side of the wall, have been drawn from plans supplied by Bradlees Meinhardt shown as:

(1.2)

FLAGSTONE PRECINCT 1 STAGE 1Q

PEET FLAGSTONE CITY PTY LTD

IMPORTANT NOTES:

(These notes are an integral part of this plan)

This plan has been prepared for PEET FLAGSTONE CITY PTY LTD for the purposes of A Disclosure Plan Under the Land Sales Act 1984 (as amended).

It is not to be used by any other person or corporation or for any other purposes and is subject to the following limitations:

Please refer to the approved Development Application for conditions relating to the LOT and to approved Operational Works drawings for services location and possible easements.

THESE DESIGNS AND DRAWINGS ARE COPYRIGHT AND ARE NOT TO BE USED OR REPRODUCED WITHOUT THE WRITTEN PERMISSION OF VERIS

Data Sources
Cadastral Boundaries
30104-LC-Master(BB) FS94 2014.dwg
Final Surface Contours
20180416 Stage 1X Des Tin.dwg
Pre-development Surface
THG surrey 24/11/2016.

В	Add walls 488-494, 506-515	14.11.2018	RCS
Α	Original	14.05.2018	RCS
Issue	Revisions	Date	Drawn

FLAGSTONE I ocality: Local Authority LOGAN CITY COUNCI Horizontal Meridian: MGA Vide IS221510

Vertical Level Datum: AHD D 1:250 @ A4 Scale: Bradlees Meinhardt Designed Drawn: PCS Checked MMR

22 Nov. 2018 Plot Date: Computer File Ref: 30109-St1Q-DP(C).dwa

DISCLOSURE PLAN of Proposed LOT 491 being part of

Lot 908 on SP303113







BRISBANE (07) 3666 4700

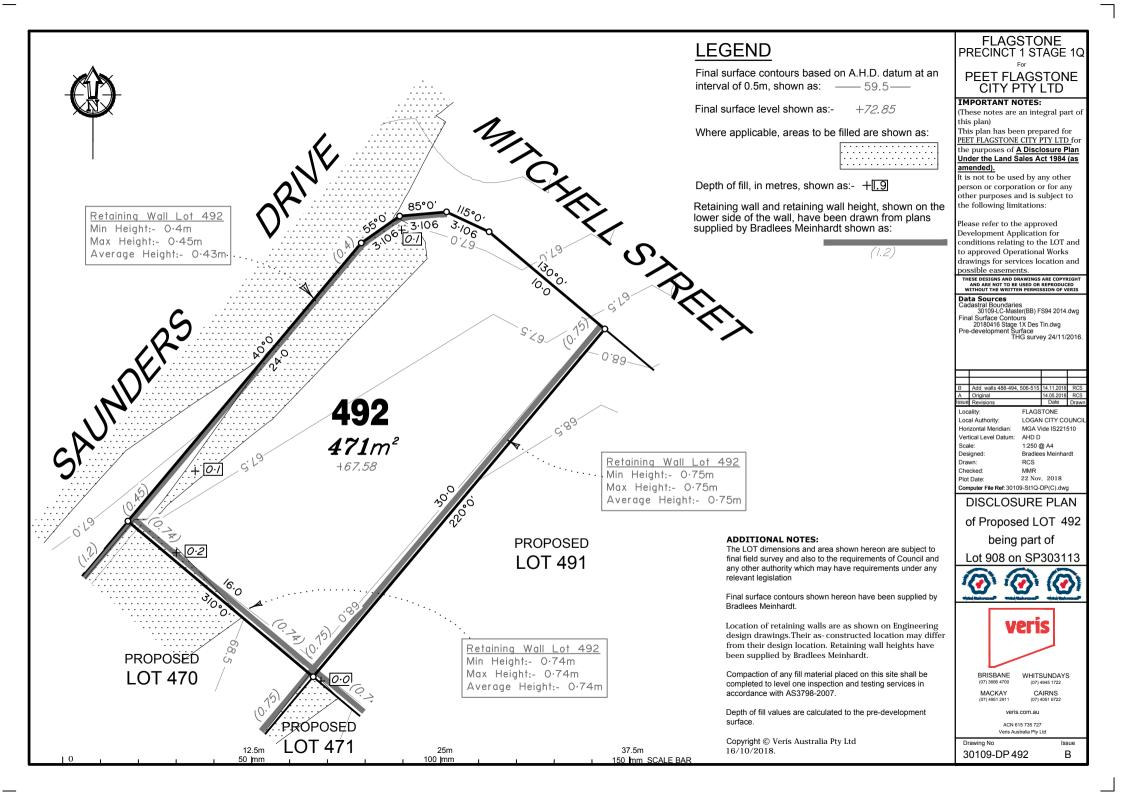
WHITSUNDAYS

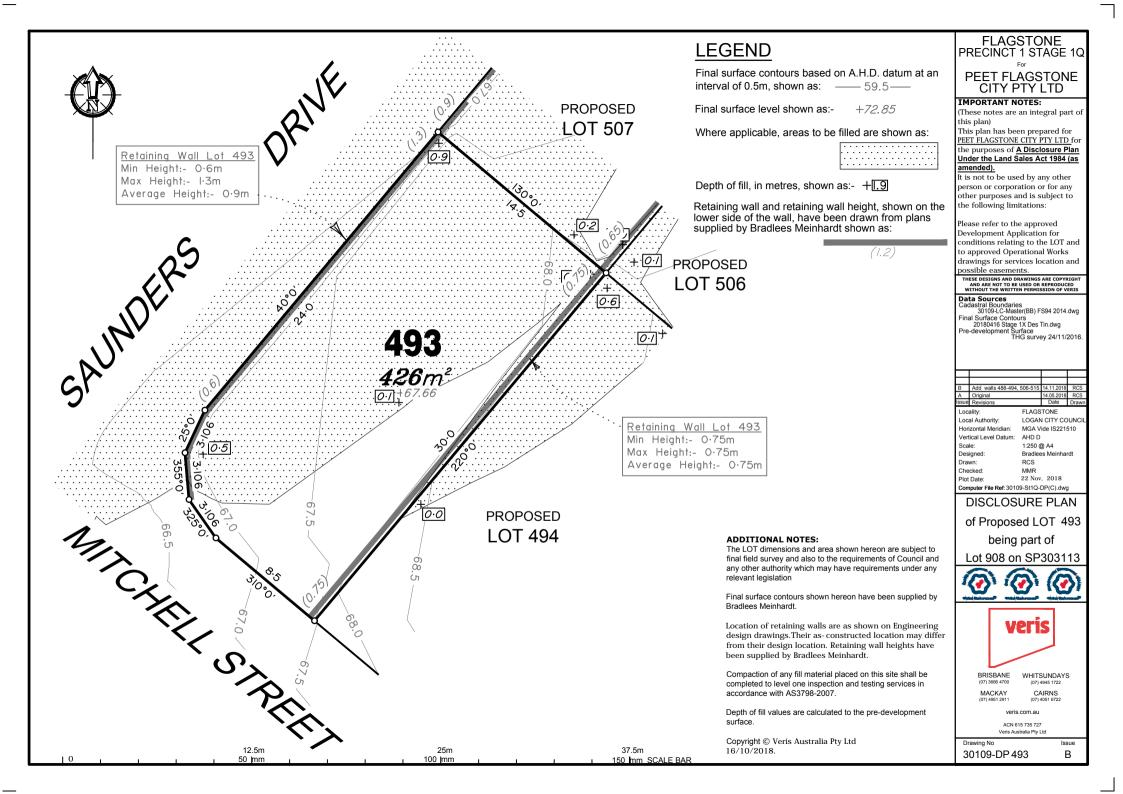
Issue

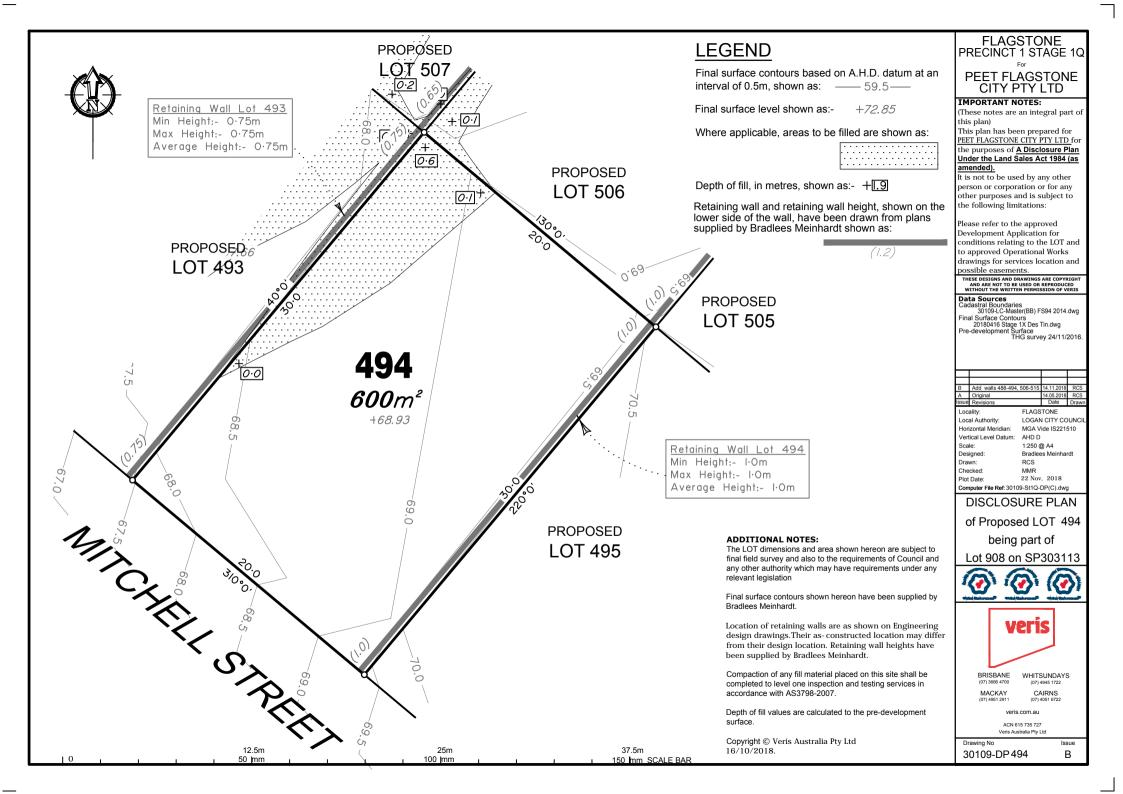
MACKAY CAIRNS

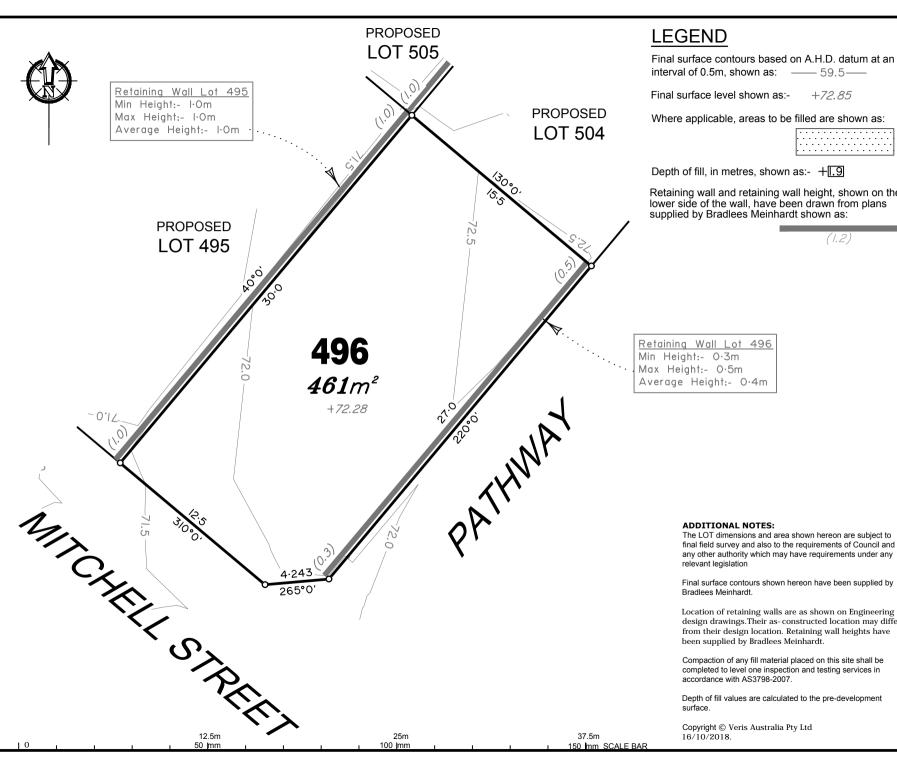
ACN 615 735 727

Drawing No









Final surface contours based on A.H.D. datum at an interval of 0.5m. shown as: ---- 59.5---

Where applicable, areas to be filled are shown as:

Retaining wall and retaining wall height, shown on the lower side of the wall, have been drawn from plans supplied by Bradlees Meinhardt shown as:

The LOT dimensions and area shown hereon are subject to final field survey and also to the requirements of Council and any other authority which may have requirements under any

Final surface contours shown hereon have been supplied by

design drawings. Their as-constructed location may differ from their design location. Retaining wall heights have

completed to level one inspection and testing services in

FLAGSTONE PRECINCT 1 STAGE 1Q

PEET FLAGSTONE CITY PTY LTD

IMPORTANT NOTES:

(These notes are an integral part of this plan)

This plan has been prepared for PEET FLAGSTONE CITY PTY LTD for the purposes of A Disclosure Plan Under the Land Sales Act 1984 (as amended).

It is not to be used by any other person or corporation or for any other purposes and is subject to the following limitations:

Please refer to the approved Development Application for conditions relating to the LOT and to approved Operational Works drawings for services location and possible easements.

THESE DESIGNS AND DRAWINGS ARE COPYRIGHT AND ARE NOT TO BE USED OR REPRODUCED WITHOUT THE WRITTEN PERMISSION OF VERIS

Data Sources Cadastral Boundaries 30109-LC-Master(BB) FS94 2014.dwg

GUID9-LC-Master(BB) F594 2014.dwg
Final Surface Contours
20180416 Stage 1X Des Tin.dwg
Pre-development Surface
THG survey 24/11/2016.

Pad Levels & Retaining Walls C1-S1O-CIL-130D

В	Remove walls, add wall 496	16.10.2018	RCS
Α	Original	14.05.2018	RCS
Issue	Revisions	Date	Drawn
1.00	alita EL ACC	TONE	

Local Authority LOGAN CITY COUNCIL Horizontal Meridian: MGA Vide IS221510

Vertical Level Datum: AHD D 1:250 @ A4 Scale: Bradlees Meinhardt Designed Drawn: PCS Checked: MMR

18 Oct, 2018 Plot Date: Computer File Ref: 30109-St1Q-DP(B).dwg

DISCLOSURE PLAN of Proposed LOT 496 being part of

Lot 908 on SP300639







WHITSUNDAYS

Issue

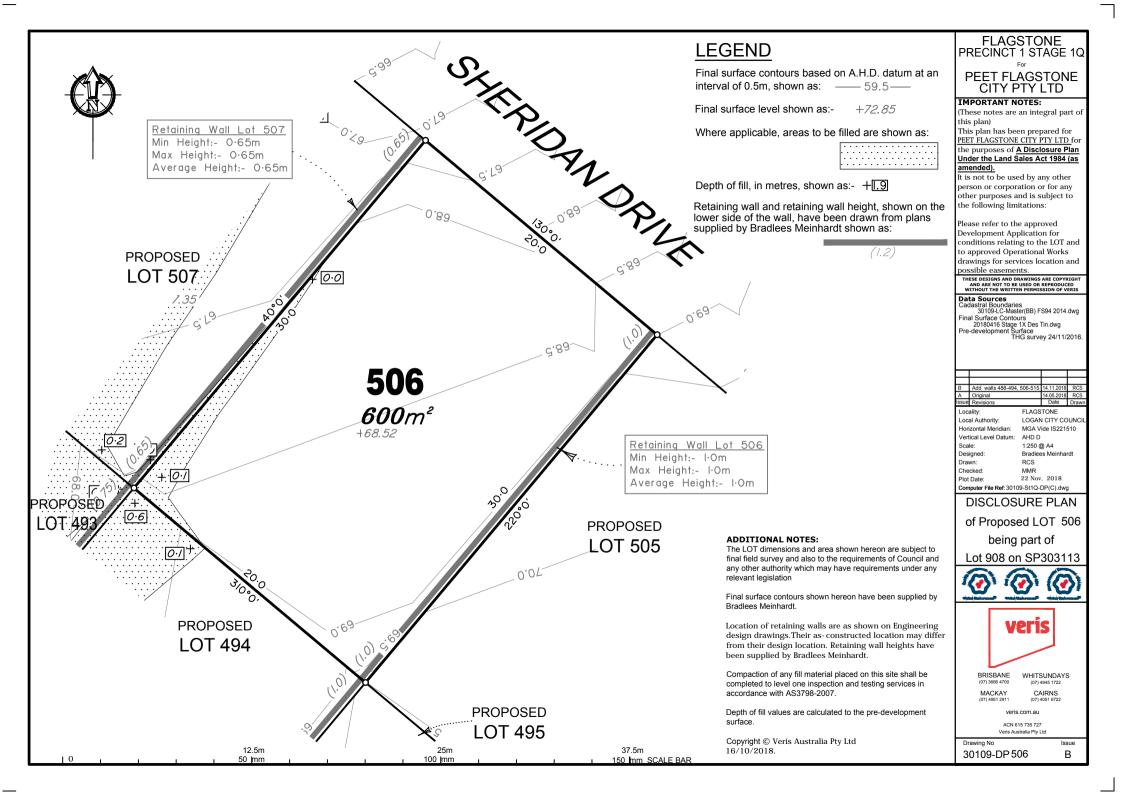


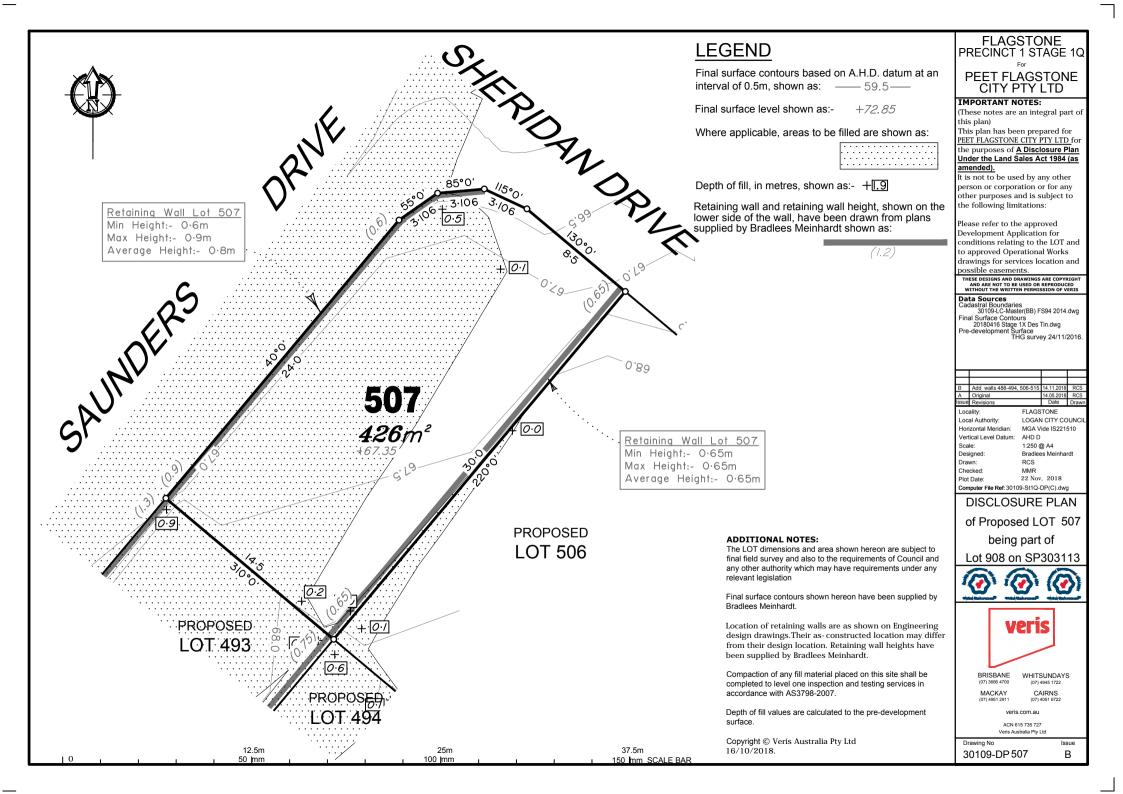
BRISBANE (07) 3666 4700

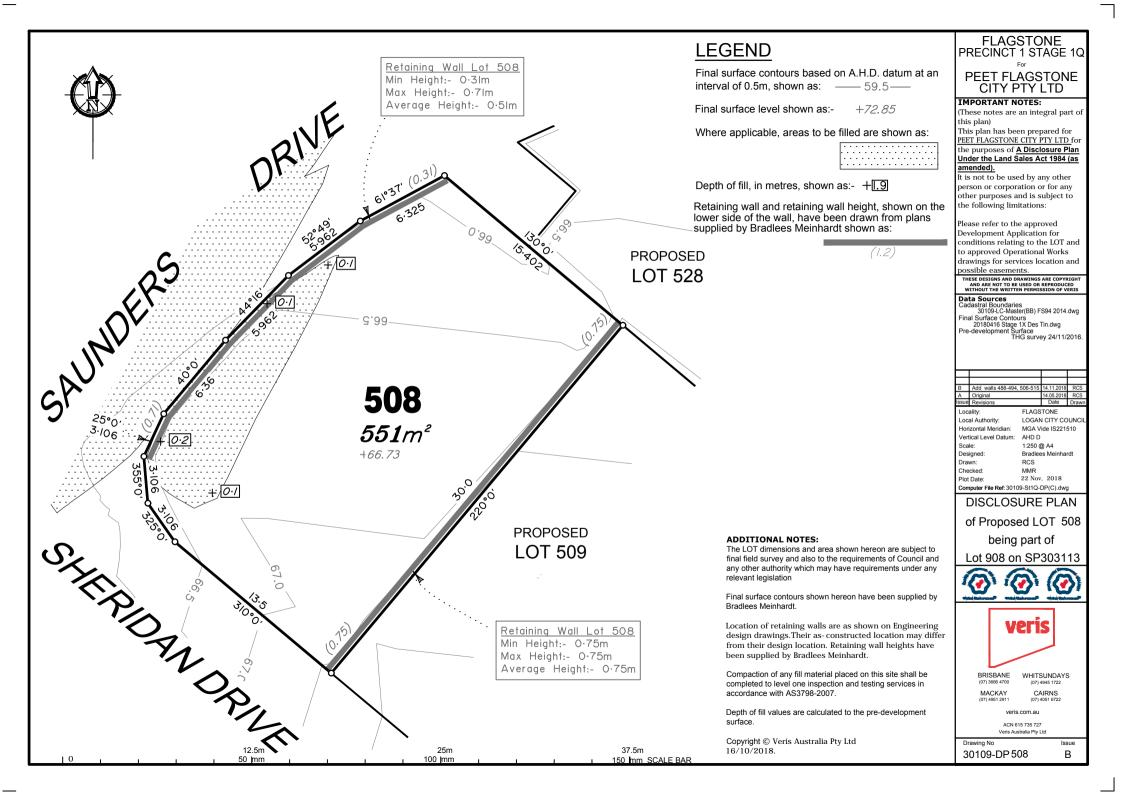
MACKAY CAIRNS

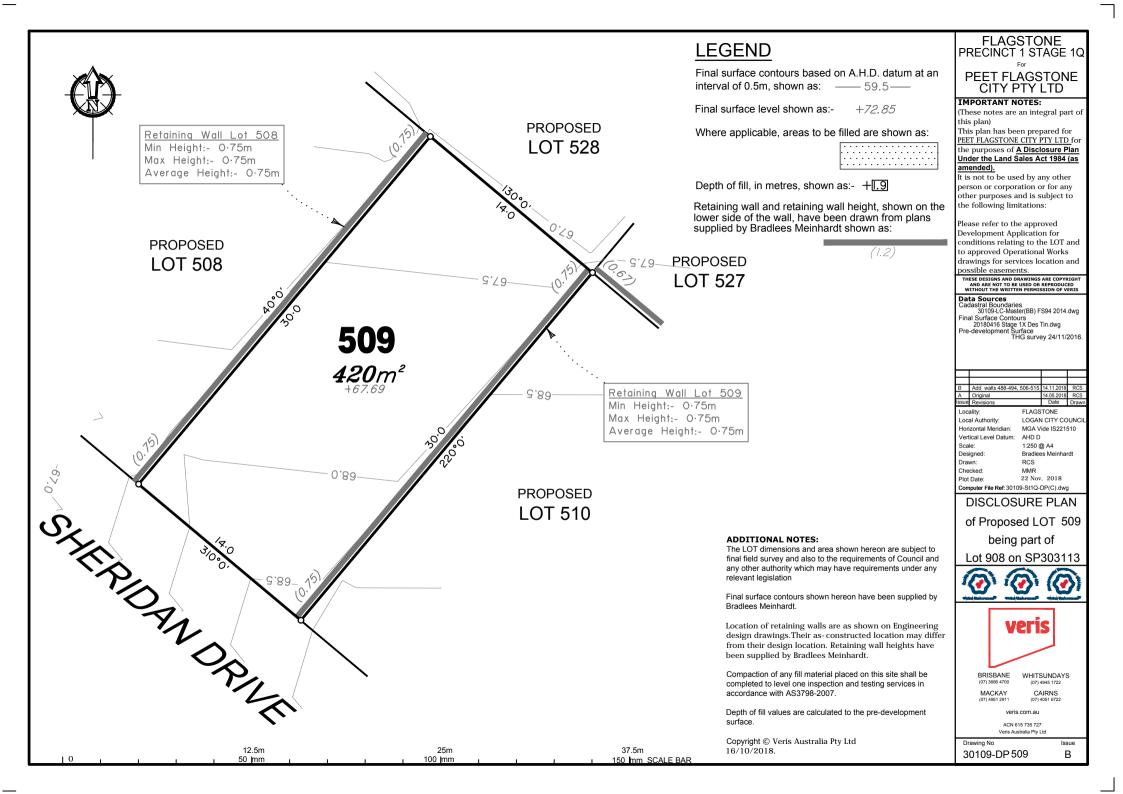
ACN 615 735 727

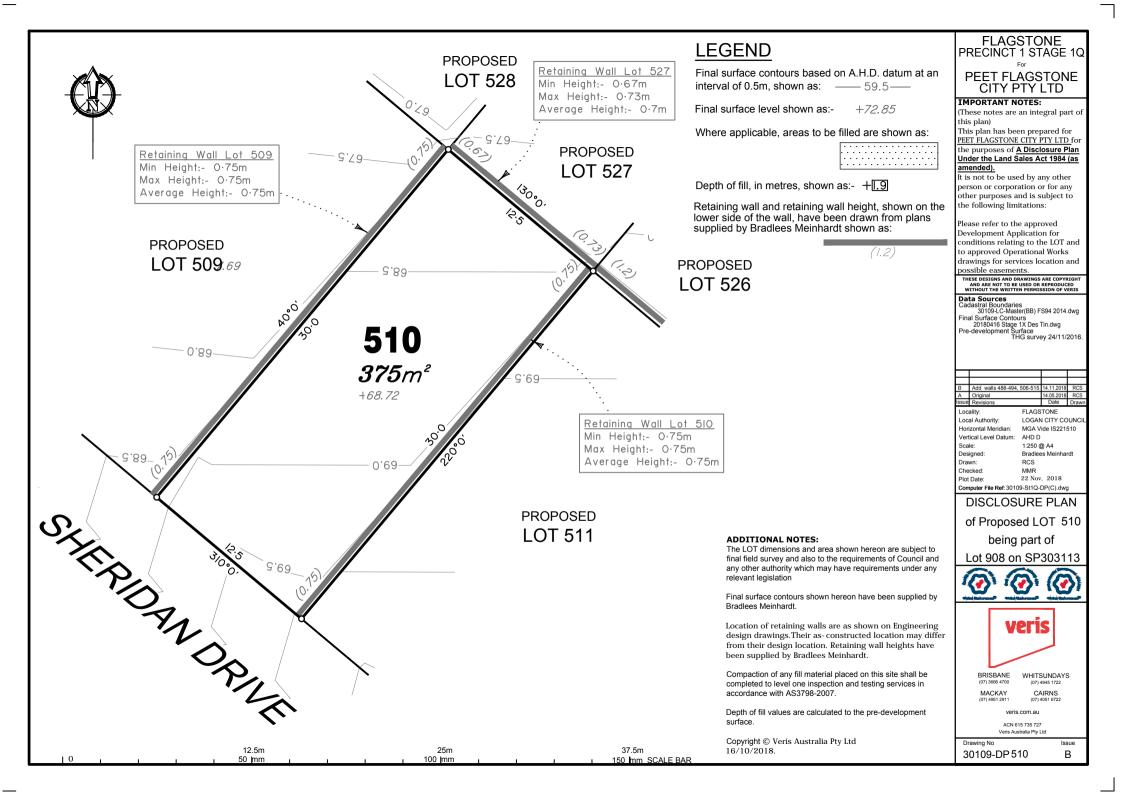
Drawing No

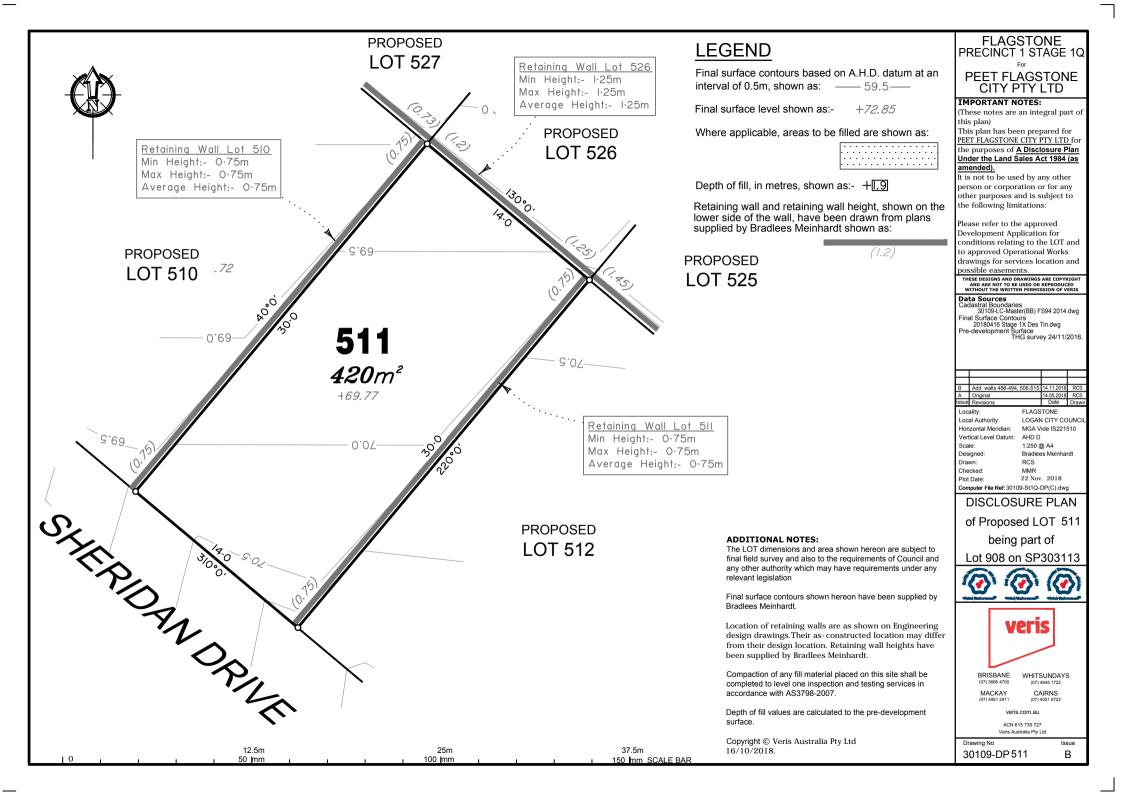


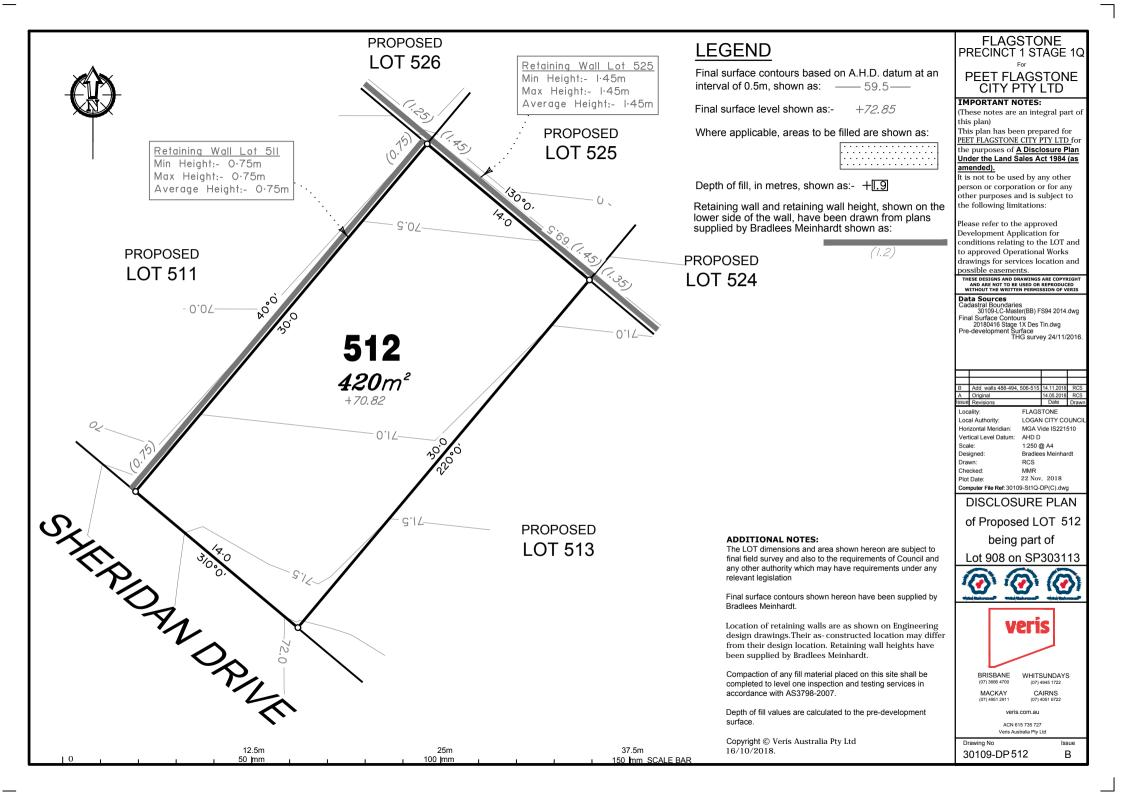


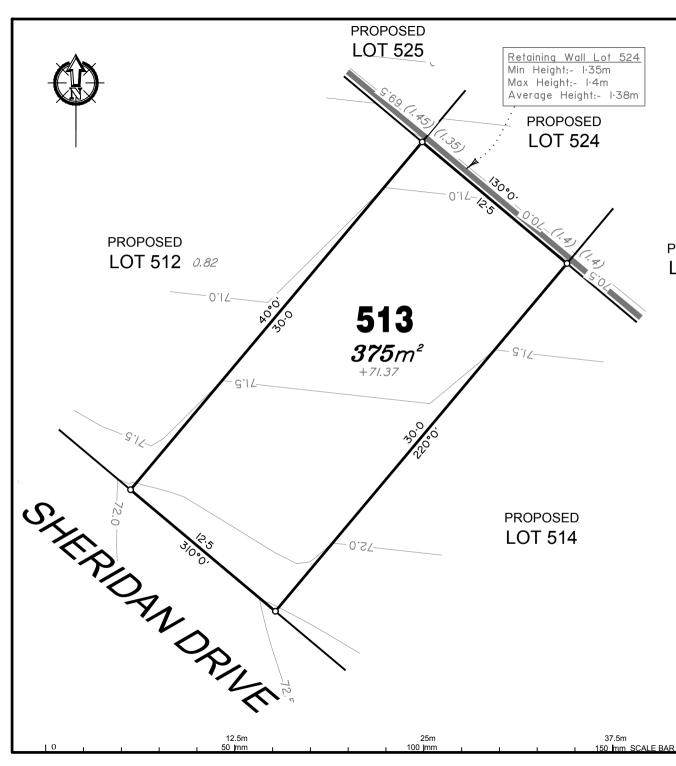












Final surface contours based on A.H.D. datum at an interval of 0.5m. shown as: ---- 59.5---

Final surface level shown as: +72.85

Where applicable, areas to be filled are shown as:

(1.2)

Depth of fill, in metres, shown as:- +1.91

Retaining wall and retaining wall height, shown on the lower side of the wall, have been drawn from plans supplied by Bradlees Meinhardt shown as:

PROPOSED LOT 523

FLAGSTONE PRECINCT 1 STAGE 1Q

PEET FLAGSTONE CITY PTY LTD

IMPORTANT NOTES:

(These notes are an integral part of this plan)

This plan has been prepared for PEET FLAGSTONE CITY PTY LTD for the purposes of A Disclosure Plan Under the Land Sales Act 1984 (as amended).

It is not to be used by any other person or corporation or for any other purposes and is subject to the following limitations:

Please refer to the approved Development Application for conditions relating to the LOT and to approved Operational Works drawings for services location and possible easements.

THESE DESIGNS AND DRAWINGS ARE COPYRIGHT AND ARE NOT TO BE USED OR REPRODUCED WITHOUT THE WRITTEN PERMISSION OF VERIS

Data Sources Cadastral Boundaries 30109-LC-Master(BB) FS94 2014.dwg GUID9-LC-Master(BB) F594 2014.dwg
Final Surface Contours
20180416 Stage 1X Des Tin.dwg
Pre-development Surface
THG survey 24/11/2016.

В	Add walls 488-494, 506-515	14.11.2018	RCS
Α		14.05.2018	RCS
Issu	Revisions	Date	Drawn

FLAGSTONE I ocality: LOGAN CITY COUNCIL Local Authority Horizontal Meridian: MGA Vide IS221510

Vertical Level Datum: AHD D 1:250 @ A4 Scale: Bradlees Meinhardt Designed Drawn: PCS Checked: MMR

22 Nov. 2018 Computer File Ref: 30109-St1Q-DP(C).dwa

DISCLOSURE PLAN

of Proposed LOT 513 being part of

Lot 908 on SP303113









BRISBANE (07) 3666 4700

WHITSUNDAYS CAIRNS

MACKAY

Issue

ACN 615 735 727

Drawing No

30109-DP 513

ADDITIONAL NOTES:

The LOT dimensions and area shown hereon are subject to final field survey and also to the requirements of Council and any other authority which may have requirements under any relevant legislation

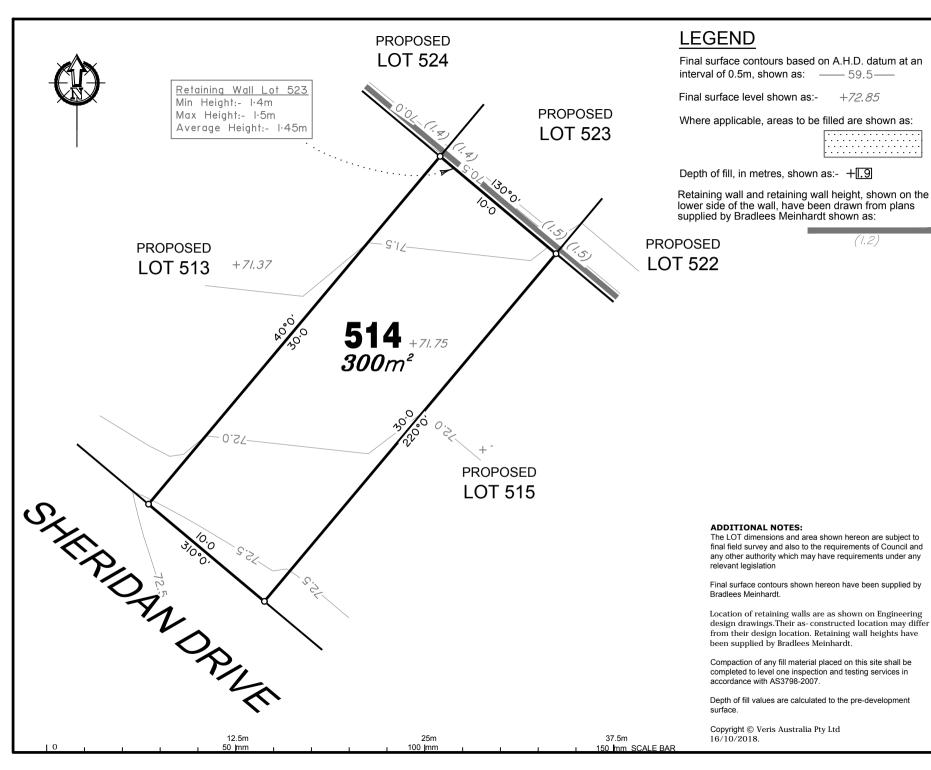
Final surface contours shown hereon have been supplied by Bradlees Meinhardt.

Location of retaining walls are as shown on Engineering design drawings. Their as-constructed location may differ from their design location. Retaining wall heights have been supplied by Bradlees Meinhardt.

Compaction of any fill material placed on this site shall be completed to level one inspection and testing services in accordance with AS3798-2007.

Depth of fill values are calculated to the pre-development surface.

Copyright © Veris Australia Pty Ltd 16/10/2018.



Final surface contours based on A.H.D. datum at an interval of 0.5m. shown as: ---- 59.5---

Final surface level shown as: +72.85

Where applicable, areas to be filled are shown as:

Depth of fill, in metres, shown as:- +1.91

Retaining wall and retaining wall height, shown on the lower side of the wall, have been drawn from plans supplied by Bradlees Meinhardt shown as:

(1.2)

FLAGSTONE PRECINCT 1 STAGE 1Q

PEET FLAGSTONE CITY PTY LTD

IMPORTANT NOTES:

(These notes are an integral part of this plan)

This plan has been prepared for PEET FLAGSTONE CITY PTY LTD for the purposes of A Disclosure Plan Under the Land Sales Act 1984 (as amended).

It is not to be used by any other person or corporation or for any other purposes and is subject to the following limitations:

Please refer to the approved Development Application for conditions relating to the LOT and to approved Operational Works drawings for services location and possible easements.

THESE DESIGNS AND DRAWINGS ARE COPYRIGHT AND ARE NOT TO BE USED OR REPRODUCED WITHOUT THE WRITTEN PERMISSION OF VERIS

Data Sources
Cadastral Boundaries
30104-LC-Master(BB) FS94 2014.dwg
Final Surface Contours
20180416 Stage 1X Des Tin.dwg
Pre-development Surface
THG surrey 24/11/2016.

В	Add walls 488-494, 506-515	14.11.2018	RCS
Α	Original	14.05.2018	RCS
Issue	Revisions	Date	Drawn
		TONE	

FLAGSTONE Local Authority LOGAN CITY COUNCIL Horizontal Meridian: MGA Vide IS221510

Vertical Level Datum: AHD D 1:250 @ A4 Scale: Bradlees Meinhardt Designed Drawn: PCS Checked: MMR

22 Nov. 2018 Plot Date:

Computer File Ref: 30109-St1Q-DP(C).dwa

DISCLOSURE PLAN of Proposed LOT 514 being part of

Lot 908 on SP303113







BRISBANE (07) 3666 4700

WHITSUNDAYS

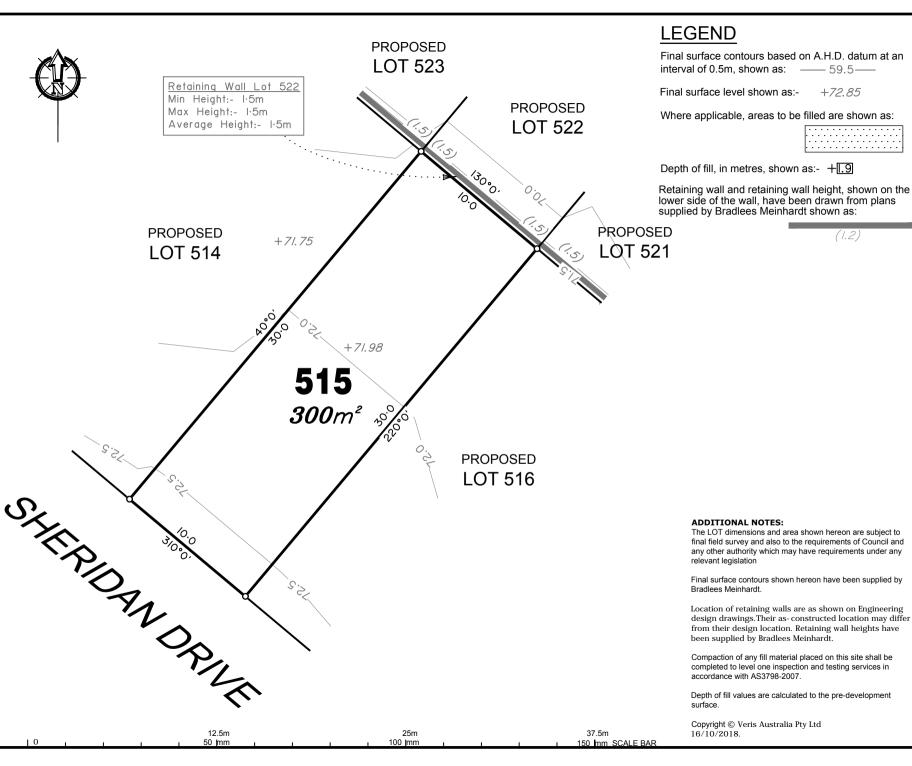
MACKAY

CAIRNS

Issue

ACN 615 735 727

Drawing No



Final surface contours based on A.H.D. datum at an

lower side of the wall, have been drawn from plans

The LOT dimensions and area shown hereon are subject to final field survey and also to the requirements of Council and any other authority which may have requirements under any

design drawings. Their as-constructed location may differ from their design location. Retaining wall heights have

completed to level one inspection and testing services in

FLAGSTONE PRECINCT 1 STAGE 1Q

PEET FLAGSTONE CITY PTY LTD

IMPORTANT NOTES:

(These notes are an integral part of this plan)

This plan has been prepared for PEET FLAGSTONE CITY PTY LTD for the purposes of A Disclosure Plan Under the Land Sales Act 1984 (as amended).

It is not to be used by any other person or corporation or for any other purposes and is subject to the following limitations:

Please refer to the approved Development Application for conditions relating to the LOT and to approved Operational Works drawings for services location and possible easements.

THESE DESIGNS AND DRAWINGS ARE COPYRIGHT AND ARE NOT TO BE USED OR REPRODUCED WITHOUT THE WRITTEN PERMISSION OF VERIS

Data Sources Cadastral Boundaries 30109-LC-Master(BB) FS94 2014.dwg GUID9-LC-Master(BB) F594 2014.dwg
Final Surface Contours
20180416 Stage 1X Des Tin.dwg
Pre-development Surface
THG survey 24/11/2016.

В	Add walls 488-494, 506-515	14.11.2018	RCS
Α	Original	14.05.2018	RCS
legue	Devisions	Date	Drawn

FLAGSTONE I ocality: Local Authority LOGAN CITY COUNC Horizontal Meridian: MGA Vide IS221510

Vertical Level Datum: AHD D 1:250 @ A4 Scale: Bradlees Meinhardt Designed Drawn: PCS Checked: MMR

22 Nov. 2018 Plot Date: Computer File Ref: 30109-St1Q-DP(C).dwa

DISCLOSURE PLAN of Proposed LOT 515 being part of

Lot 908 on SP303113







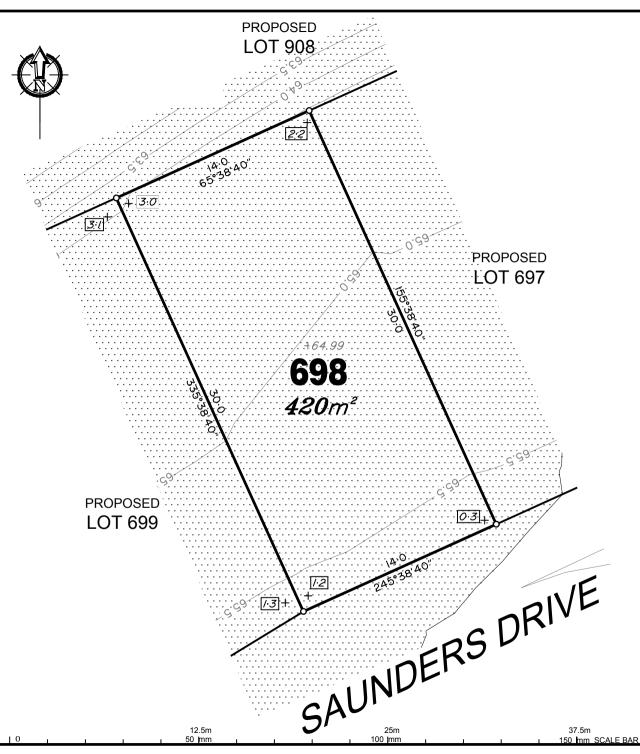
BRISBANE (07) 3666 4700

WHITSUNDAYS MACKAY CAIRNS

ACN 615 735 727

Issue

Drawing No



Final surface contours based on A.H.D. datum at an interval of 0.5m. shown as: ---- 59.5---

Final surface level shown as:-

Where applicable, areas to be filled are shown as:

Depth of fill, in metres, shown as:- +1.91

Retaining wall and retaining wall height, shown on the lower side of the wall, have been drawn from plans supplied by Bradlees Meinhardt shown as:

FLAGSTONE PRECINCT 1 STAGE 1Q

PEET FLAGSTONE CITY PTY LTD

IMPORTANT NOTES:

(These notes are an integral part of this plan)

This plan has been prepared for PEET FLAGSTONE CITY PTY LTD for the purposes of A Disclosure Plan Under the Land Sales Act 1984 (as amended).

It is not to be used by any other person or corporation or for any other purposes and is subject to the following limitations:

Please refer to the approved Development Application for conditions relating to the LOT and to approved Operational Works drawings for services location and possible easements.

THESE DESIGNS AND DRAWINGS ARE COPYRIGHT AND ARE NOT TO BE USED OR REPRODUCED WITHOUT THE WRITTEN PERMISSION OF VERIS

Data Sources Cadastral Boundaries 30109-LC-Master(BB) FS94 2014.dwg GUID9-LC-Master(BB) F594 2014.dwg
Final Surface Contours
20180416 Stage 1X Des Tin.dwg
Pre-development Surface
THG survey 24/11/2016.

В	Remove walls, add wall 496	16.10.2018	RCS
Α	Original	14.05.2018	RCS
Issue	Revisions	Date	Drawn

FLAGSTONE Locality Local Authority LOGAN CITY COUNCIL Horizontal Meridian: MGA Vide IS221510

Vertical Level Datum: AHD D 1:250 @ A4 Scale: Bradlees Meinhardt Designed Drawn: PCS Checked: MMR

18 Oct, 2018 Plot Date: Computer File Ref: 30109-St1Q-DP(B).dwg

DISCLOSURE PLAN of Proposed LOT 698

being part of Lot 908 on SP300639







WHITSUNDAYS

BRISBANE (07) 3666 4700

MACKAY CAIRNS

ACN 615 735 727

Drawing No

30109-DP698

ADDITIONAL NOTES:

The LOT dimensions and area shown hereon are subject to final field survey and also to the requirements of Council and any other authority which may have requirements under any relevant legislation

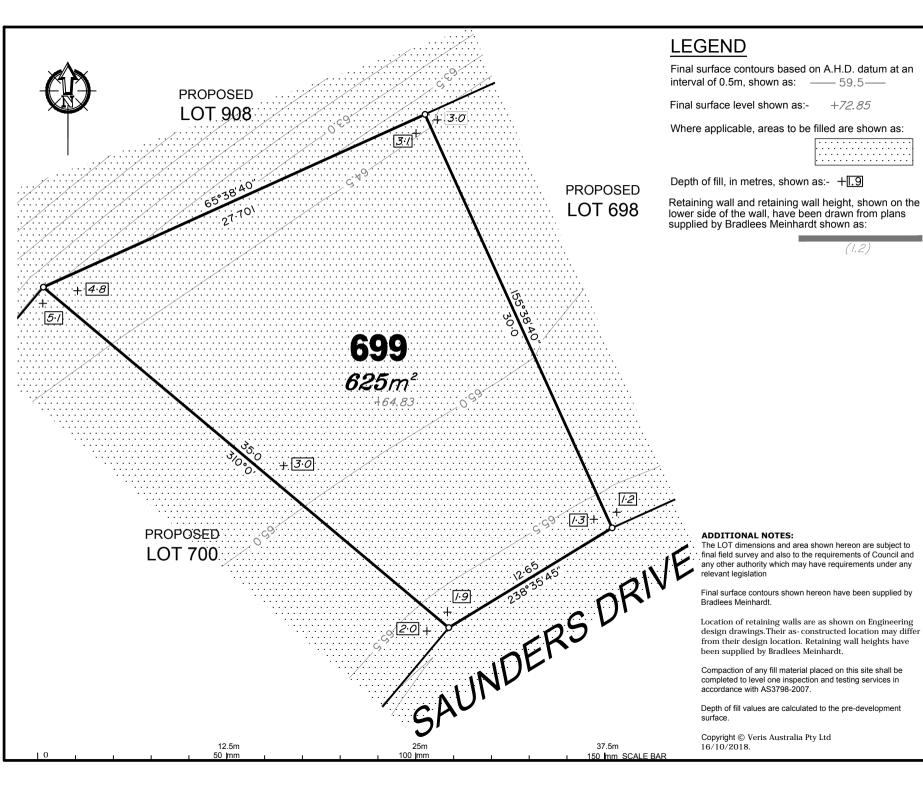
Final surface contours shown hereon have been supplied by Bradlees Meinhardt.

Location of retaining walls are as shown on Engineering design drawings. Their as-constructed location may differ from their design location. Retaining wall heights have been supplied by Bradlees Meinhardt.

Compaction of any fill material placed on this site shall be completed to level one inspection and testing services in accordance with AS3798-2007.

Depth of fill values are calculated to the pre-development surface.

Copyright © Veris Australia Pty Ltd 16/10/2018.



PEET FLAGSTONE CITY PTY LTD

IMPORTANT NOTES:

(These notes are an integral part of this plan)

This plan has been prepared for PEET FLAGSTONE CITY PTY LTD for the purposes of A Disclosure Plan Under the Land Sales Act 1984 (as amended).

It is not to be used by any other person or corporation or for any other purposes and is subject to the following limitations:

Please refer to the approved Development Application for conditions relating to the LOT and to approved Operational Works drawings for services location and possible easements.

THESE DESIGNS AND DRAWINGS ARE COPYRIGHT AND ARE NOT TO BE USED OR REPRODUCED WITHOUT THE WRITTEN PERMISSION OF VERIS

Data Sources Cadastral Boundaries 30109-LC-Master(BB) FS94 2014.dwg GUID9-LC-Master(BB) F594 2014.dwg
Final Surface Contours
20180416 Stage 1X Des Tin.dwg
Pre-development Surface
THG survey 24/11/2016.

В	Remove walls, add wall 496	16.10.2018	RCS
Α	Original	14.05.2018	RCS
Issue	Revisions	Date	Drawi
Loc	ality: ELAGS	STONE	

Locality Local Authority LOGAN CITY COUNCIL Horizontal Meridian: MGA Vide IS221510 Vertical Level Datum: AHD D 1:250 @ A4 Scale: Bradlees Meinhardt Designed Drawn: PCS

Checked: MMR 18 Oct, 2018

Plot Date: Computer File Ref: 30109-St1Q-DP(B).dwg

DISCLOSURE PLAN

of Proposed LOT 699 being part of

Lot 908 on SP300639









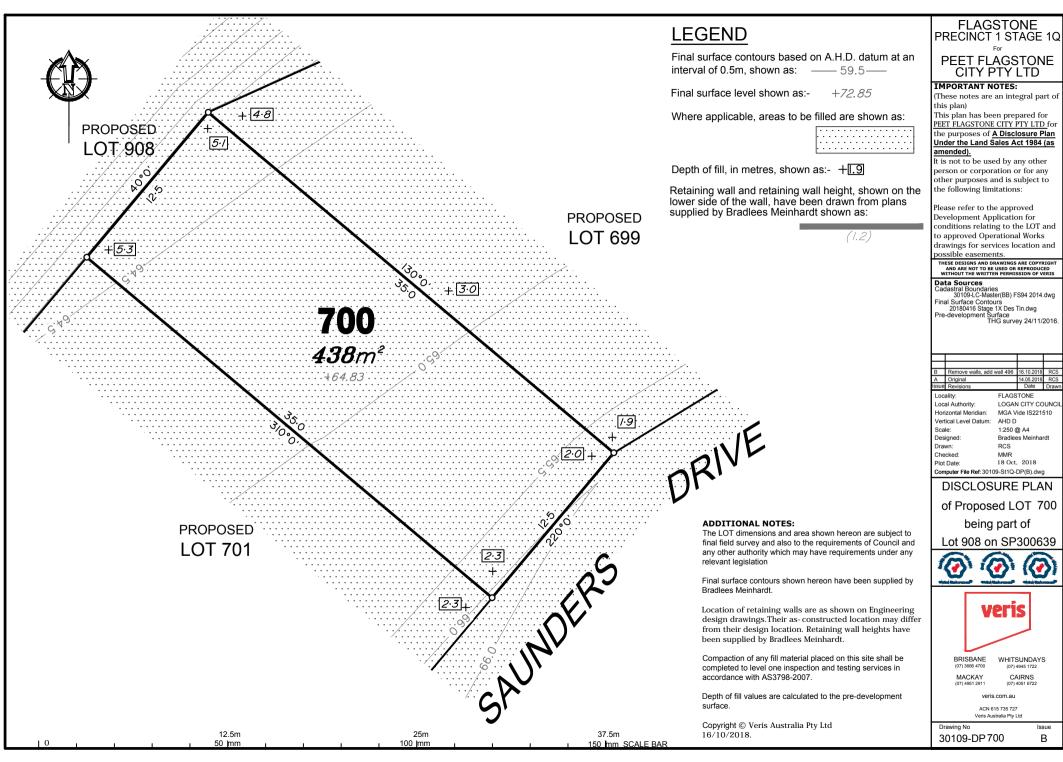
BRISBANE

WHITSUNDAYS CAIRNS

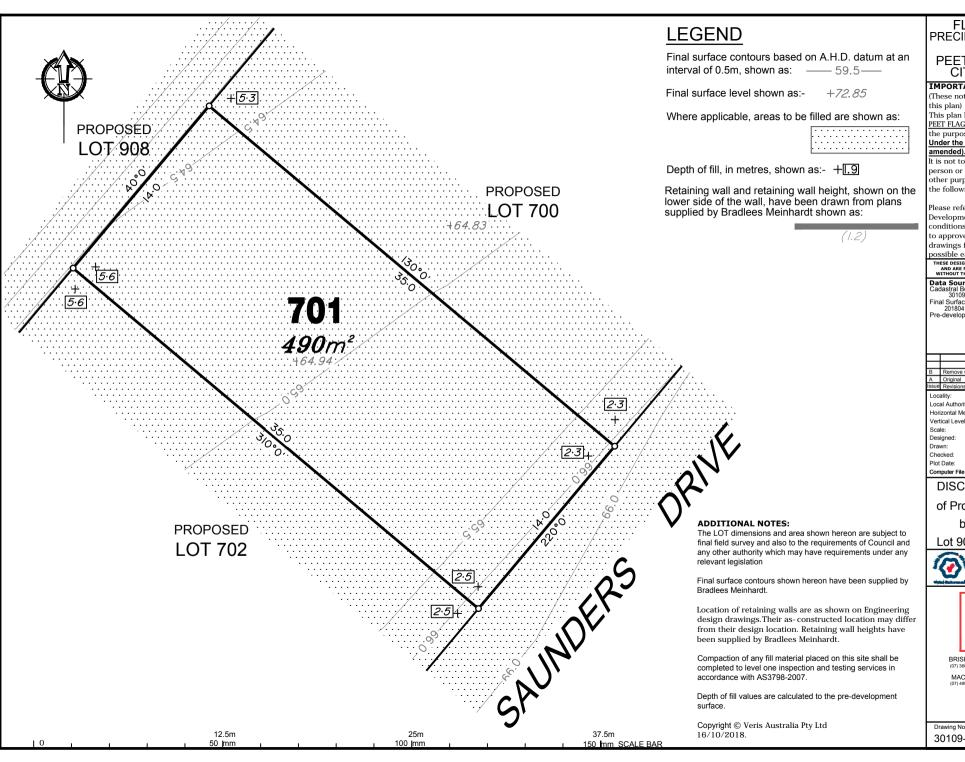
MACKAY

ACN 615 735 727

Drawing No 30109-DP699



В	Remove walls, add wall 496	16.10.2018	RCS
Α	Original	14.05.2018	RCS
Issue	Revisions	Date	Drawn



PEET FLAGSTONE CITY PTY LTD

IMPORTANT NOTES:

(These notes are an integral part of this plan)

This plan has been prepared for PEET FLAGSTONE CITY PTY LTD for the purposes of A Disclosure Plan Under the Land Sales Act 1984 (as amended).

It is not to be used by any other person or corporation or for any other purposes and is subject to the following limitations:

Please refer to the approved Development Application for conditions relating to the LOT and to approved Operational Works drawings for services location and possible easements.

THESE DESIGNS AND DRAWINGS ARE COPYRIGHT AND ARE NOT TO BE USED OR REPRODUCED WITHOUT THE WRITTEN PERMISSION OF VERIS

Data Sources Cadastral Boundaries 30109-LC-Master(BB) FS94 2014.dwg GUID9-LC-Master(BB) F594 2014.dwg
Final Surface Contours
20180416 Stage 1X Des Tin.dwg
Pre-development Surface
THG survey 24/11/2016.

В	Remove walls, add wall 496	16.10.2018	RCS
Α	Original	14.05.2018	RCS
Issue	Revisions	Date	Drawn

FLAGSTONE Local Authority LOGAN CITY COUNCIL Horizontal Meridian: MGA Vide IS221510 Vertical Level Datum: AHD D

1:250 @ A4 Bradlees Meinhardt PCS MMR

18 Oct, 2018 Plot Date: Computer File Ref: 30109-St1Q-DP(B).dwg

DISCLOSURE PLAN

of Proposed LOT 701 being part of

Lot 908 on SP300639





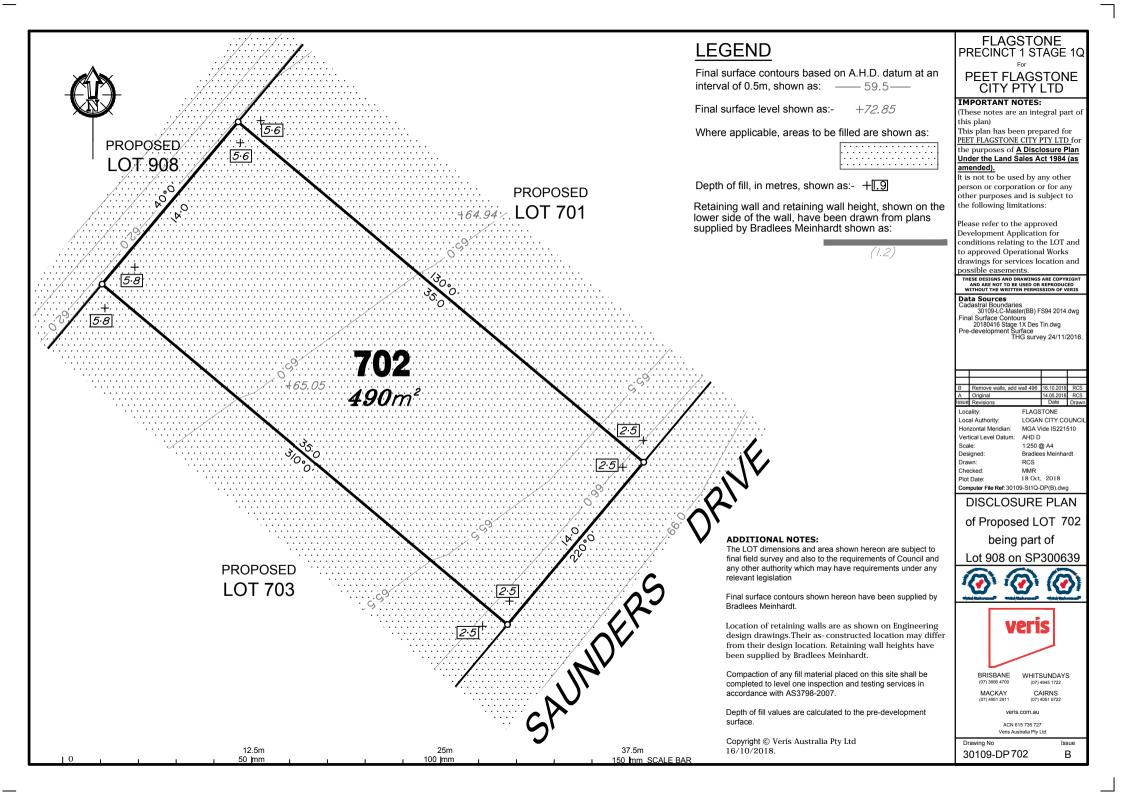


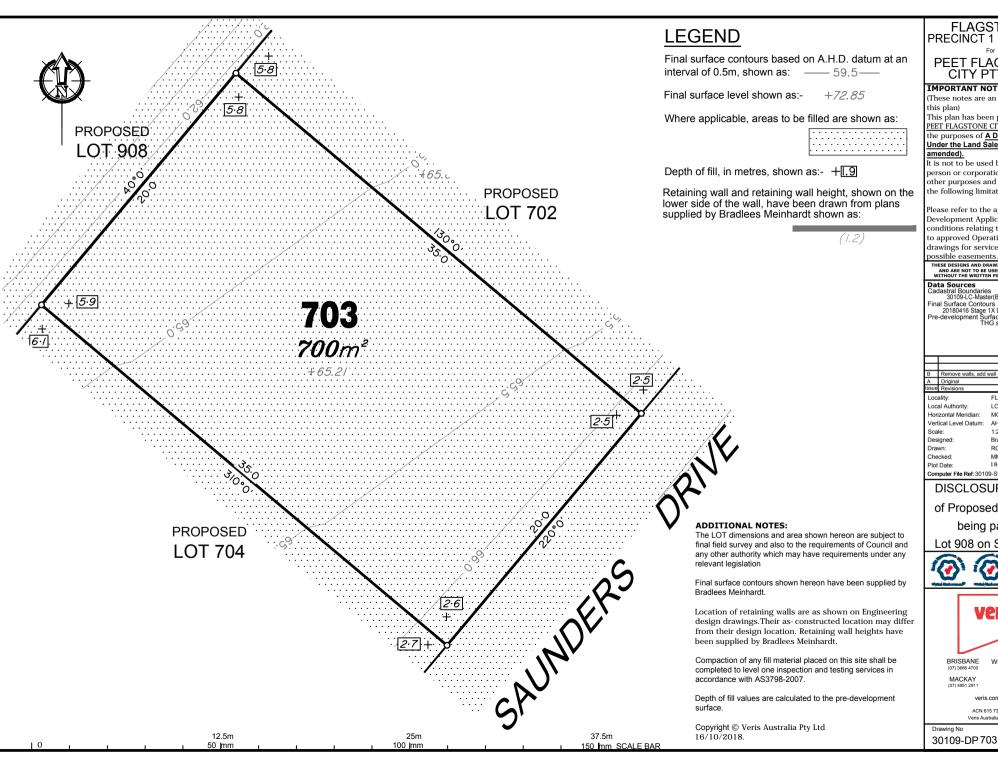
BRISBANE

WHITSUNDAYS CAIRNS

MACKAY

ACN 615 735 727





PEET FLAGSTONE CITY PTY LTD

IMPORTANT NOTES:

(These notes are an integral part of

This plan has been prepared for PEET FLAGSTONE CITY PTY LTD for the purposes of A Disclosure Plan Under the Land Sales Act 1984 (as

It is not to be used by any other person or corporation or for any other purposes and is subject to the following limitations:

Please refer to the approved Development Application for conditions relating to the LOT and to approved Operational Works drawings for services location and possible easements.

THESE DESIGNS AND DRAWINGS ARE COPYRIGHT AND ARE NOT TO BE USED OR REPRODUCED WITHOUT THE WRITTEN PERMISSION OF VERIS

Data Sources Cadastral Boundaries 30109-LC-Master(BB) FS94 2014.dwg Final Surface Contours 20180416 Stage 1X Des Tin.dwg Pre-development Surface

 THG	survey	24/11/2	016.

В	Remove walls, add wall 496	16.10.2018	RCS
Α	Original	14.05.2018	RCS
Issue	Revisions	Date	Drawi
Loc	ality: ELAGS	TONE	

LOGAN CITY COUNCI Horizontal Meridian: MGA Vide IS221510

Vertical Level Datum: AHD D 1:250 @ A4 Bradlees Meinhardt PCS

MMR 18 Oct, 2018

Computer File Ref: 30109-St1Q-DP(B).dwg

DISCLOSURE PLAN

of Proposed LOT 703 being part of

Lot 908 on SP300639







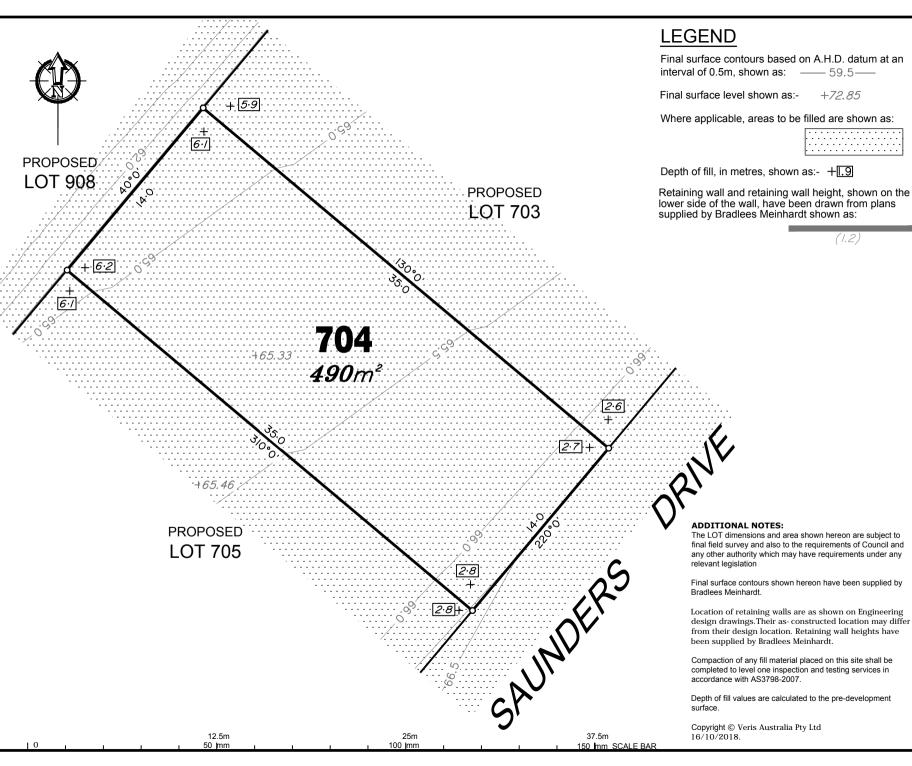


BRISBANE (07) 3666 4700

WHITSUNDAYS CAIRNS

Issue

ACN 615 735 727



Final surface contours based on A.H.D. datum at an interval of 0.5m. shown as: ---- 59.5---

Where applicable, areas to be filled are shown as:

Depth of fill, in metres, shown as:- +1.9

Retaining wall and retaining wall height, shown on the lower side of the wall, have been drawn from plans supplied by Bradlees Meinhardt shown as:

(1.2)

FLAGSTONE PRECINCT 1 STAGE 1Q

PEET FLAGSTONE CITY PTY LTD

IMPORTANT NOTES:

(These notes are an integral part of this plan)

This plan has been prepared for PEET FLAGSTONE CITY PTY LTD for the purposes of A Disclosure Plan Under the Land Sales Act 1984 (as amended).

It is not to be used by any other person or corporation or for any other purposes and is subject to the following limitations:

Please refer to the approved Development Application for conditions relating to the LOT and to approved Operational Works drawings for services location and possible easements.

THESE DESIGNS AND DRAWINGS ARE COPYRIGHT AND ARE NOT TO BE USED OR REPRODUCED WITHOUT THE WRITTEN PERMISSION OF VERIS

Data Sources Cadastral Boundaries 30109-LC-Master(BB) FS94 2014.dwg GUID9-LC-Master(BB) F594 2014.dwg
Final Surface Contours
20180416 Stage 1X Des Tin.dwg
Pre-development Surface
THG survey 24/11/2016.

В	Remove walls, add wall 496	16.10.2018	RCS
Α	Original	14.05.2018	RCS
Issue	Revisions	Date	Draw

FLAGSTONE I ocality: Local Authority LOGAN CITY COUNCIL Horizontal Meridian: MGA Vide IS221510

Vertical Level Datum: AHD D 1:250 @ A4 Scale: Bradlees Meinhardt Designed Drawn: PCS

Checked: MMR 18 Oct, 2018 Plot Date:

Computer File Ref: 30109-St1Q-DP(B).dwg **DISCLOSURE PLAN**

of Proposed LOT 704 being part of

Lot 908 on SP300639







BRISBANE

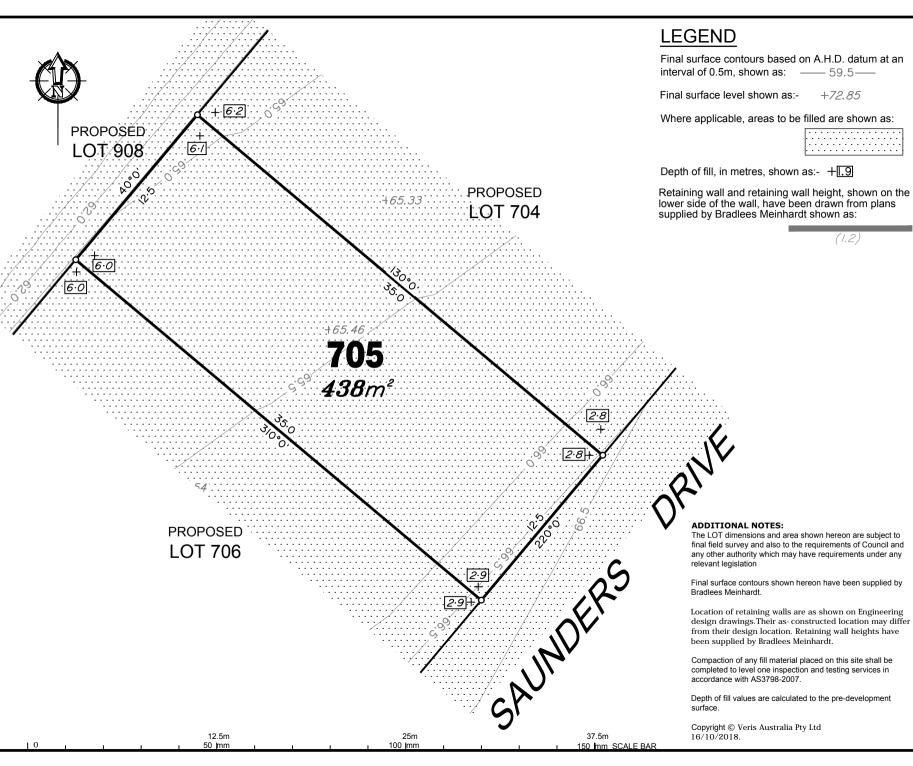
WHITSUNDAYS

MACKAY

CAIRNS

ACN 615 735 727

Drawing No



PEET FLAGSTONE CITY PTY LTD

IMPORTANT NOTES:

(These notes are an integral part of this plan)

This plan has been prepared for PEET FLAGSTONE CITY PTY LTD for the purposes of A Disclosure Plan Under the Land Sales Act 1984 (as amended).

It is not to be used by any other person or corporation or for any other purposes and is subject to the following limitations:

Please refer to the approved Development Application for conditions relating to the LOT and to approved Operational Works drawings for services location and possible easements.

THESE DESIGNS AND DRAWINGS ARE COPYRIGHT AND ARE NOT TO BE USED OR REPRODUCED WITHOUT THE WRITTEN PERMISSION OF VERIS

Data Sources Cadastral Boundaries 30109-LC-Master(BB) FS94 2014.dwg Grid Surface Contours
20180416 Stage 1X Des Tin.dwg
Pre-development Surface
THG survey 24/11/2016.

В	Remove walls, add wall 496	16.10.2018	RCS
Α	Original	14.05.2018	RCS
Issue	Revisions	Date	Drawn

FLAGSTONE I ocality: Local Authority LOGAN CITY COUNCI Horizontal Meridian: MGA Vide IS221510

Vertical Level Datum: AHD D 1:250 @ A4 Scale: Bradlees Meinhardt Designed Drawn: PCS

Checked: MMR 18 Oct, 2018 Plot Date: Computer File Ref: 30109-St1Q-DP(B).dwg

DISCLOSURE PLAN

of Proposed LOT 705 being part of

Lot 908 on SP300639









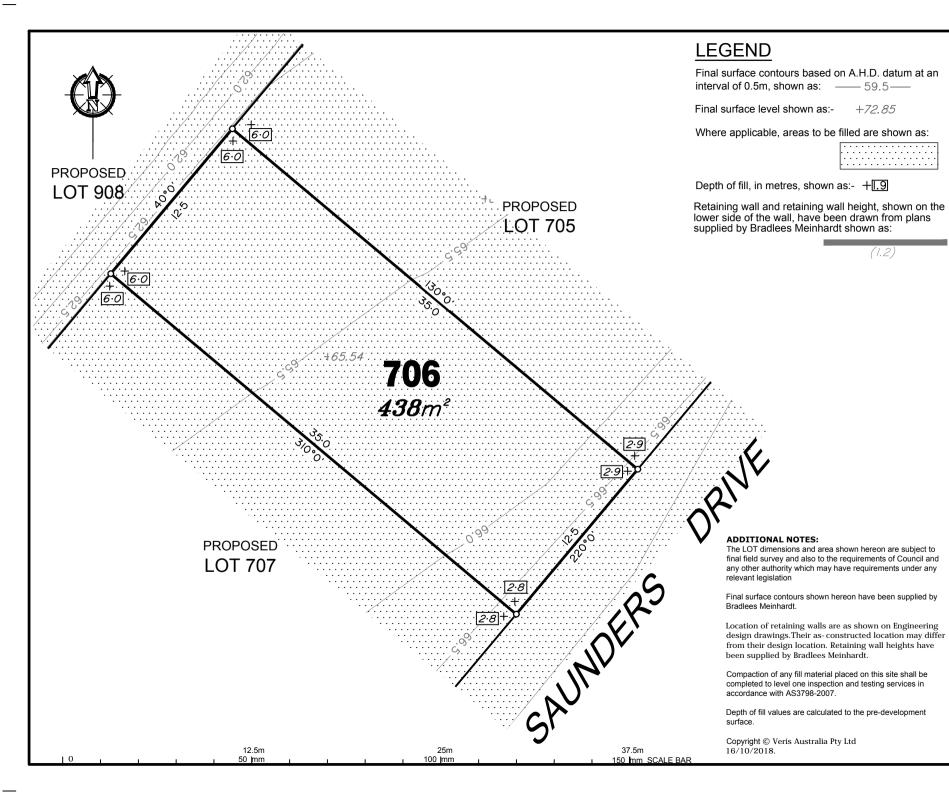
BRISBANE

WHITSUNDAYS CAIRNS

MACKAY

ACN 615 735 727

Drawing No



PEET FLAGSTONE CITY PTY LTD

IMPORTANT NOTES:

(These notes are an integral part of this plan)

This plan has been prepared for PEET FLAGSTONE CITY PTY LTD for the purposes of A Disclosure Plan Under the Land Sales Act 1984 (as amended).

It is not to be used by any other person or corporation or for any other purposes and is subject to the following limitations:

Please refer to the approved Development Application for conditions relating to the LOT and to approved Operational Works drawings for services location and possible easements.

THESE DESIGNS AND DRAWINGS ARE COPYRIGHT AND ARE NOT TO BE USED OR REPRODUCED WITHOUT THE WRITTEN PERMISSION OF VERIS

Data Sources Cadastral Boundaries 30109-LC-Master(BB) FS94 2014.dwg GUID9-LC-Master(BB) F594 2014.dwg
Final Surface Contours
20180416 Stage 1X Des Tin.dwg
Pre-development Surface
THG survey 24/11/2016.

В	Remove walls, add wall 496	16.10.2018	RCS
Α	Original	14.05.2018	RCS
Issue	Revisions	Date	Drawn

FLAGSTONE Locality Local Authority LOGAN CITY COUNCIL Horizontal Meridian: MGA Vide IS221510

Vertical Level Datum: AHD D 1:250 @ A4 Scale: Bradlees Meinhardt Designed Drawn: PCS

Checked: MMR 18 Oct, 2018 Plot Date: Computer File Ref: 30109-St1Q-DP(B).dwg

DISCLOSURE PLAN

of Proposed LOT 706 being part of

Lot 908 on SP300639







BRISBANE

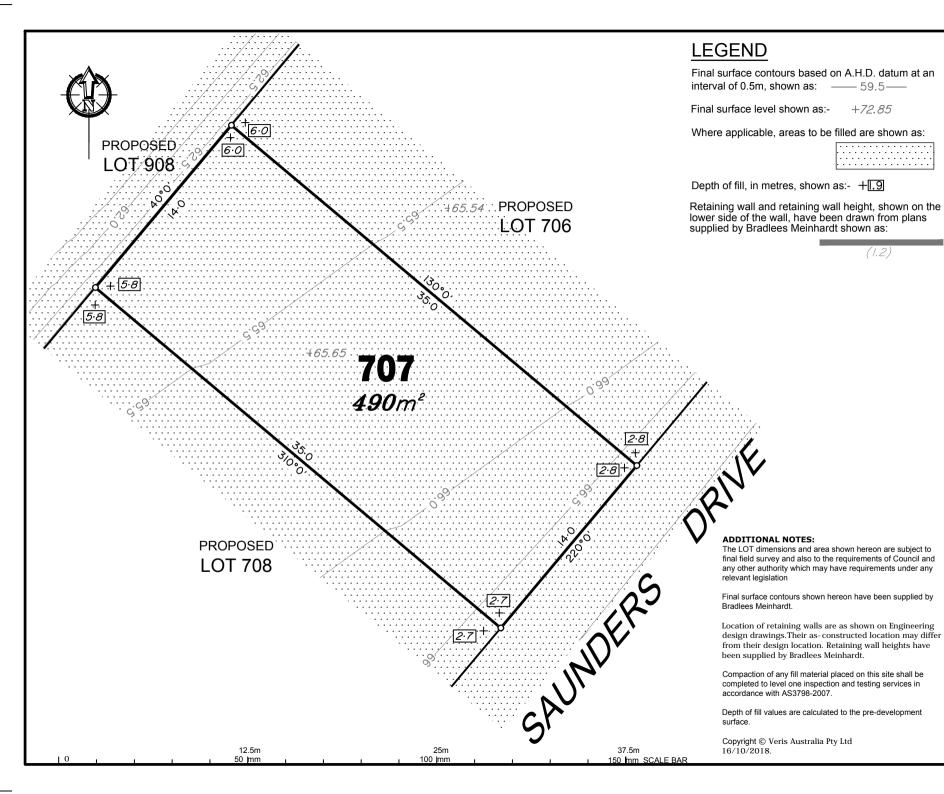
WHITSUNDAYS

MACKAY

CAIRNS

ACN 615 735 727

Drawing No



PEET FLAGSTONE CITY PTY LTD

IMPORTANT NOTES:

(These notes are an integral part of this plan)

This plan has been prepared for PEET FLAGSTONE CITY PTY LTD for the purposes of A Disclosure Plan Under the Land Sales Act 1984 (as amended).

It is not to be used by any other person or corporation or for any other purposes and is subject to the following limitations:

Please refer to the approved Development Application for conditions relating to the LOT and to approved Operational Works drawings for services location and possible easements.

THESE DESIGNS AND DRAWINGS ARE COPYRIGHT AND ARE NOT TO BE USED OR REPRODUCED WITHOUT THE WRITTEN PERMISSION OF VERIS

Data Sources Cadastral Boundaries 30109-LC-Master(BB) FS94 2014.dwg GUID9-LC-Master(BB) F594 2014.dwg
Final Surface Contours
20180416 Stage 1X Des Tin.dwg
Pre-development Surface
THG survey 24/11/2016.

В	Remove walls, add wall 496	16.10.2018	RCS
Α	Original	14.05.2018	RCS
Issue	Revisions	Date	Drawn
Loc	ality: FLAGS	TONE	

Local Authority LOGAN CITY COUNCIL Horizontal Meridian: MGA Vide IS221510 Vertical Level Datum: AHD D 1:250 @ A4 Scale: Bradlees Meinhardt Designed Drawn: PCS Checked: MMR 18 Oct, 2018 Plot Date:

Computer File Ref: 30109-St1Q-DP(B).dwg **DISCLOSURE PLAN**

of Proposed LOT 707 being part of

Lot 908 on SP300639







BRISBANE

WHITSUNDAYS

MACKAY

CAIRNS

ACN 615 735 727

Drawing No

