

ADDITIONAL NOTES:

Allotments used as Multiple Residential Allotments in accordance with the approved Plan of Development may have a reduced primary road setback to 3.0metres as noted on the Plan of Development Table.

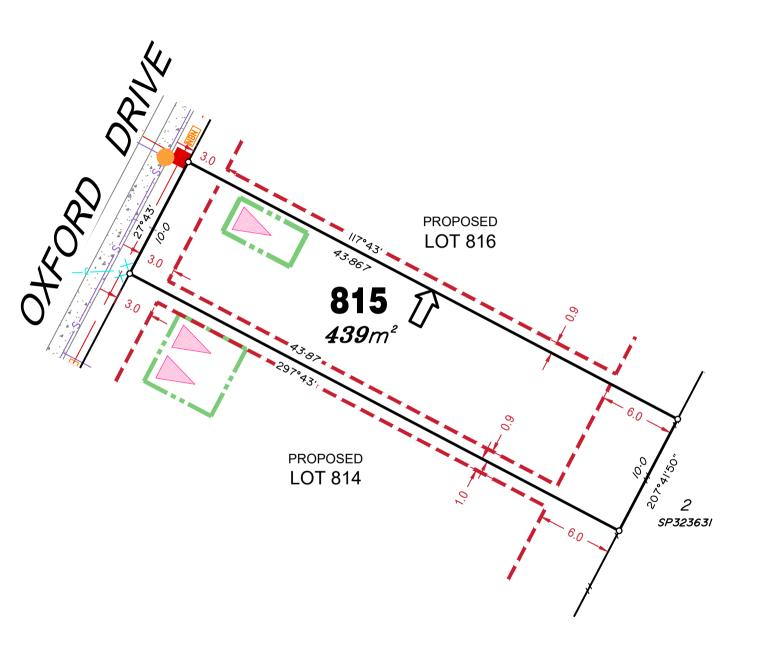
Compaction of any fill material placed on this site shall be completed to level one inspection and testing services in accordance with AS3798-2007.

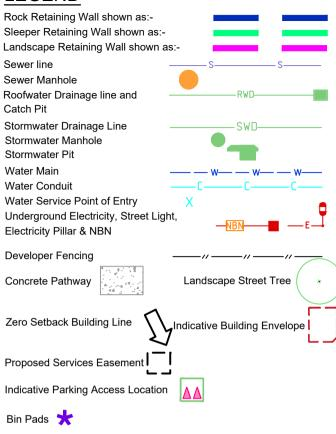
Location of sewer, roofwater, stormwater, water reticulation and electricity lines, manholes and pits are those shown on engineering design drawings, supplied by Peak Urban and Meinhardt Urban Pty Ltd, and may differ from the as-constructed location.

Developer fencing is in accordance with approved Acoustic Report SLR Ref No:620.10512-R09-v5.0.

Plan of Development information Supplied by RPS Group PLC.

Copyright © Veris Australia Pty Ltd **20 January 2022**.





ADDITIONAL NOTES:

Allotments used as Multiple Residential Allotments in accordance with the approved Plan of Development may have a reduced primary road setback to 3.0metres as noted on the Plan of Development Table.

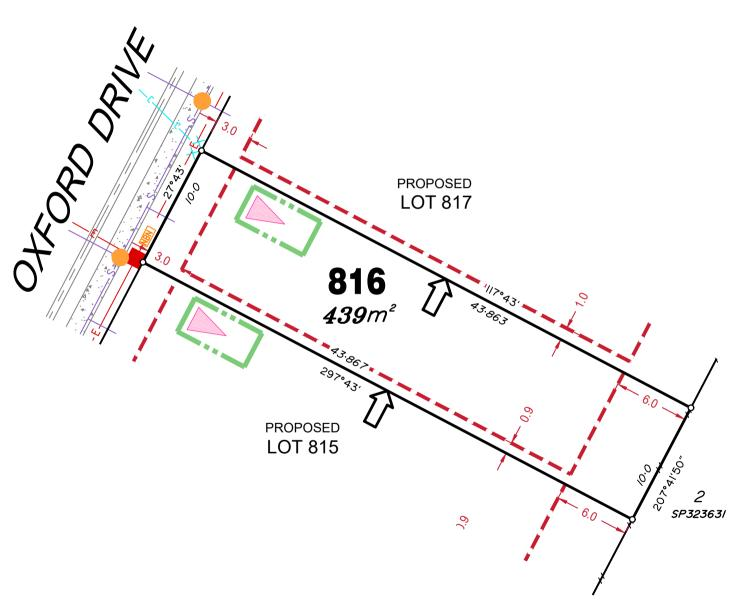
Compaction of any fill material placed on this site shall be completed to level one inspection and testing services in accordance with AS3798-2007.

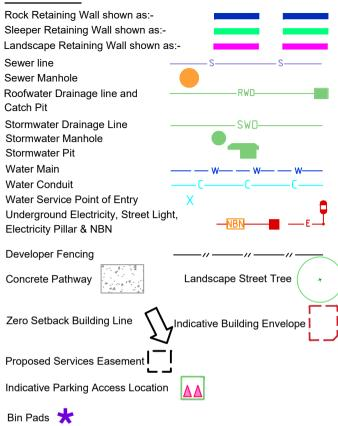
Location of sewer, roofwater, stormwater, water reticulation and electricity lines, manholes and pits are those shown on engineering design drawings, supplied by Peak Urban and Meinhardt Urban Pty Ltd, and may differ from the as-constructed location.

Developer fencing is in accordance with approved Acoustic Report SLR Ref No:620.10512-R09-v5.0.

Plan of Development information Supplied by RPS Group PLC.

Copyright © Veris Australia Pty Ltd **20 January 2022**.





ADDITIONAL NOTES:

Allotments used as Multiple Residential Allotments in accordance with the approved Plan of Development may have a reduced primary road setback to 3.0metres as noted on the Plan of Development Table.

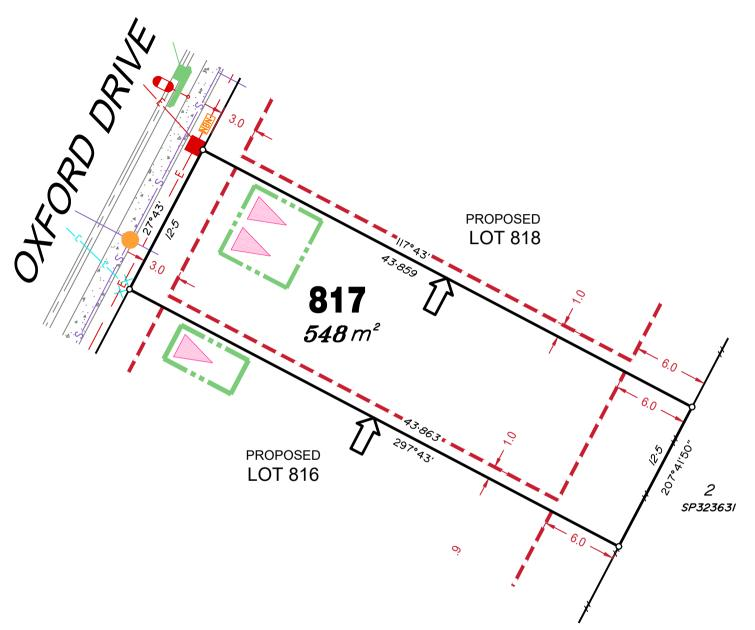
Compaction of any fill material placed on this site shall be completed to level one inspection and testing services in accordance with AS3798-2007.

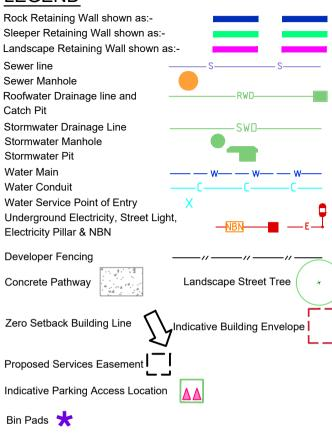
Location of sewer, roofwater, stormwater, water reticulation and electricity lines, manholes and pits are those shown on engineering design drawings, supplied by Peak Urban and Meinhardt Urban Pty Ltd, and may differ from the as-constructed location.

Developer fencing is in accordance with approved Acoustic Report SLR Ref No:620.10512-R09-v5.0.

Plan of Development information Supplied by RPS Group PLC.

Copyright © Veris Australia Pty Ltd **20 January 2022**.





ADDITIONAL NOTES:

Allotments used as Multiple Residential Allotments in accordance with the approved Plan of Development may have a reduced primary road setback to 3.0metres as noted on the Plan of Development Table.

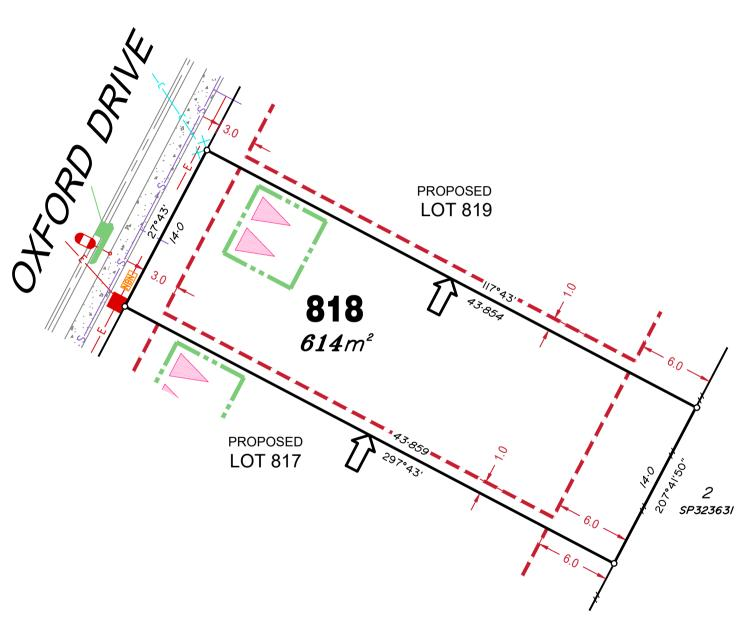
Compaction of any fill material placed on this site shall be completed to level one inspection and testing services in accordance with AS3798-2007.

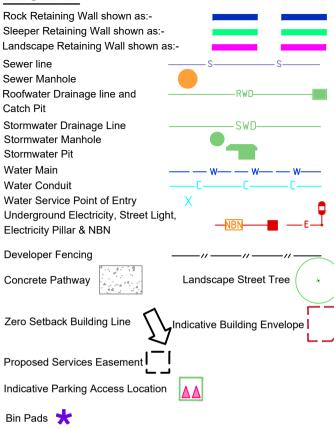
Location of sewer, roofwater, stormwater, water reticulation and electricity lines, manholes and pits are those shown on engineering design drawings, supplied by Peak Urban and Meinhardt Urban Pty Ltd, and may differ from the as-constructed location.

Developer fencing is in accordance with approved Acoustic Report SLR Ref No:620.10512-R09-v5.0.

Plan of Development information Supplied by RPS Group PLC.

Copyright © Veris Australia Pty Ltd **20 January 2022**.





ADDITIONAL NOTES:

Allotments used as Multiple Residential Allotments in accordance with the approved Plan of Development may have a reduced primary road setback to 3.0metres as noted on the Plan of Development Table.

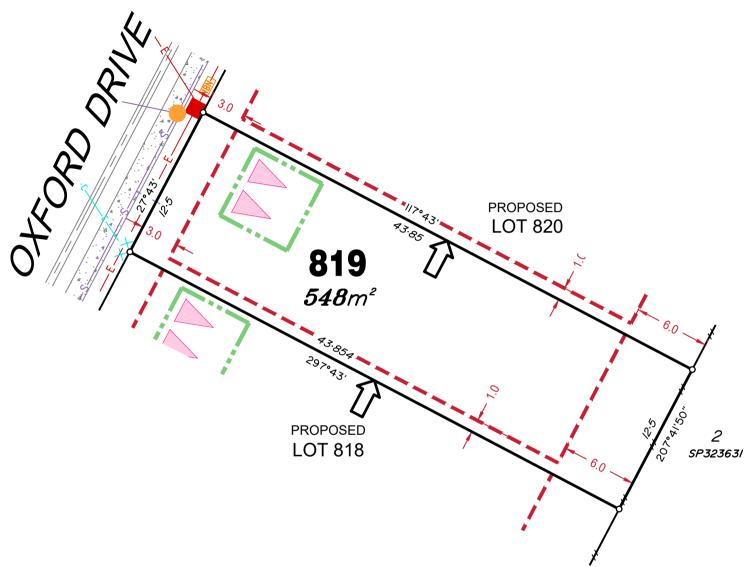
Compaction of any fill material placed on this site shall be completed to level one inspection and testing services in accordance with AS3798-2007.

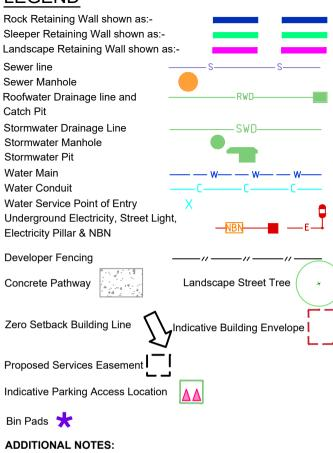
Location of sewer, roofwater, stormwater, water reticulation and electricity lines, manholes and pits are those shown on engineering design drawings, supplied by Peak Urban and Meinhardt Urban Pty Ltd, and may differ from the as-constructed location.

Developer fencing is in accordance with approved Acoustic Report SLR Ref No:620.10512-R09-v5.0.

Plan of Development information Supplied by RPS Group PLC.

Copyright © Veris Australia Pty Ltd **20 January 2022**.





Allotments used as Multiple Residential Allotments in accordance with SP32363/ the approved Plan of Development may have a reduced primary road setback to 3.0metres as noted on the Plan of Development Table.

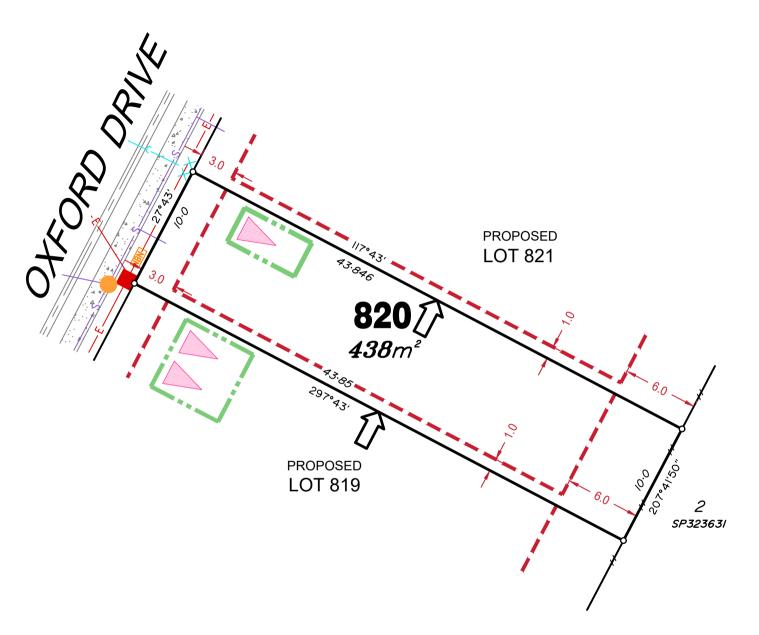
> Compaction of any fill material placed on this site shall be completed to level one inspection and testing services in accordance with AS3798-2007.

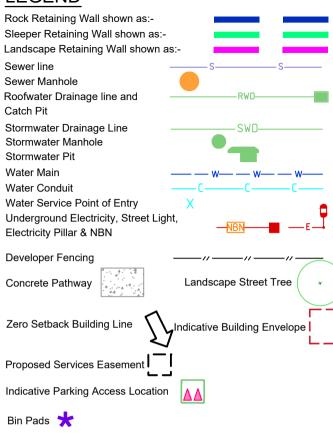
Location of sewer, roofwater, stormwater, water reticulation and electricity lines, manholes and pits are those shown on engineering design drawings, supplied by Peak Urban and Meinhardt Urban Pty Ltd. and may differ from the as-constructed location.

Developer fencing is in accordance with approved Acoustic Report SLR Ref No:620.10512-R09-v5.0.

Plan of Development information Supplied by RPS Group PLC.

Copyright © Veris Australia Pty Ltd 20 January 2022.





ADDITIONAL NOTES:

Allotments used as Multiple Residential Allotments in accordance with the approved Plan of Development may have a reduced primary road setback to 3.0metres as noted on the Plan of Development Table.

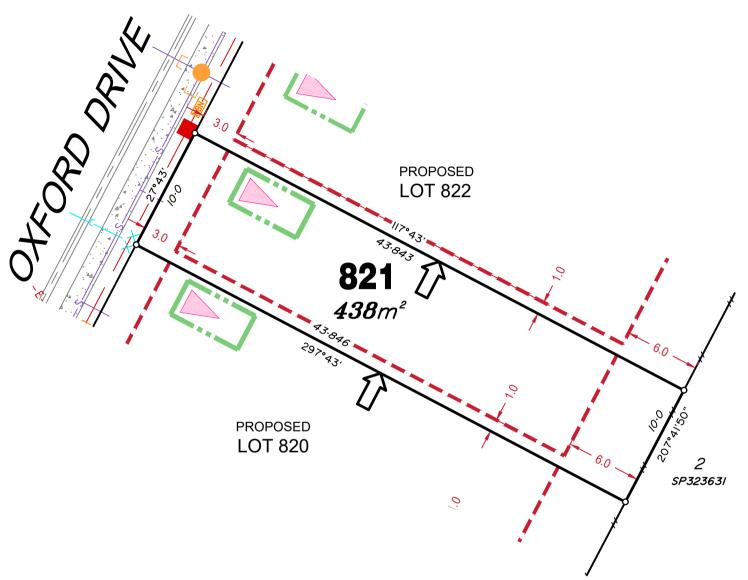
Compaction of any fill material placed on this site shall be completed to level one inspection and testing services in accordance with AS3798-2007.

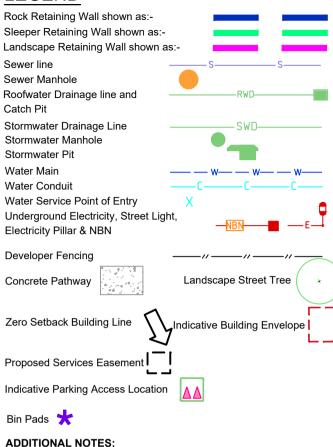
Location of sewer, roofwater, stormwater, water reticulation and electricity lines, manholes and pits are those shown on engineering design drawings, supplied by Peak Urban and Meinhardt Urban Pty Ltd, and may differ from the as-constructed location.

Developer fencing is in accordance with approved Acoustic Report SLR Ref No:620.10512-R09-v5.0.

Plan of Development information Supplied by RPS Group PLC.

Copyright © Veris Australia Pty Ltd **20 January 2022**.





Allotments used as Multiple Residential Allotments in accordance with the approved Plan of Development may have a reduced primary road setback to 3.0metres as noted on the Plan of Development Table.

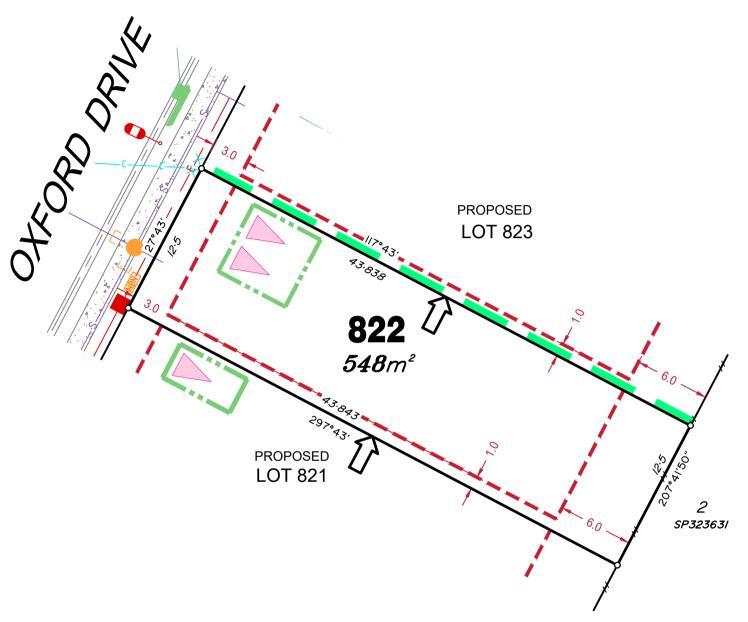
Compaction of any fill material placed on this site shall be completed to level one inspection and testing services in accordance with AS3798-2007.

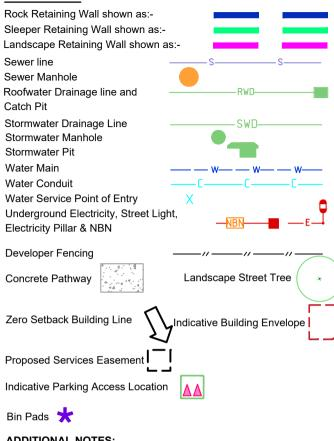
Location of sewer, roofwater, stormwater, water reticulation and electricity lines, manholes and pits are those shown on engineering design drawings, supplied by Peak Urban and Meinhardt Urban Pty Ltd. and may differ from the as-constructed location.

Developer fencing is in accordance with approved Acoustic Report SLR Ref No:620.10512-R09-v5.0.

Plan of Development information Supplied by RPS Group PLC.

Copyright © Veris Australia Pty Ltd 20 January 2022.





ADDITIONAL NOTES:

Allotments used as Multiple Residential Allotments in accordance with the approved Plan of Development may have a reduced primary road setback to 3.0metres as noted on the Plan of Development Table.

Compaction of any fill material placed on this site shall be completed to level one inspection and testing services in accordance with AS3798-2007.

Location of sewer, roofwater, stormwater, water reticulation and electricity lines, manholes and pits are those shown on engineering design drawings, supplied by Peak Urban and Meinhardt Urban Pty Ltd, and may differ from the as-constructed location.

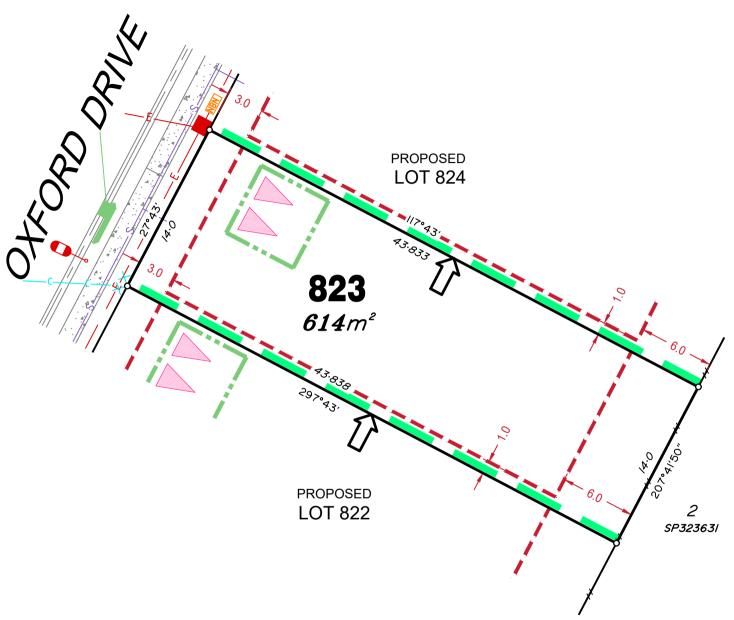
Developer fencing is in accordance with approved Acoustic Report SLR Ref No:620.10512-R09-v5.0.

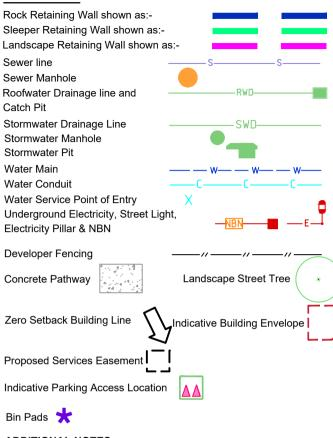
Plan of Development information Supplied by RPS Group PLC.

Copyright © Veris Australia Pty Ltd 20 January 2022.

Plot Date: 20 Jan, 2022

Computer File Ref: 30109-Stg2J-SP-F.dwg





ADDITIONAL NOTES:

Allotments used as Multiple Residential Allotments in accordance with the approved Plan of Development may have a reduced primary road setback to 3.0metres as noted on the Plan of Development Table.

Compaction of any fill material placed on this site shall be completed to level one inspection and testing services in accordance with AS3798-2007.

Location of sewer, roofwater, stormwater, water reticulation and electricity lines, manholes and pits are those shown on engineering design drawings, supplied by Peak Urban and Meinhardt Urban Pty Ltd, and may differ from the as-constructed location.

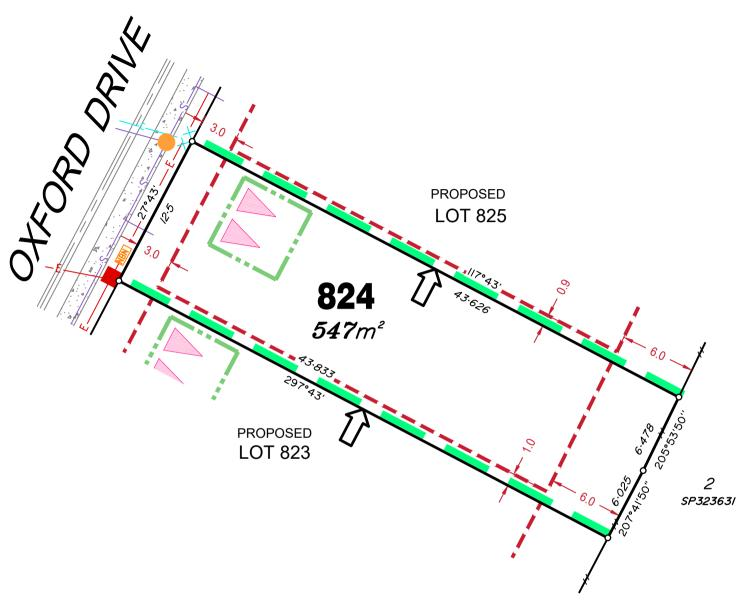
Developer fencing is in accordance with approved Acoustic Report SLR Ref No:620.10512-R09-v5.0.

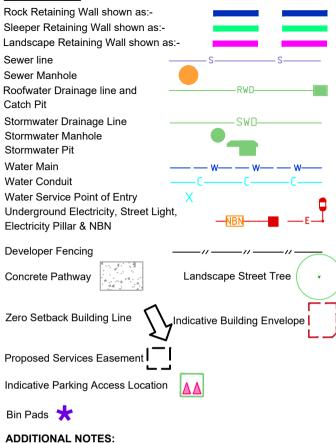
Plan of Development information Supplied by RPS Group PLC.

Copyright © Veris Australia Pty Ltd **20 January 2022**.

Plot Date: 20 Jan, 2022

Computer File Ref: 30109-Stg2J-SP-F.dwg





Allotments used as Multiple Residential Allotments in accordance with the approved Plan of Development may have a reduced primary road setback to 3.0metres as noted on the Plan of Development Table.

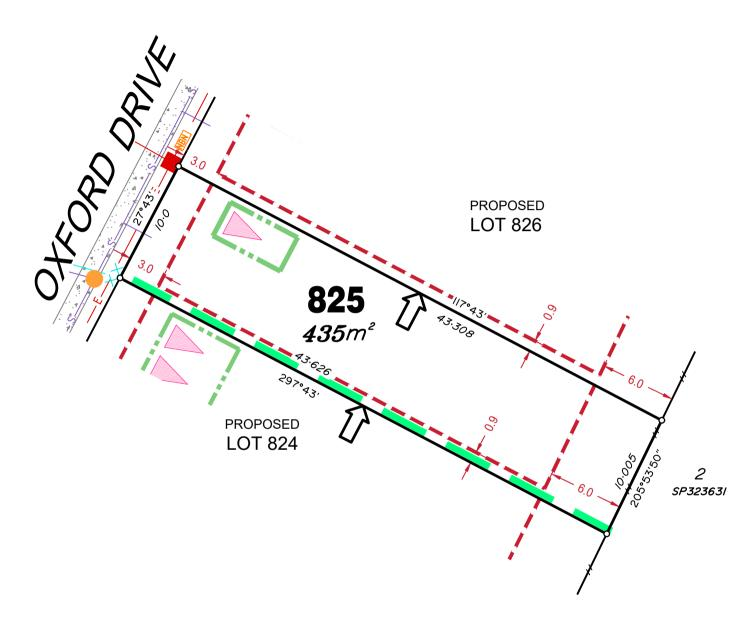
Compaction of any fill material placed on this site shall be completed to level one inspection and testing services in accordance with AS3798-2007.

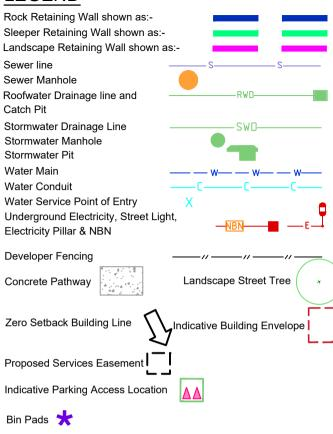
Location of sewer, roofwater, stormwater, water reticulation and electricity lines, manholes and pits are those shown on engineering design drawings, supplied by Peak Urban and Meinhardt Urban Pty Ltd, and may differ from the as-constructed location.

Developer fencing is in accordance with approved Acoustic Report SLR Ref No:620.10512-R09-v5.0.

Plan of Development information Supplied by RPS Group PLC.

Copyright © Veris Australia Pty Ltd 20 January 2022.





ADDITIONAL NOTES:

Allotments used as Multiple Residential Allotments in accordance with the approved Plan of Development may have a reduced primary road setback to 3.0metres as noted on the Plan of Development Table.

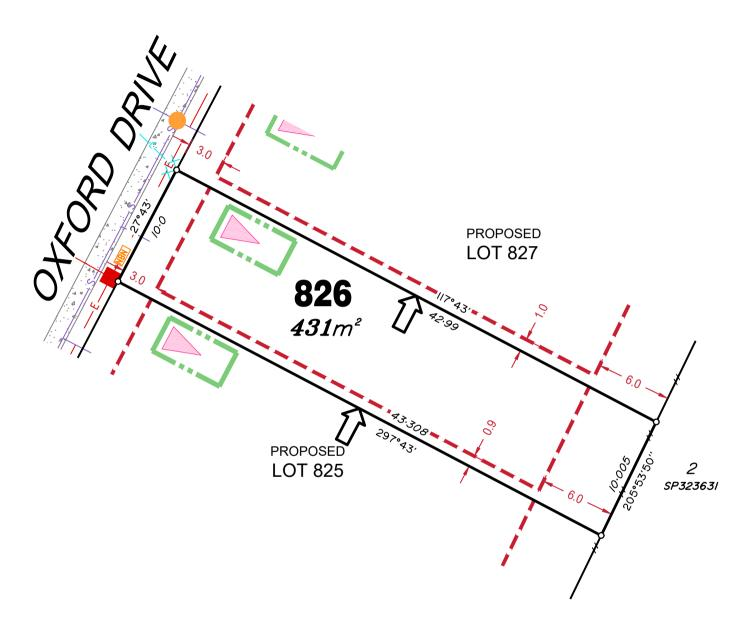
Compaction of any fill material placed on this site shall be completed to level one inspection and testing services in accordance with AS3798-2007.

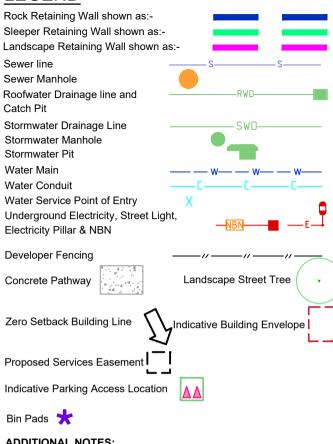
Location of sewer, roofwater, stormwater, water reticulation and electricity lines, manholes and pits are those shown on engineering design drawings, supplied by Peak Urban and Meinhardt Urban Pty Ltd, and may differ from the as-constructed location.

Developer fencing is in accordance with approved Acoustic Report SLR Ref No:620.10512-R09-v5.0.

Plan of Development information Supplied by RPS Group PLC.

Copyright © Veris Australia Pty Ltd **20 January 2022**.





ADDITIONAL NOTES:

Allotments used as Multiple Residential Allotments in accordance with the approved Plan of Development may have a reduced primary road setback to 3.0metres as noted on the Plan of Development Table.

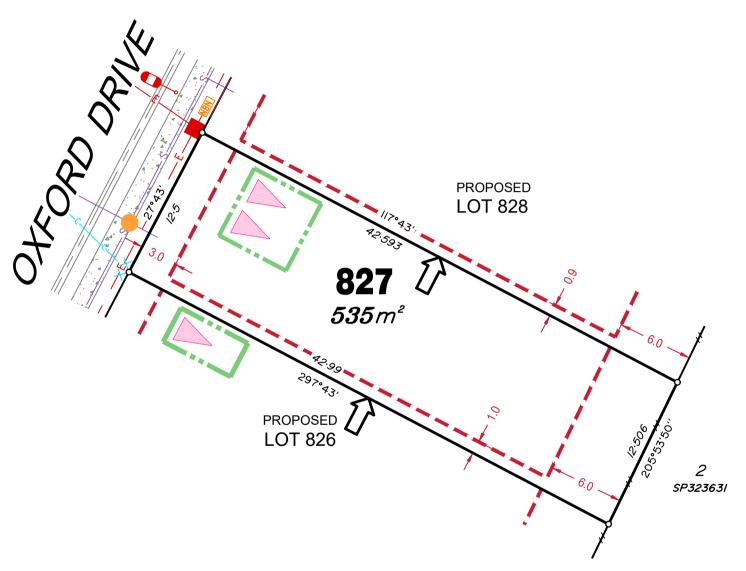
Compaction of any fill material placed on this site shall be completed to level one inspection and testing services in accordance with AS3798-2007.

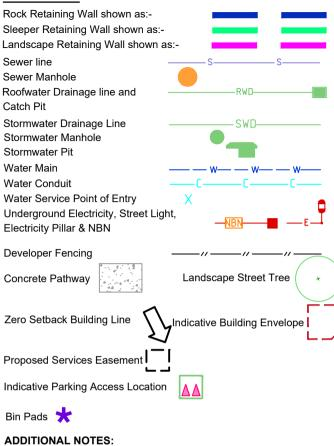
Location of sewer, roofwater, stormwater, water reticulation and electricity lines, manholes and pits are those shown on engineering design drawings, supplied by Peak Urban and Meinhardt Urban Pty Ltd, and may differ from the as-constructed location.

Developer fencing is in accordance with approved Acoustic Report SLR Ref No:620.10512-R09-v5.0.

Plan of Development information Supplied by RPS Group PLC.

Copyright © Veris Australia Pty Ltd 20 January 2022.





Allotments used as Multiple Residential Allotments in accordance with the approved Plan of Development may have a reduced primary road setback to 3.0metres as noted on the Plan of Development Table.

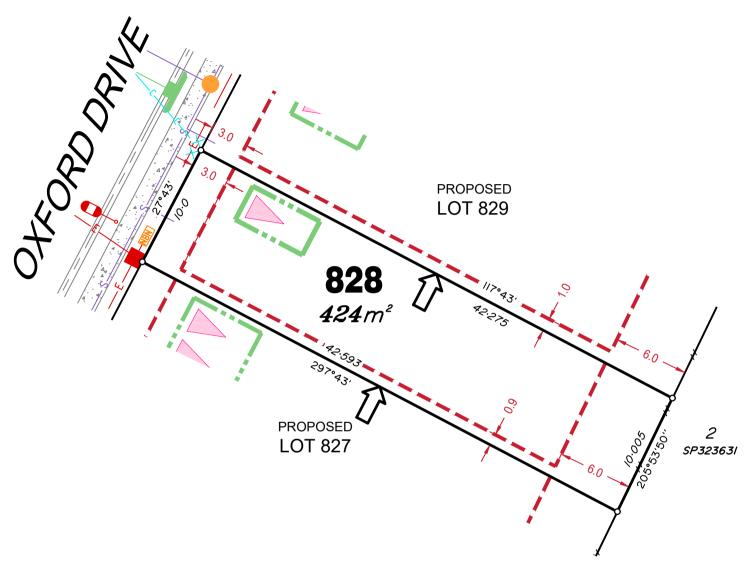
Compaction of any fill material placed on this site shall be completed to level one inspection and testing services in accordance with AS3798-2007.

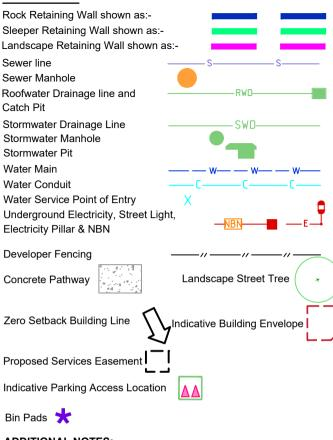
Location of sewer, roofwater, stormwater, water reticulation and electricity lines, manholes and pits are those shown on engineering design drawings, supplied by Peak Urban and Meinhardt Urban Pty Ltd, and may differ from the as-constructed location.

Developer fencing is in accordance with approved Acoustic Report SLR Ref No:620.10512-R09-v5.0.

Plan of Development information Supplied by RPS Group PLC.

Copyright © Veris Australia Pty Ltd 20 January 2022.





ADDITIONAL NOTES:

Allotments used as Multiple Residential Allotments in accordance with the approved Plan of Development may have a reduced primary road setback to 3.0metres as noted on the Plan of Development Table.

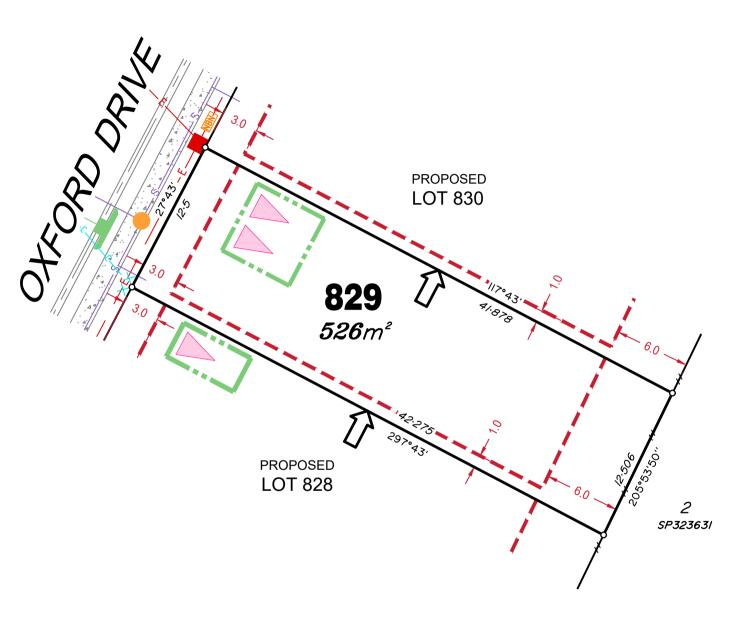
Compaction of any fill material placed on this site shall be completed to level one inspection and testing services in accordance with AS3798-2007.

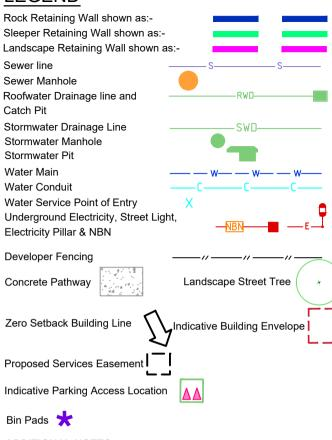
Location of sewer, roofwater, stormwater, water reticulation and electricity lines, manholes and pits are those shown on engineering design drawings, supplied by Peak Urban and Meinhardt Urban Pty Ltd, and may differ from the as-constructed location.

Developer fencing is in accordance with approved Acoustic Report SLR Ref No:620.10512-R09-v5.0.

Plan of Development information Supplied by RPS Group PLC.

Copyright © Veris Australia Pty Ltd **20 January 2022**.





ADDITIONAL NOTES:

Allotments used as Multiple Residential Allotments in accordance with the approved Plan of Development may have a reduced primary road setback to 3.0metres as noted on the Plan of Development Table.

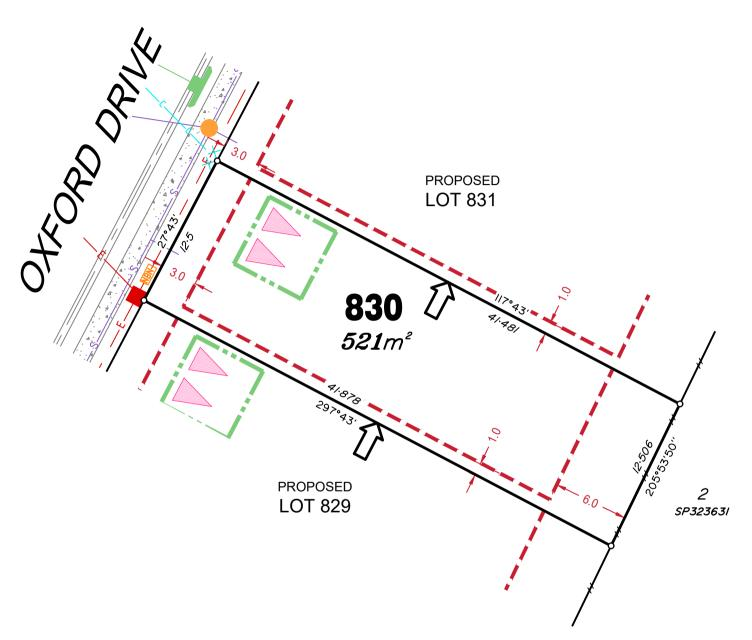
Compaction of any fill material placed on this site shall be completed to level one inspection and testing services in accordance with AS3798-2007.

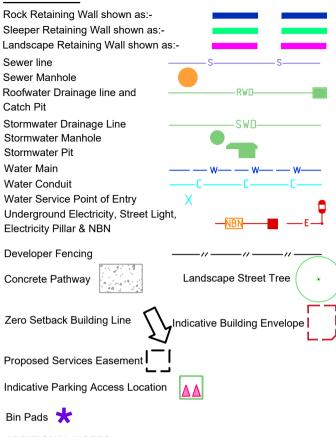
Location of sewer, roofwater, stormwater, water reticulation and electricity lines, manholes and pits are those shown on engineering design drawings, supplied by Peak Urban and Meinhardt Urban Pty Ltd, and may differ from the as-constructed location.

Developer fencing is in accordance with approved Acoustic Report SLR Ref No:620.10512-R09-v5.0.

Plan of Development information Supplied by RPS Group PLC.

Copyright © Veris Australia Pty Ltd **20 January 2022**.





ADDITIONAL NOTES:

Allotments used as Multiple Residential Allotments in accordance with the approved Plan of Development may have a reduced primary road setback to 3.0metres as noted on the Plan of Development Table.

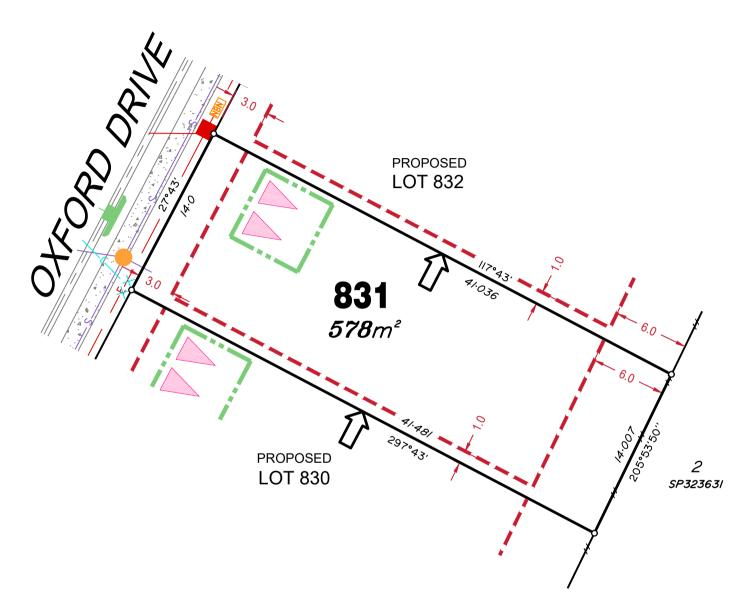
Compaction of any fill material placed on this site shall be completed to level one inspection and testing services in accordance with AS3798-2007.

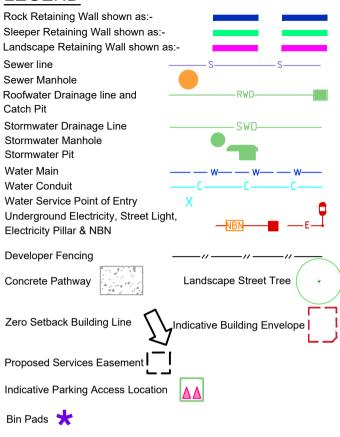
Location of sewer, roofwater, stormwater, water reticulation and electricity lines, manholes and pits are those shown on engineering design drawings, supplied by Peak Urban and Meinhardt Urban Pty Ltd, and may differ from the as-constructed location.

Developer fencing is in accordance with approved Acoustic Report SLR Ref No:620.10512-R09-v5.0.

Plan of Development information Supplied by RPS Group PLC.

Copyright © Veris Australia Pty Ltd **20 January 2022**.





ADDITIONAL NOTES:

Allotments used as Multiple Residential Allotments in accordance with the approved Plan of Development may have a reduced primary road setback to 3.0metres as noted on the Plan of Development Table.

Compaction of any fill material placed on this site shall be completed to level one inspection and testing services in accordance with AS3798-2007.

Location of sewer, roofwater, stormwater, water reticulation and electricity lines, manholes and pits are those shown on engineering design drawings, supplied by Peak Urban and Meinhardt Urban Pty Ltd, and may differ from the as-constructed location.

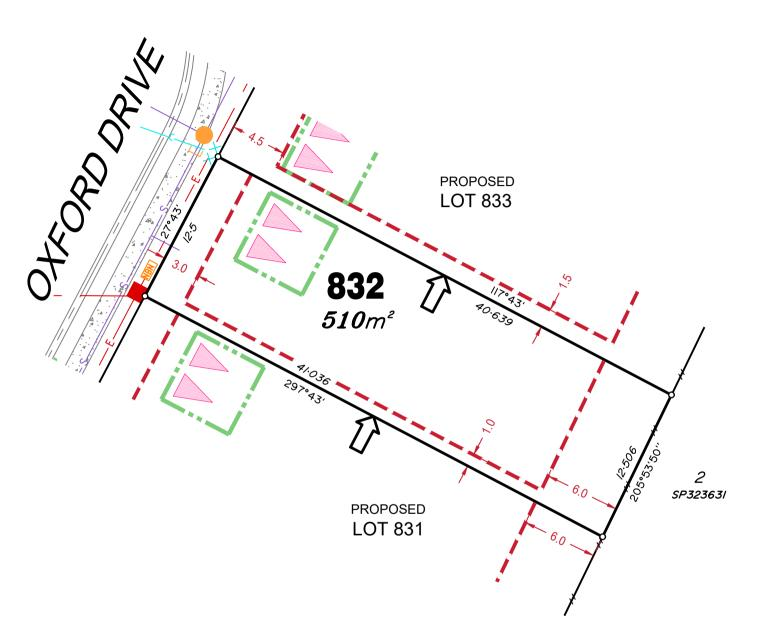
Developer fencing is in accordance with approved Acoustic Report SLR Ref No:620.10512-R09-v5.0.

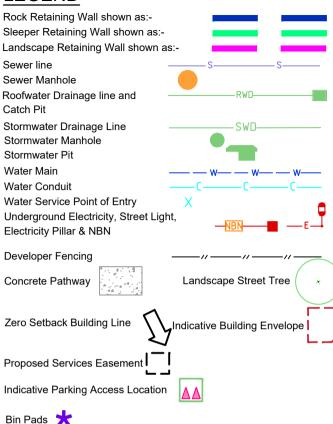
Plan of Development information Supplied by RPS Group PLC.

Copyright © Veris Australia Pty Ltd **20 January 2022**.

Plot Date: 20 Jan, 2022

Computer File Ref: 30109-Stg2J-SP-F.dwg





ADDITIONAL NOTES:

Allotments used as Multiple Residential Allotments in accordance with the approved Plan of Development may have a reduced primary road setback to 3.0metres as noted on the Plan of Development Table.

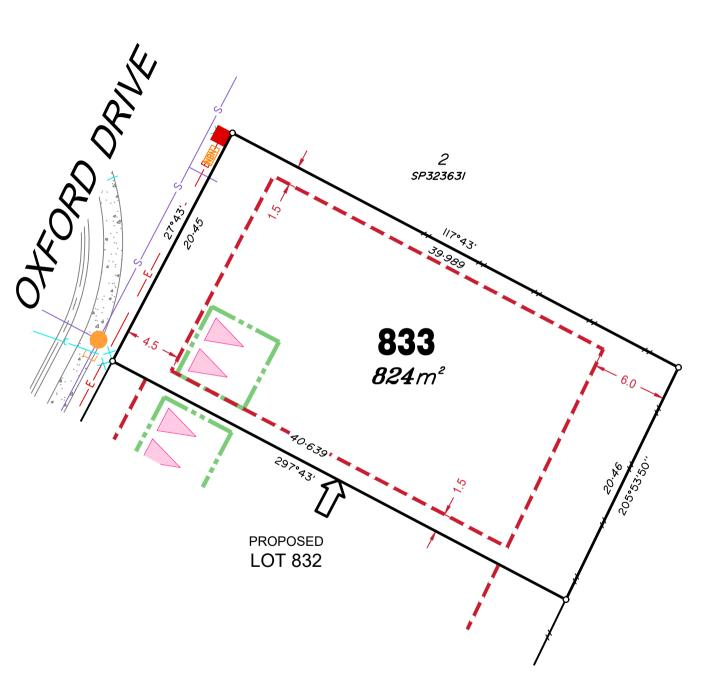
Compaction of any fill material placed on this site shall be completed to level one inspection and testing services in accordance with AS3798-2007.

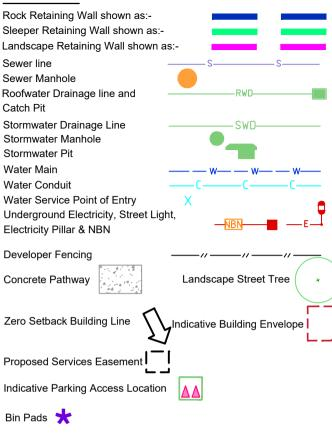
Location of sewer, roofwater, stormwater, water reticulation and electricity lines, manholes and pits are those shown on engineering design drawings, supplied by Peak Urban and Meinhardt Urban Pty Ltd, and may differ from the as-constructed location.

Developer fencing is in accordance with approved Acoustic Report SLR Ref No:620.10512-R09-v5.0.

Plan of Development information Supplied by RPS Group PLC.

Copyright © Veris Australia Pty Ltd **20 January 2022**.





ADDITIONAL NOTES:

Allotments used as Multiple Residential Allotments in accordance with the approved Plan of Development may have a reduced primary road setback to 3.0metres as noted on the Plan of Development Table.

Compaction of any fill material placed on this site shall be completed to level one inspection and testing services in accordance with AS3798-2007.

Location of sewer, roofwater, stormwater, water reticulation and electricity lines, manholes and pits are those shown on engineering design drawings, supplied by Peak Urban and Meinhardt Urban Pty Ltd, and may differ from the as-constructed location.

Developer fencing is in accordance with approved Acoustic Report SLR Ref No:620.10512-R09-v5.0.

Plan of Development information Supplied by RPS Group PLC.

Copyright © Veris Australia Pty Ltd **20 January 2022**.