

Final surface contours based on A.H.D. datum at an interval of 0.5m, shown as: —— .5.9..5——

Where applicable, areas to be filled are shown as:

Depth of fill, in metres, shown as:- +1.9

Retaining wall and retaining wall height, shown on the lower side of the wall, have been drawn from plans supplied by

Meinhardt shown as:

(1.2)

Existing retaining wall and retaining wall height.

_____ (1.1)

The LOT dimensions and area shown hereon are subject to final field survey and also to the requirements of Council and any other authority which may have requirements under any

Final surface contours shown hereon have been supplied by

Location of retaining walls are as shown on Engineering design

drawings. Their as-constructed location may differ from their

Compaction of any fill material placed on this site shall be

completed to level one inspection and testing services in

Depth of fill values are calculated to the pre-development

design location. Retaining wall heights have been supplied by

FLAGSTONE PRECINCT 1 STAGE 2G

PEET FLAGSTONE CITY PTY LTD

IMPORTANT NOTES:

(These notes are an integral part of this plan)

This plan has been prepared for PEET FLAGSTONE CITY PTY LTD

for the purposes of A Disclosure Plan Under the Land Sales Act 1984 (as amended).

It is not to be used by any other person or corporation or for any other purposes and is subject to the following limitations:

Please refer to the approved Development Application for conditions relating to the LOT and to approved Operational Works drawings for services location and possible easements.

THESE DESIGNS AND DRAWINGS ARE COPYRIGHT AND ARE NOT TO BE USED OR REPRODUCED WITHOUT THE WRIT PERMISSION OF VERIS

Data Sources Cadastral Boundaries 30109-LC-Master(CH) FS94 2014.dwg Stage 2 Des Surface.dwg

Retaining Walls X-119992-S2-BASE.dwg

Pre-development Surface Veris survey 11/06/2018.

В	Amend area	8/3/2021	DE
Α	Original	9/12/2020	PS
SSUA	Revisions	Date	Drawn

FLAGSTONE Locality: Local Authority: LOGAN CITY COUNCI Horizontal Meridian: MGA Zone 56 Vertical Level Datum: AHD D 1:250 @ A4 Scale Designed: Meinhardt Drawn: PS 09/12/2020 Checked DE 18/12/2020 08 Mar, 2021 Computer File Ref: 30109-St2G-DP-B.dwa

DISCLOSURE PLAN of Proposed LOT 999 being part of

Lot 2 on SP303089







BRISBANE (07) 3666 4700

WHITSUNDAYS CAIRNS

MACKAY

veris.com.au

ACN 615 735 727

Drawing No 30109-DP 999

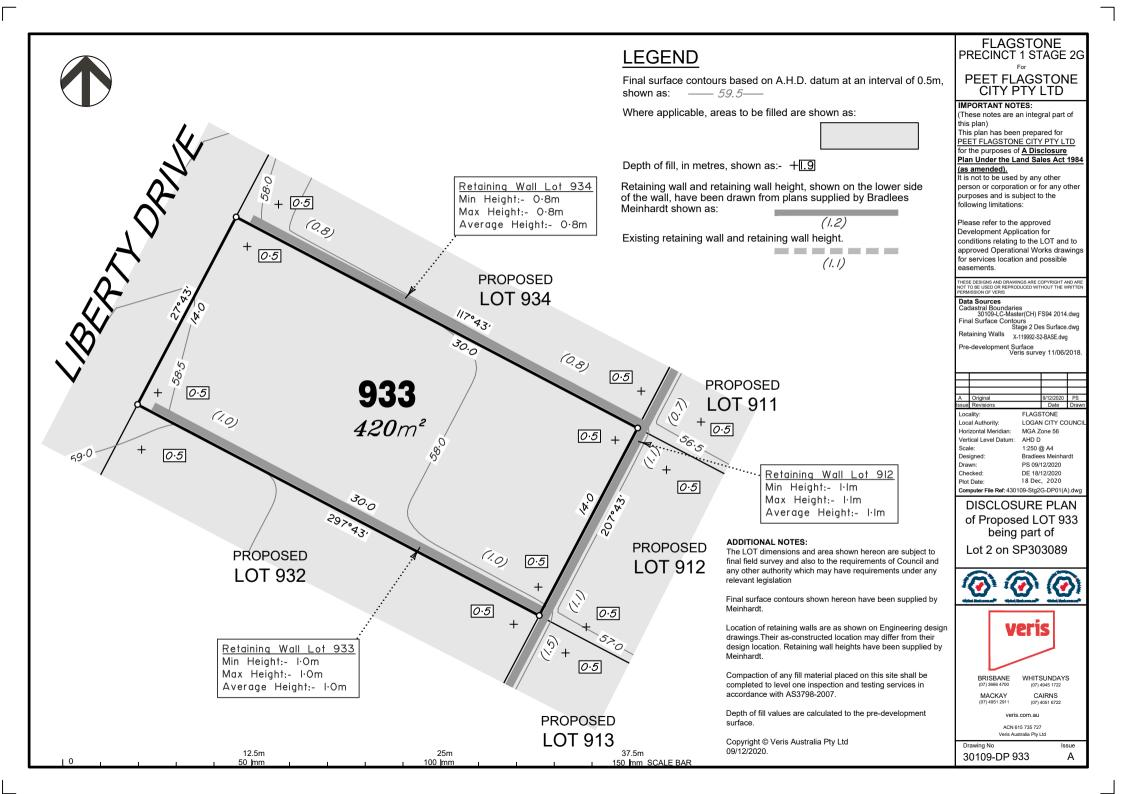
Copyright © Veris Australia Pty Ltd 08/03/2021.

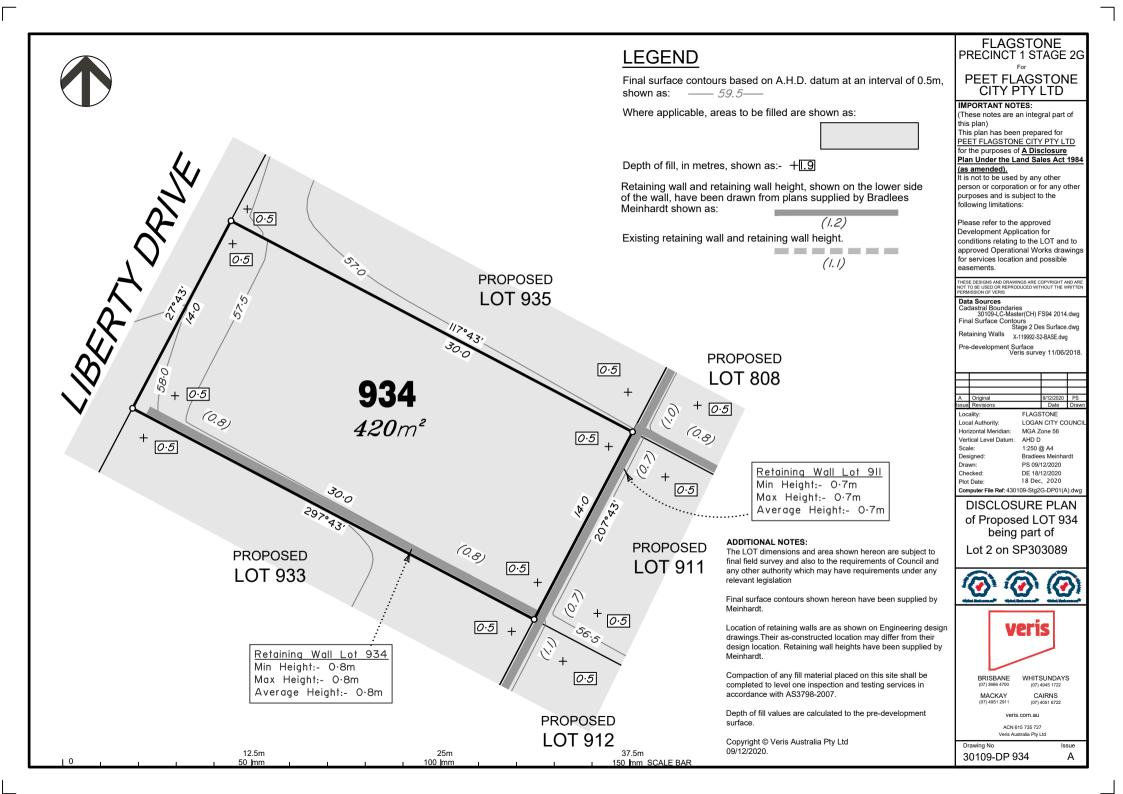
accordance with AS3798-2007.

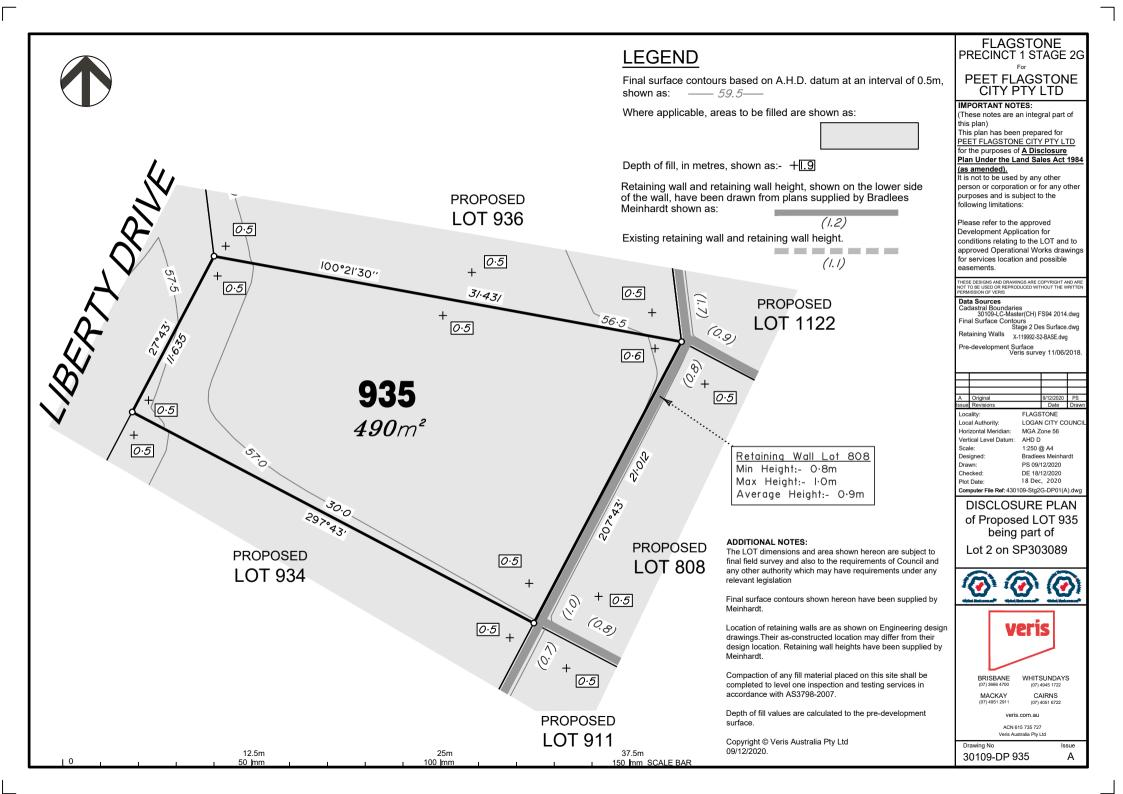
surface.

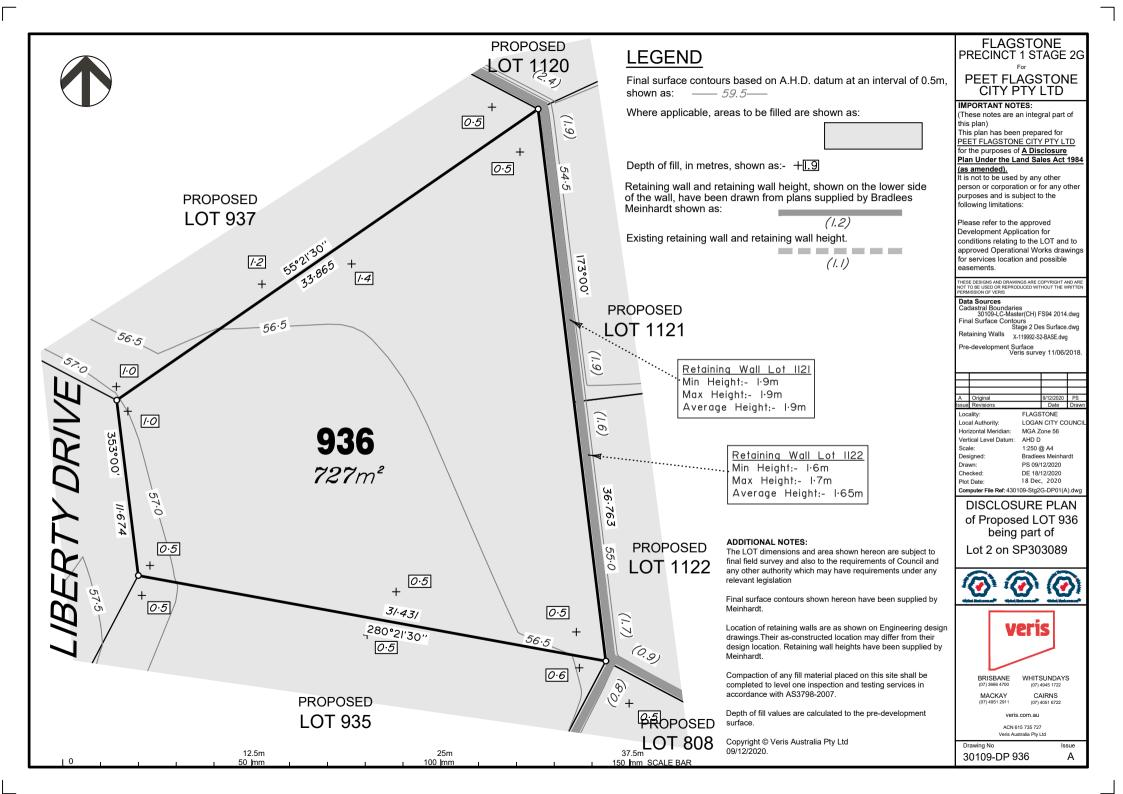
ADDITIONAL NOTES:

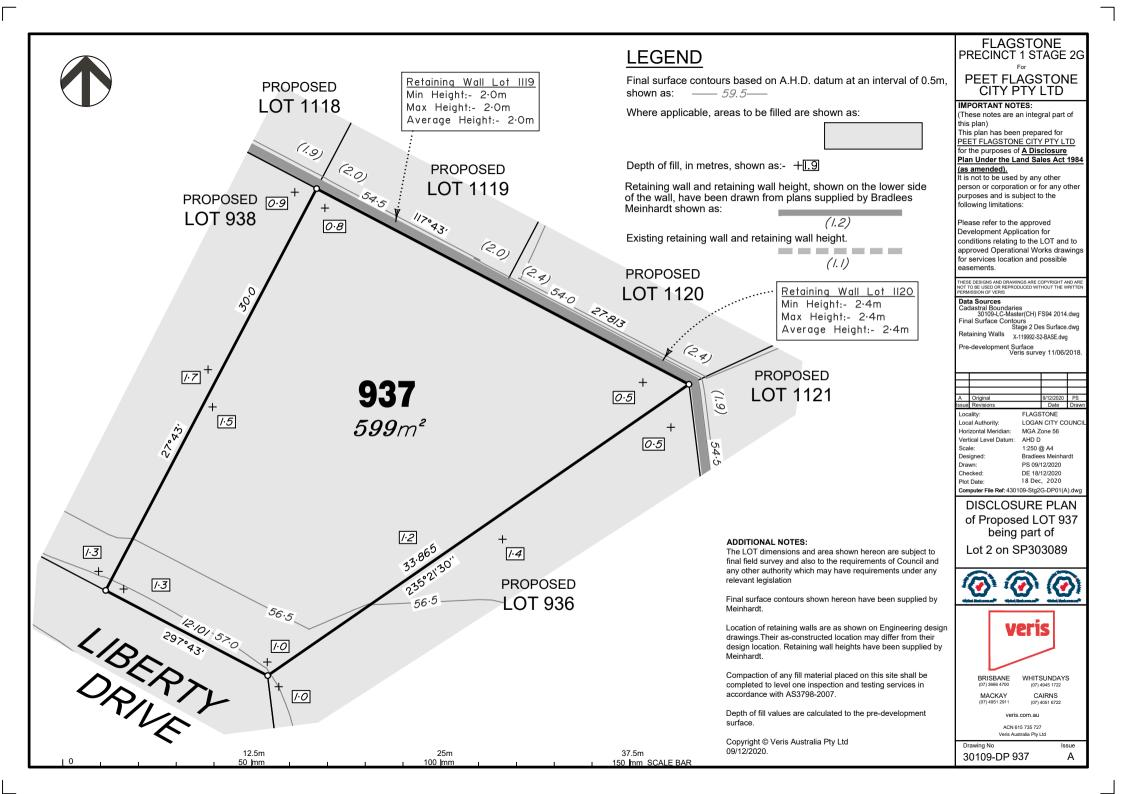
relevant legislation

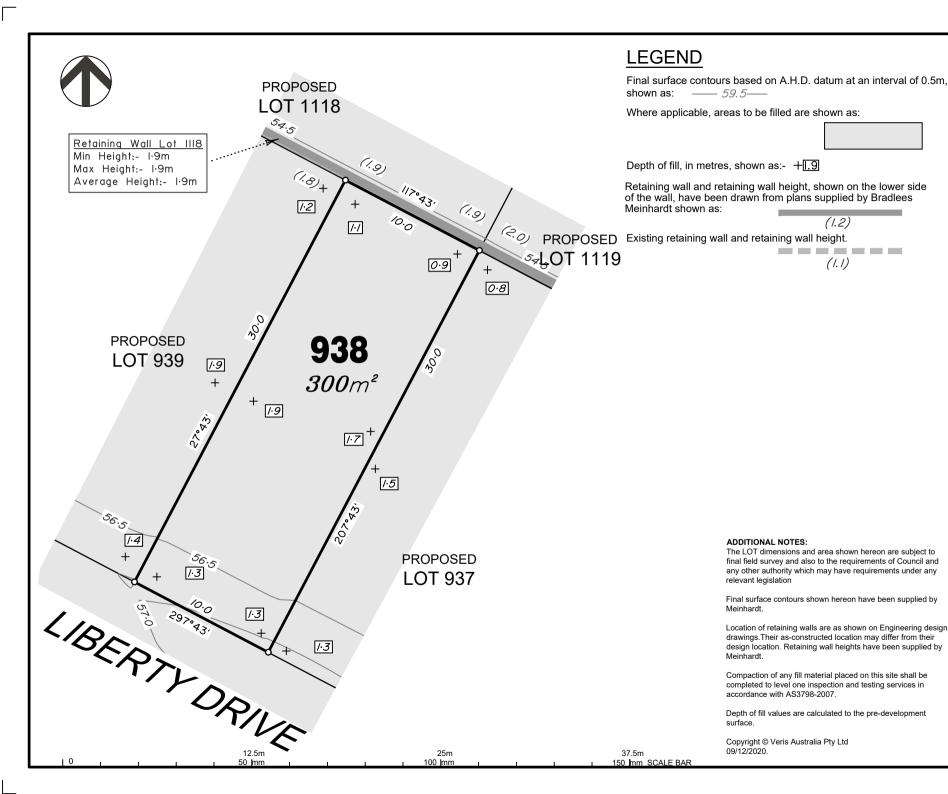












FLAGSTONE PRECINCT 1 STAGE 2G

PEET FLAGSTONE CITY PTY LTD

IMPORTANT NOTES:

(These notes are an integral part of this plan)

This plan has been prepared for PEET FLAGSTONE CITY PTY LTD

for the purposes of A Disclosure Plan Under the Land Sales Act 1984 (as amended).

It is not to be used by any other person or corporation or for any other purposes and is subject to the following limitations:

Please refer to the approved Development Application for conditions relating to the LOT and to approved Operational Works drawings for services location and possible easements

THESE DESIGNS AND DRAWINGS ARE COPYRIGHT AND ARE NOT TO BE USED OR REPRODUCED WITHOUT THE WRITTEN PERMISSION OF VERIS

Data Sources Cadastral Boundaries 30109-LC-Master(CH) FS94 2014.dwg

Final Surface Contours
Stage 2 Des Surface.dwg

Retaining Walls X-119992-S2-BASE.dwg

Pre-development Surface Veris survey 11/06/2018.

- [7	Α	Original		9/12/2020	PS
ls	ssue	Revisions		Date	Drawn
Г	Locality:		FLAGS	TONE	

LOGAN CITY COUNCIL Local Authority Horizontal Meridian: MGA Zone 56

Vertical Level Datum: AHD D 1:250 @ A4 Scale: Bradlees Meinhardt Designed:

PS 09/12/2020 Drawn: Checked: DF 18/12/2020 Plot Date: 18 Dec. 2020 Computer File Ref: 430109-Stg2G-DP01(A).dwg

DISCLOSURE PLAN of Proposed LOT 938 being part of

Lot 2 on SP303089









BRISBANE

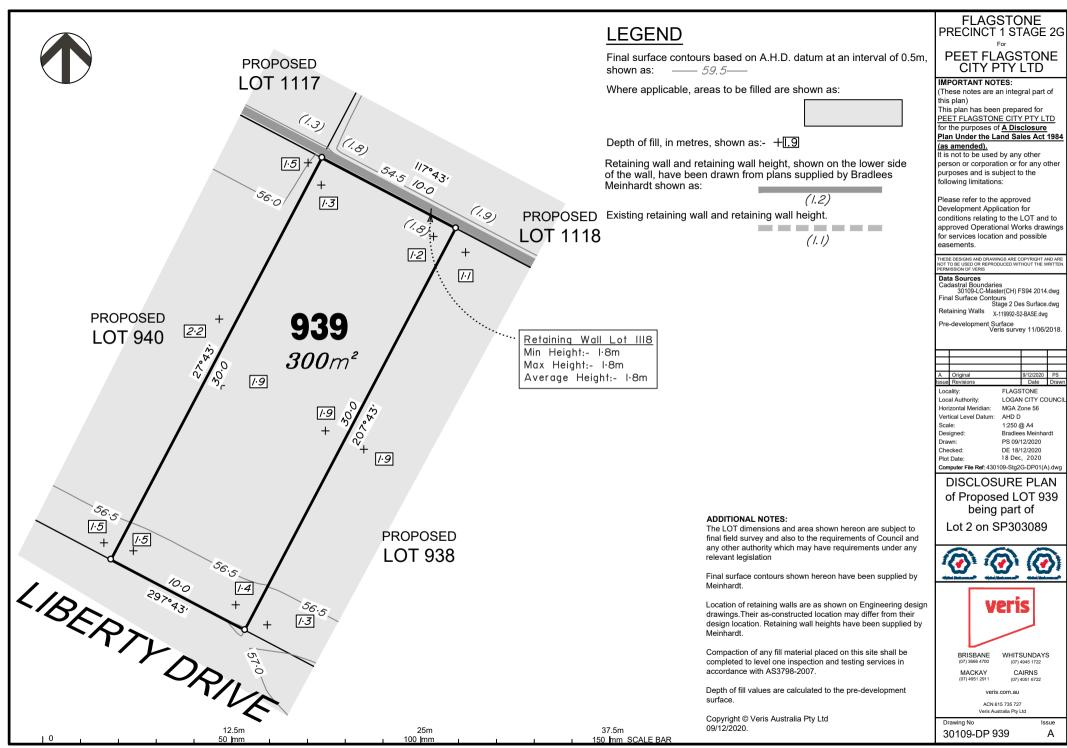
WHITSUNDAYS

MACKAY

CAIRNS (07) 4051 6722

ACN 615 735 727

Veris Australia Ptv Ltd Drawing No



PEET FLAGSTONE CITY PTY LTD

Plan Under the Land Sales Act 1984

person or corporation or for any other


conditions relating to the LOT and to approved Operational Works drawings

Α	Original		9/12/2020	PS
Issue	Revisions		Date	Drawn
Locality:		FLAGS	STONE	

LOGAN CITY COUNCIL

of Proposed LOT 939





FLAGSTONE PRECINCT 1 STAGE 2G

PEET FLAGSTONE CITY PTY LTD

PEET FLAGSTONE CITY PTY LTD

Plan Under the Land Sales Act 1984

person or corporation or for any other purposes and is subject to the

Development Application for conditions relating to the LOT and to approved Operational Works drawings for services location and possible

	Α	Original		9/12/2020	PS
	Issue	Revisions		Date	Drawn
I	Lessitus		EL ACC	TONE	

LOGAN CITY COUNCIL MGA Zone 56

1:250 @ A4 Bradlees Meinhardt

PS 09/12/2020 DF 18/12/2020

18 Dec. 2020 Computer File Ref: 430109-Stg2G-DP01(A).dwg

of Proposed LOT 940 being part of

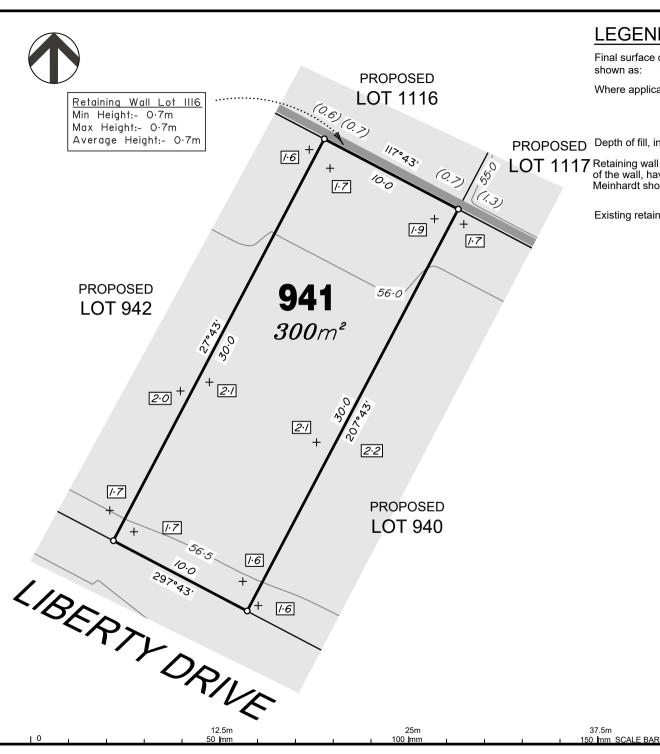






WHITSUNDAYS

(07) 4051 6722



Final surface contours based on A.H.D. datum at an interval of 0.5m, shown as: —— 59.5——

Where applicable, areas to be filled are shown as:

PROPOSED Depth of fill, in metres, shown as:- +1.91

LOT 1117 Retaining wall and retaining wall height, shown on the lower side of the wall, have been drawn from plans supplied by Bradlees

Meinhardt shown as:

Existing retaining wall and retaining wall height.

(1.1)

(1.2)

ADDITIONAL NOTES:

The LOT dimensions and area shown hereon are subject to final field survey and also to the requirements of Council and any other authority which may have requirements under any relevant legislation

Final surface contours shown hereon have been supplied by Meinhardt.

Location of retaining walls are as shown on Engineering design drawings. Their as-constructed location may differ from their design location. Retaining wall heights have been supplied by Meinhardt.

Compaction of any fill material placed on this site shall be completed to level one inspection and testing services in accordance with AS3798-2007.

Depth of fill values are calculated to the pre-development surface.

Copyright © Veris Australia Pty Ltd 09/12/2020.

FLAGSTONE PRECINCT 1 STAGE 2G

PEET FLAGSTONE CITY PTY LTD

IMPORTANT NOTES:

(These notes are an integral part of this plan)

This plan has been prepared for PEET FLAGSTONE CITY PTY LTD

for the purposes of A Disclosure Plan Under the Land Sales Act 1984 (as amended).

It is not to be used by any other person or corporation or for any other purposes and is subject to the following limitations:

Please refer to the approved Development Application for conditions relating to the LOT and to approved Operational Works drawings for services location and possible easements

THESE DESIGNS AND DRAWINGS ARE COPYRIGHT AND ARE NOT TO BE USED OR REPRODUCED WITHOUT THE WRITTEN PERMISSION OF VERIS

Data Sources Cadastral Boundaries 30109-LC-Master(CH) FS94 2014.dwg

Final Surface Contours
Stage 2 Des Surface.dwg

Retaining Walls X-119992-S2-BASE.dwg

Pre-development Surface Veris survey 11/06/2018.

	Α	Original		9/12/2020	PS
	Issue	Revisions		Date	Drawn
I	Loo	olity: El	ACC.	TONE	

LOGAN CITY COUNCIL Local Authority Horizontal Meridian: MGA Zone 56

AHD D Vertical Level Datum: 1:250 @ A4 Scale: Bradlees Meinhardt Designed

PS 09/12/2020 Drawn: Checked: DF 18/12/2020 Plot Date: 18 Dec. 2020 Computer File Ref: 430109-Stg2G-DP01(A).dwg

DISCLOSURE PLAN of Proposed LOT 941 being part of

Lot 2 on SP303089









BRISBANE

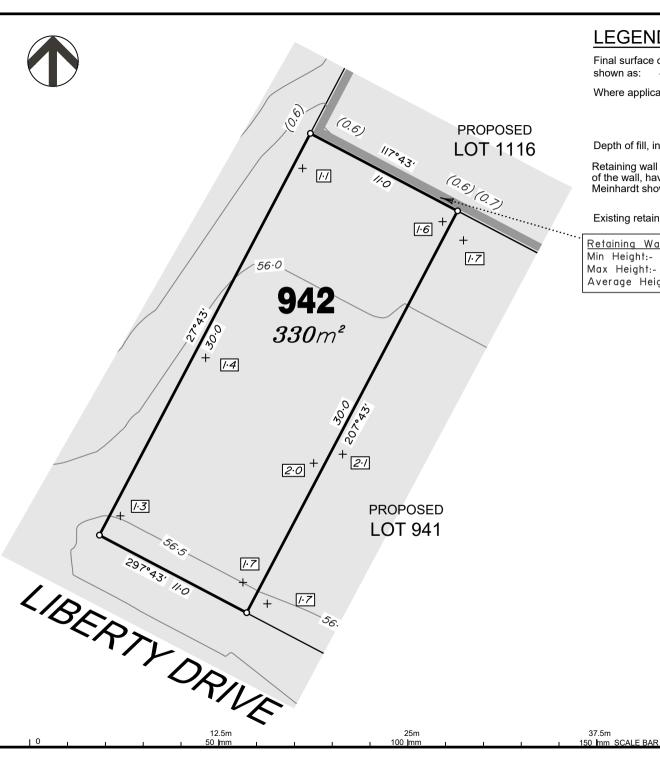
WHITSUNDAYS

MACKAY

CAIRNS (07) 4051 6722

ACN 615 735 727 Veris Australia Ptv Ltd

Drawing No



Final surface contours based on A.H.D. datum at an interval of 0.5m, shown as: —— 59.5——

Where applicable, areas to be filled are shown as:

Depth of fill, in metres, shown as:- +1.9

Retaining wall and retaining wall height, shown on the lower side of the wall, have been drawn from plans supplied by Bradlees Meinhardt shown as:

ADDITIONAL NOTES:

relevant legislation

Meinhardt.

Meinhardt.

surface.

09/12/2020.

accordance with AS3798-2007.

Copyright © Veris Australia Pty Ltd

(1.2)

(1,1)

The LOT dimensions and area shown hereon are subject to final field survey and also to the requirements of Council and any other authority which may have requirements under any

Final surface contours shown hereon have been supplied by

Location of retaining walls are as shown on Engineering design drawings. Their as-constructed location may differ from their design location. Retaining wall heights have been supplied by

Compaction of any fill material placed on this site shall be

completed to level one inspection and testing services in

Depth of fill values are calculated to the pre-development

Existing retaining wall and retaining wall height.

Retaining Wall Lot 1116 Min Height:- 0.6m Max Height:- 0.6m Average Height:- 0.6m

FLAGSTONE PRECINCT 1 STAGE 2G

PEET FLAGSTONE CITY PTY LTD

IMPORTANT NOTES:

(These notes are an integral part of this plan)

This plan has been prepared for PEET FLAGSTONE CITY PTY LTD

for the purposes of A Disclosure Plan Under the Land Sales Act 1984 (as amended).

It is not to be used by any other person or corporation or for any other purposes and is subject to the following limitations:

Please refer to the approved Development Application for conditions relating to the LOT and to approved Operational Works drawings for services location and possible easements

THESE DESIGNS AND DRAWINGS ARE COPYRIGHT AND ARE NOT TO BE USED OR REPRODUCED WITHOUT THE WRITTEN PERMISSION OF VERIS

Data Sources Cadastral Boundaries 30109-LC-Master(CH) FS94 2014.dwg

Final Surface Contours
Stage 2 Des Surface.dwg

Retaining Walls X-119992-S2-BASE.dwg

Pre-development Surface Veris survey 11/06/2018.

Α	Original		9/12/2020	PS
Issue	Revisions		Date	Drawn
Loc	ality:	FLAGS	TONE	

Local Authority: LOGAN CITY COUNCIL Horizontal Meridian: MGA Zone 56

Vertical Level Datum: AHD D 1:250 @ A4 Scale: Bradlees Meinhardt Designed:

PS 09/12/2020 Drawn: Checked: DF 18/12/2020 Plot Date: 18 Dec. 2020 Computer File Ref: 430109-Stg2G-DP01(A).dwg

DISCLOSURE PLAN of Proposed LOT 942 being part of

Lot 2 on SP303089









BRISBANE

WHITSUNDAYS CAIRNS

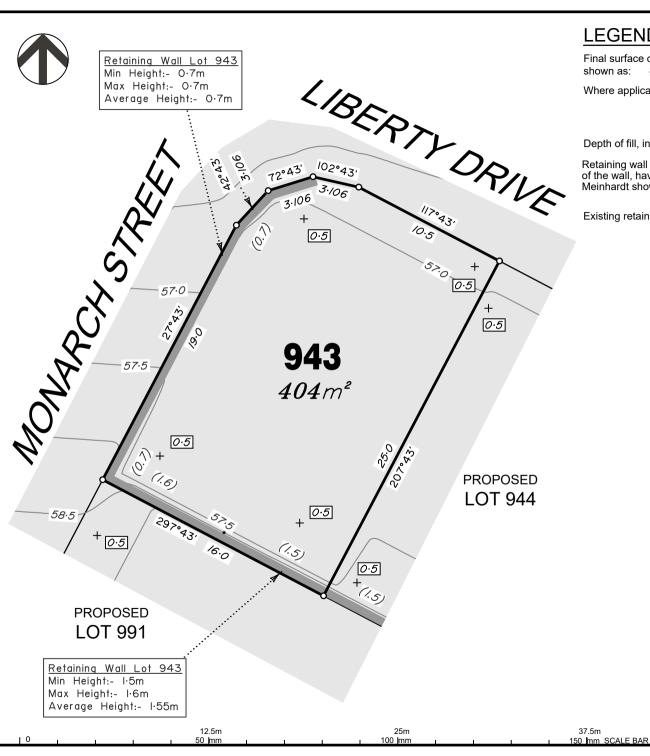
MACKAY

(07) 4051 6722

ACN 615 735 727 Veris Australia Ptv Ltd

30109-DP 942

Drawing No



Final surface contours based on A.H.D. datum at an interval of 0.5m, shown as: —— 59.5——

Where applicable, areas to be filled are shown as:

Depth of fill, in metres, shown as:- +1.9

Retaining wall and retaining wall height, shown on the lower side of the wall, have been drawn from plans supplied by Bradlees Meinhardt shown as:

ADDITIONAL NOTES:

accordance with AS3798-2007.

relevant legislation

Meinhardt.

Meinhardt.

surface.

(1.2)

Existing retaining wall and retaining wall height.

(1.1)

FLAGSTONE PRECINCT 1 STAGE 2G

PEET FLAGSTONE CITY PTY LTD

IMPORTANT NOTES:

(These notes are an integral part of this plan)

This plan has been prepared for PEET FLAGSTONE CITY PTY LTD

for the purposes of A Disclosure Plan Under the Land Sales Act 1984 (as amended).

It is not to be used by any other person or corporation or for any other purposes and is subject to the following limitations:

Please refer to the approved Development Application for conditions relating to the LOT and to approved Operational Works drawings for services location and possible easements

THESE DESIGNS AND DRAWINGS ARE COPYRIGHT AND ARE NOT TO BE USED OR REPRODUCED WITHOUT THE WRITTEN PERMISSION OF VERIS

Data Sources Cadastral Boundaries 30109-LC-Master(CH) FS94 2014.dwg

Final Surface Contours
Stage 2 Des Surface.dwg

Retaining Walls X-119992-S2-BASE.dwg

Pre-development Surface Veris survey 11/06/2018.

Α	Original	9/12/2020	PS
Issue	Revisions	Date	Drawn

Locality: FLAGSTONE LOGAN CITY COUNCIL Local Authority Horizontal Meridian: MGA Zone 56

AHD D Vertical Level Datum: 1:250 @ A4 Scale: Bradlees Meinhardt Designed PS 09/12/2020 Drawn:

Checked: DF 18/12/2020 Plot Date: 18 Dec. 2020 Computer File Ref: 430109-Stg2G-DP01(A).dwg

DISCLOSURE PLAN of Proposed LOT 943 being part of

Lot 2 on SP303089







BRISBANE

WHITSUNDAYS

MACKAY

CAIRNS (07) 4051 6722

ACN 615 735 727 Veris Australia Ptv Ltd

Drawing No

30109-DP 943

Copyright © Veris Australia Pty Ltd 09/12/2020.

The LOT dimensions and area shown hereon are subject to final field survey and also to the requirements of Council and

any other authority which may have requirements under any

Final surface contours shown hereon have been supplied by


Location of retaining walls are as shown on Engineering design

drawings. Their as-constructed location may differ from their design location. Retaining wall heights have been supplied by

Compaction of any fill material placed on this site shall be

completed to level one inspection and testing services in

Depth of fill values are calculated to the pre-development



Final surface contours based on A.H.D. datum at an interval of 0.5m, shown as: —— 59.5——

Where applicable, areas to be filled are shown as:

Depth of fill, in metres, shown as:- +1.9

Retaining wall and retaining wall height, shown on the lower side of the wall, have been drawn from plans supplied by Bradlees Meinhardt shown as:

(1.2)

Existing retaining wall and retaining wall height.

(1.1)

The LOT dimensions and area shown hereon are subject to final field survey and also to the requirements of Council and

any other authority which may have requirements under any

Final surface contours shown hereon have been supplied by

Location of retaining walls are as shown on Engineering design

drawings. Their as-constructed location may differ from their

Compaction of any fill material placed on this site shall be

completed to level one inspection and testing services in

Depth of fill values are calculated to the pre-development

design location. Retaining wall heights have been supplied by

FLAGSTONE PRECINCT 1 STAGE 2G

PEET FLAGSTONE CITY PTY LTD

IMPORTANT NOTES:

(These notes are an integral part of this plan)

This plan has been prepared for PEET FLAGSTONE CITY PTY LTD

for the purposes of A Disclosure Plan Under the Land Sales Act 1984 (as amended).

It is not to be used by any other person or corporation or for any other purposes and is subject to the following limitations:

Please refer to the approved Development Application for conditions relating to the LOT and to approved Operational Works drawings for services location and possible easements

THESE DESIGNS AND DRAWINGS ARE COPYRIGHT AND ARE NOT TO BE USED OR REPRODUCED WITHOUT THE WRITTEN PERMISSION OF VERIS

Data Sources Cadastral Boundaries 30109-LC-Master(CH) FS94 2014.dwg

Final Surface Contours
Stage 2 Des Surface.dwg

Retaining Walls X-119992-S2-BASE.dwg

Pre-development Surface Veris survey 11/06/2018.

Α	Original		9/12/2020	PS
Issue	Revisions		Date	Drawn
Loc	ality:	FLAGS	TONE	

Local Authority: LOGAN CITY COUNCIL Horizontal Meridian: MGA Zone 56

Vertical Level Datum: AHD D 1:250 @ A4 Scale: Bradlees Meinhardt Designed

PS 09/12/2020 Drawn: Checked: DF 18/12/2020 Plot Date: 18 Dec. 2020 Computer File Ref: 430109-Stg2G-DP01(A).dwg

DISCLOSURE PLAN of Proposed LOT 944 being part of

Lot 2 on SP303089







WHITSUNDAYS

BRISBANE

MACKAY

CAIRNS (07) 4051 6722

ACN 615 735 727

Veris Australia Ptv Ltd

Drawing No 30109-DP 944

Copyright © Veris Australia Pty Ltd 09/12/2020.

accordance with AS3798-2007.

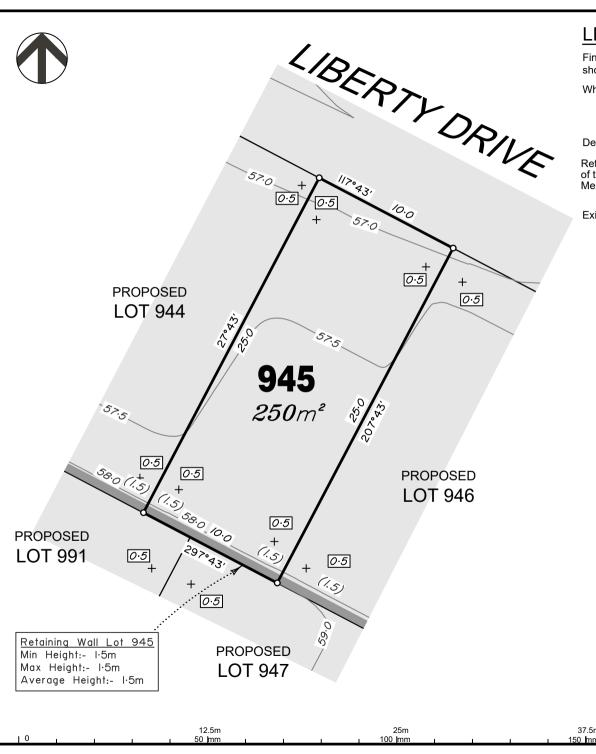
ADDITIONAL NOTES:

relevant legislation

Meinhardt.

Meinhardt.

surface.



Final surface contours based on A.H.D. datum at an interval of 0.5m, shown as: —— 59.5——

Where applicable, areas to be filled are shown as:

Depth of fill, in metres, shown as:- +1.9

Retaining wall and retaining wall height, shown on the lower side of the wall, have been drawn from plans supplied by Bradlees Meinhardt shown as:

ADDITIONAL NOTES:

relevant legislation

Meinhardt.

Meinhardt.

surface.

09/12/2020.

accordance with AS3798-2007.

Copyright © Veris Australia Pty Ltd

(1.2)

Existing retaining wall and retaining wall height.

(1.1)

The LOT dimensions and area shown hereon are subject to

final field survey and also to the requirements of Council and

any other authority which may have requirements under any

Final surface contours shown hereon have been supplied by

Location of retaining walls are as shown on Engineering design drawings. Their as-constructed location may differ from their

design location. Retaining wall heights have been supplied by

Compaction of any fill material placed on this site shall be

completed to level one inspection and testing services in

Depth of fill values are calculated to the pre-development

FLAGSTONE PRECINCT 1 STAGE 2G

PEET FLAGSTONE CITY PTY LTD

IMPORTANT NOTES:

(These notes are an integral part of this plan)

This plan has been prepared for PEET FLAGSTONE CITY PTY LTD

for the purposes of A Disclosure Plan Under the Land Sales Act 1984 (as amended).

It is not to be used by any other person or corporation or for any other purposes and is subject to the following limitations:

Please refer to the approved Development Application for conditions relating to the LOT and to approved Operational Works drawings for services location and possible easements

THESE DESIGNS AND DRAWINGS ARE COPYRIGHT AND ARE NOT TO BE USED OR REPRODUCED WITHOUT THE WRITTEN PERMISSION OF VERIS

Data Sources Cadastral Boundaries 30109-LC-Master(CH) FS94 2014.dwg

Final Surface Contours
Stage 2 Des Surface.dwg

Retaining Walls X-119992-S2-BASE.dwg

Pre-development Surface Veris survey 11/06/2018.

Α	Original	9/12/2020	PS
Issue	Revisions	Date	Drawn

FLAGSTONE Locality: LOGAN CITY COUNCIL Local Authority Horizontal Meridian: MGA Zone 56

Vertical Level Datum: AHD D 1:250 @ A4 Scale: Bradlees Meinhardt Designed

PS 09/12/2020 Drawn: Checked: DF 18/12/2020

Plot Date: 18 Dec. 2020 Computer File Ref: 430109-Stg2G-DP01(A).dwg

DISCLOSURE PLAN of Proposed LOT 947 being part of

Lot 2 on SP303089







BRISBANE

WHITSUNDAYS

MACKAY

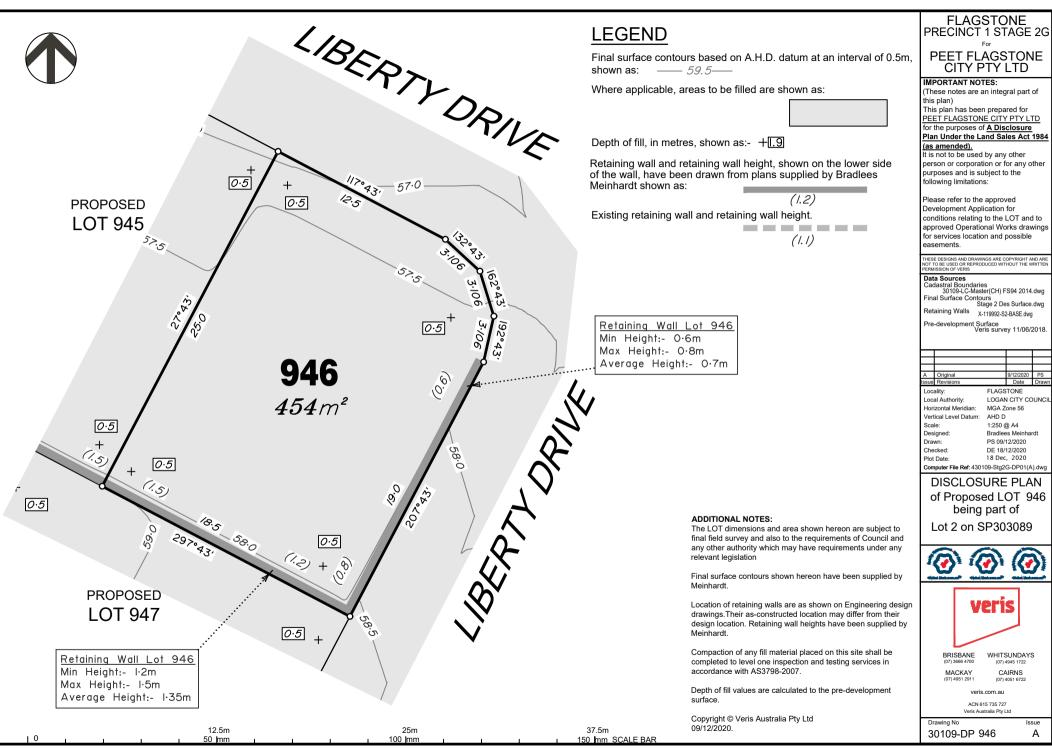
CAIRNS (07) 4051 6722

ACN 615 735 727 Veris Australia Ptv Ltd

Drawing No

30109-DP 945

37.5m 150 mm SCALE BAR



PEET FLAGSTONE CITY PTY LTD

for the purposes of A Disclosure Plan Under the Land Sales Act 1984

It is not to be used by any other person or corporation or for any other

purposes and is subject to the

conditions relating to the LOT and to approved Operational Works drawings for services location and possible

Α	Original	9/12/2020	P
Issue	Revisions	Date	Dra

FLAGSTONE LOGAN CITY COUNCIL MGA Zone 56

1:250 @ A4 Bradlees Meinhardt

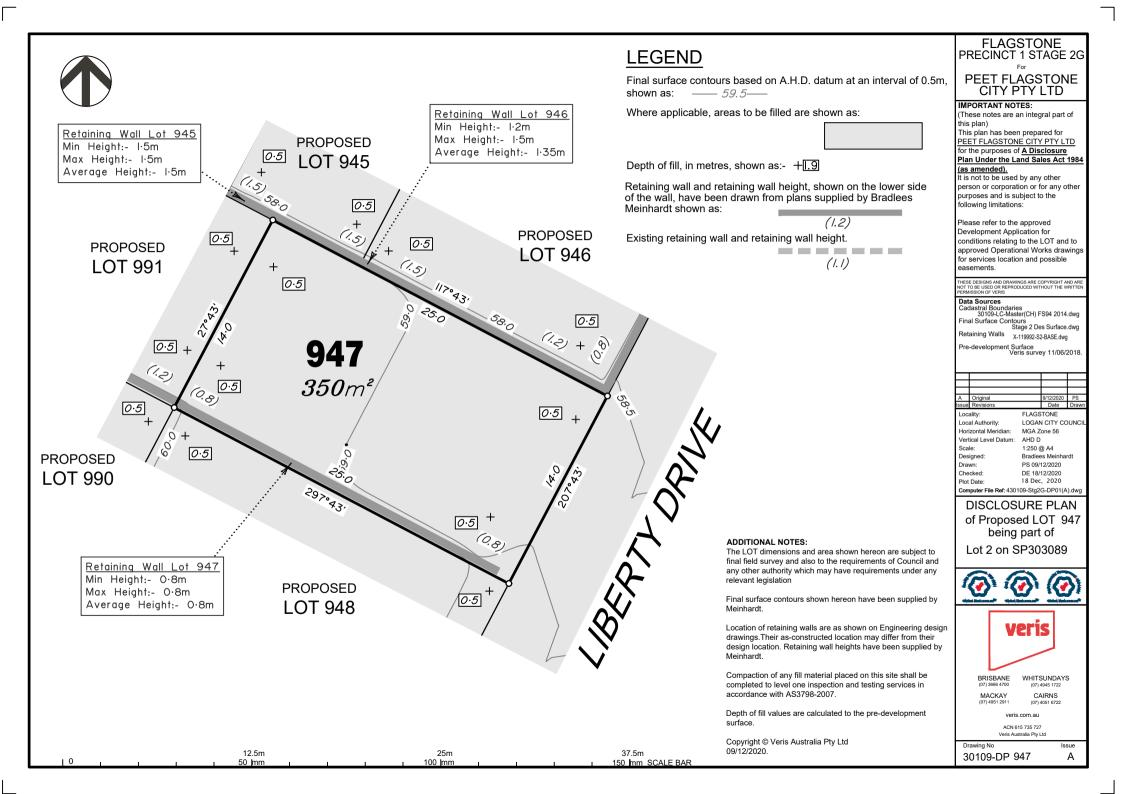
DF 18/12/2020 18 Dec. 2020

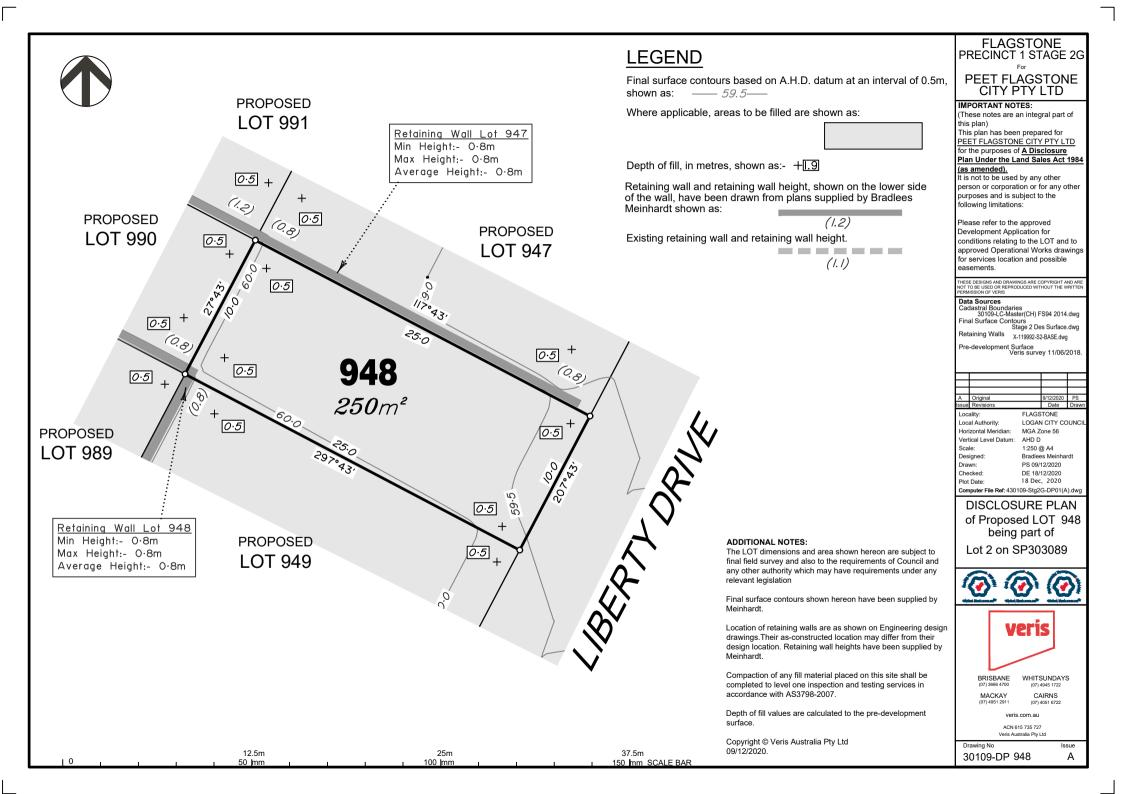
DISCLOSURE PLAN of Proposed LOT 946

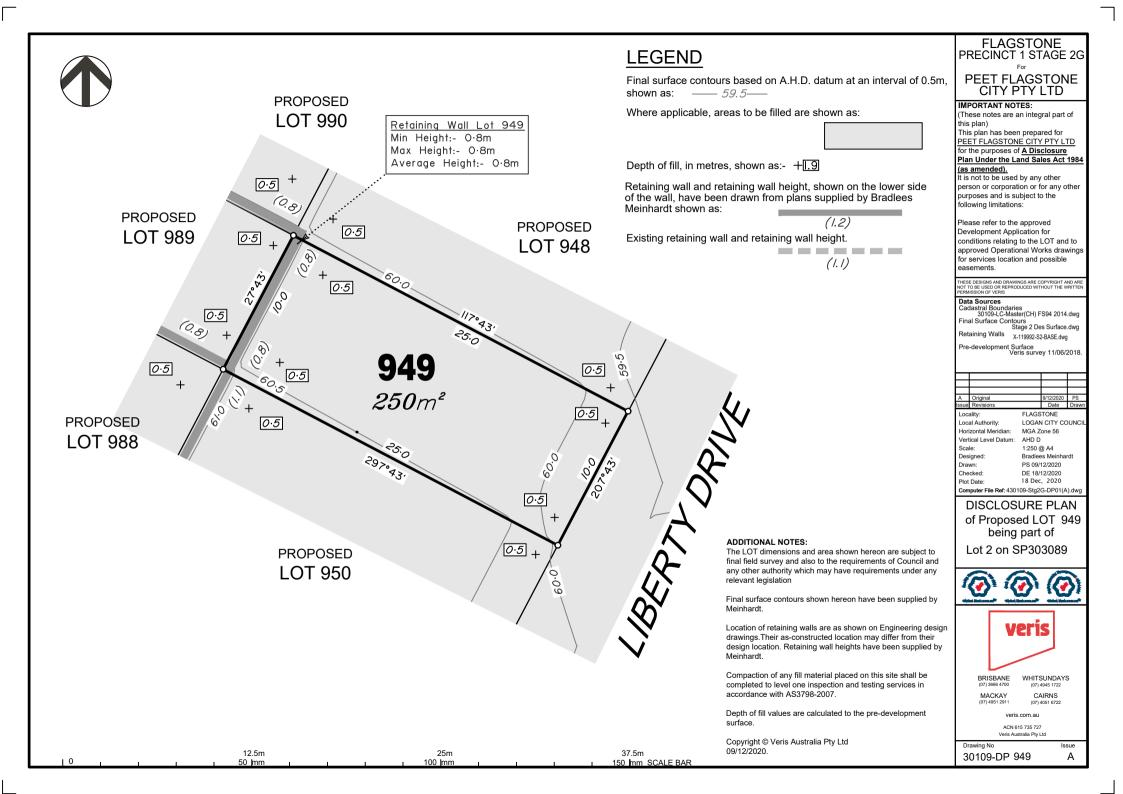





WHITSUNDAYS

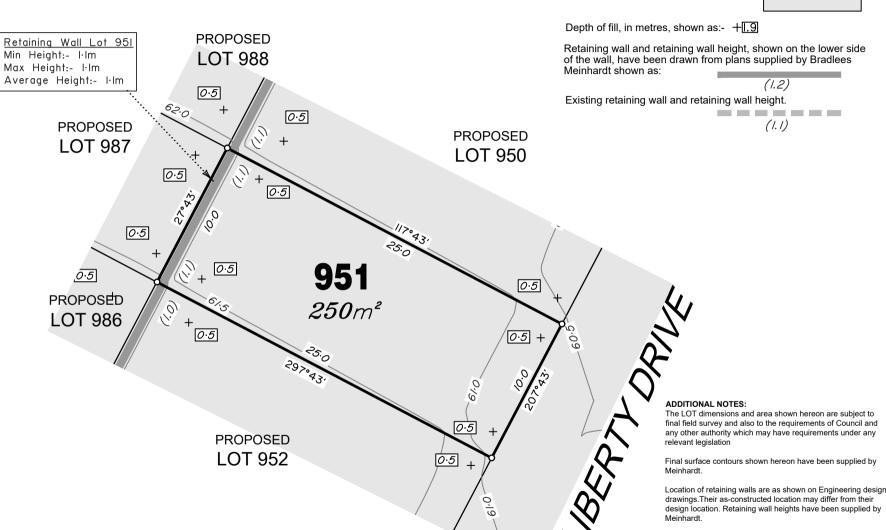












25m

12.5m

LEGEND

Final surface contours based on A.H.D. datum at an interval of 0.5m, shown as: —— 59.5——

Where applicable, areas to be filled are shown as:

Retaining wall and retaining wall height, shown on the lower side of the wall, have been drawn from plans supplied by Bradlees

(1.1)

Compaction of any fill material placed on this site shall be

completed to level one inspection and testing services in

Depth of fill values are calculated to the pre-development

accordance with AS3798-2007.

Copyright © Veris Australia Pty Ltd

surface.

37.5m

150 mm SCALE BAR

09/12/2020.

(1.2)

FLAGSTONE PRECINCT 1 STAGE 2G

PEET FLAGSTONE CITY PTY LTD

IMPORTANT NOTES:

(These notes are an integral part of this plan)

This plan has been prepared for PEET FLAGSTONE CITY PTY LTD

for the purposes of A Disclosure Plan Under the Land Sales Act 1984 (as amended).

It is not to be used by any other person or corporation or for any other purposes and is subject to the following limitations:

Please refer to the approved Development Application for conditions relating to the LOT and to approved Operational Works drawings for services location and possible easements.

THESE DESIGNS AND DRAWINGS ARE COPYRIGHT AND ARE NOT TO BE USED OR REPRODUCED WITHOUT THE WRITTEN PERMISSION OF VERIS

PERMISSION OF THE PROPERTY OF

Retaining Walls X-119992-S2-BASE.dwg

Pre-development Surface Veris survey 11/06/2018.

A Original

FLAGSTONE Locality: Local Authority LOGAN CITY COUNC Horizontal Meridian: MGA Zone 56

Vertical Level Datum: AHD D 1:250 @ A4 Scale: Bradlees Meinhardt Designed:

PS 09/12/2020 Drawn: Checked: DF 18/12/2020

Plot Date: 18 Dec. 2020 Computer File Ref: 430109-Stg2G-DP01(A).dwg

DISCLOSURE PLAN of Proposed LOT 951 being part of

Lot 2 on SP303089









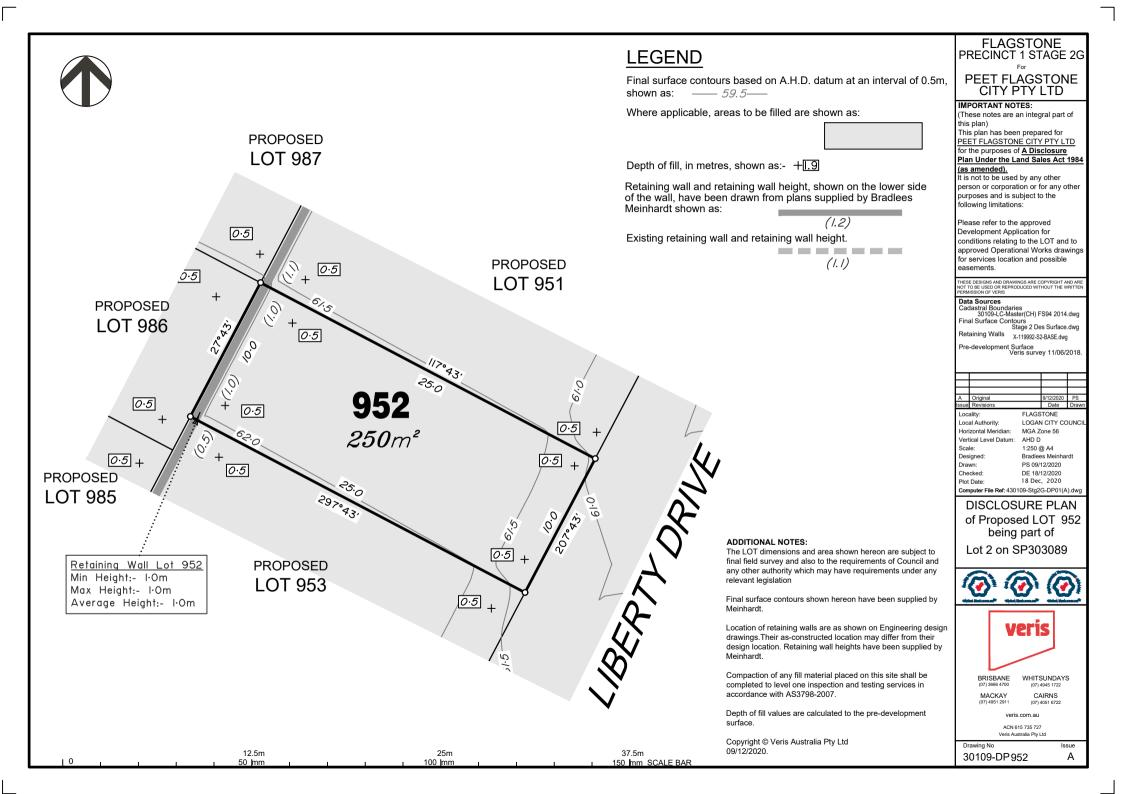
BRISBANE

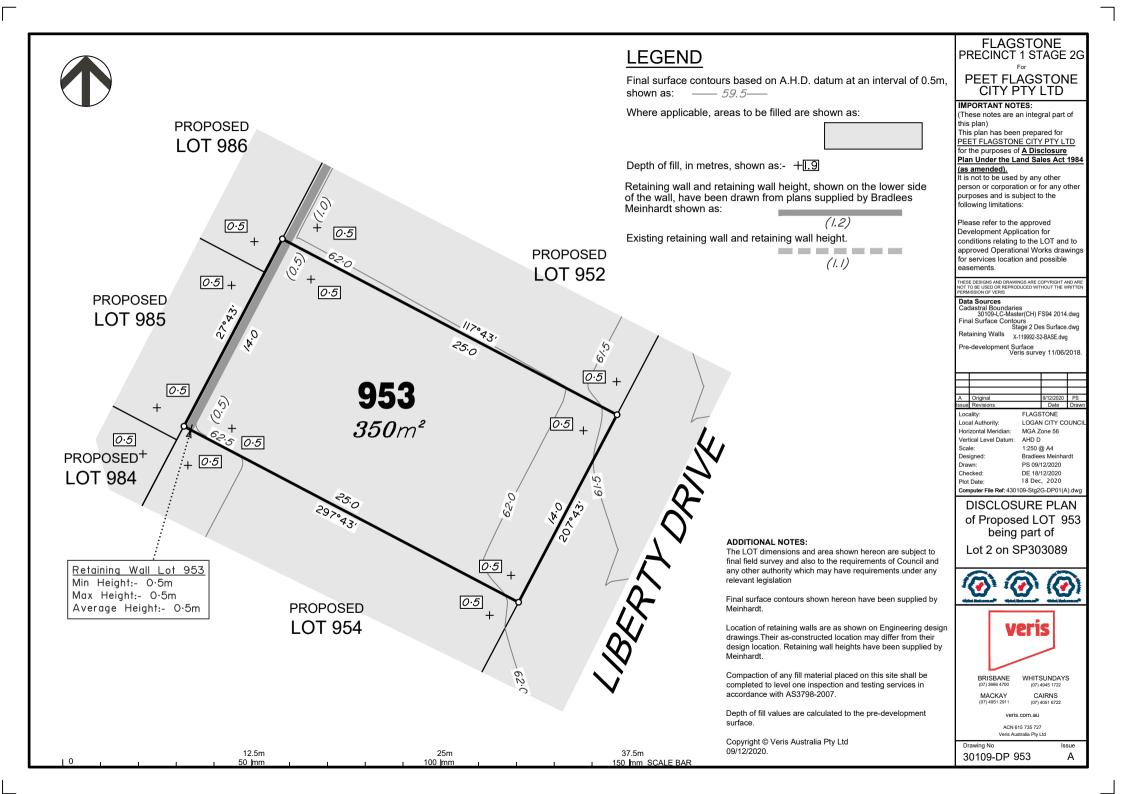
WHITSUNDAYS CAIRNS (07) 4051 6722

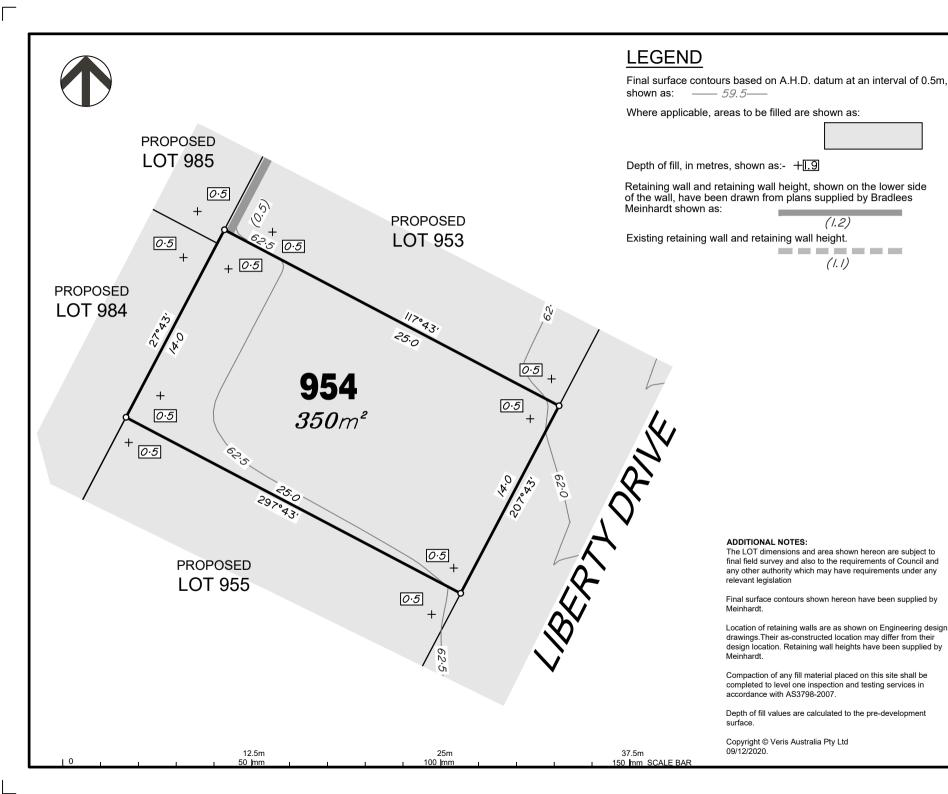
MACKAY (07) 4951 291

ACN 615 735 727 Veris Australia Ptv Ltd

Drawing No







FLAGSTONE PRECINCT 1 STAGE 2G

PEET FLAGSTONE CITY PTY LTD

IMPORTANT NOTES:

(These notes are an integral part of this plan)

This plan has been prepared for PEET FLAGSTONE CITY PTY LTD

for the purposes of A Disclosure Plan Under the Land Sales Act 1984 (as amended).

It is not to be used by any other person or corporation or for any other purposes and is subject to the following limitations:

Please refer to the approved Development Application for conditions relating to the LOT and to approved Operational Works drawings for services location and possible easements.

THESE DESIGNS AND DRAWINGS ARE COPYRIGHT AND ARE NOT TO BE USED OR REPRODUCED WITHOUT THE WRITTEN PERMISSION OF VERIS

Data Sources Cadastral Boundaries 30109-LC-Master(CH) FS94 2014.dwg

Final Surface Contours
Stage 2 Des Surface.dwg

Retaining Walls X-119992-S2-BASE.dwg

Pre-development Surface Veris survey 11/06/2018.

Α	Original		9/12/2020	PS
Issue	Revisions		Date	Drawn
Locality:		FLAGS	TONE	

Local Authority LOGAN CITY COUNCIL Horizontal Meridian: MGA Zone 56 Vertical Level Datum: AHD D

1:250 @ A4 Scale: Bradlees Meinhardt Designed:

PS 09/12/2020 Drawn: Checked: DF 18/12/2020

Plot Date: 18 Dec. 2020 Computer File Ref: 430109-Stg2G-DP01(A).dwg

DISCLOSURE PLAN of Proposed LOT 954 being part of

Lot 2 on SP303089









BRISBANE

WHITSUNDAYS

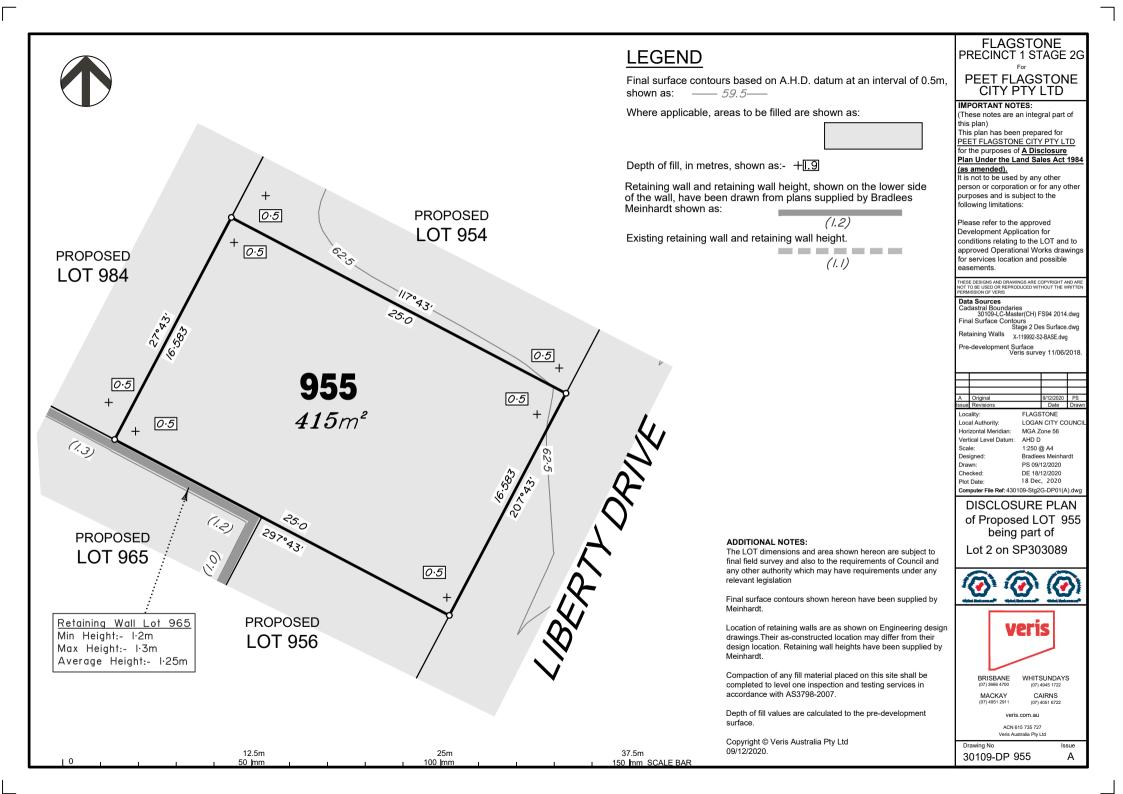
MACKAY (07) 4951 2911

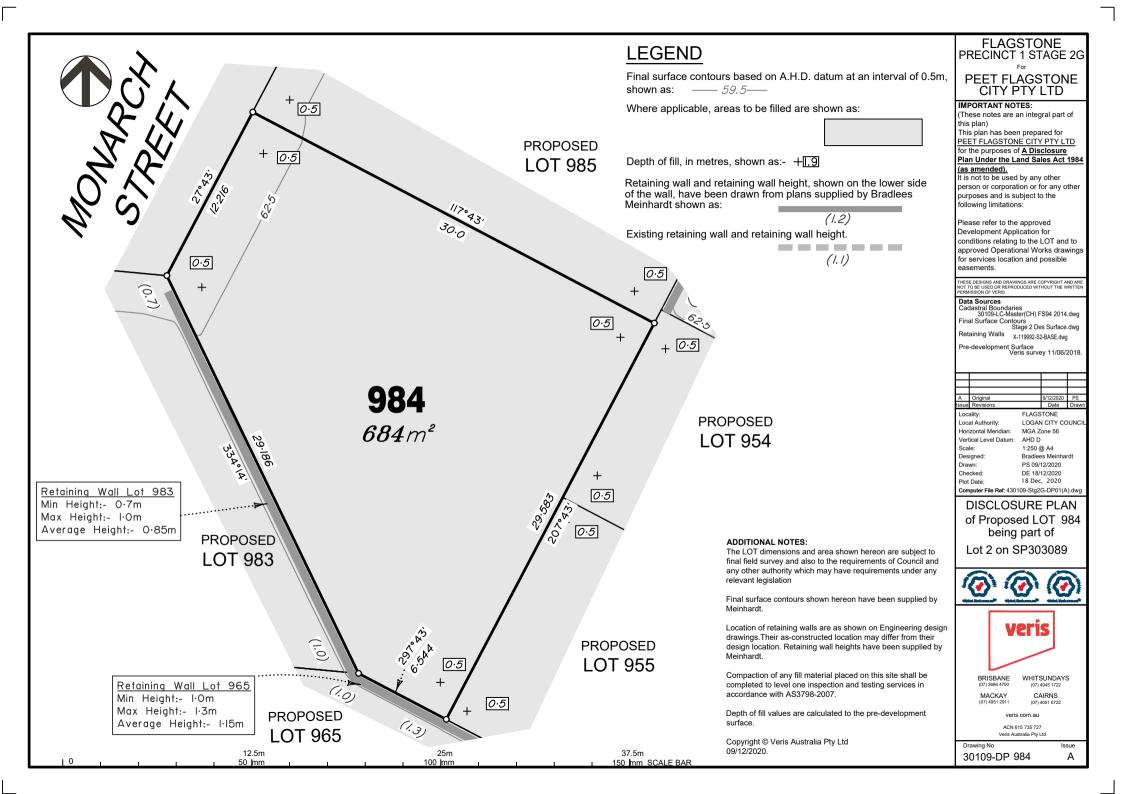
CAIRNS (07) 4051 6722

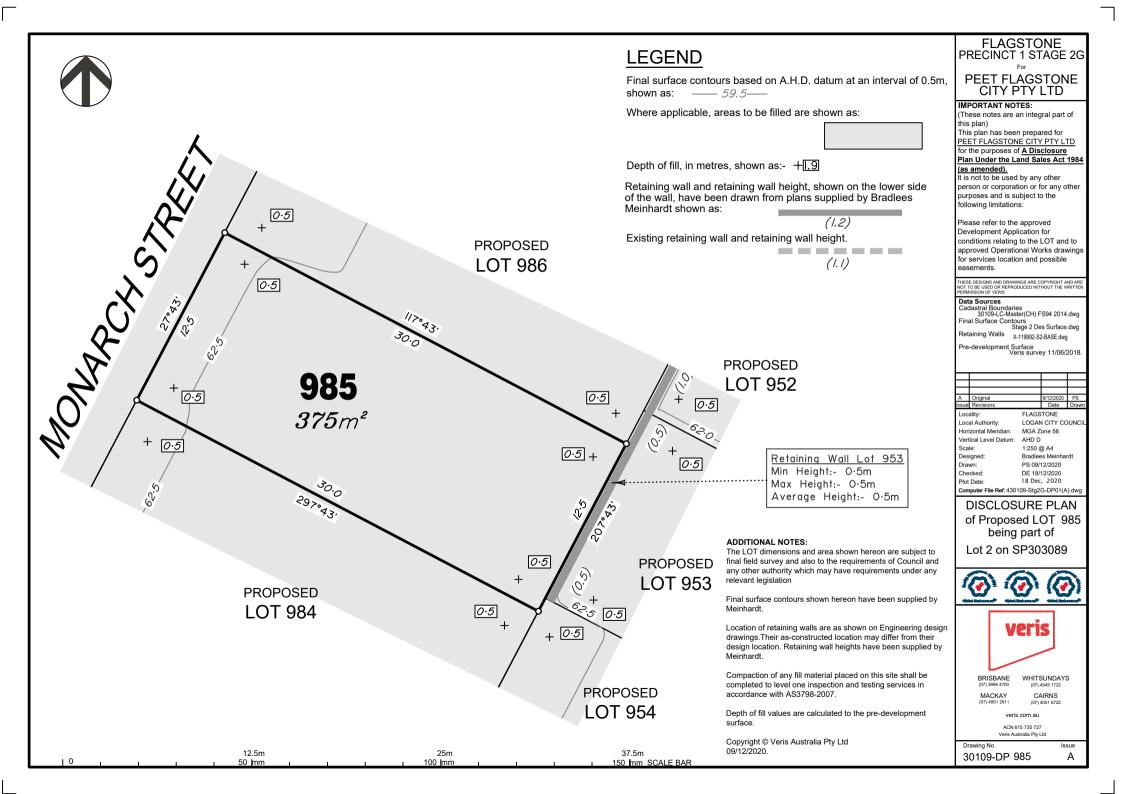
ACN 615 735 727

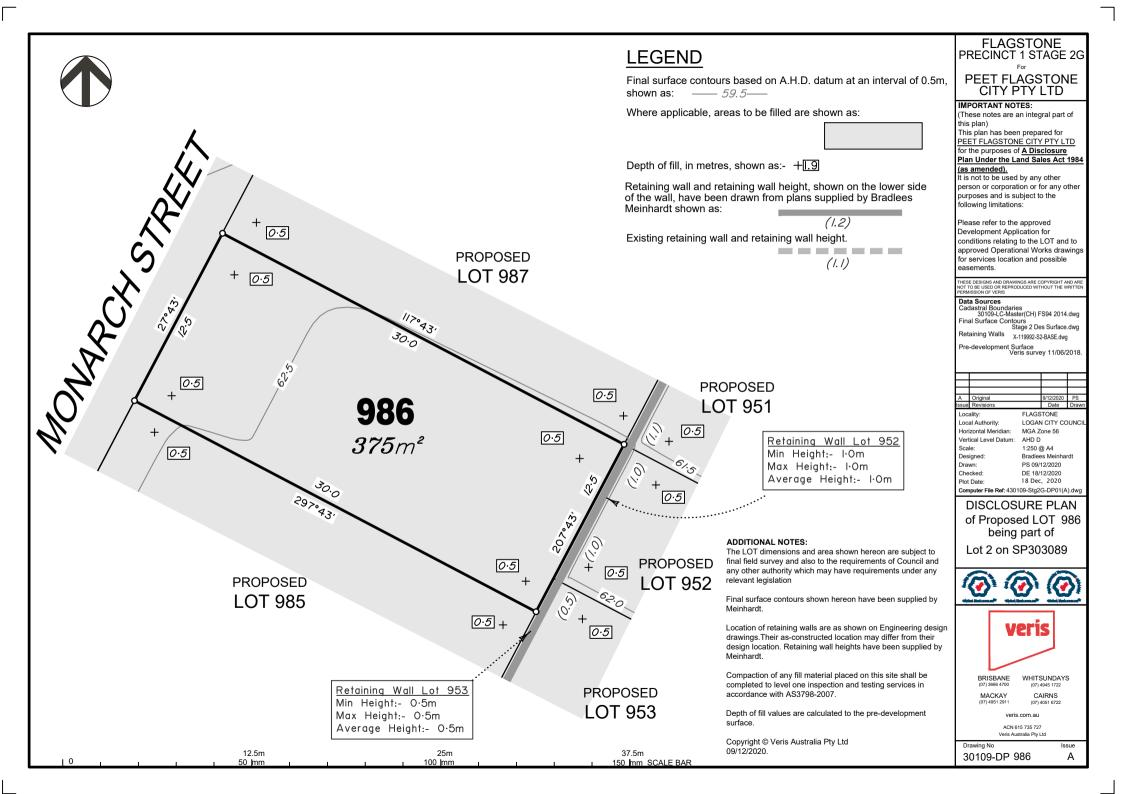
Veris Australia Ptv Ltd

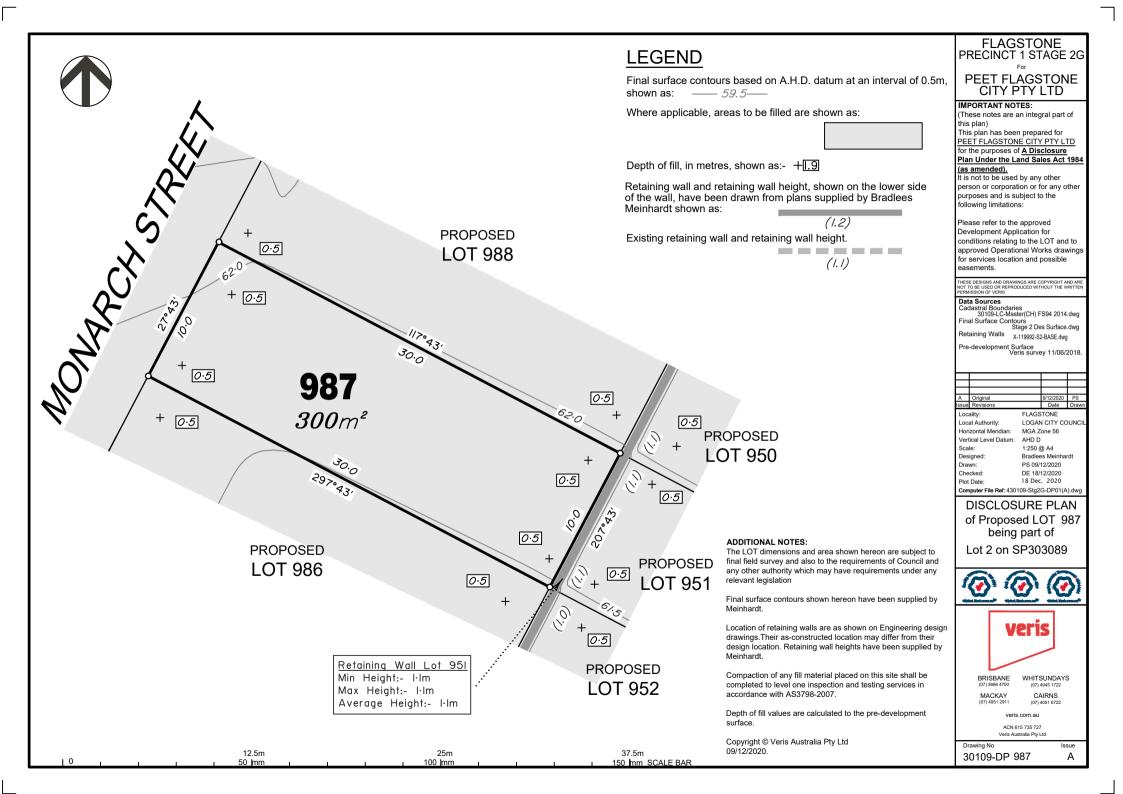
Drawing No




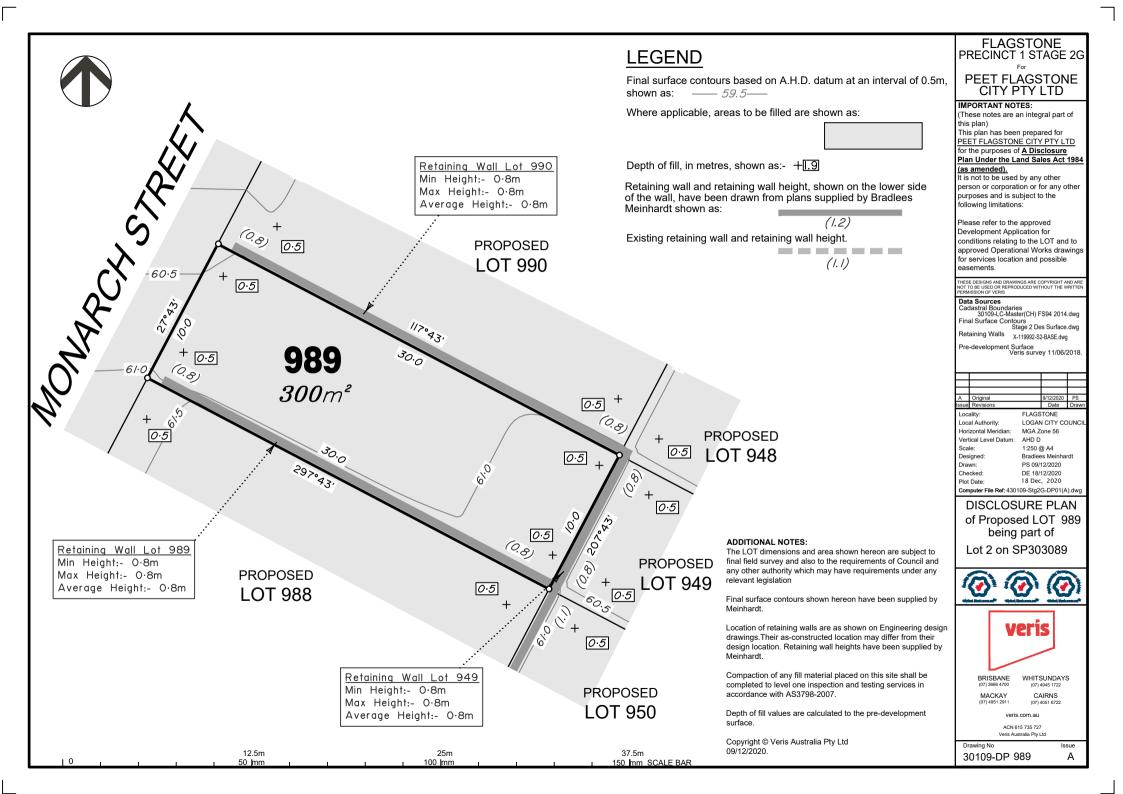


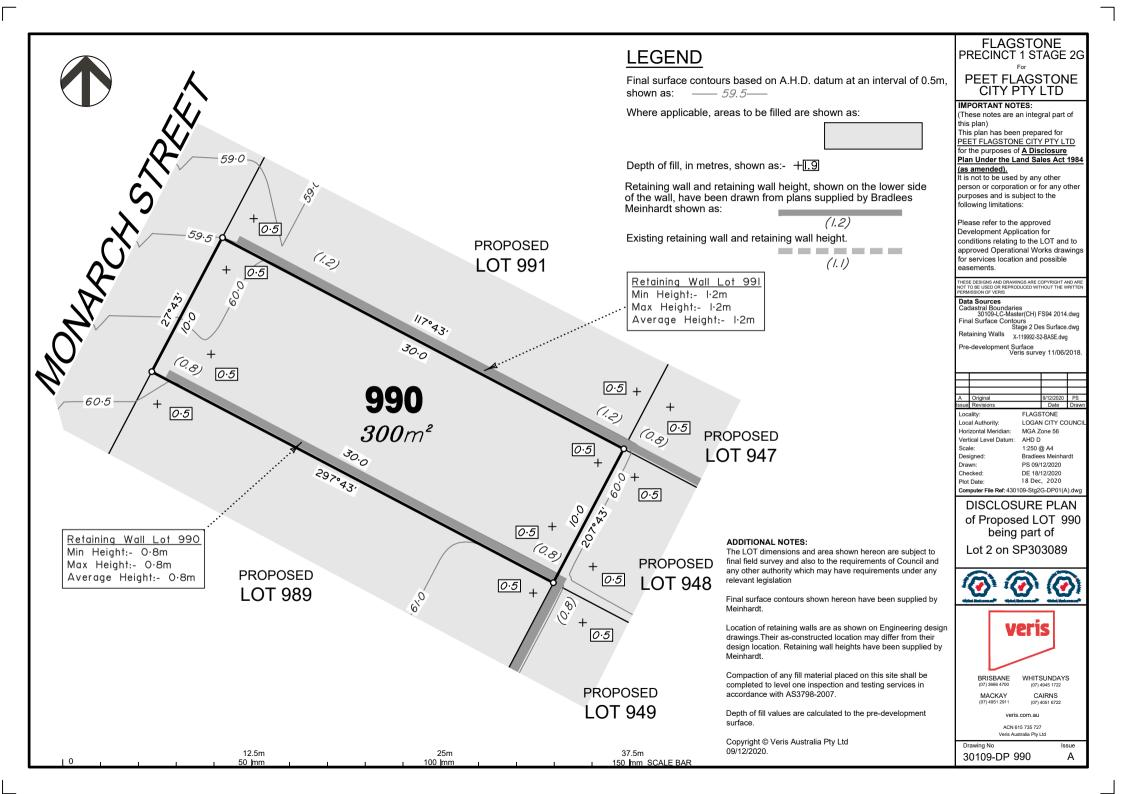


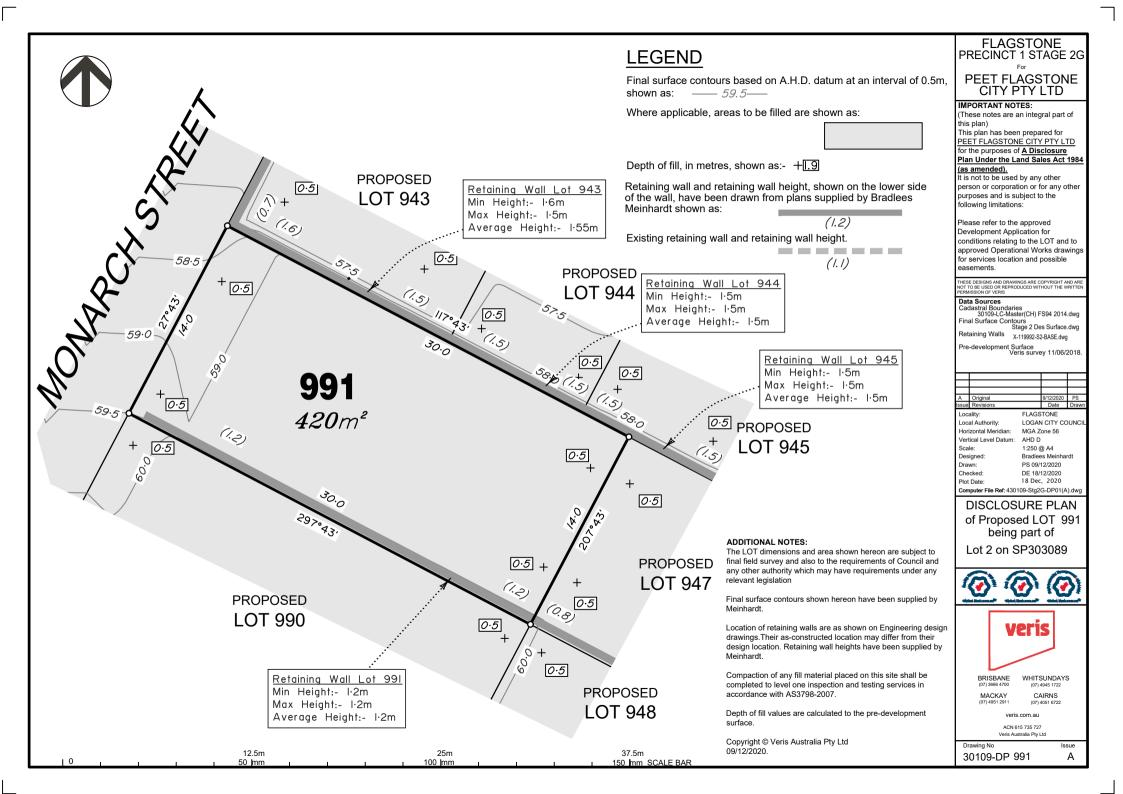


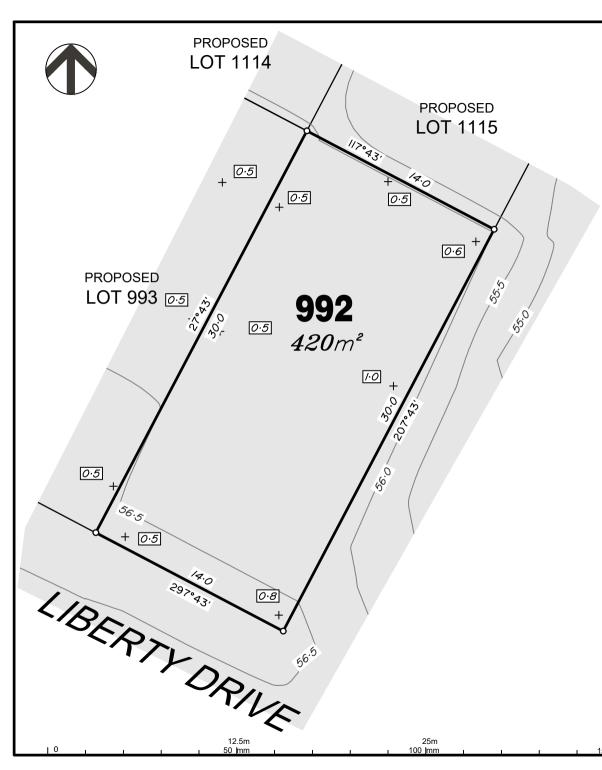












Final surface contours based on A.H.D. datum at an interval of 0.5m, shown as: —— 59.5——

Where applicable, areas to be filled are shown as:

Depth of fill, in metres, shown as:- +1.9

Retaining wall and retaining wall height, shown on the lower side of the wall, have been drawn from plans supplied by Bradlees Meinhardt shown as:

ADDITIONAL NOTES:

accordance with AS3798-2007.

Copyright © Veris Australia Pty Ltd

relevant legislation

Meinhardt.

Meinhardt.

surface.

09/12/2020.

(1.2)

Existing retaining wall and retaining wall height.

_____ (1.1)

The LOT dimensions and area shown hereon are subject to final field survey and also to the requirements of Council and any other authority which may have requirements under any

Final surface contours shown hereon have been supplied by

Location of retaining walls are as shown on Engineering design drawings. Their as-constructed location may differ from their design location. Retaining wall heights have been supplied by

Compaction of any fill material placed on this site shall be

completed to level one inspection and testing services in

Depth of fill values are calculated to the pre-development

FLAGSTONE PRECINCT 1 STAGE 2G

PEET FLAGSTONE CITY PTY LTD

IMPORTANT NOTES:

(These notes are an integral part of this plan)

This plan has been prepared for PEET FLAGSTONE CITY PTY LTD

for the purposes of A Disclosure Plan Under the Land Sales Act 1984 (as amended).

It is not to be used by any other person or corporation or for any other purposes and is subject to the following limitations:

Please refer to the approved Development Application for conditions relating to the LOT and to approved Operational Works drawings for services location and possible easements.

THESE DESIGNS AND DRAWINGS ARE COPYRIGHT AND ARE NOT TO BE USED OR REPRODUCED WITHOUT THE WRITTEN PERMISSION OF VERIS

Data Sources Cadastral Boundaries 30109-LC-Master(CH) FS94 2014.dwg Final Surface Contours
Stage 2 Des Surface.dwg

Retaining Walls X-119992-S2-BASE.dwg

Pre-development Surface Veris survey 11/06/2018.

Α	Original	9/12/2020	PS

FLAGSTONE Locality: Local Authority LOGAN CITY COUNC Horizontal Meridian: MGA Zone 56

Vertical Level Datum: AHD D 1:250 @ A4 Scale:

Bradlees Meinhardt Designed PS 09/12/2020 Drawn: Checked: DF 18/12/2020

Plot Date: 18 Dec. 2020 Computer File Ref: 430109-Stg2G-DP01(A).dwg

DISCLOSURE PLAN of Proposed LOT 992 being part of

Lot 2 on SP303089









BRISBANE

WHITSUNDAYS

MACKAY

CAIRNS (07) 4051 6722

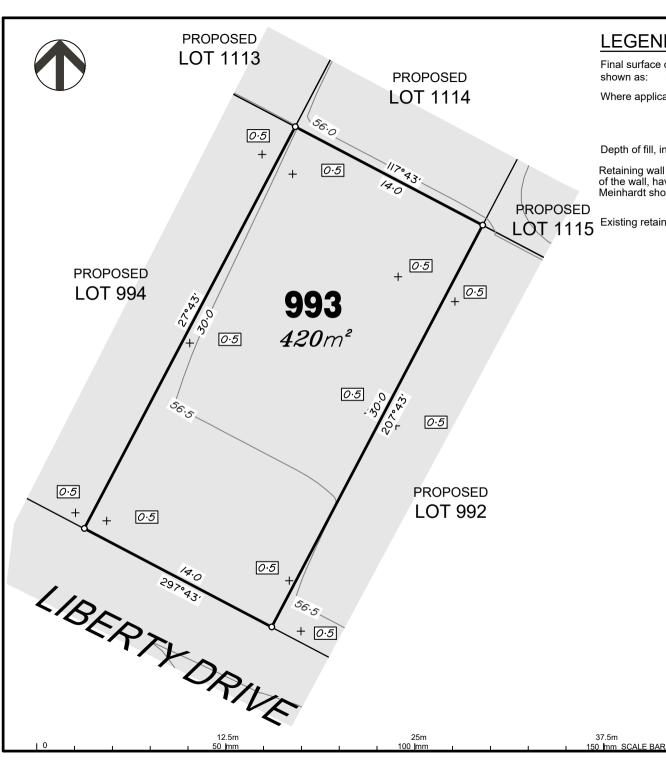
ACN 615 735 727

Veris Australia Ptv Ltd

Drawing No

30109-DP 992

37.5m 150 mm SCALE BAR



Final surface contours based on A.H.D. datum at an interval of 0.5m, shown as: —— 59.5——

Where applicable, areas to be filled are shown as:

Depth of fill, in metres, shown as:- +1.9

Retaining wall and retaining wall height, shown on the lower side of the wall, have been drawn from plans supplied by Bradlees

Meinhardt shown as:

Existing retaining wall and retaining wall height.

(1.1)

The LOT dimensions and area shown hereon are subject to final field survey and also to the requirements of Council and any other authority which may have requirements under any

Final surface contours shown hereon have been supplied by

Location of retaining walls are as shown on Engineering design drawings. Their as-constructed location may differ from their design location. Retaining wall heights have been supplied by

Compaction of any fill material placed on this site shall be

completed to level one inspection and testing services in

Depth of fill values are calculated to the pre-development

(1.2)

FLAGSTONE PRECINCT 1 STAGE 2G

PEET FLAGSTONE CITY PTY LTD

IMPORTANT NOTES:

(These notes are an integral part of this plan)

This plan has been prepared for PEET FLAGSTONE CITY PTY LTD

for the purposes of A Disclosure Plan Under the Land Sales Act 1984 (as amended).

It is not to be used by any other person or corporation or for any other purposes and is subject to the following limitations:

Please refer to the approved Development Application for conditions relating to the LOT and to approved Operational Works drawings for services location and possible easements.

THESE DESIGNS AND DRAWINGS ARE COPYRIGHT AND ARE NOT TO BE USED OR REPRODUCED WITHOUT THE WRITTEN PERMISSION OF VERIS

Data Sources Cadastral Boundaries 30109-LC-Master(CH) FS94 2014.dwg

Final Surface Contours
Stage 2 Des Surface.dwg

Retaining Walls X-119992-S2-BASE.dwg

Pre-development Surface Veris survey 11/06/2018.

	Α	Original	9/12/2020	PS
	Issue	Revisions	Date	Drawn

FLAGSTONE Locality: LOGAN CITY COUNCIL Local Authority Horizontal Meridian: MGA Zone 56

Vertical Level Datum: AHD D 1:250 @ A4 Scale: Bradlees Meinhardt Designed

PS 09/12/2020 Drawn: Checked: DF 18/12/2020

Plot Date: 18 Dec. 2020 Computer File Ref: 430109-Stg2G-DP01(A).dwg

DISCLOSURE PLAN of Proposed LOT 993 being part of

Lot 2 on SP303089









BRISBANE

WHITSUNDAYS CAIRNS

MACKAY

(07) 4051 6722

ACN 615 735 727 Veris Australia Ptv Ltd

Drawing No

30109-DP 993

Copyright © Veris Australia Pty Ltd 09/12/2020.

accordance with AS3798-2007.

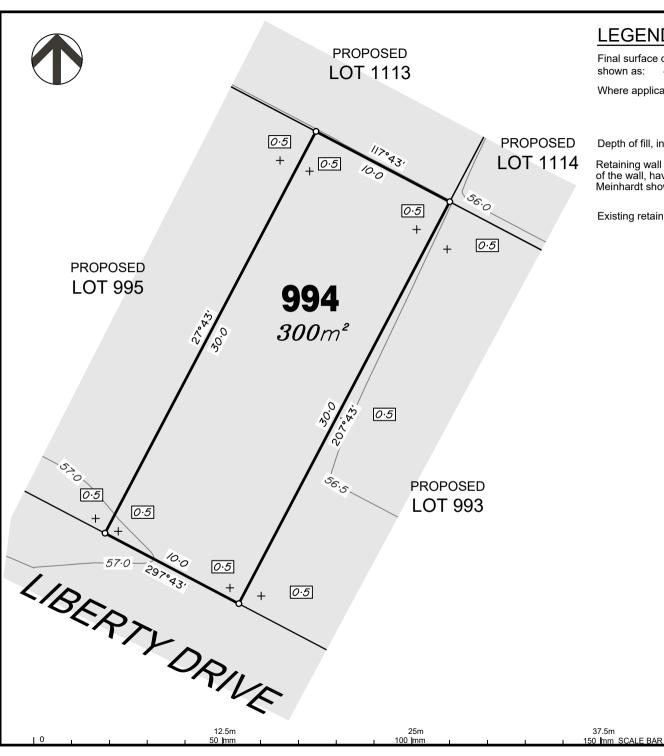
ADDITIONAL NOTES:

relevant legislation

Meinhardt.

Meinhardt.

surface.



Final surface contours based on A.H.D. datum at an interval of 0.5m, shown as: —— 59.5——

Where applicable, areas to be filled are shown as:

Depth of fill, in metres, shown as:- +1.9

Retaining wall and retaining wall height, shown on the lower side of the wall, have been drawn from plans supplied by Bradlees

Meinhardt shown as:

Existing retaining wall and retaining wall height.

(1.1)

(1.2)

FLAGSTONE PRECINCT 1 STAGE 2G

PEET FLAGSTONE CITY PTY LTD

IMPORTANT NOTES:

(These notes are an integral part of this plan)

This plan has been prepared for PEET FLAGSTONE CITY PTY LTD

for the purposes of A Disclosure Plan Under the Land Sales Act 1984 (as amended).

It is not to be used by any other person or corporation or for any other purposes and is subject to the following limitations:

Please refer to the approved Development Application for conditions relating to the LOT and to approved Operational Works drawings for services location and possible

THESE DESIGNS AND DRAWINGS ARE COPYRIGHT AND ARE NOT TO BE USED OR REPRODUCED WITHOUT THE WRITTEN PERMISSION OF VERIS

Data Sources Cadastral Boundaries 30109-LC-Master(CH) FS94 2014.dwg

Final Surface Contours
Stage 2 Des Surface.dwg

Retaining Walls X-119992-S2-BASE.dwg

Pre-development Surface Veris survey 11/06/2018.

Α	Original	9/12/2020	PS	
Issue	Revisions	Date	Drawn	

FLAGSTONE Locality: LOGAN CITY COUNCIL Local Authority Horizontal Meridian: MGA Zone 56

Vertical Level Datum: AHD D 1:250 @ A4 Scale: Bradlees Meinhardt Designed: PS 09/12/2020 Drawn:

Checked: DF 18/12/2020 Plot Date: 18 Dec. 2020 Computer File Ref: 430109-Stg2G-DP01(A).dwg

DISCLOSURE PLAN of Proposed LOT 994 being part of

Lot 2 on SP303089







BRISBANE

WHITSUNDAYS

MACKAY

CAIRNS (07) 4051 6722

ACN 615 735 727

Veris Australia Ptv Ltd Drawing No

30109-DP 994

Copyright © Veris Australia Pty Ltd 09/12/2020.

ADDITIONAL NOTES:

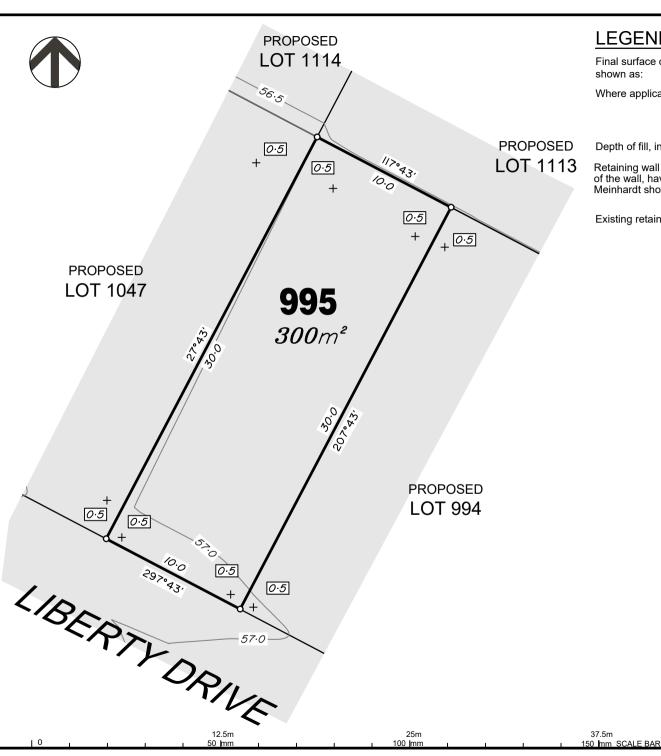
The LOT dimensions and area shown hereon are subject to final field survey and also to the requirements of Council and any other authority which may have requirements under any relevant legislation

Final surface contours shown hereon have been supplied by Meinhardt.

Location of retaining walls are as shown on Engineering design drawings. Their as-constructed location may differ from their design location. Retaining wall heights have been supplied by Meinhardt.

Compaction of any fill material placed on this site shall be completed to level one inspection and testing services in accordance with AS3798-2007.

Depth of fill values are calculated to the pre-development surface.



Final surface contours based on A.H.D. datum at an interval of 0.5m, shown as: —— 59.5——

Where applicable, areas to be filled are shown as:

Depth of fill, in metres, shown as:- +1.9

Retaining wall and retaining wall height, shown on the lower side of the wall, have been drawn from plans supplied by Bradlees Meinhardt shown as:

(1.2)

Existing retaining wall and retaining wall height.

(1.1)

FLAGSTONE PRECINCT 1 STAGE 2G

PEET FLAGSTONE CITY PTY LTD

IMPORTANT NOTES:

(These notes are an integral part of this plan)

This plan has been prepared for PEET FLAGSTONE CITY PTY LTD

for the purposes of A Disclosure Plan Under the Land Sales Act 1984 (as amended).

It is not to be used by any other person or corporation or for any other purposes and is subject to the following limitations:

Please refer to the approved Development Application for conditions relating to the LOT and to approved Operational Works drawings for services location and possible easements.

THESE DESIGNS AND DRAWINGS ARE COPYRIGHT AND ARE NOT TO BE USED OR REPRODUCED WITHOUT THE WRITTEN PERMISSION OF VERIS

Data Sources Cadastral Boundaries 30109-LC-Master(CH) FS94 2014.dwg

Final Surface Contours
Stage 2 Des Surface.dwg

Retaining Walls X-119992-S2-BASE.dwg

Pre-development Surface Veris survey 11/06/2018.

Α	Original		9/12/2020	PS
Issue	Revisions		Date	Drawn
1	- Ph	FLACETONE		

LOGAN CITY COUNCIL Local Authority Horizontal Meridian: MGA Zone 56

AHD D Vertical Level Datum: 1:250 @ A4 Scale: Bradlees Meinhardt Designed: PS 09/12/2020 Drawn:

Checked: DF 18/12/2020 Plot Date: 18 Dec. 2020 Computer File Ref: 430109-Stg2G-DP01(A).dwg

DISCLOSURE PLAN of Proposed LOT 995 being part of

Lot 2 on SP303089









BRISBANE

WHITSUNDAYS CAIRNS

MACKAY

(07) 4051 6722

ACN 615 735 727 Veris Australia Ptv Ltd

Drawing No

30109-DP 995

ADDITIONAL NOTES:

The LOT dimensions and area shown hereon are subject to final field survey and also to the requirements of Council and any other authority which may have requirements under any relevant legislation

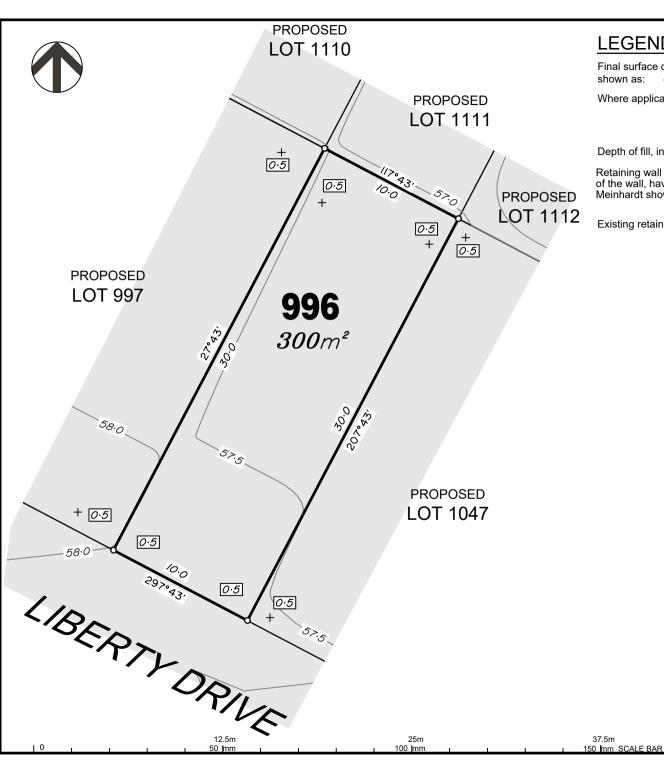
Final surface contours shown hereon have been supplied by Meinhardt.

Location of retaining walls are as shown on Engineering design drawings. Their as-constructed location may differ from their design location. Retaining wall heights have been supplied by Meinhardt.

Compaction of any fill material placed on this site shall be completed to level one inspection and testing services in accordance with AS3798-2007.

Depth of fill values are calculated to the pre-development surface.

Copyright © Veris Australia Pty Ltd 09/12/2020.



Final surface contours based on A.H.D. datum at an interval of 0.5m, shown as: —— 59.5——

Where applicable, areas to be filled are shown as:

Depth of fill, in metres, shown as:- +1.9

Retaining wall and retaining wall height, shown on the lower side of the wall, have been drawn from plans supplied by Bradlees

Meinhardt shown as:

Existing retaining wall and retaining wall height.

_____ (1.1)

(1.2)

FLAGSTONE PRECINCT 1 STAGE 2G

PEET FLAGSTONE CITY PTY LTD

IMPORTANT NOTES:

(These notes are an integral part of this plan)

This plan has been prepared for PEET FLAGSTONE CITY PTY LTD

for the purposes of A Disclosure Plan Under the Land Sales Act 1984 (as amended).

It is not to be used by any other person or corporation or for any other purposes and is subject to the following limitations:

Please refer to the approved Development Application for conditions relating to the LOT and to approved Operational Works drawings for services location and possible easements.

THESE DESIGNS AND DRAWINGS ARE COPYRIGHT AND ARE NOT TO BE USED OR REPRODUCED WITHOUT THE WRITTEN PERMISSION OF VERIS

PERMISSION OF THE PROPERTY OF

Retaining Walls X-119992-S2-BASE.dwg

Pre-development Surface Veris survey 11/06/2018.

Α	Original	9/12/2020	PS
Issue	Revisions	Date	Drawn

FLAGSTONE Locality: LOGAN CITY COUNCIL Local Authority Horizontal Meridian: MGA Zone 56

Vertical Level Datum: AHD D 1:250 @ A4 Scale: Bradlees Meinhardt Designed:

PS 09/12/2020 Drawn: Checked: DF 18/12/2020 Plot Date: 18 Dec. 2020 Computer File Ref: 430109-Stg2G-DP01(A).dwg

DISCLOSURE PLAN of Proposed LOT 996 being part of

Lot 2 on SP303089







veris

BRISBANE

WHITSUNDAYS CAIRNS

MACKAY

(07) 4051 6722

ACN 615 735 727 Veris Australia Ptv Ltd

Drawing No

30109-DP 996

Compaction of any fill material placed on this site shall be completed to level one inspection and testing services in accordance with AS3798-2007.

The LOT dimensions and area shown hereon are subject to

final field survey and also to the requirements of Council and

any other authority which may have requirements under any

Final surface contours shown hereon have been supplied by

Location of retaining walls are as shown on Engineering design drawings. Their as-constructed location may differ from their design location. Retaining wall heights have been supplied by


ADDITIONAL NOTES:

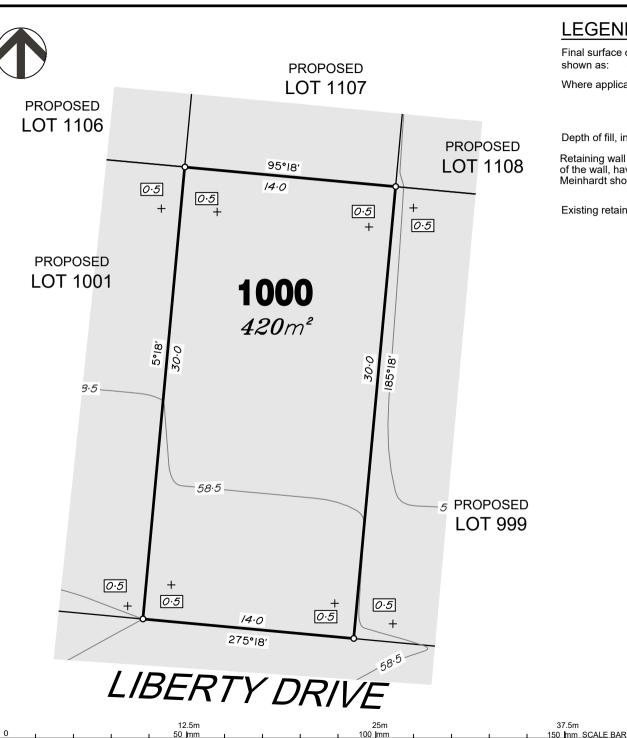
relevant legislation

Meinhardt.

Meinhardt.

Depth of fill values are calculated to the pre-development surface.





Final surface contours based on A.H.D. datum at an interval of 0.5m, shown as: —— 59.5——

Where applicable, areas to be filled are shown as:

Depth of fill, in metres, shown as:- +1.9

Retaining wall and retaining wall height, shown on the lower side of the wall, have been drawn from plans supplied by Bradlees Meinhardt shown as:

(1.2)

Existing retaining wall and retaining wall height.

_____ (1.1)

FLAGSTONE PRECINCT 1 STAGE 2G

PEET FLAGSTONE CITY PTY LTD

IMPORTANT NOTES:

(These notes are an integral part of this plan)

This plan has been prepared for PEET FLAGSTONE CITY PTY LTD

for the purposes of A Disclosure Plan Under the Land Sales Act 1984 (as amended).

It is not to be used by any other person or corporation or for any other purposes and is subject to the following limitations:

Please refer to the approved Development Application for conditions relating to the LOT and to approved Operational Works drawings for services location and possible easements.

THESE DESIGNS AND DRAWINGS ARE COPYRIGHT AND ARE NOT TO BE USED OR REPRODUCED WITHOUT THE WRITTEN PERMISSION OF VERIS

Data Sources Cadastral Boundaries 30109-LC-Master(CH) FS94 2014.dwg

Final Surface Contours
Stage 2 Des Surface.dwg

Retaining Walls X-119992-S2-BASE.dwg

Pre-development Surface Veris survey 11/06/2018.

_			
Α	Original	9/12/2020	PS
Issue	Revisions	Date	Drawn

FLAGSTONE Locality: LOGAN CITY COUNCI Local Authority Horizontal Meridian: MGA Zone 56

Vertical Level Datum: AHD D 1:250 @ A4 Scale: Bradlees Meinhardt Designed:

PS 09/12/2020 Drawn: Checked: DF 18/12/2020 Plot Date: 18 Dec. 2020 Computer File Ref: 430109-Stg2G-DP01(A).dwg

DISCLOSURE PLAN of Proposed LOT 1000 being part of

Lot 2 on SP303089







BRISBANE

WHITSUNDAYS CAIRNS

MACKAY (07) 4951 2911

(07) 4051 6722

ACN 615 735 727 Veris Australia Ptv Ltd

Drawing No 30109-DP1000

The LOT dimensions and area shown hereon are subject to final field survey and also to the requirements of Council and any other authority which may have requirements under any relevant legislation

Final surface contours shown hereon have been supplied by Meinhardt.

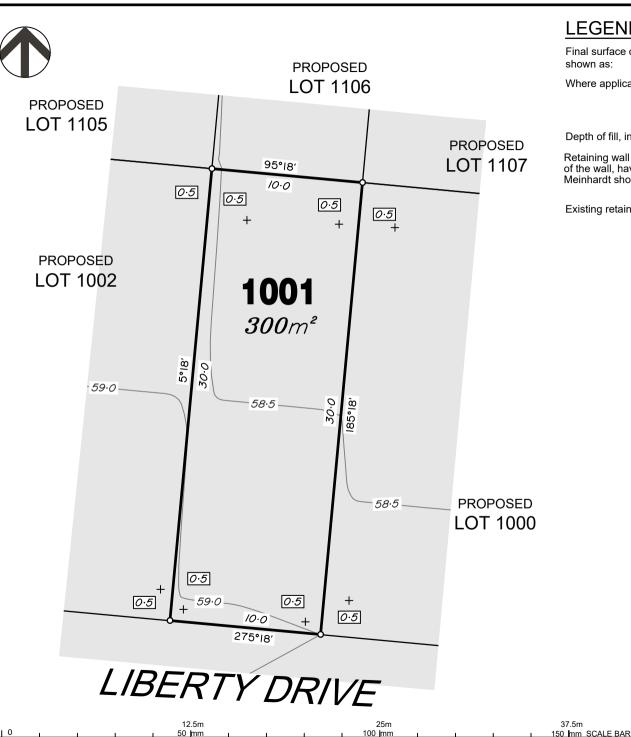
Location of retaining walls are as shown on Engineering design drawings. Their as-constructed location may differ from their design location. Retaining wall heights have been supplied by Meinhardt.

Compaction of any fill material placed on this site shall be completed to level one inspection and testing services in accordance with AS3798-2007.

Depth of fill values are calculated to the pre-development surface.

Copyright © Veris Australia Pty Ltd 09/12/2020.

ADDITIONAL NOTES:



Final surface contours based on A.H.D. datum at an interval of 0.5m, shown as: —— 59.5——

Where applicable, areas to be filled are shown as:

Depth of fill, in metres, shown as:- +1.9

Retaining wall and retaining wall height, shown on the lower side of the wall, have been drawn from plans supplied by Bradlees Meinhardt shown as:

(1.2)

Existing retaining wall and retaining wall height.

(1.1)

FLAGSTONE PRECINCT 1 STAGE 2G

PEET FLAGSTONE CITY PTY LTD

IMPORTANT NOTES:

(These notes are an integral part of this plan)

This plan has been prepared for PEET FLAGSTONE CITY PTY LTD

for the purposes of A Disclosure Plan Under the Land Sales Act 1984 (as amended).

It is not to be used by any other person or corporation or for any other purposes and is subject to the following limitations:

Please refer to the approved Development Application for conditions relating to the LOT and to approved Operational Works drawings for services location and possible easements.

THESE DESIGNS AND DRAWINGS ARE COPYRIGHT AND ARE NOT TO BE USED OR REPRODUCED WITHOUT THE WRITTEN PERMISSION OF VERIS

Data Sources Cadastral Boundaries 30109-LC-Master(CH) FS94 2014.dwg

Final Surface Contours
Stage 2 Des Surface.dwg

Retaining Walls X-119992-S2-BASE.dwg

Pre-development Surface Veris survey 11/06/2018.

A Original Locality: FLAGSTONE

Local Authority LOGAN CITY COUNC Horizontal Meridian: MGA Zone 56 Vertical Level Datum: AHD D Scale:

1:250 @ A4 Bradlees Meinhardt Designed PS 09/12/2020 Drawn: Checked: DF 18/12/2020 Plot Date: 18 Dec. 2020

Computer File Ref: 430109-Stg2G-DP01(A).dwg DISCLOSURE PLAN of Proposed LOT 1001

being part of Lot 2 on SP303089







BRISBANE WHITSUNDAYS

MACKAY CAIRNS

(07) 4051 6722

ACN 615 735 727 Veris Australia Ptv Ltd

Drawing No 30109-DP1001

09/12/2020.

ADDITIONAL NOTES:

The LOT dimensions and area shown hereon are subject to final field survey and also to the requirements of Council and any other authority which may have requirements under any relevant legislation

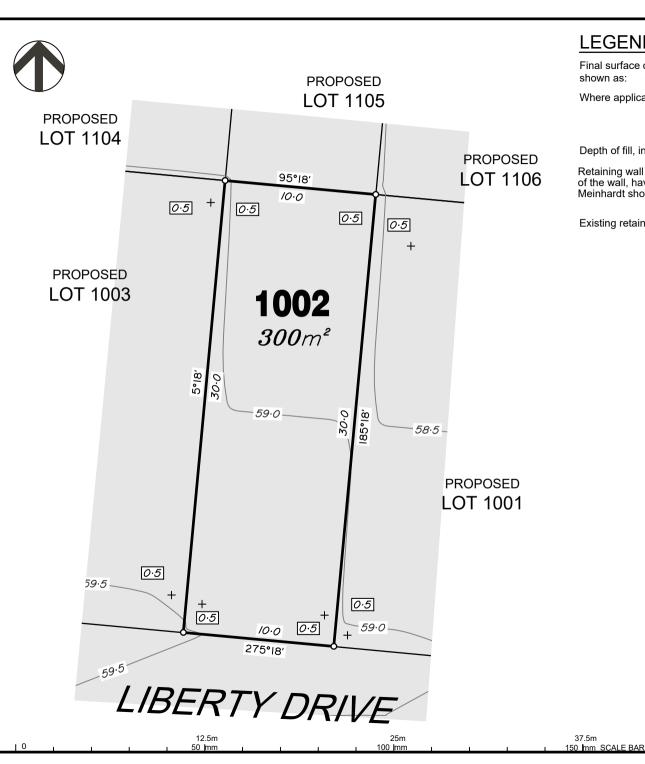
Final surface contours shown hereon have been supplied by Meinhardt.

Location of retaining walls are as shown on Engineering design drawings. Their as-constructed location may differ from their design location. Retaining wall heights have been supplied by Meinhardt.

Compaction of any fill material placed on this site shall be completed to level one inspection and testing services in accordance with AS3798-2007.

Depth of fill values are calculated to the pre-development surface.

Copyright © Veris Australia Pty Ltd



Final surface contours based on A.H.D. datum at an interval of 0.5m, shown as: —— 59.5——

Where applicable, areas to be filled are shown as:

Depth of fill, in metres, shown as:- +1.9

Retaining wall and retaining wall height, shown on the lower side of the wall, have been drawn from plans supplied by Bradlees Meinhardt shown as:

(1.2)

Existing retaining wall and retaining wall height.

(1.1)

PEET FLAGSTONE CITY PTY LTD

FLAGSTONE PRECINCT 1 STAGE 2G

IMPORTANT NOTES:

(These notes are an integral part of this plan)

This plan has been prepared for PEET FLAGSTONE CITY PTY LTD

for the purposes of A Disclosure Plan Under the Land Sales Act 1984 (as amended).

It is not to be used by any other person or corporation or for any other purposes and is subject to the following limitations:

Please refer to the approved Development Application for conditions relating to the LOT and to approved Operational Works drawings for services location and possible easements.

THESE DESIGNS AND DRAWINGS ARE COPYRIGHT AND ARE NOT TO BE USED OR REPRODUCED WITHOUT THE WRITTEN PERMISSION OF VERIS

Data Sources Cadastral Boundaries 30109-LC-Master(CH) FS94 2014.dwg Final Surface Contours
Stage 2 Des Surface.dwg

Retaining Walls X-119992-S2-BASE.dwg

Pre-development Surface Veris survey 11/06/2018.

Α	Original		9/12/2020	PS
Issue	Revisions		Date	Drawn
1	- Ph	FLACO	TONE	

LOGAN CITY COUNCIL Local Authority Horizontal Meridian: MGA Zone 56

Vertical Level Datum: AHD D 1:250 @ A4 Scale: Bradlees Meinhardt Designed

PS 09/12/2020 Drawn: Checked: DF 18/12/2020 Plot Date: 18 Dec. 2020 Computer File Ref: 430109-Stg2G-DP01(A).dwg

DISCLOSURE PLAN of Proposed LOT 1002 being part of

Lot 2 on SP303089









BRISBANE

WHITSUNDAYS CAIRNS

MACKAY

(07) 4051 6722

ACN 615 735 727

Veris Australia Ptv Ltd

Drawing No 30109-DP1002

09/12/2020.

ADDITIONAL NOTES:

The LOT dimensions and area shown hereon are subject to final field survey and also to the requirements of Council and any other authority which may have requirements under any relevant legislation

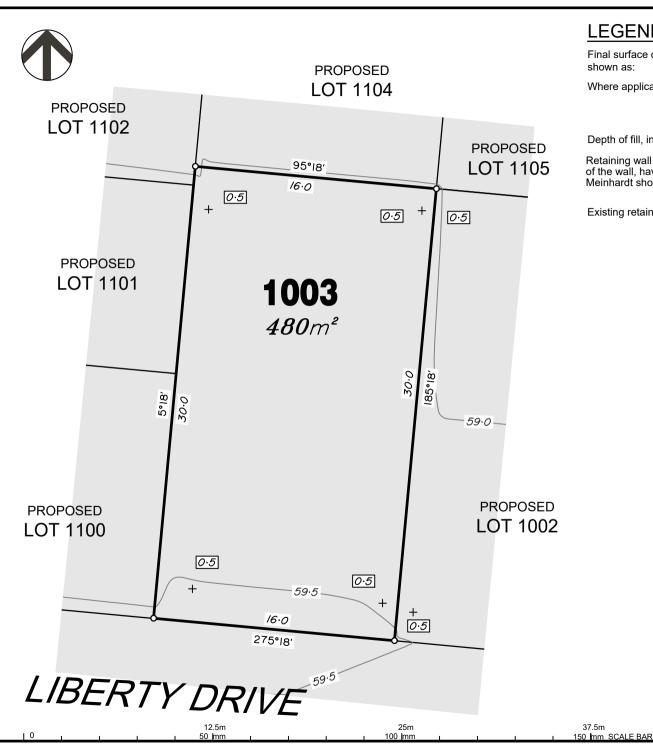
Final surface contours shown hereon have been supplied by Meinhardt.

Location of retaining walls are as shown on Engineering design drawings. Their as-constructed location may differ from their design location. Retaining wall heights have been supplied by Meinhardt.

Compaction of any fill material placed on this site shall be completed to level one inspection and testing services in accordance with AS3798-2007.

Depth of fill values are calculated to the pre-development surface.

Copyright © Veris Australia Pty Ltd



Final surface contours based on A.H.D. datum at an interval of 0.5m, shown as: —— 59.5——

Where applicable, areas to be filled are shown as:

Depth of fill, in metres, shown as:- +1.9

Retaining wall and retaining wall height, shown on the lower side of the wall, have been drawn from plans supplied by Bradlees Meinhardt shown as:

(1.2)

Existing retaining wall and retaining wall height.

(1.1)

Retaining Wall Lot 428 Min Height:- I·2m Max Height:- I-4m Average Height:- I-3m

ADDITIONAL NOTES:

The LOT dimensions and area shown hereon are subject to final field survey and also to the requirements of Council and any other authority which may have requirements under any relevant legislation

Final surface contours shown hereon have been supplied by Meinhardt.

Location of retaining walls are as shown on Engineering design drawings. Their as-constructed location may differ from their design location. Retaining wall heights have been supplied by Meinhardt.

Compaction of any fill material placed on this site shall be completed to level one inspection and testing services in accordance with AS3798-2007.

Depth of fill values are calculated to the pre-development

Copyright © Veris Australia Pty Ltd 09/12/2020.

FLAGSTONE PRECINCT 1 STAGE 2G

PEET FLAGSTONE CITY PTY LTD

IMPORTANT NOTES:

(These notes are an integral part of this plan)

This plan has been prepared for PEET FLAGSTONE CITY PTY LTD

for the purposes of A Disclosure Plan Under the Land Sales Act 1984 (as amended).

It is not to be used by any other person or corporation or for any other purposes and is subject to the following limitations:

Please refer to the approved Development Application for conditions relating to the LOT and to approved Operational Works drawings for services location and possible easements

THESE DESIGNS AND DRAWINGS ARE COPYRIGHT AND ARE NOT TO BE USED OR REPRODUCED WITHOUT THE WRITTEN PERMISSION OF VERIS

PERMISSION OF THE PROPERTY OF

Retaining Walls X-119992-S2-BASE.dwg

Pre-development Surface Veris survey 11/06/2018.

Α	Original		9/12/2020	PS
Issue	Revisions		Date	Drawr
1.00	a lite o	ELAGS	TONE	

Local Authority LOGAN CITY COUNCIL Horizontal Meridian: MGA Zone 56

AHD D Vertical Level Datum: 1:250 @ A4 Scale: Bradlees Meinhardt Designed PS 09/12/2020 Drawn: Checked: DF 18/12/2020

Plot Date: 18 Dec. 2020 Computer File Ref: 430109-Stg2G-DP01(A).dwg

DISCLOSURE PLAN of Proposed LOT 1003 being part of

Lot 2 on SP303089







BRISBANE

WHITSUNDAYS

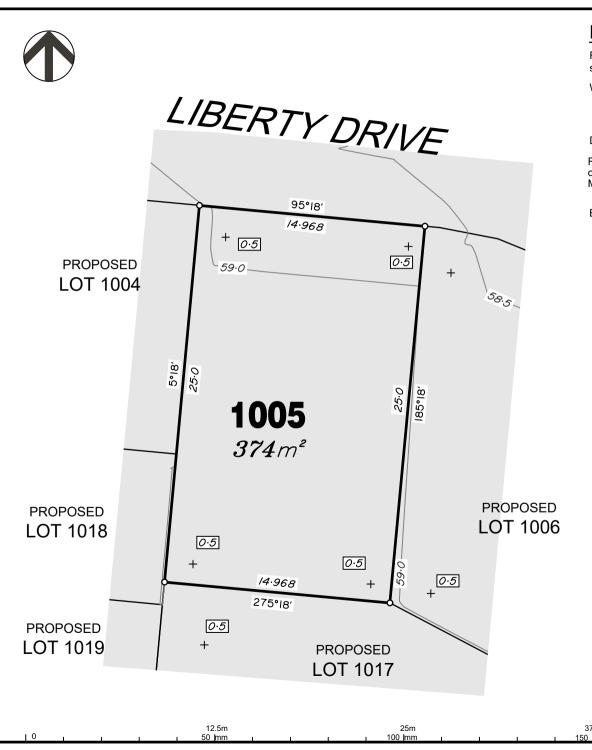
MACKAY

CAIRNS (07) 4051 6722

ACN 615 735 727

Veris Australia Ptv Ltd

Drawing No 30109-DP1003



Final surface contours based on A.H.D. datum at an interval of 0.5m, shown as: —— 59.5——

Where applicable, areas to be filled are shown as:

Depth of fill, in metres, shown as:- +1.9

Retaining wall and retaining wall height, shown on the lower side of the wall, have been drawn from plans supplied by Bradlees Meinhardt shown as:

(1.2)

Existing retaining wall and retaining wall height.

(1.1)

FLAGSTONE PRECINCT 1 STAGE 2G

PEET FLAGSTONE CITY PTY LTD

IMPORTANT NOTES:

(These notes are an integral part of this plan)

This plan has been prepared for PEET FLAGSTONE CITY PTY LTD

for the purposes of A Disclosure Plan Under the Land Sales Act 1984 (as amended).

It is not to be used by any other person or corporation or for any other purposes and is subject to the following limitations:

Please refer to the approved Development Application for conditions relating to the LOT and to approved Operational Works drawings for services location and possible

THESE DESIGNS AND DRAWINGS ARE COPYRIGHT AND ARE NOT TO BE USED OR REPRODUCED WITHOUT THE WRITTEN PERMISSION OF VERIS

Retaining Walls X-119992-S2-BASE.dwg

Pre-development Surface Veris survey 11/06/2018.

Α	Original	9/12/2020	PS
leeue	Revisions	Date	Drawn

FLAGSTONE Locality: Local Authority LOGAN CITY COUNCI Horizontal Meridian: MGA Zone 56

Vertical Level Datum: AHD D 1:250 @ A4 Scale: Bradlees Meinhardt Designed

PS 09/12/2020 Drawn: Checked: DF 18/12/2020 Plot Date: 18 Dec. 2020 Computer File Ref: 430109-Stg2G-DP01(A).dwg

DISCLOSURE PLAN of Proposed LOT 1005 being part of

Lot 2 on SP303089









BRISBANE

WHITSUNDAYS

MACKAY

CAIRNS (07) 4051 6722

ACN 615 735 727 Veris Australia Ptv Ltd

Drawing No

30109-DP1005

37.5m 150 mm SCALE BAR ADDITIONAL NOTES:

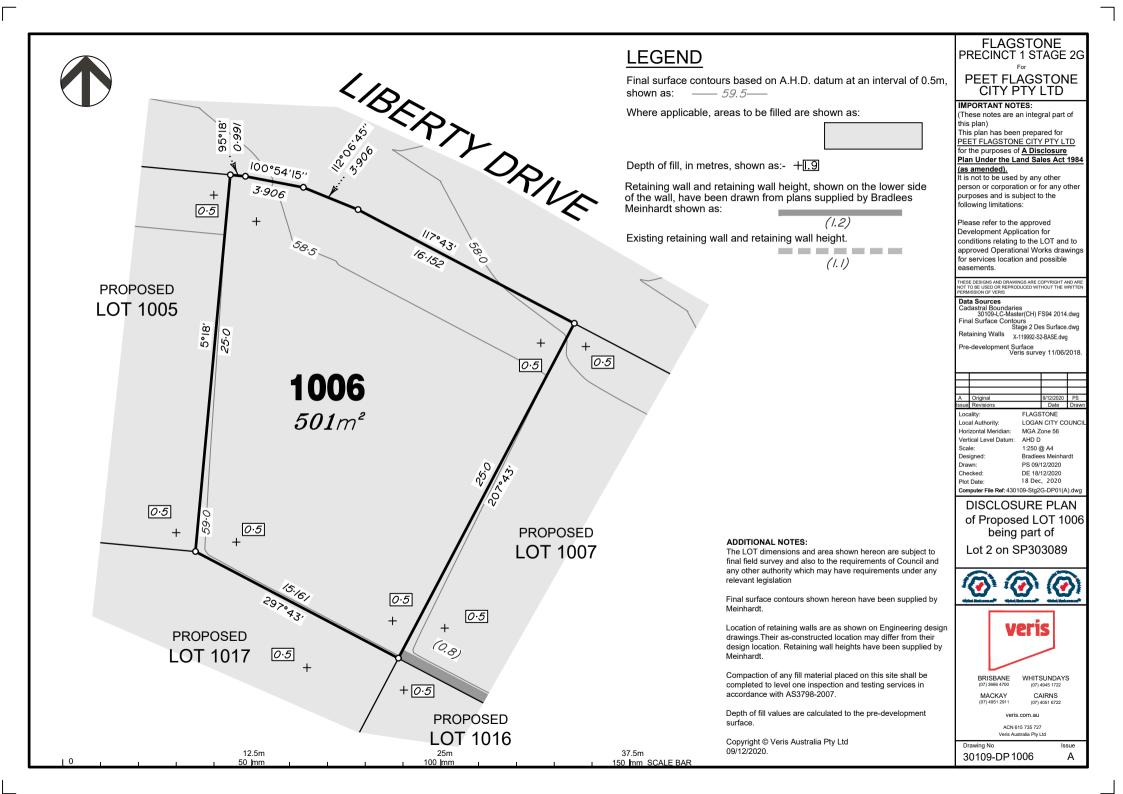
The LOT dimensions and area shown hereon are subject to final field survey and also to the requirements of Council and any other authority which may have requirements under any relevant legislation

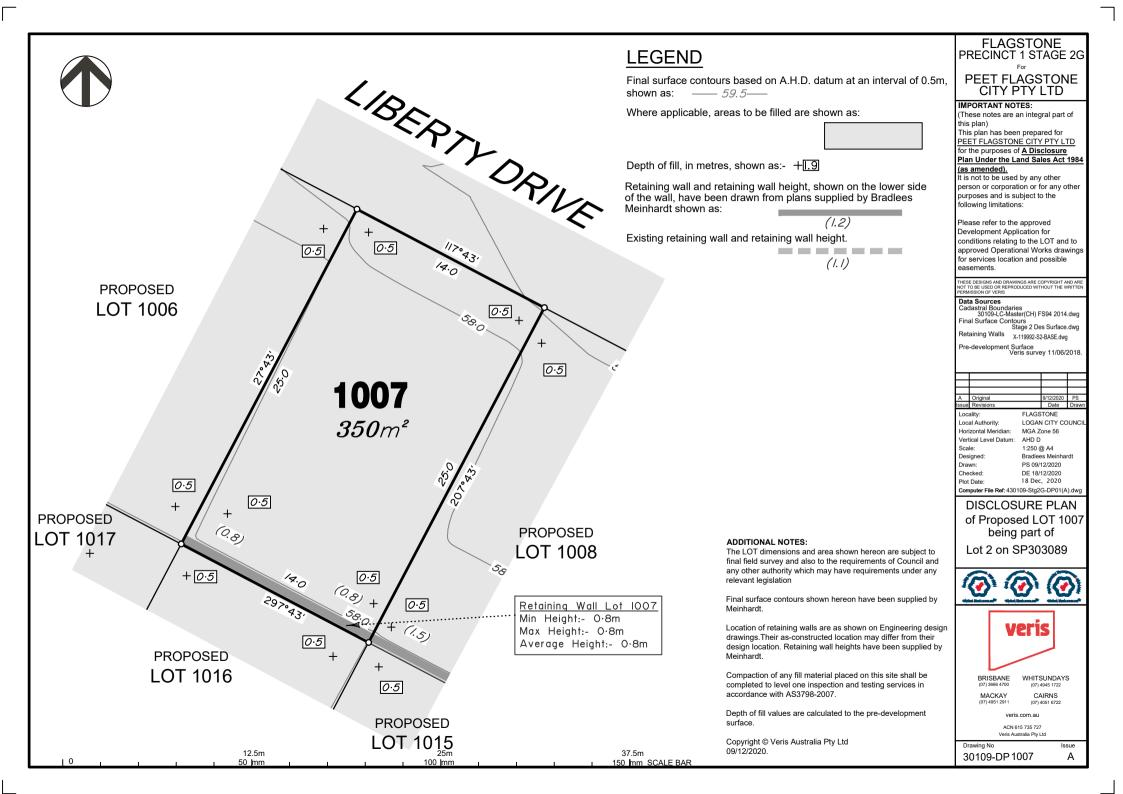
Final surface contours shown hereon have been supplied by Meinhardt.

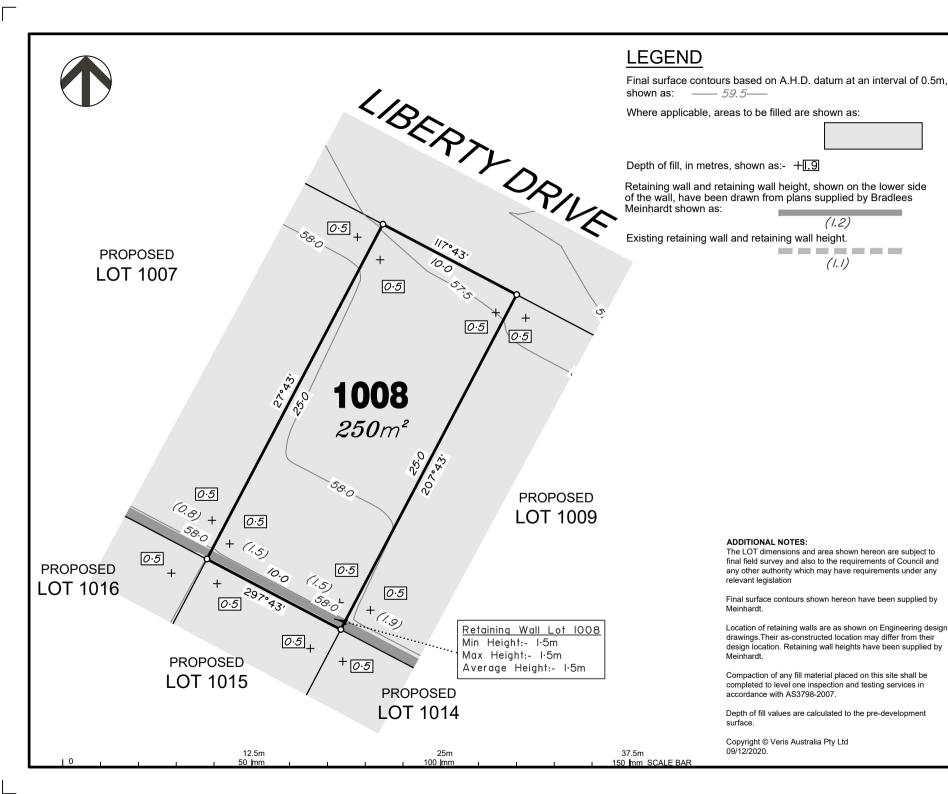
Location of retaining walls are as shown on Engineering design drawings. Their as-constructed location may differ from their design location. Retaining wall heights have been supplied by Meinhardt.

Compaction of any fill material placed on this site shall be completed to level one inspection and testing services in accordance with AS3798-2007.

Depth of fill values are calculated to the pre-development







FLAGSTONE PRECINCT 1 STAGE 2G

PEET FLAGSTONE CITY PTY LTD

IMPORTANT NOTES:

(These notes are an integral part of this plan)

This plan has been prepared for PEET FLAGSTONE CITY PTY LTD

for the purposes of A Disclosure Plan Under the Land Sales Act 1984 (as amended).

It is not to be used by any other person or corporation or for any other purposes and is subject to the following limitations:

Please refer to the approved Development Application for conditions relating to the LOT and to approved Operational Works drawings for services location and possible easements

THESE DESIGNS AND DRAWINGS ARE COPYRIGHT AND ARE NOT TO BE USED OR REPRODUCED WITHOUT THE WRITTEN PERMISSION OF VERIS

Data Sources Cadastral Boundaries 30109-LC-Master(CH) FS94 2014.dwg

Final Surface Contours
Stage 2 Des Surface.dwg

Retaining Walls X-119992-S2-BASE.dwg

Pre-development Surface Veris survey 11/06/2018.

Н			
Н			
Α	Original	9/12/2020	PS
Issue	Revisions	Date	Drawn

FLAGSTONE LOGAN CITY COUNCIL Local Authority Horizontal Meridian: MGA Zone 56

AHD D Vertical Level Datum: 1:250 @ A4 Scale: Bradlees Meinhardt Designed PS 09/12/2020 Drawn:

Checked: DF 18/12/2020 Plot Date: 18 Dec. 2020 Computer File Ref: 430109-Stg2G-DP01(A).dwg

DISCLOSURE PLAN of Proposed LOT 1008 being part of

Lot 2 on SP303089







BRISBANE

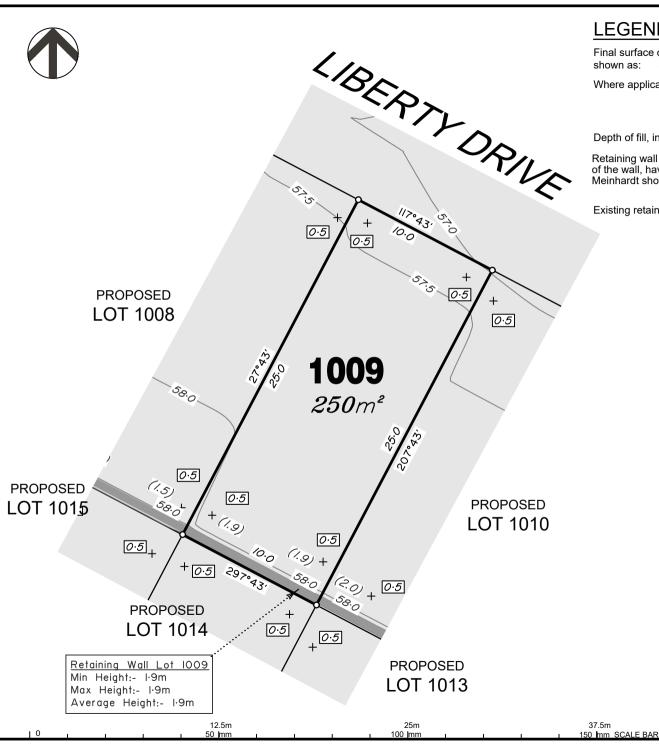
WHITSUNDAYS CAIRNS (07) 4051 6722

MACKAY

ACN 615 735 727 Veris Australia Ptv Ltd

Drawing No

30109-DP1008



Final surface contours based on A.H.D. datum at an interval of 0.5m, shown as: —— 59.5——

Where applicable, areas to be filled are shown as:

Depth of fill, in metres, shown as:- +1.9

Retaining wall and retaining wall height, shown on the lower side of the wall, have been drawn from plans supplied by Bradlees Meinhardt shown as:

(1.2)

Existing retaining wall and retaining wall height.

(1.1)

ADDITIONAL NOTES:

The LOT dimensions and area shown hereon are subject to final field survey and also to the requirements of Council and any other authority which may have requirements under any relevant legislation

Final surface contours shown hereon have been supplied by Meinhardt.

Location of retaining walls are as shown on Engineering design drawings. Their as-constructed location may differ from their design location. Retaining wall heights have been supplied by Meinhardt.

Compaction of any fill material placed on this site shall be completed to level one inspection and testing services in accordance with AS3798-2007.

Depth of fill values are calculated to the pre-development surface.

Copyright © Veris Australia Pty Ltd 09/12/2020.

FLAGSTONE PRECINCT 1 STAGE 2G

PEET FLAGSTONE CITY PTY LTD

IMPORTANT NOTES:

(These notes are an integral part of this plan)

This plan has been prepared for PEET FLAGSTONE CITY PTY LTD

for the purposes of A Disclosure Plan Under the Land Sales Act 1984 (as amended).

It is not to be used by any other person or corporation or for any other purposes and is subject to the following limitations:

Please refer to the approved Development Application for conditions relating to the LOT and to approved Operational Works drawings for services location and possible easements

THESE DESIGNS AND DRAWINGS ARE COPYRIGHT AND ARE NOT TO BE USED OR REPRODUCED WITHOUT THE WRITTEN PERMISSION OF VERIS

Data Sources Cadastral Boundaries 30109-LC-Master(CH) FS94 2014.dwg

Final Surface Contours
Stage 2 Des Surface.dwg

Retaining Walls X-119992-S2-BASE.dwg

Pre-development Surface Veris survey 11/06/2018.

Α	Original		9/12/2020	PS
Issue	Revisions		Date	Drawn
Loc	Locality: FLAG		TONE	

Local Authority LOGAN CITY COUNCIL Horizontal Meridian: MGA Zone 56

Vertical Level Datum: AHD D 1:250 @ A4 Scale: Bradlees Meinhardt Designed:

PS 09/12/2020 Drawn: Checked: DF 18/12/2020

Plot Date: 18 Dec. 2020 Computer File Ref: 430109-Stg2G-DP01(A).dwg

DISCLOSURE PLAN of Proposed LOT 1009 being part of

Lot 2 on SP303089







BRISBANE

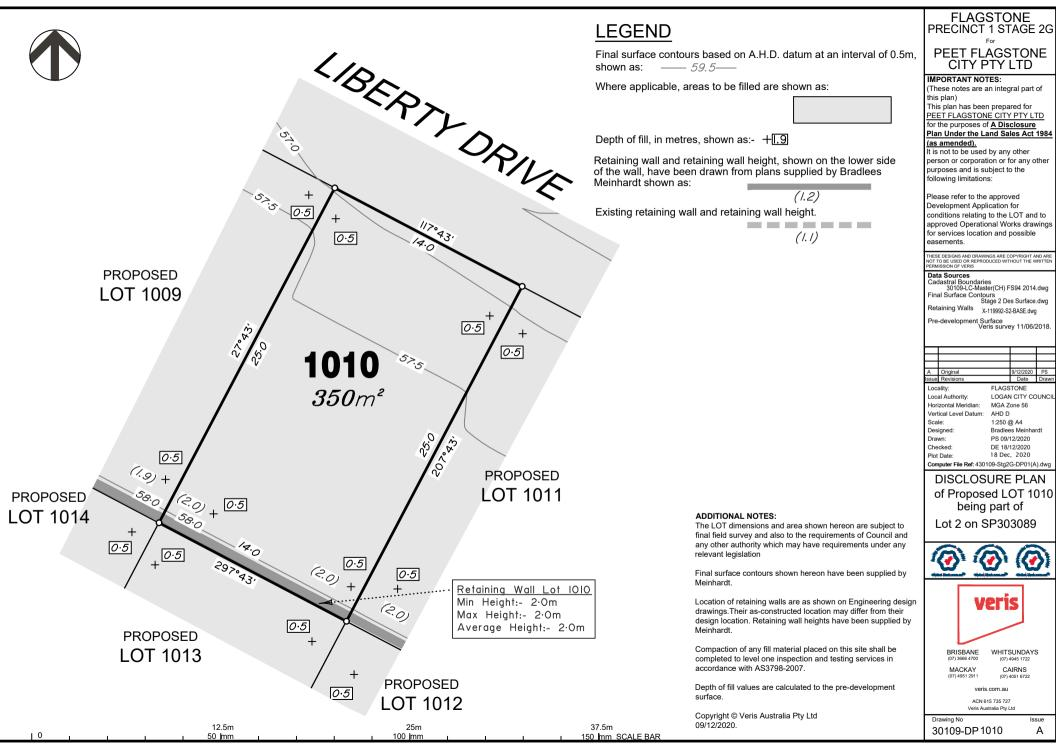
MACKAY CAIRNS

(07) 4051 6722

ACN 615 735 727

Veris Australia Ptv Ltd Drawing No

30109-DP1009



Plan Under the Land Sales Act 1984

person or corporation or for any other

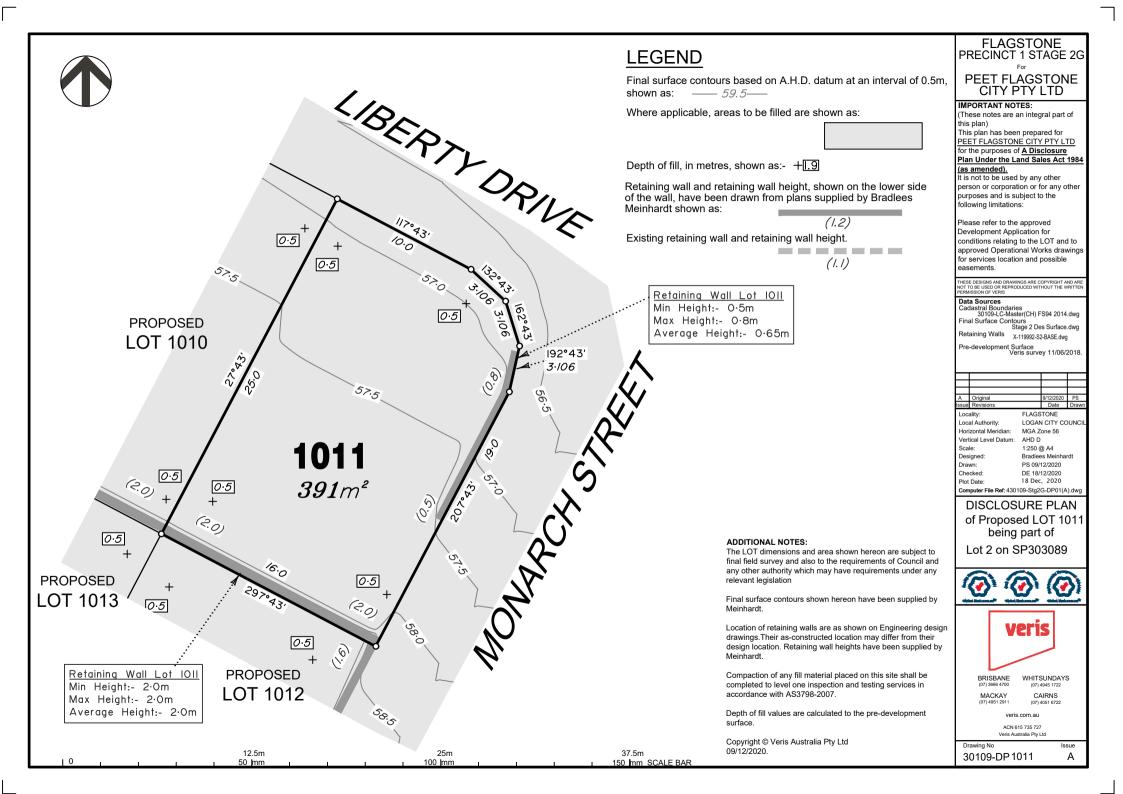
conditions relating to the LOT and to approved Operational Works drawings

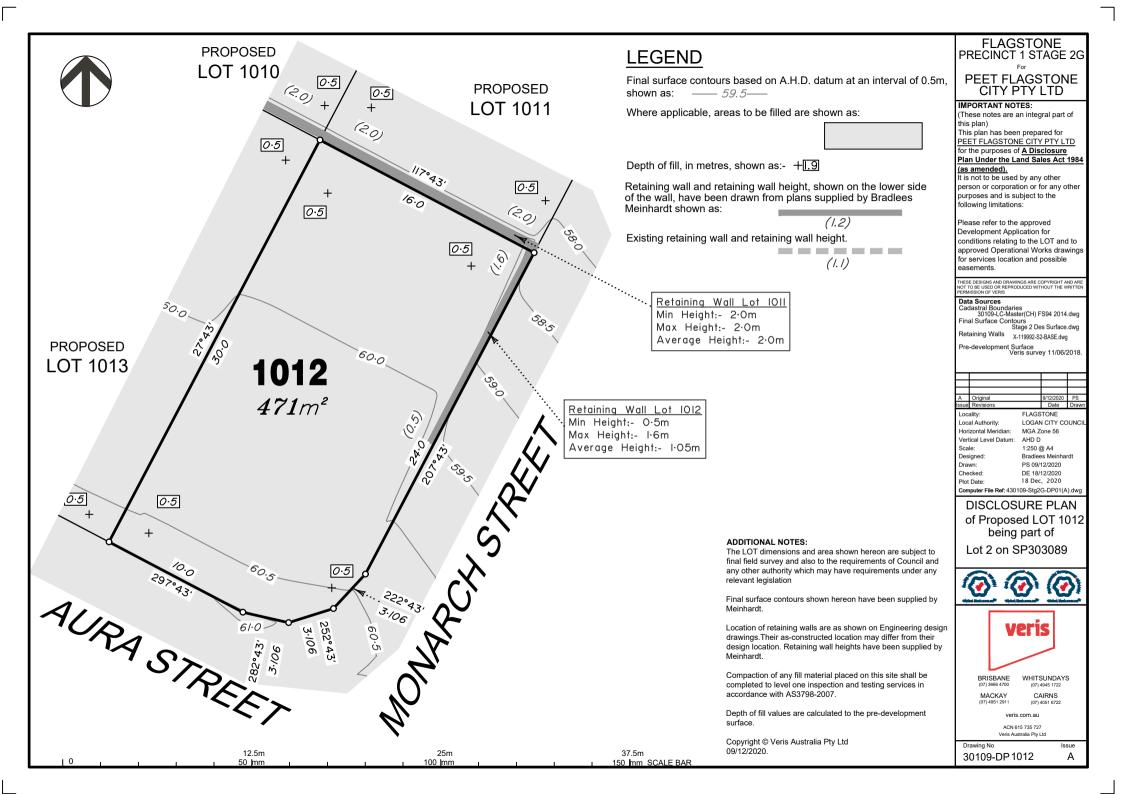
Α	Original		9/12/2020	PS
Issue	Revisions		Date	Drawi
Loc	alitv:	FLAGS	TONE	

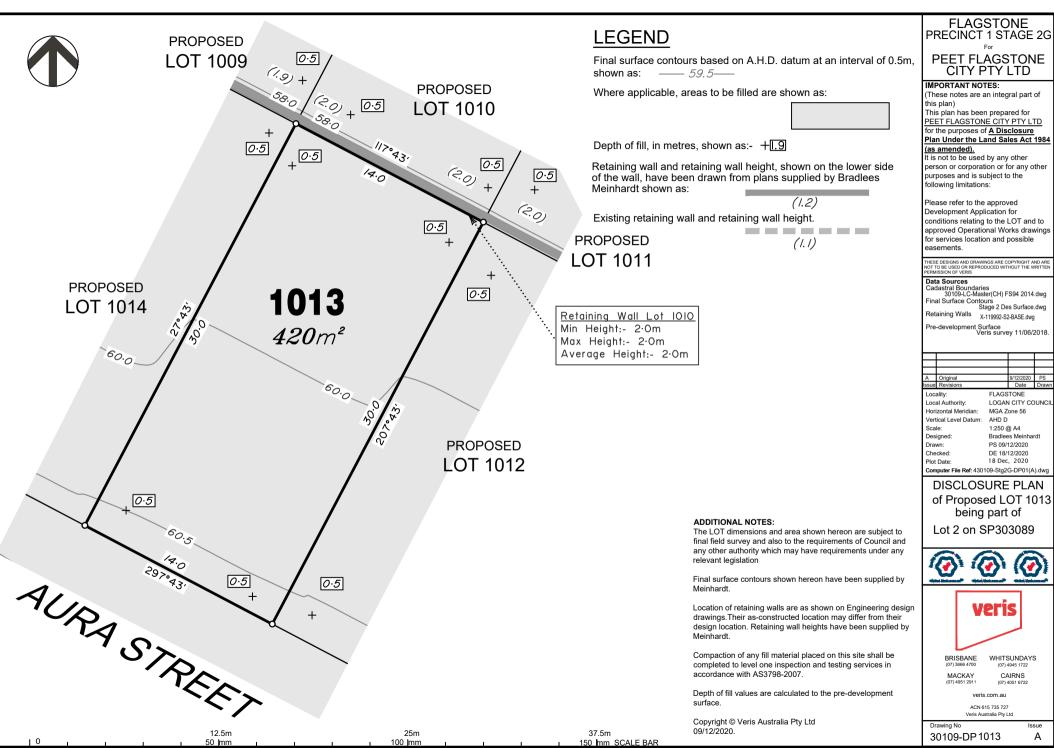
LOGAN CITY COUNCIL

of Proposed LOT 1010









CITY PTY LTD

PEET FLAGSTONE CITY PTY LTD

Plan Under the Land Sales Act 1984

person or corporation or for any other purposes and is subject to the

Development Application for conditions relating to the LOT and to approved Operational Works drawings for services location and possible

Α	Original		9/12/2020	PS
Issue	Revisions		Date	Drawr
Loc	ality:	FLAGS	TONE	

LOGAN CITY COUNCIL MGA Zone 56

1:250 @ A4 Bradlees Meinhardt

PS 09/12/2020 DF 18/12/2020 18 Dec. 2020

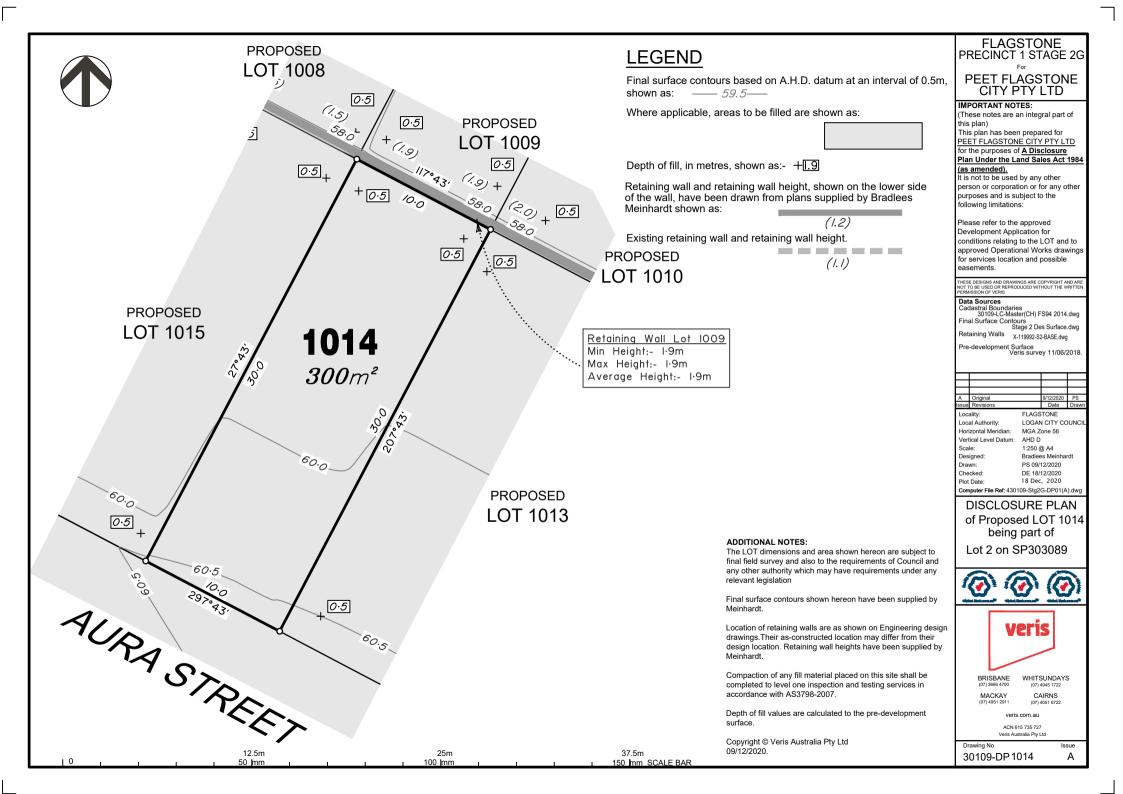
DISCLOSURE PLAN of Proposed LOT 1013

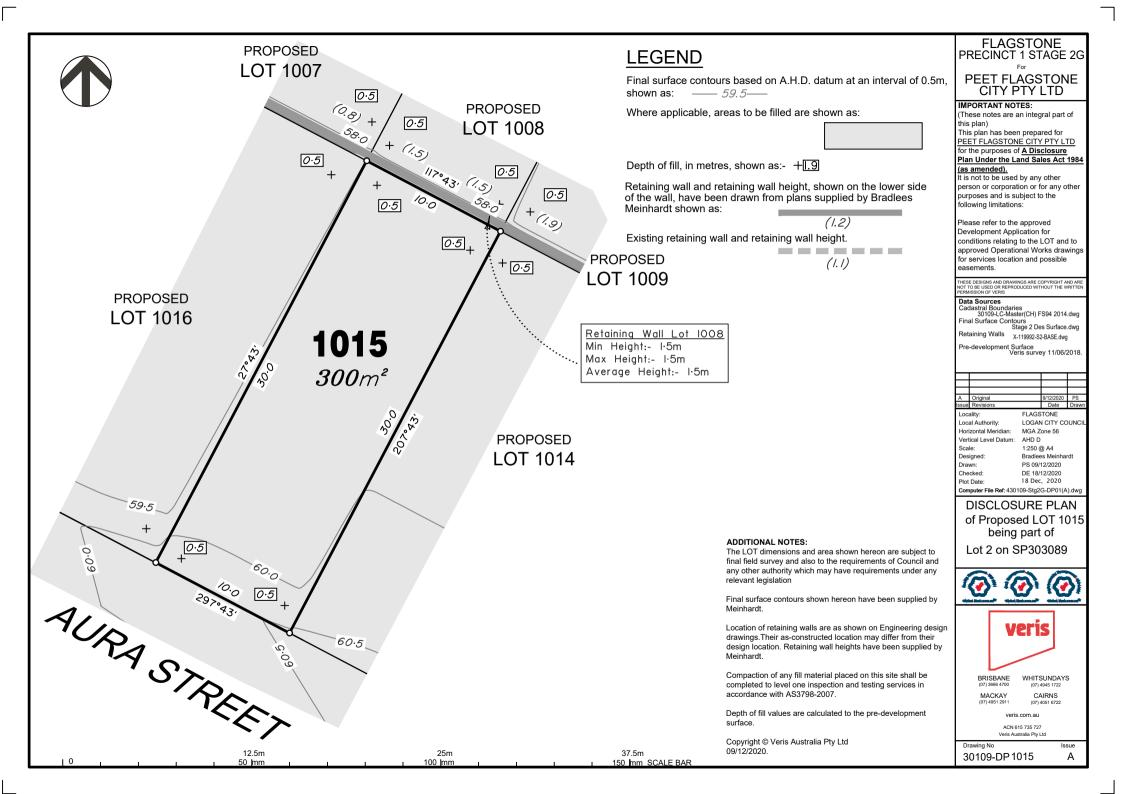


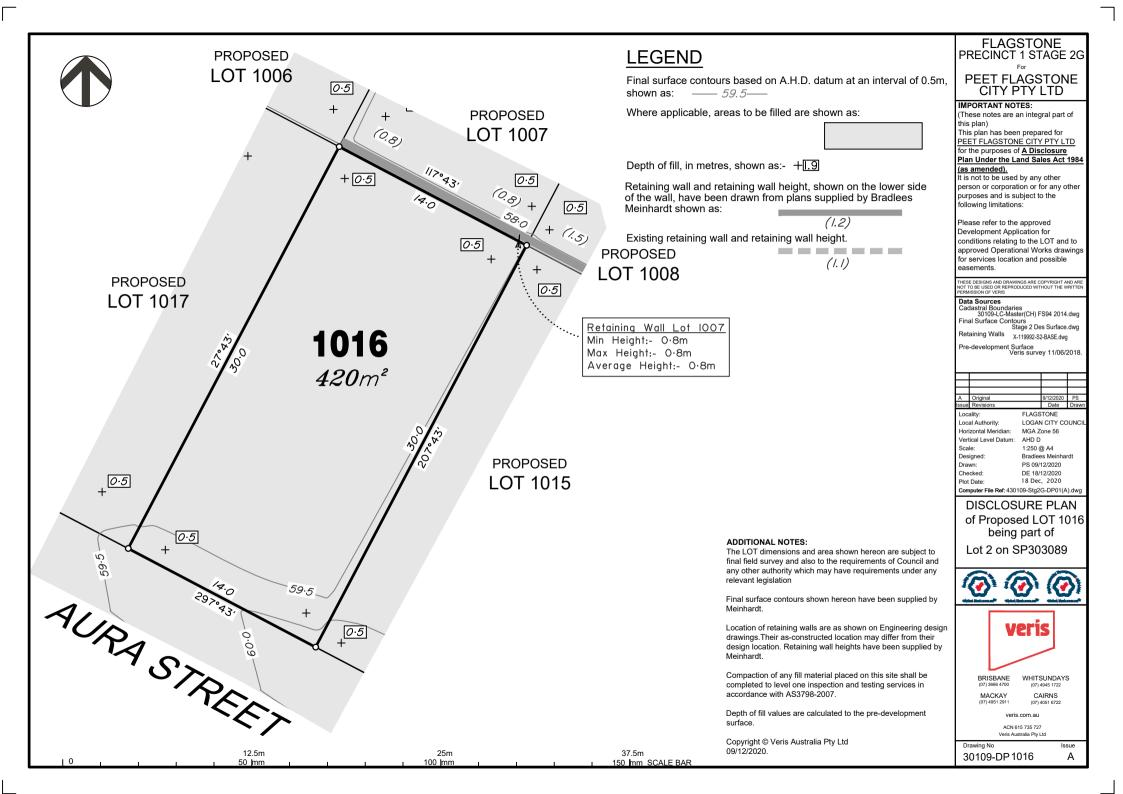


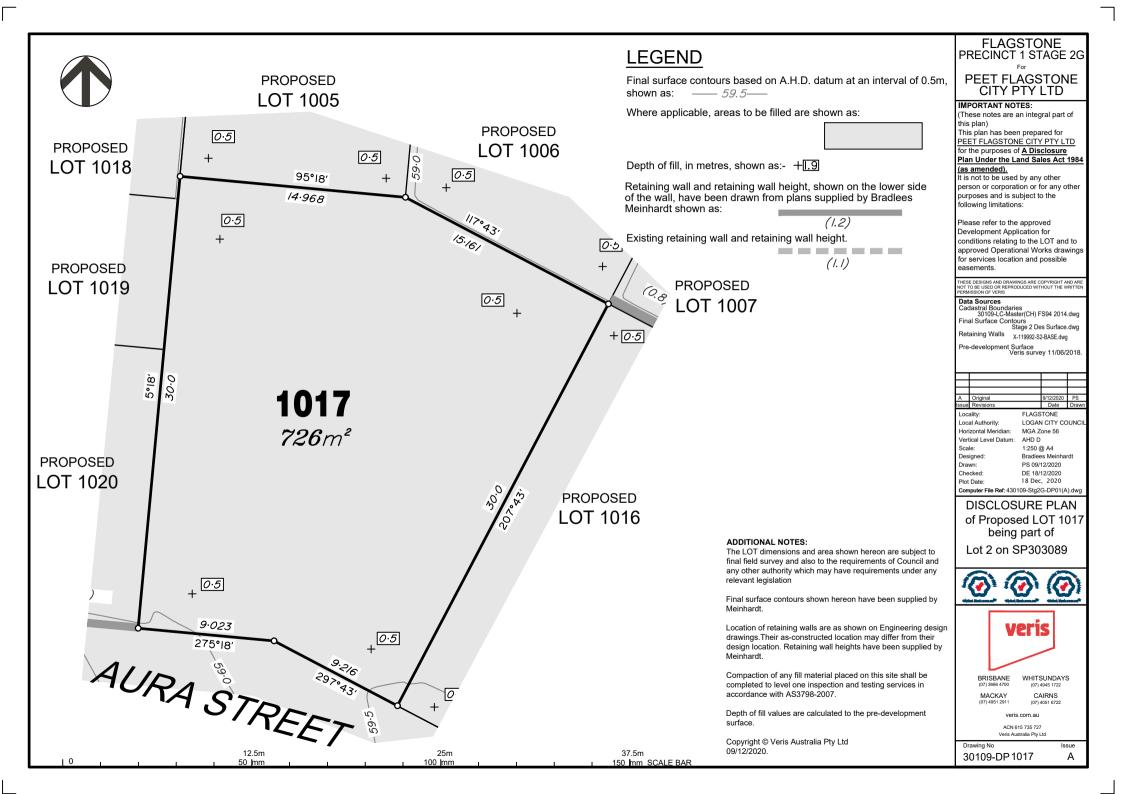
WHITSUNDAYS

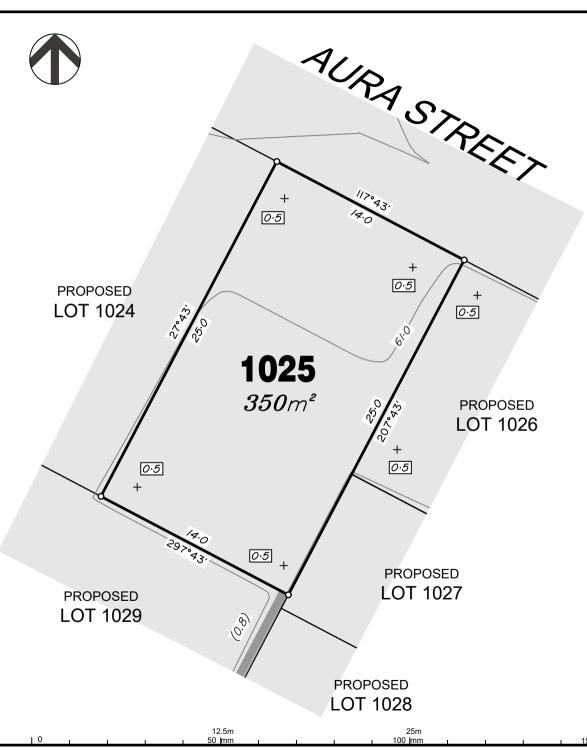
(07) 4051 6722











Final surface contours based on A.H.D. datum at an interval of 0.5m, shown as: —— 59.5——

Where applicable, areas to be filled are shown as:

Depth of fill, in metres, shown as:- +1.9

Retaining wall and retaining wall height, shown on the lower side of the wall, have been drawn from plans supplied by Bradlees Meinhardt shown as:

(1.2)

Existing retaining wall and retaining wall height.

(1.1)

FLAGSTONE PRECINCT 1 STAGE 2G

PEET FLAGSTONE CITY PTY LTD

IMPORTANT NOTES:

(These notes are an integral part of this plan)

This plan has been prepared for PEET FLAGSTONE CITY PTY LTD

for the purposes of A Disclosure Plan Under the Land Sales Act 1984 (as amended).

It is not to be used by any other person or corporation or for any other purposes and is subject to the following limitations:

Please refer to the approved Development Application for conditions relating to the LOT and to approved Operational Works drawings for services location and possible easements

THESE DESIGNS AND DRAWINGS ARE COPYRIGHT AND ARE NOT TO BE USED OR REPRODUCED WITHOUT THE WRITTEN PERMISSION OF VERIS

PERMISSION OF THE PROPERTY OF

Retaining Walls X-119992-S2-BASE.dwg

Pre-development Surface Veris survey 11/06/2018.

Α	Original		9/12/2020	PS
Issue	Revisions		Date	Drawn
Loca	ality:	FLAGS	TONE	

LOGAN CITY COUNCIL Local Authority Horizontal Meridian: MGA Zone 56

AHD D Vertical Level Datum: 1:250 @ A4 Scale: Bradlees Meinhardt Designed:

PS 09/12/2020 Drawn: Checked: DF 18/12/2020 Plot Date: 18 Dec. 2020 Computer File Ref: 430109-Stg2G-DP01(A).dwg

DISCLOSURE PLAN of Proposed LOT 1025 being part of

Lot 2 on SP303089









BRISBANE

WHITSUNDAYS

MACKAY

CAIRNS (07) 4051 6722

ACN 615 735 727

Veris Australia Ptv Ltd Drawing No

30109-DP1025

37.5m 150 mm SCALE BAR

ADDITIONAL NOTES:

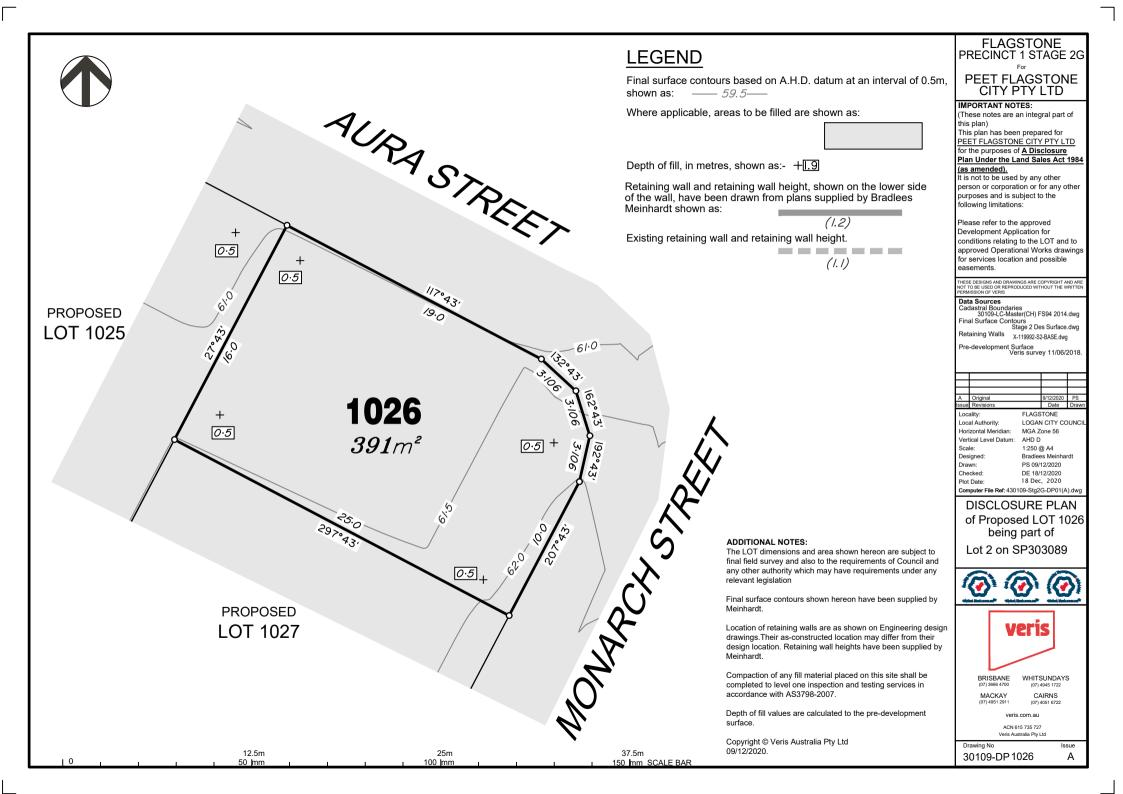
The LOT dimensions and area shown hereon are subject to final field survey and also to the requirements of Council and any other authority which may have requirements under any relevant legislation

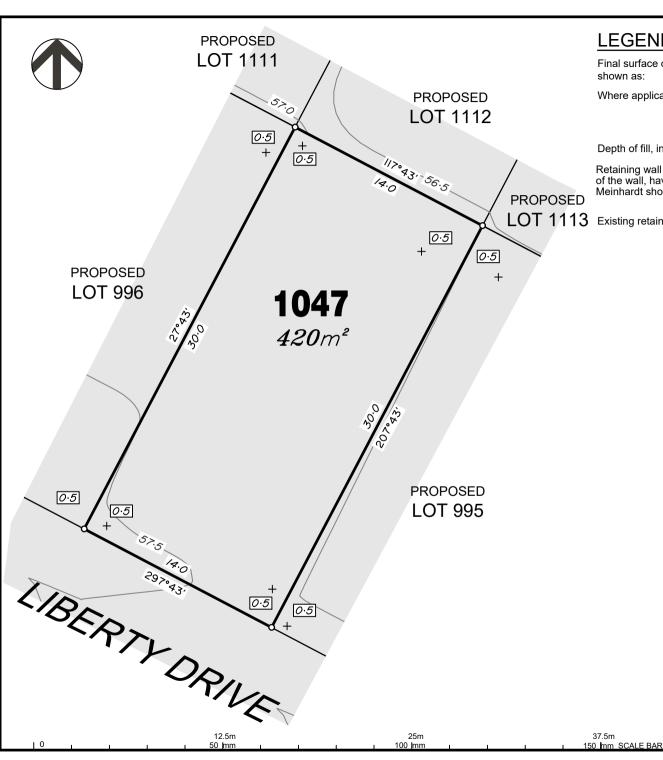
Final surface contours shown hereon have been supplied by Meinhardt.

Location of retaining walls are as shown on Engineering design drawings. Their as-constructed location may differ from their design location. Retaining wall heights have been supplied by Meinhardt.

Compaction of any fill material placed on this site shall be completed to level one inspection and testing services in accordance with AS3798-2007.

Depth of fill values are calculated to the pre-development surface.





Final surface contours based on A.H.D. datum at an interval of 0.5m, shown as: —— 59.5——

Where applicable, areas to be filled are shown as:

Depth of fill, in metres, shown as:- +1.9

Retaining wall and retaining wall height, shown on the lower side of the wall, have been drawn from plans supplied by Bradlees Meinhardt shown as:

(1.2)

LOT 1113 Existing retaining wall and retaining wall height.

(1.1)

FLAGSTONE PRECINCT 1 STAGE 2G

PEET FLAGSTONE CITY PTY LTD

IMPORTANT NOTES:

(These notes are an integral part of this plan)

This plan has been prepared for PEET FLAGSTONE CITY PTY LTD

for the purposes of A Disclosure Plan Under the Land Sales Act 1984 (as amended).

It is not to be used by any other person or corporation or for any other purposes and is subject to the following limitations:

Please refer to the approved Development Application for conditions relating to the LOT and to approved Operational Works drawings for services location and possible easements.

THESE DESIGNS AND DRAWINGS ARE COPYRIGHT AND ARE NOT TO BE USED OR REPRODUCED WITHOUT THE WRITTEN PERMISSION OF VERIS

Data Sources
Cadastral Boundaries
30109-LC-Master(CH) FS94 2014.dwg
Final Surface Contours
Stage 2 Des Surface.dwg

Retaining Walls X-119992-S2-BASE.dwg

Pre-development Surface Veris survey 11/06/2018.

Α	Original	9/12/2020	PS
Issue	Revisions	Date	Draw

Locality: FLAGSTONE LOGAN CITY COUNCIL Local Authority Horizontal Meridian: MGA Zone 56

Vertical Level Datum: AHD D 1:250 @ A4 Scale: Bradlees Meinhardt Designed:

PS 09/12/2020 Drawn: Checked: DF 18/12/2020 Plot Date: 18 Dec. 2020 Computer File Ref: 430109-Stg2G-DP01(A).dwg

DISCLOSURE PLAN of Proposed LOT 1047 being part of

Lot 2 on SP303089







BRISBANE

WHITSUNDAYS CAIRNS

MACKAY

(07) 4051 6722

ACN 615 735 727 Veris Australia Ptv Ltd

Drawing No

30109-DP1047

ADDITIONAL NOTES:

The LOT dimensions and area shown hereon are subject to final field survey and also to the requirements of Council and any other authority which may have requirements under any relevant legislation

Final surface contours shown hereon have been supplied by Meinhardt.

Location of retaining walls are as shown on Engineering design drawings. Their as-constructed location may differ from their design location. Retaining wall heights have been supplied by Meinhardt.

Compaction of any fill material placed on this site shall be completed to level one inspection and testing services in accordance with AS3798-2007.

Depth of fill values are calculated to the pre-development surface.