

100 **|**mm

37.5m

150 mm SCALE BAR

12.5m

50 mm

FLAGSTONE PRECINCT 1 STAGE 5F

PEET FLAGSTONE CITY PTY LTD

IMPORTANT NOTES:

(These notes are an integral part of this plan)

This plan has been prepared for PEET FLAGSTONE CITY PTY LTD for the purposes of A Disclosure Plan Under the

Land Sales Act 1984 (as amended). It is not to be used by any other person or corporation or for any other purposes and is subject to the following limitations:

Please refer to the approved Development Application for conditions relating to the LOT and to approved Operational Works drawings for services location and possible easements.

THESE DESIGNS AND DRAWINGS ARE COPYRIGHT
AND ARE NOT TO BE USED OR REPRODUCED
WITHOUT THE WRITTEN PERMISSION OF VERIS

Data Sources

Cadastral Boundaries 30109-I C-Master(DF) FS94 2014 dwg Engineering Design

22-0549 X BASE DESIGN ISTAGE 5Fl.dwg

Final Surface Contours

FLAGSTONE - STAGE 5 - DISCLOSURE INFO -

02 05 2023 - Design Tin.dxl Depth of Fill FLAGSTONE - STAGE 5 - DISCLOSURE INFO -

02 05 2023 - Depth Contours.dwg

Retaining Wall

FLAGSTONE - 5 BEW - OPW - DRAFTSET - 27.04.23

Α	Original		21.09.2023	BK	
Issue	Revisions		Date	Drawn	
Loc	ality:	FLAGS	TONE		
Loc	Local Authority:		LOGAN CITY COUNCI		
Hor	Horizontal Meridian:		one 56		
Vertical Level Datum:		AHD D			
Sca	le:	1:250 (@ A4		

Designed: Colliers BK 21/09/2023 Drawn:

Checked DE 21/09/2023 22 Sep, 2023 Plot Date:

Computer File Ref: 30109-St5F-DP-(A).dwg

DISCLOSURE PLAN of Proposed LOT 2031 being part of Lot 911 on SP337423









BRISBANE

WHITSUNDAYS CAIRNS

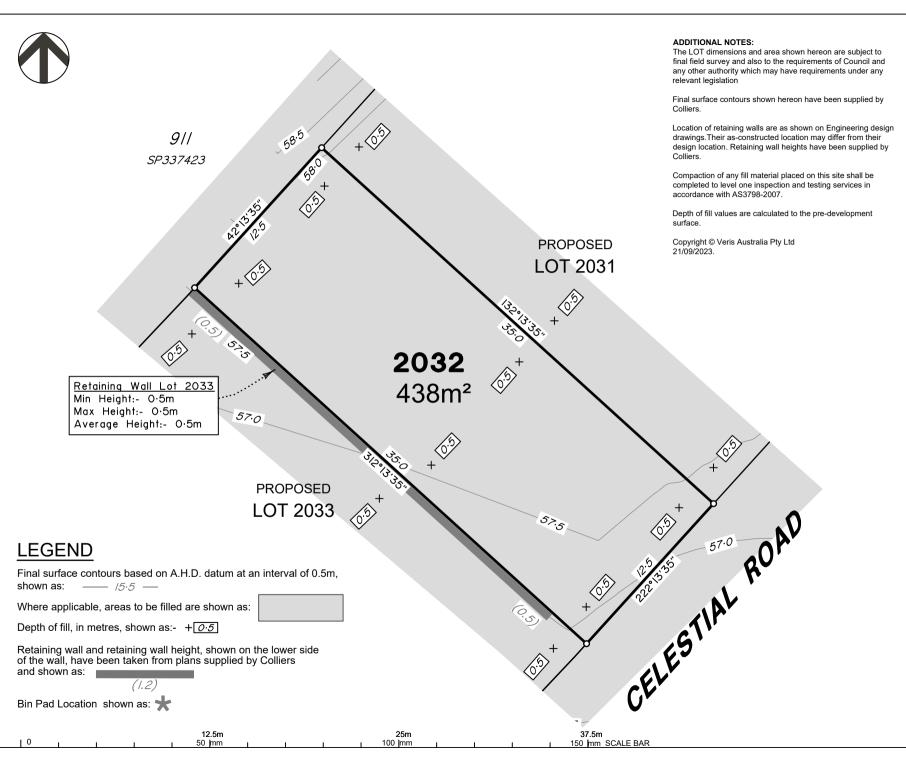
MACKAY

(07) 4252 9400 veris.com.au

ACN 615 735 727 Veris Australia Pty Ltd

Drawing No

30109-DP-2031 Α



PEET FLAGSTONE CITY PTY LTD

IMPORTANT NOTES:

(These notes are an integral part of this plan)

This plan has been prepared for PEET FLAGSTONE CITY PTY LTD for the purposes of A Disclosure Plan Under the Land Sales Act 1984 (as amended).

It is not to be used by any other person or corporation or for any other purposes and is subject to the following limitations:

Please refer to the approved Development Application for conditions relating to the LOT and to approved Operational Works drawings for services location and possible easements.

THESE DESIGNS AND DRAWINGS ARE COPYRIGHT
AND ARE NOT TO BE USED OR REPRODUCED
WITHOUT THE WRITTEN PERMISSION OF VERIS

Data Sources

Cadastral Boundaries 30109-I C-Master(DF) FS94 2014 dwg Engineering Design

22-0549 X BASE DESIGN ISTAGE 5Fl.dwg

Final Surface Contours FLAGSTONE - STAGE 5 - DISCLOSURE INFO -

02 05 2023 - Design Tin.dxl Depth of Fill

FLAGSTONE - STAGE 5 - DISCLOSURE INFO -02 05 2023 - Depth Contours.dwg Retaining Wall

FLAGSTONE - 5 BEW - OPW - DRAFTSET - 27.04.23

Α	Original		21.09.2023	BK	
Issue	Revisions		Date	Draw	
Loc	ality:	FLAGS	TONE		
Local Authority:		LOGAN	LOGAN CITY COUNCI		
Horizontal Meridian:		MGA Z	MGA Zone 56		
Vertical Level Datum:		n: AHD D	AHD D		
Sca	le:	1:250 @	D A4		
D	Common and	O - III			

Designed BK 21/09/2023 Drawn: Checked: DE 21/09/2023

22 Sep, 2023 Plot Date: Computer File Ref: 30109-St5F-DP-(A).dwg

DISCLOSURE PLAN of Proposed LOT 2032 being part of Lot 911 on SP337423









BRISBANE

WHITSUNDAYS CAIRNS

MACKAY

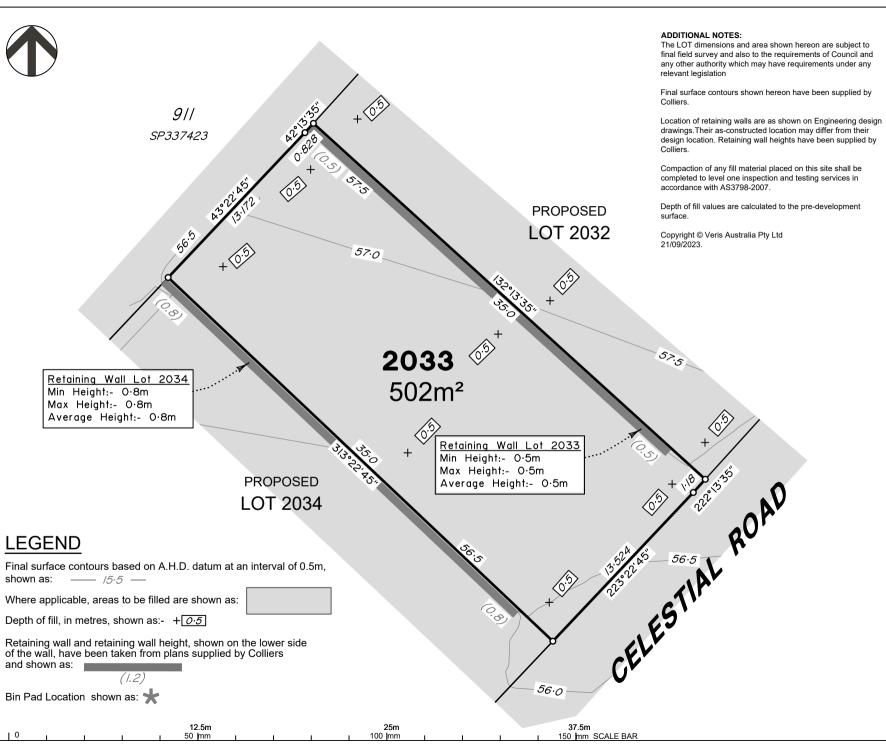
veris.com.au ACN 615 735 727

(07) 4252 9400

Α

Veris Australia Pty Ltd

Drawing No 30109-DP- 2032



PEET FLAGSTONE CITY PTY LTD

IMPORTANT NOTES:

(These notes are an integral part of this plan)

This plan has been prepared for PEET FLAGSTONE CITY PTY LTD for the purposes of A Disclosure Plan Under the Land Sales Act 1984 (as amended).

It is not to be used by any other person or corporation or for any other purposes and is subject to the following limitations:

Please refer to the approved Development Application for conditions relating to the LOT and to approved Operational Works drawings for services location and possible easements.

THESE DESIGNS AND DRAWINGS ARE COPYRIGHT
AND ARE NOT TO BE USED OR REPRODUCED
WITHOUT THE WRITTEN PERMISSION OF VERIS

Data Sources

Cadastral Boundaries 30109-I C-Master(DF) FS94 2014 dwg Engineering Design

22-0549 X BASE DESIGN ISTAGE 5FI.dwg

Final Surface Contours FLAGSTONE - STAGE 5 - DISCLOSURE INFO -

02 05 2023 - Design Tin.dxl Depth of Fill

FLAGSTONE - STAGE 5 - DISCLOSURE INFO -02 05 2023 - Depth Contours.dwg

Retaining Wall

FLAGSTONE - 5 BEW - OPW - DRAFTSET - 27.04.23

Locality: FLAGSTONE

LOGAN CITY COUNCIL Local Authority: Horizontal Meridian: MGA Zone 56 Vertical Level Datum: AHD D

1:250 @ A4 Scale: Designed: Colliers

BK 21/09/2023 Drawn: Checked: DE 21/09/2023

22 Sep. 2023 Plot Date: Computer File Ref: 30109-St5F-DP-(A).dwg

DISCLOSURE PLAN of Proposed LOT 2033 being part of Lot 911 on SP337423









BRISBANE

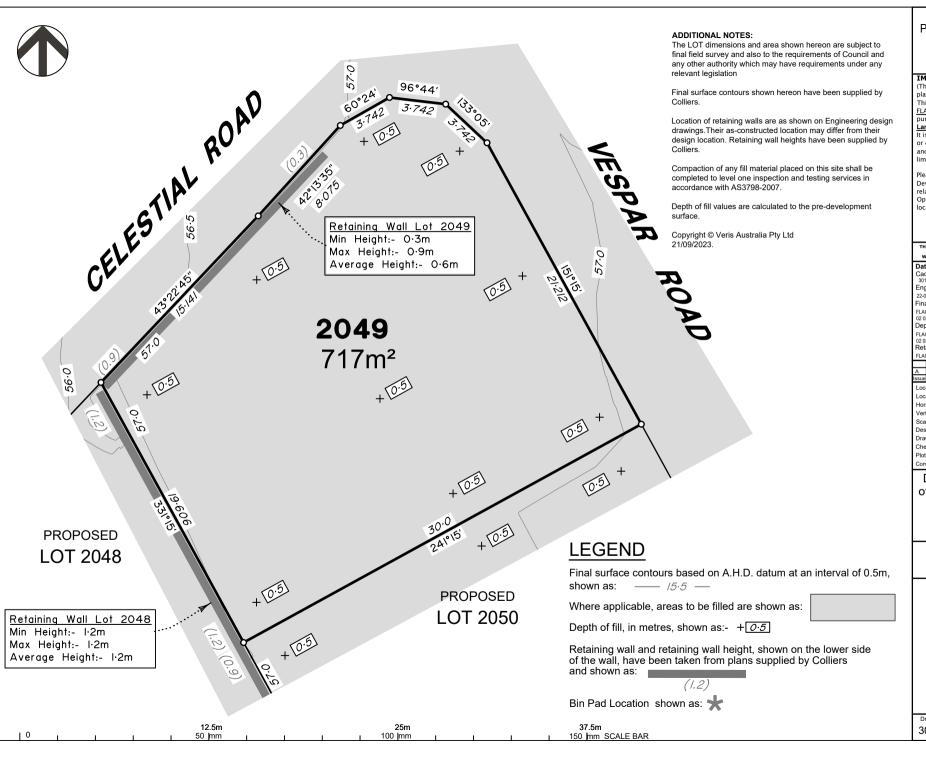
WHITSUNDAYS CAIRNS (07) 4252 9400

MACKAY

veris.com.au ACN 615 735 727

Veris Australia Pty Ltd

Drawing No 30109-DP-2033



PEET FLAGSTONE CITY PTY LTD

IMPORTANT NOTES:

(These notes are an integral part of this plan)

This plan has been prepared for PEET FLAGSTONE CITY PTY LTD for the purposes of A Disclosure Plan Under the

Land Sales Act 1984 (as amended). It is not to be used by any other person or corporation or for any other purposes and is subject to the following limitations:

Please refer to the approved Development Application for conditions relating to the LOT and to approved Operational Works drawings for services location and possible easements.

THESE DESIGNS AND DRAWINGS ARE COPYRIGHT
AND ARE NOT TO BE USED OR REPRODUCED
WITHOUT THE WRITTEN PERMISSION OF VERIS

Data Sources

Cadastral Boundaries 30109-I C-Master(DF) FS94 2014 dwg Engineering Design

22-0549 X BASE DESIGN ISTAGE 5Fl.dwg Final Surface Contours

FLAGSTONE - STAGE 5 - DISCLOSURE INFO -02 05 2023 - Design Tin.dxf Depth of Fill

FLAGSTONE - STAGE 5 - DISCLOSURE INFO -02 05 2023 - Depth Contours.dwg

Retaining Wall

FLAGSTONE - 5 BEW - OPW - DRAFTSET - 27.04.23

Α	Original		21.09.2023	BK		
Issue	Revisions		Date	Drawi		
Loc	ality:	FLAGS	TONE			
Loc	Local Authority:		LOGAN CITY COUNCI			
Horizontal Meridian:		MGA Zone 56				
Vertical Level Datum:		AHD D				
Sca	le:	1:250 (@ A4			

Designed: BK 21/09/2023 Drawn:

Checked: DE 21/09/2023 Plot Date: 22 Sep. 2023 Computer File Ref: 30109-St5F-DP-(A).dwg

DISCLOSURE PLAN of Proposed LOT 2049 being part of Lot 911 on SP337423









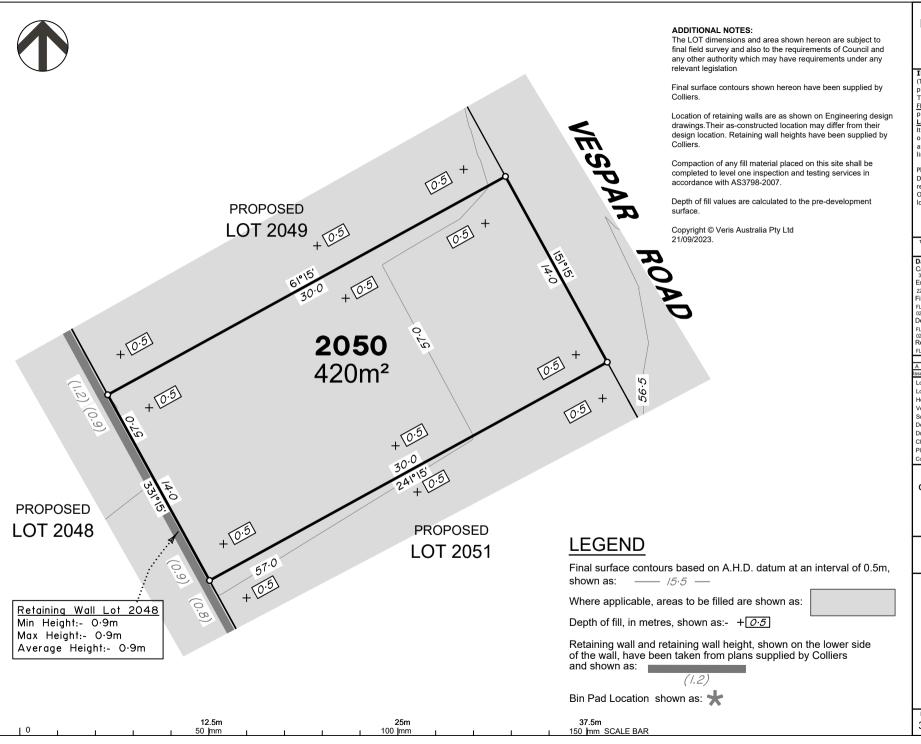
BRISBANE WHITSUNDAYS

CAIRNS MACKAY

(07) 4252 9400 veris.com.au

ACN 615 735 727 Veris Australia Pty Ltd

Drawing No 30109-DP-2049



PEET FLAGSTONE CITY PTY LTD

IMPORTANT NOTES:

(These notes are an integral part of this plan)

This plan has been prepared for PEET FLAGSTONE CITY PTY LTD for the purposes of A Disclosure Plan Under the Land Sales Act 1984 (as amended).

It is not to be used by any other person or corporation or for any other purposes and is subject to the following limitations:

Please refer to the approved Development Application for conditions relating to the LOT and to approved Operational Works drawings for services location and possible easements.

THESE DESIGNS AND DRAWINGS ARE COPYRIGHT
AND ARE NOT TO BE USED OR REPRODUCED
WITHOUT THE WRITTEN PERMISSION OF VERIS

Data Sources

Cadastral Boundaries 30109-I C-Master(DF) FS94 2014 dwg Engineering Design

22-0549 X BASE DESIGN ISTAGE 5Fl.dwg

Final Surface Contours

FLAGSTONE - STAGE 5 - DISCLOSURE INFO -02 05 2023 - Design Tin.dxf Depth of Fill

FLAGSTONE - STAGE 5 - DISCLOSURE INFO -02 05 2023 - Depth Contours.dwg

Retaining Wall

FLAGSTONE - 5 BEW - OPW - DRAFTSET - 27.04.23

Α	Original		21.09.2023	BK
Issue	Revisions		Date	Drawn
Loca	lity:	FLAGS	STONE	
Local Authority:		LOGAN CITY COUNCIL		

Horizontal Meridian MGA Zone 56 Vertical Level Datum: AHD D Scale: 1:250 @ A4

Designed: Colliers BK 21/09/2023 Drawn: Checked:

DE 21/09/2023 22 Sep. 2023 Plot Date: Computer File Ref: 30109-St5F-DP-(A).dwg

DISCLOSURE PLAN of Proposed LOT 2050 being part of Lot 911

on SP337423







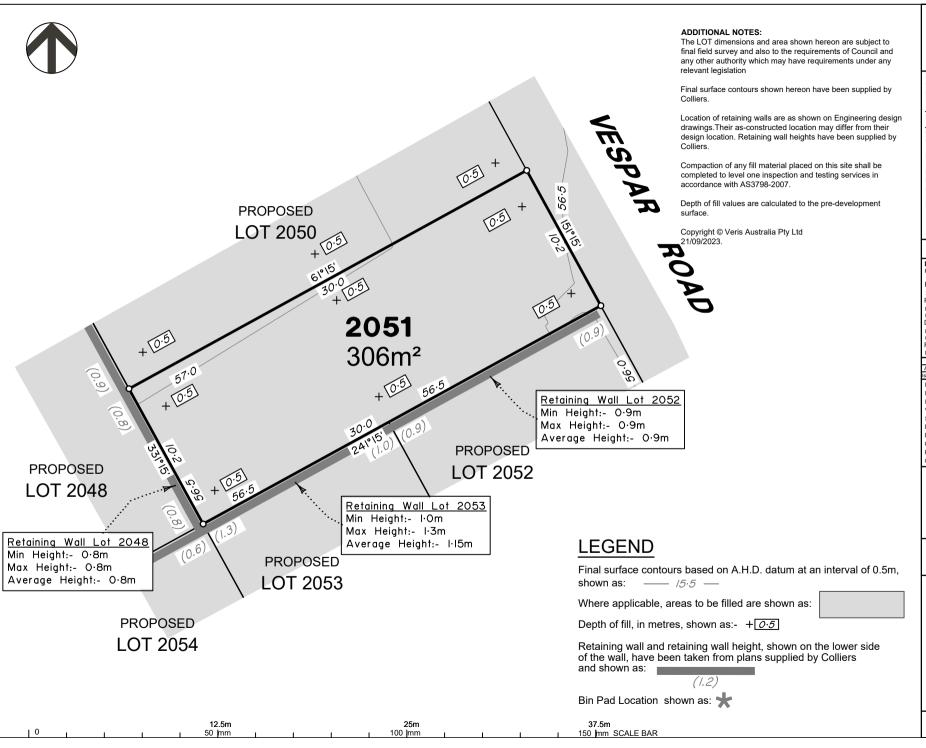
BRISBANE WHITSUNDAYS

CAIRNS MACKAY (07) 4252 9400

> veris.com.au ACN 615 735 727

Veris Australia Pty Ltd

Drawing No 30109-DP-2050



PEET FLAGSTONE CITY PTY LTD

IMPORTANT NOTES:

(These notes are an integral part of this plan)

This plan has been prepared for PEET FLAGSTONE CITY PTY LTD for the purposes of A Disclosure Plan Under the

Land Sales Act 1984 (as amended). It is not to be used by any other person or corporation or for any other purposes and is subject to the following limitations:

Please refer to the approved Development Application for conditions relating to the LOT and to approved Operational Works drawings for services location and possible easements.

THESE DESIGNS AND DRAWINGS ARE COPYRIGHT AND ARE NOT TO BE USED OR REPRODUCED WITHOUT THE WRITTEN PERMISSION OF VERIS

Data Sources Cadastral Boundaries 30109-LC-Master(DE) FS94 2014.dwg Engineering Design

22-0549 X BASE DESIGN ISTAGE 5Fl.dwg Final Surface Contours

FLAGSTONE - STAGE 5 - DISCLOSURE INFO -

02 05 2023 - Design Tin.dxl Depth of Fill

FLAGSTONE - STAGE 5 - DISCLOSURE INFO -02 05 2023 - Depth Contours.dwg

Retaining Wall

FLAGSTONE - 5 BEW - OPW - DRAFTSET - 27.04.23

	Α	Original		21.09.2023	BK	
	Issue	Revisions		Date	Drawn	
	Locality: Local Authority: Horizontal Meridian:		FLAGSTONE			
			LOGAN CITY COUNCIL			
			MGA Zone 56			

Vertical Level Datum: AHD D 1:250 @ A4 Scale: Designed:

Drawn: BK 21/09/2023 Checked: DE 21/09/2023 22 Sep. 2023 Plot Date:

Computer File Ref: 30109-St5F-DP-(A).dwg

DISCLOSURE PLAN of Proposed LOT 2051 being part of Lot 911 on SP337423









BRISBANE WHITSUNDAYS

CAIRNS

(07) 4252 9400

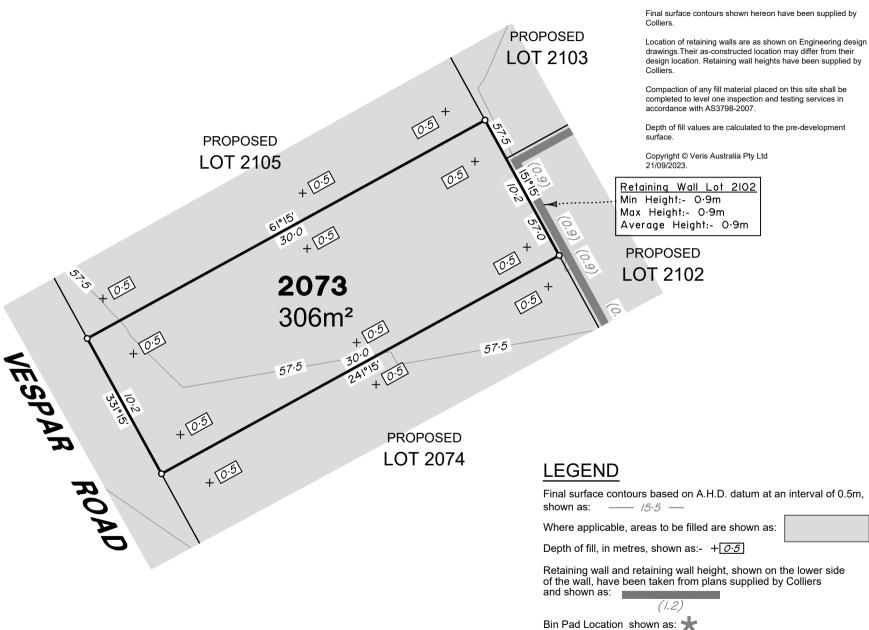
MACKAY

veris.com.au ACN 615 735 727 Veris Australia Pty Ltd

Drawing No

30109-DP-2051 Α





37.5m

150 mm SCALE BAR

12.5m

50 mm

FLAGSTONE PRECINCT 1 STAGE 5F

For

PEET FLAGSTONE CITY PTY LTD

IMPORTANT NOTES:

ADDITIONAL NOTES:

relevant legislation

The LOT dimensions and area shown hereon are subject to

final field survey and also to the requirements of Council and

any other authority which may have requirements under any

(These notes are an integral part of this plan)

This plan has been prepared for <u>PEET</u>
FLAGSTONE CITY PTY LTD for the
purposes of <u>A Disclosure Plan Under the</u>
Land Sales Act 1984 (as amended).

It is not to be used by any other person or corporation or for any other purposes and is subject to the following limitations:

Please refer to the approved Development Application for conditions relating to the LOT and to approved Operational Works drawings for services location and possible easements.

THESE DESIGNS AND DRAWINGS ARE COPYRIGHT
AND ARE NOT TO BE USED OR REPRODUCED
WITHOUT THE WRITTEN PERMISSION OF VERIS

Data Sources

Cadastral Boundaries 30109-LC-Master(DE) FS94 2014.dwg Engineering Design

22-0549_X_BASE_DESIGN [STAGE 5F].dwg Final Surface Contours

FLAGSTONE - STAGE 5 - DISCLOSURE INFO -

02 05 2023 - Design Tin.dxf
Depth of Fill
FLAGSTONE - STAGE 5 - DISCLOSURE INFO -

02 05 2023 - Depth Contours.dwg Retaining Wall

FLAGSTONE - 5 BEW - OPW - DRAFTSET - 27.04.23

Α	Original			21.09.2023	BK
Issue	Revisions			Date	Dra
Loc	ality:		FLAGS	TONE	
Loc	al Authority:		LOGAN	CITY CC	UNO
Hori	izontal Merid	ian:	MGA Z	one 56	
Verl	tical Level Da	atum:	AHD D		
Sca	le:		1:250 @	D A4	
Des	igned:	C	olliers		
Drav	wn:	В	K 21/09/2	2023	

Drawn: BR 21/09/2023
Checked: DE 21/09/2023
Plot Date: 22 Sep, 2023
Computer File Ref: 30109-St5F-DP-(A).dwg

of Proposed LOT 2073 being part of Lot 911 on SP337423

DISCLOSURE PLAN









BRISBANE (07) 3666 4700 MACKAY

WHITSUNDAYS (07) 4945 6600 CAIRNS (07) 4252 9400

Α

VIACKAY CA 17) 4957 9700 (07) Veris.com.au

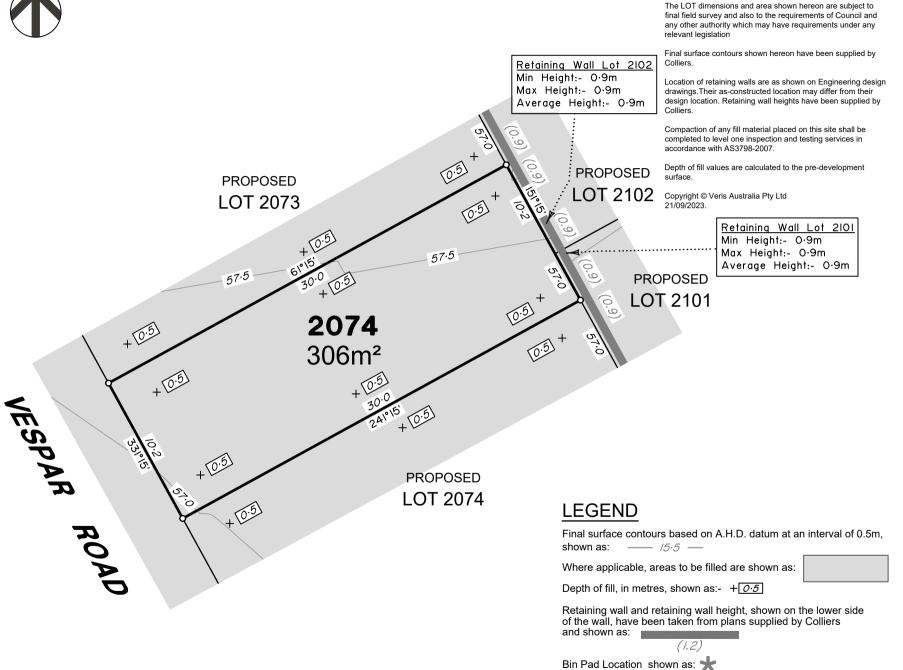
ACN 615 735 727 Veris Australia Pty Ltd

Drawing No



12.5m

50 mm



25m

37.5m

150 mm SCALE BAR

FLAGSTONE PRECINCT 1 STAGE 5F

PEET FLAGSTONE CITY PTY LTD

IMPORTANT NOTES:

ADDITIONAL NOTES:

(These notes are an integral part of this plan)

This plan has been prepared for PEET FLAGSTONE CITY PTY LTD for the purposes of A Disclosure Plan Under the

Land Sales Act 1984 (as amended). It is not to be used by any other person or corporation or for any other purposes and is subject to the following limitations:

Please refer to the approved Development Application for conditions relating to the LOT and to approved Operational Works drawings for services location and possible easements.

THESE DESIGNS AND DRAWINGS ARE COPYRIGHT AND ARE NOT TO BE USED OR REPRODUCED WITHOUT THE WRITTEN PERMISSION OF VERIS

Data Sources

Cadastral Boundaries 30109-I C-Master(DF) FS94 2014 dwg Engineering Design

22-0549 X BASE DESIGN ISTAGE 5FI.dwg Final Surface Contours

FLAGSTONE - STAGE 5 - DISCLOSURE INFO -02 05 2023 - Design Tin.dxf Depth of Fill

FLAGSTONE - STAGE 5 - DISCLOSURE INFO -

02 05 2023 - Depth Contours.dwg Retaining Wall

FLAGSTONE - 5 BEW - OPW - DRAFTSET - 27.04.23

Α	Original		21.09.2023	BK	
Issue	Revisions		Date	Drawn	
Loc	ality:	FLAGS	TONE		
Loc	al Authority:	LOGAN	N CITY CC	UNCI	
Horizontal Meridian:		MGA Z	MGA Zone 56		
Ver	tical Level Datun	n: AHD D			
Sca	ale:	1:250 @	@ A4		
Des	signed:	Colliers			
Dra	wn:	BK 21/09/2	2023		

DE 21/09/2023 Checked Plot Date: 22 Sep. 2023 Computer File Ref: 30109-St5F-DP-(A).dwg

DISCLOSURE PLAN of Proposed LOT 2074 being part of

Lot 911 on SP337423







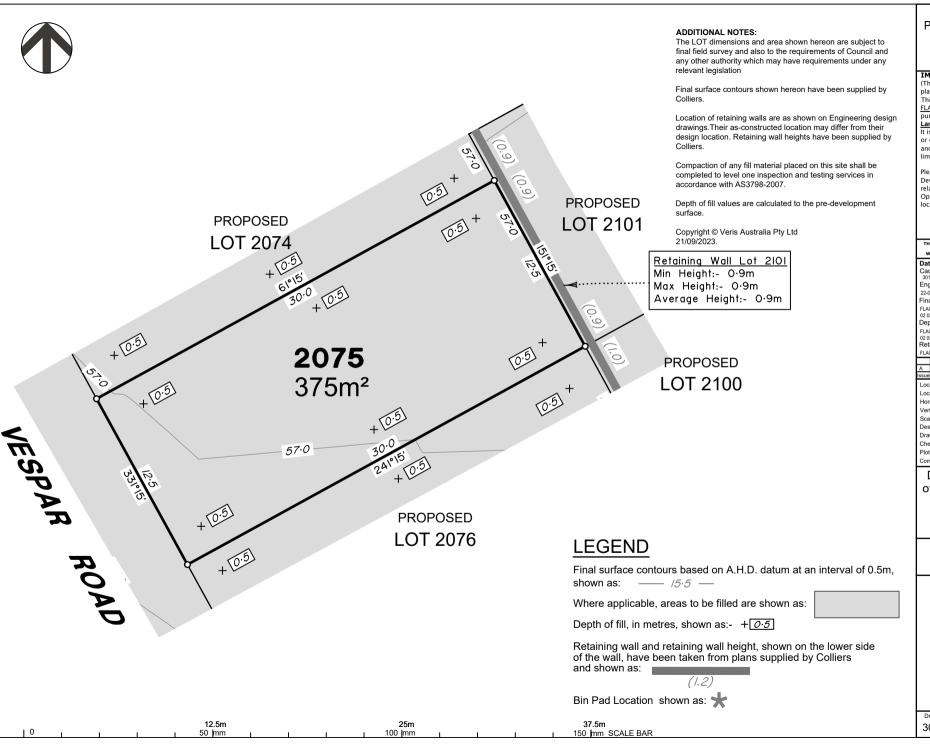
BRISBANE WHITSUNDAYS

CAIRNS MACKAY (07) 4252 9400

veris.com.au

ACN 615 735 727 Veris Australia Pty Ltd

Drawing No 30109-DP-2074



PEET FLAGSTONE CITY PTY LTD

IMPORTANT NOTES:

(These notes are an integral part of this plan)

This plan has been prepared for PEET FLAGSTONE CITY PTY LTD for the purposes of A Disclosure Plan Under the

Land Sales Act 1984 (as amended). It is not to be used by any other person or corporation or for any other purposes and is subject to the following limitations:

Please refer to the approved Development Application for conditions relating to the LOT and to approved Operational Works drawings for services location and possible easements.

THESE DESIGNS AND DRAWINGS ARE COPYRIGHT AND ARE NOT TO BE USED OR REPRODUCED WITHOUT THE WRITTEN PERMISSION OF VERIS

Data Sources

Cadastral Boundaries 30109-I C-Master(DF) FS94 2014 dwg Engineering Design

22-0549 X BASE DESIGN ISTAGE 5Fl.dwg

Final Surface Contours FLAGSTONE - STAGE 5 - DISCLOSURE INFO -

02 05 2023 - Design Tin.dxl Depth of Fill

FLAGSTONE - STAGE 5 - DISCLOSURE INFO -02 05 2023 - Depth Contours.dwg

Retaining Wall

FLAGSTONE - 5 BEW - OPW - DRAFTSET - 27.04.23

Α	Original		21.09.2023	BK
Issue	Revisions		Date	Drawn
Locality:		FLAGSTONE		
Local Authority:		LOGAN	I CITY CC	UNCIL
Horizontal Meridian:		MGA Zone 56		
Verl	tical Level Datum:	AHD D		
	Loc Loc Hor	Issue Revisions Locality: Local Authority:	Issue Revisions Locality: FLAGS Local Authority: LOGAN Horizontal Meridian: MGA Z	Issue Revisions Date Locality: FLAGSTONE Local Authority: LOGAN CITY CO Horizontal Meridian: MGA Zone 56

1:250 @ A4 Designed:

BK 21/09/2023 Drawn: Checked: DE 21/09/2023 Plot Date: 22 Sep. 2023 Computer File Ref: 30109-St5F-DP-(A).dwg

DISCLOSURE PLAN of Proposed LOT 2075 being part of Lot 911

on SP337423









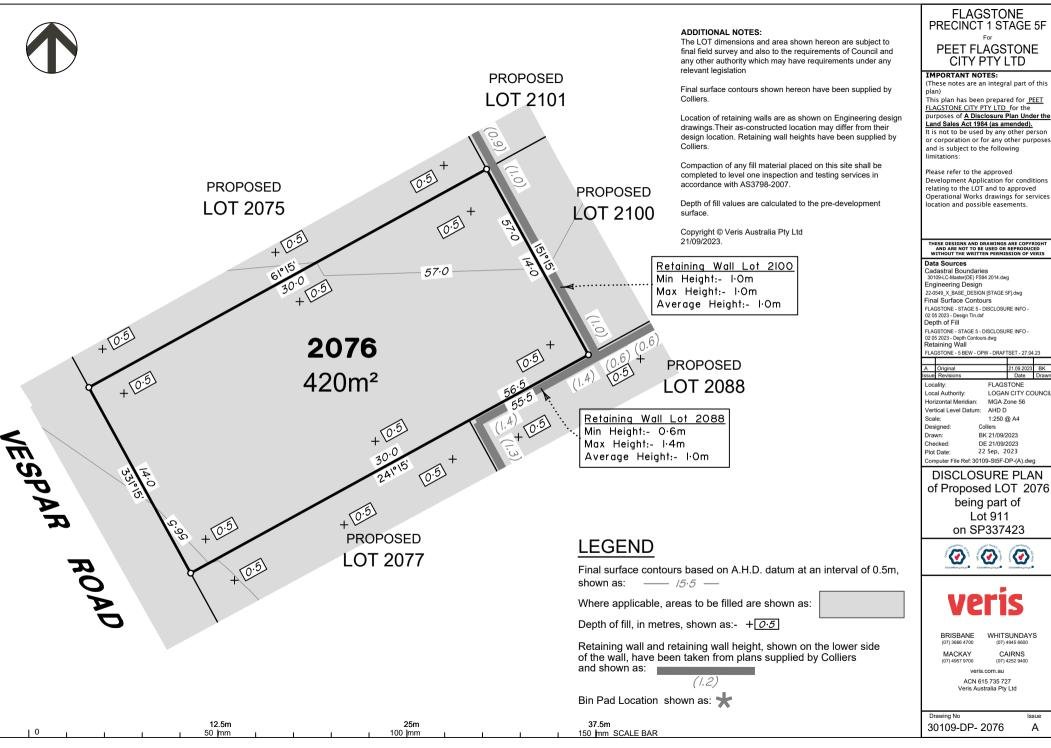
BRISBANE WHITSUNDAYS

CAIRNS MACKAY

(07) 4252 9400 veris.com.au

ACN 615 735 727 Veris Australia Pty Ltd

Drawing No 30109-DP-2075



PEET FLAGSTONE CITY PTY LTD

IMPORTANT NOTES:

(These notes are an integral part of this plan)

This plan has been prepared for PEET FLAGSTONE CITY PTY LTD for the purposes of A Disclosure Plan Under the Land Sales Act 1984 (as amended).

It is not to be used by any other person or corporation or for any other purposes and is subject to the following limitations:

Please refer to the approved Development Application for conditions relating to the LOT and to approved Operational Works drawings for services location and possible easements.

THESE DESIGNS AND DRAWINGS ARE COPYRIGHT AND ARE NOT TO BE USED OR REPRODUCED WITHOUT THE WRITTEN PERMISSION OF VERIS

Data Sources

Cadastral Boundaries 30109-I C-Master(DF) FS94 2014 dwg Engineering Design

22-0549 X BASE DESIGN ISTAGE 5FI.dwg Final Surface Contours

FLAGSTONE - STAGE 5 - DISCLOSURE INFO -02 05 2023 - Design Tin.dxl

Depth of Fill FLAGSTONE - STAGE 5 - DISCLOSURE INFO -

02 05 2023 - Depth Contours.dwg

Retaining Wall

FLAGSTONE - 5 BEW - OPW - DRAFTSET - 27.04.23

Locality: FLAGSTONE

LOGAN CITY COUNCIL Local Authority: Horizontal Meridian: MGA Zone 56

Vertical Level Datum: AHD D 1:250 @ A4 Scale:

Designed: Colliers BK 21/09/2023 Drawn: Checked: DE 21/09/2023

22 Sep. 2023 Plot Date: Computer File Ref: 30109-St5F-DP-(A).dwg

DISCLOSURE PLAN

being part of Lot 911 on SP337423







BRISBANE WHITSUNDAYS

CAIRNS

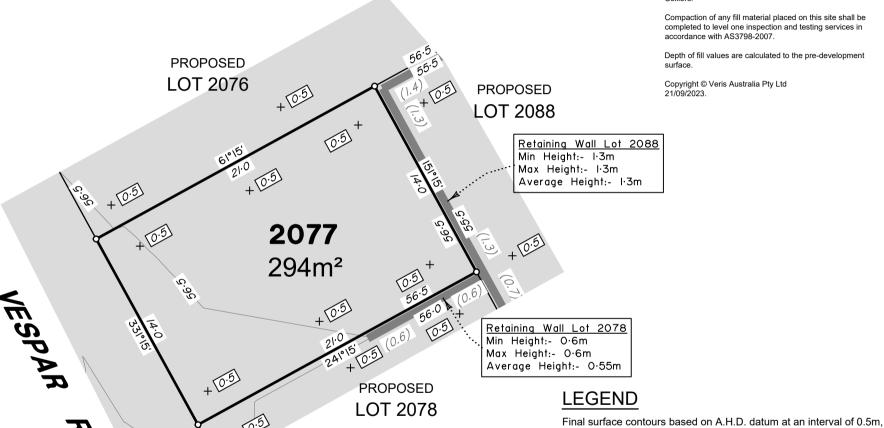
MACKAY (07) 4252 9400 veris.com.au

ACN 615 735 727 Veris Australia Pty Ltd

Drawing No

30109-DP-2076 Α





100 lmm

12.5m

50 mm

ADDITIONAL NOTES:

The LOT dimensions and area shown hereon are subject to final field survey and also to the requirements of Council and any other authority which may have requirements under any relevant legislation

Final surface contours shown hereon have been supplied by

Location of retaining walls are as shown on Engineering design drawings. Their as-constructed location may differ from their design location. Retaining wall heights have been supplied by

Compaction of any fill material placed on this site shall be completed to level one inspection and testing services in accordance with AS3798-2007.

Depth of fill values are calculated to the pre-development

Copyright © Veris Australia Pty Ltd 21/09/2023.

shown as: —— /5·5 —

Bin Pad Location shown as: 🜟

and shown as:

150 mm SCALE BAR

37.5m

Where applicable, areas to be filled are shown as:

Retaining wall and retaining wall height, shown on the lower side

of the wall, have been taken from plans supplied by Colliers

Depth of fill, in metres, shown as:- +0.5

FLAGSTONE PRECINCT 1 STAGE 5F

PEET FLAGSTONE CITY PTY LTD

IMPORTANT NOTES:

(These notes are an integral part of this plan)

This plan has been prepared for PEET FLAGSTONE CITY PTY LTD for the purposes of A Disclosure Plan Under the

Land Sales Act 1984 (as amended). It is not to be used by any other person or corporation or for any other purposes and is subject to the following limitations:

Please refer to the approved Development Application for conditions relating to the LOT and to approved Operational Works drawings for services location and possible easements.

THESE DESIGNS AND DRAWINGS ARE COPYRIGHT
AND ARE NOT TO BE USED OR REPRODUCED
WITHOUT THE WRITTEN PERMISSION OF VERIS

Data Sources

Cadastral Boundaries 30109-I C-Master(DF) FS94 2014 dwg Engineering Design

22-0549 X BASE DESIGN ISTAGE 5Fl.dwg

Final Surface Contours FLAGSTONE - STAGE 5 - DISCLOSURE INFO -

Depth of Fill

FLAGSTONE - STAGE 5 - DISCLOSURE INFO -02 05 2023 - Depth Contours.dwg Retaining Wall

FLAGSTONE - 5 BEW - OPW - DRAFTSET - 27.04.23

Α	Original		21.09.2023	BK	
Issu	Revisions		Date	Drawn	
Lo	cality:	FLAGS	TONE		
Lo	cal Authority:	LOGAN	LOGAN CITY COUNCI		
Но	rizontal Meridian:	MGA Z	one 56		
Vertical Level Datum:		n: AHD D	AHD D		
Sc	ale:	1:250 @	@ A4		
De	sianed:	Colliers			

BK 21/09/2023 Drawn: Checked: DE 21/09/2023 22 Sep, 2023 Plot Date:

Computer File Ref: 30109-St5F-DP-(A).dwg DISCLOSURE PLAN

of Proposed LOT 2077 being part of Lot 911 on SP337423







BRISBANE WHITSUNDAYS

CAIRNS

MACKAY

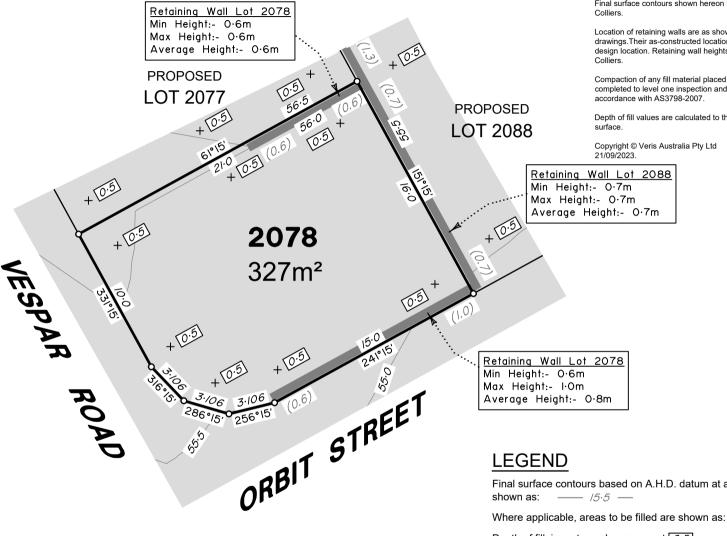
(07) 4252 9400 veris.com.au

Α

ACN 615 735 727 Veris Australia Pty Ltd

Drawing No 30109-DP-2077





100 **|**mm

12.5m

50 mm

ADDITIONAL NOTES:

The LOT dimensions and area shown hereon are subject to final field survey and also to the requirements of Council and any other authority which may have requirements under any relevant legislation

Final surface contours shown hereon have been supplied by

Location of retaining walls are as shown on Engineering design drawings. Their as-constructed location may differ from their design location. Retaining wall heights have been supplied by

Compaction of any fill material placed on this site shall be completed to level one inspection and testing services in

Depth of fill values are calculated to the pre-development

Final surface contours based on A.H.D. datum at an interval of 0.5m,

Depth of fill, in metres, shown as:- +0.5

Retaining wall and retaining wall height, shown on the lower side of the wall, have been taken from plans supplied by Colliers and shown as:

Bin Pad Location shown as:

37.5m 150 mm SCALE BAR

FLAGSTONE PRECINCT 1 STAGE 5F

PEET FLAGSTONE CITY PTY LTD

IMPORTANT NOTES:

(These notes are an integral part of this nlan)

This plan has been prepared for PEET FLAGSTONE CITY PTY LTD for the purposes of A Disclosure Plan Under the

Land Sales Act 1984 (as amended). It is not to be used by any other person or corporation or for any other purposes and is subject to the following limitations:

Please refer to the approved Development Application for conditions relating to the LOT and to approved Operational Works drawings for services location and possible easements.

THESE DESIGNS AND DRAWINGS ARE COPYRIGHT
AND ARE NOT TO BE USED OR REPRODUCED
WITHOUT THE WRITTEN PERMISSION OF VERIS

Data Sources

Cadastral Boundaries 30109-I C-Master(DF) FS94 2014 dwg Engineering Design

22-0549 X BASE DESIGN ISTAGE 5Fl.dwg

Final Surface Contours FLAGSTONE - STAGE 5 - DISCLOSURE INFO -

02 05 2023 - Design Tin.dxl Depth of Fill

FLAGSTONE - STAGE 5 - DISCLOSURE INFO -02 05 2023 - Depth Contours.dwg

Retaining Wall

FLAGSTONE - 5 BEW - OPW - DRAFTSET - 27.04.23

Locality: FLAGSTONE LOGAN CITY COUNCIL Local Authority: Horizontal Meridian: MGA Zone 56

Vertical Level Datum: AHD D 1:250 @ A4 Scale: Designed: Colliers

BK 21/09/2023 Drawn: Checked: DE 21/09/2023 22 Sep. 2023 Plot Date: Computer File Ref: 30109-St5F-DP-(A).dwg

DISCLOSURE PLAN of Proposed LOT 2078 being part of Lot 911 on SP337423







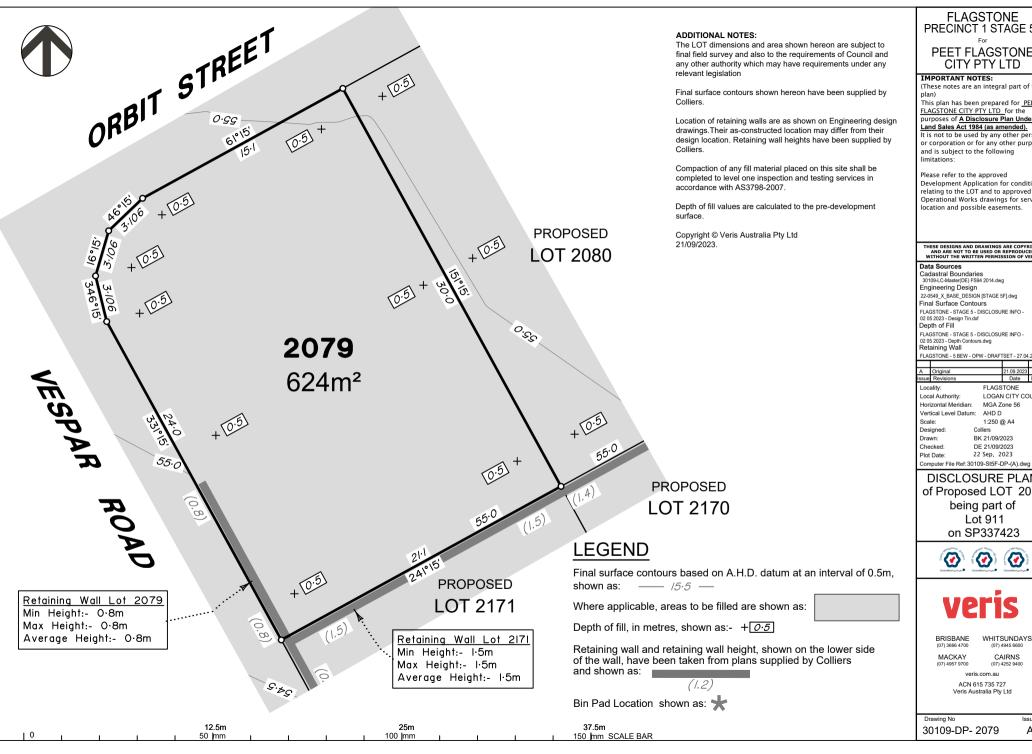
BRISBANE WHITSUNDAYS

MACKAY CAIRNS

(07) 4252 9400 veris.com.au

ACN 615 735 727 Veris Australia Pty Ltd

Drawing No 30109-DP-2078



PEET FLAGSTONE CITY PTY LTD

IMPORTANT NOTES:

(These notes are an integral part of this plan)

This plan has been prepared for PEET FLAGSTONE CITY PTY LTD for the purposes of A Disclosure Plan Under the

Land Sales Act 1984 (as amended). It is not to be used by any other person or corporation or for any other purposes and is subject to the following limitations:

Please refer to the approved Development Application for conditions relating to the LOT and to approved Operational Works drawings for services location and possible easements.

THESE DESIGNS AND DRAWINGS ARE COPYRIGHT
AND ARE NOT TO BE USED OR REPRODUCED
WITHOUT THE WRITTEN PERMISSION OF VERIS

Data Sources

Cadastral Boundaries 30109-I C-Master(DF) FS94 2014 dwg Engineering Design

22-0549 X BASE DESIGN ISTAGE 5Fl.dwg Final Surface Contours

FLAGSTONE - STAGE 5 - DISCLOSURE INFO -02 05 2023 - Design Tin.dxl

FLAGSTONE - STAGE 5 - DISCLOSURE INFO -02 05 2023 - Depth Contours.dwg

Retaining Wall

FLAGSTONE - 5 BEW - OPW - DRAFTSET - 27.04.23

Locality: FLAGSTONE LOGAN CITY COUNCIL Local Authority: Horizontal Meridian: MGA Zone 56 Vertical Level Datum: AHD D 1:250 @ A4 Designed: Colliers BK 21/09/2023 Drawn: Checked: DE 21/09/2023 22 Sep. 2023

> DISCLOSURE PLAN of Proposed LOT 2079 being part of

Lot 911 on SP337423









BRISBANE WHITSUNDAYS

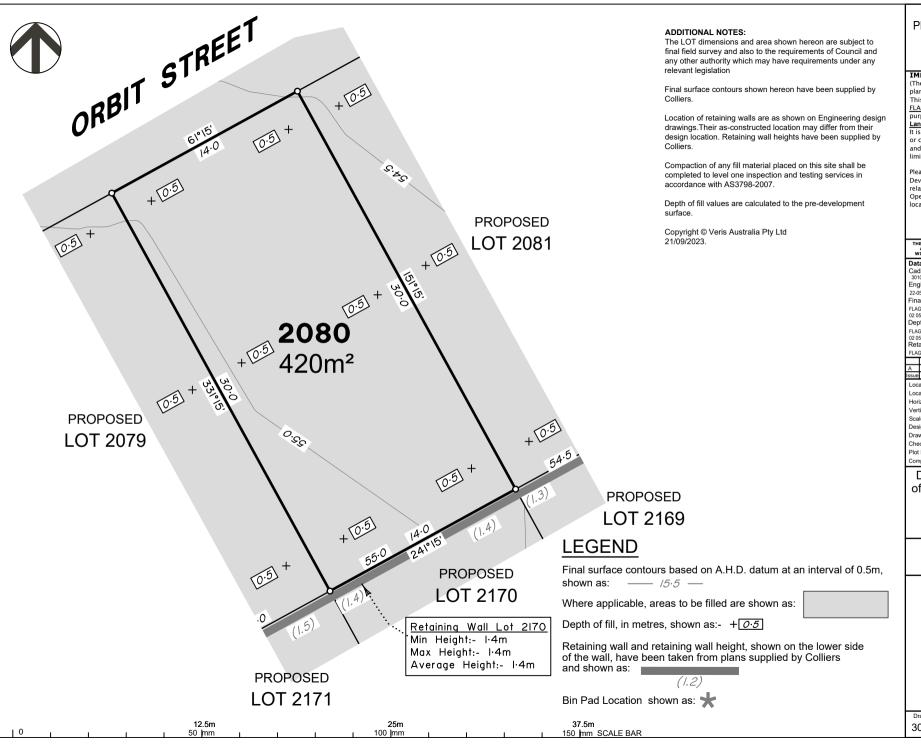
CAIRNS

Α

MACKAY (07) 4252 9400 veris.com.au

ACN 615 735 727 Veris Australia Pty Ltd

Drawing No



PEET FLAGSTONE CITY PTY LTD

IMPORTANT NOTES:

(These notes are an integral part of this plan)

This plan has been prepared for PEET FLAGSTONE CITY PTY LTD for the purposes of A Disclosure Plan Under the Land Sales Act 1984 (as amended).

It is not to be used by any other person or corporation or for any other purposes and is subject to the following limitations:

Please refer to the approved Development Application for conditions relating to the LOT and to approved Operational Works drawings for services location and possible easements.

THESE DESIGNS AND DRAWINGS ARE COPYRIGHT
AND ARE NOT TO BE USED OR REPRODUCED
WITHOUT THE WRITTEN PERMISSION OF VERIS

Data Sources

Cadastral Boundaries 30109-I C-Master(DF) FS94 2014 dwg Engineering Design

22-0549 X BASE DESIGN ISTAGE 5Fl.dwg Final Surface Contours

FLAGSTONE - STAGE 5 - DISCLOSURE INFO -Depth of Fill

FLAGSTONE - STAGE 5 - DISCLOSURE INFO -02 05 2023 - Depth Contours.dwg

Retaining Wall

FLAGSTONE - 5 BEW - OPW - DRAFTSET - 27.04.23

Α	Original		21.09.2023	В	
Issue	Revisions		Date	Dra	
Loc	ality:	FLAGS	TONE		
Loc	al Authority:	LOGAN	LOGAN CITY COUN		
Hor	izontal Meridian:	MGA Z	MGA Zone 56		
Ver	tical Level Datur	n: AHD D	AHD D		
Sca	ale:	1:250 (D A4		
Des	signed:	Colliers			
Dra	Drawn: Bl		2023		
Che	ecked:	DE 21/09/2	2023		
Plo	t Date:	22 Sep, 2	023		
Cor	nputer File Ref: 30	0109-St5F-E	P-(A).dwg	3	

DISCLOSURE PLAN of Proposed LOT 2080 being part of Lot 911 on SP337423









BRISBANE

WHITSUNDAYS

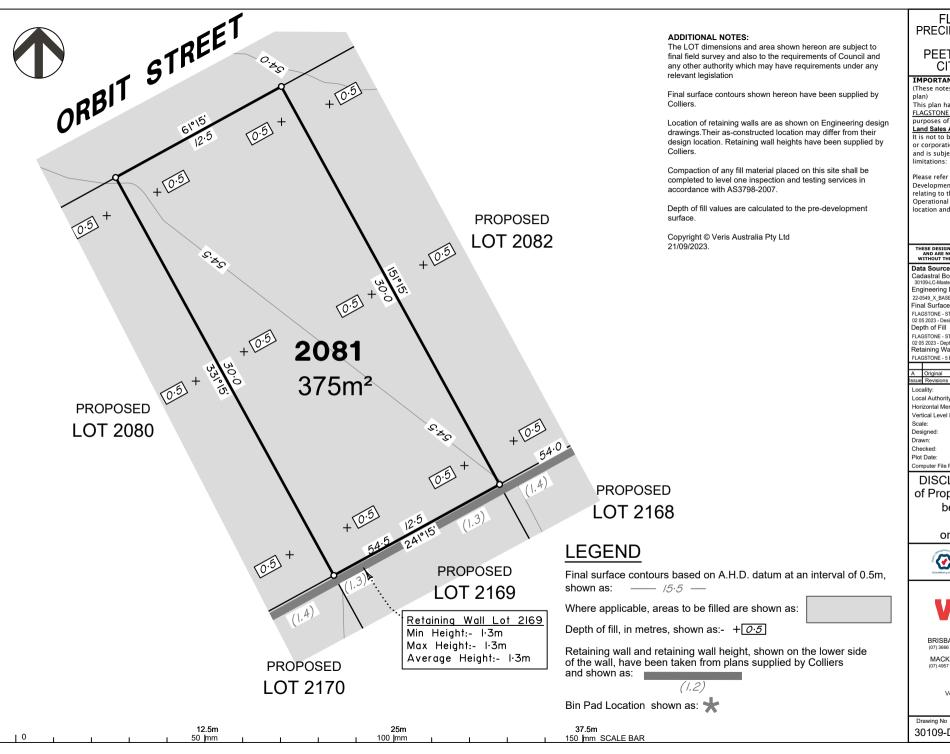
MACKAY

CAIRNS (07) 4252 9400 veris.com.au

Α

ACN 615 735 727 Veris Australia Pty Ltd

Drawing No



PEET FLAGSTONE CITY PTY LTD

IMPORTANT NOTES:

(These notes are an integral part of this nlan)

This plan has been prepared for PEET FLAGSTONE CITY PTY LTD for the purposes of A Disclosure Plan Under the

Land Sales Act 1984 (as amended). It is not to be used by any other person or corporation or for any other purposes and is subject to the following limitations:

Please refer to the approved Development Application for conditions relating to the LOT and to approved Operational Works drawings for services location and possible easements.

THESE DESIGNS AND DRAWINGS ARE COPYRIGHT
AND ARE NOT TO BE USED OR REPRODUCED
WITHOUT THE WRITTEN PERMISSION OF VERIS

Data Sources

Cadastral Boundaries 30109-I C-Master(DF) FS94 2014 dwg Engineering Design

22-0549 X BASE DESIGN ISTAGE 5Fl.dwg

Final Surface Contours FLAGSTONE - STAGE 5 - DISCLOSURE INFO -

FLAGSTONE - STAGE 5 - DISCLOSURE INFO -02 05 2023 - Depth Contours.dwg

Retaining Wall

FLAGSTONE - 5 BEW - OPW - DRAFTSET - 27.04.23

- [Α	Original		21.09.2023	В	
ls	ssue	Revisions		Date	Ď	
Γ	Loca	ality:	FLAGS	TONE		
	Loca	al Authority:	LOGAN	N CITY CC	UN	
	Horizontal Meridian:		MGA Z	MGA Zone 56		
	Vert	ical Level Datur	n: AHD D			
	Sca	le:	1:250 (@ A4		
	Des	igned:	Colliers			
	Drav	vn:	BK 21/09/2	2023		
	Che	cked:	DE 21/09/2	2023		
	Plot	Date:	22 Sep, 2	023		
	Com	puter File Ref: 30	0109-St5F-E	OP-(A).dwg	g	

DISCLOSURE PLAN of Proposed LOT 2081 being part of Lot 911 on SP337423







Α



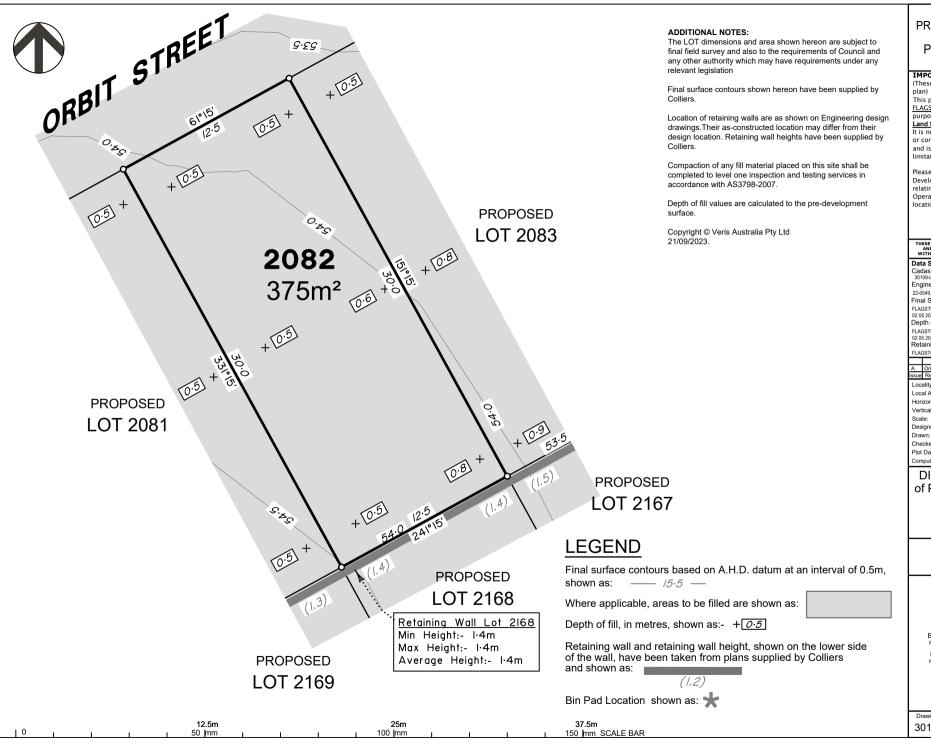
BRISBANE WHITSUNDAYS

MACKAY CAIRNS

(07) 4252 9400 veris.com.au

ACN 615 735 727 Veris Australia Pty Ltd

Drawing No



PEET FLAGSTONE CITY PTY LTD

IMPORTANT NOTES:

(These notes are an integral part of this nlan)

This plan has been prepared for PEET FLAGSTONE CITY PTY LTD for the purposes of A Disclosure Plan Under the Land Sales Act 1984 (as amended).

It is not to be used by any other person or corporation or for any other purposes and is subject to the following limitations:

Please refer to the approved Development Application for conditions relating to the LOT and to approved Operational Works drawings for services location and possible easements.

THESE DESIGNS AND DRAWINGS ARE COPYRIGHT
AND ARE NOT TO BE USED OR REPRODUCED
WITHOUT THE WRITTEN PERMISSION OF VERIS

Data Sources

Cadastral Boundaries 30109-I C-Master(DF) FS94 2014 dwg Engineering Design 22-0549 X BASE DESIGN ISTAGE 5FI.dwg

Final Surface Contours FLAGSTONE - STAGE 5 - DISCLOSURE INFO -

02 05 2023 - Design Tin.dxl Depth of Fill

FLAGSTONE - STAGE 5 - DISCLOSURE INFO -02 05 2023 - Depth Contours.dwg Retaining Wall

FLAGSTONE - 5 BEW - OPW - DRAFTSET - 27.04.23

Locality: FLAGSTONE LOGAN CITY COUNCIL Local Authority: Horizontal Meridian: MGA Zone 56

> Vertical Level Datum: AHD D 1:250 @ A4 Designed: Colliers

BK 21/09/2023 Checked: DE 21/09/2023 22 Sep. 2023 Plot Date:

Computer File Ref: 30109-St5F-DP-(A).dwg

DISCLOSURE PLAN of Proposed LOT 2082 being part of Lot 911 on SP337423







BRISBANE WHITSUNDAYS

CAIRNS

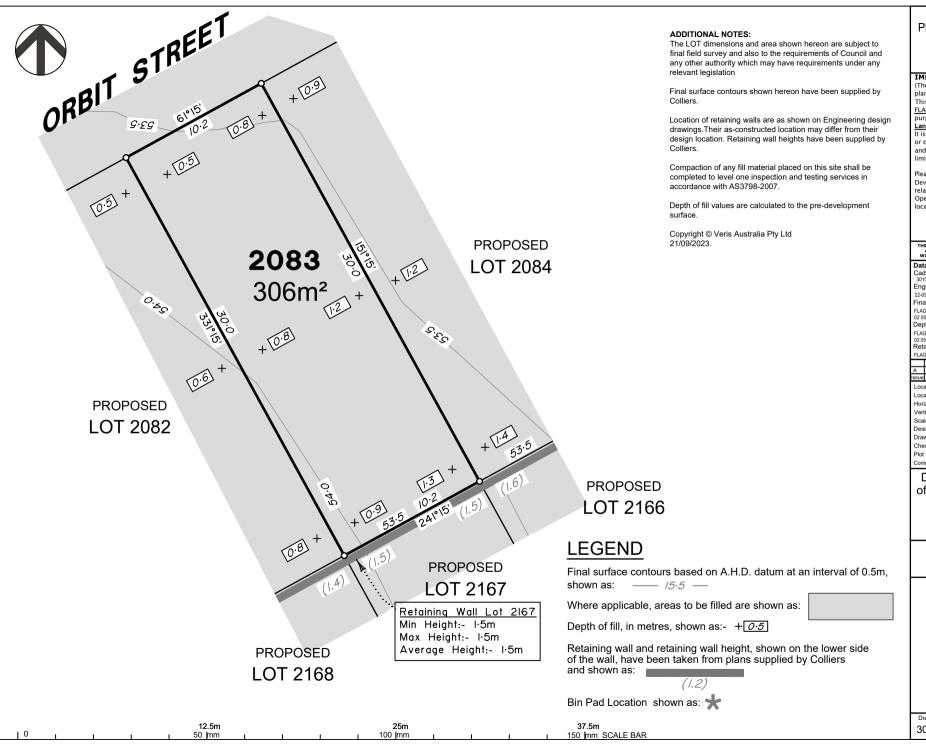
MACKAY

(07) 4252 9400 veris.com.au

Α

ACN 615 735 727 Veris Australia Pty Ltd

Drawing No



PEET FLAGSTONE CITY PTY LTD

IMPORTANT NOTES:

(These notes are an integral part of this plan)

This plan has been prepared for PEET FLAGSTONE CITY PTY LTD for the purposes of A Disclosure Plan Under the Land Sales Act 1984 (as amended).

It is not to be used by any other person or corporation or for any other purposes and is subject to the following limitations:

Please refer to the approved Development Application for conditions relating to the LOT and to approved Operational Works drawings for services location and possible easements.

THESE DESIGNS AND DRAWINGS ARE COPYRIGHT
AND ARE NOT TO BE USED OR REPRODUCED
WITHOUT THE WRITTEN PERMISSION OF VERIS

Data Sources

Cadastral Boundaries 30109-I C-Master(DF) FS94 2014 dwg Engineering Design 22-0549 X BASE DESIGN ISTAGE 5Fl.dwg

Final Surface Contours

FLAGSTONE - STAGE 5 - DISCLOSURE INFO -Depth of Fill

FLAGSTONE - STAGE 5 - DISCLOSURE INFO -02 05 2023 - Depth Contours.dwg Retaining Wall

FLAGSTONE - 5 BEW - OPW - DRAFTSET - 27.04.23

Α	Original		21.09.2023	В
Issue	Revisions		Date	Dra
Loc	ality:	FLAGS	TONE	
Loc	al Authority:	LOGAN	N CITY CC	UN
Hori	izontal Meridian:	MGA Z	one 56	
Verl	tical Level Datur	n: AHD D		
Sca	le:	1:250 (@ A4	
Des	igned:	Colliers		
Drav	wn:	BK 21/09/2	2023	
Che	cked:	DE 21/09/2	2023	
Plot	Date:	22 Sep, 2	023	
Con	puter File Ref: 30)109-St5F-[OP-(A).dwg	3

DISCLOSURE PLAN of Proposed LOT 2083 being part of Lot 911









BRISBANE

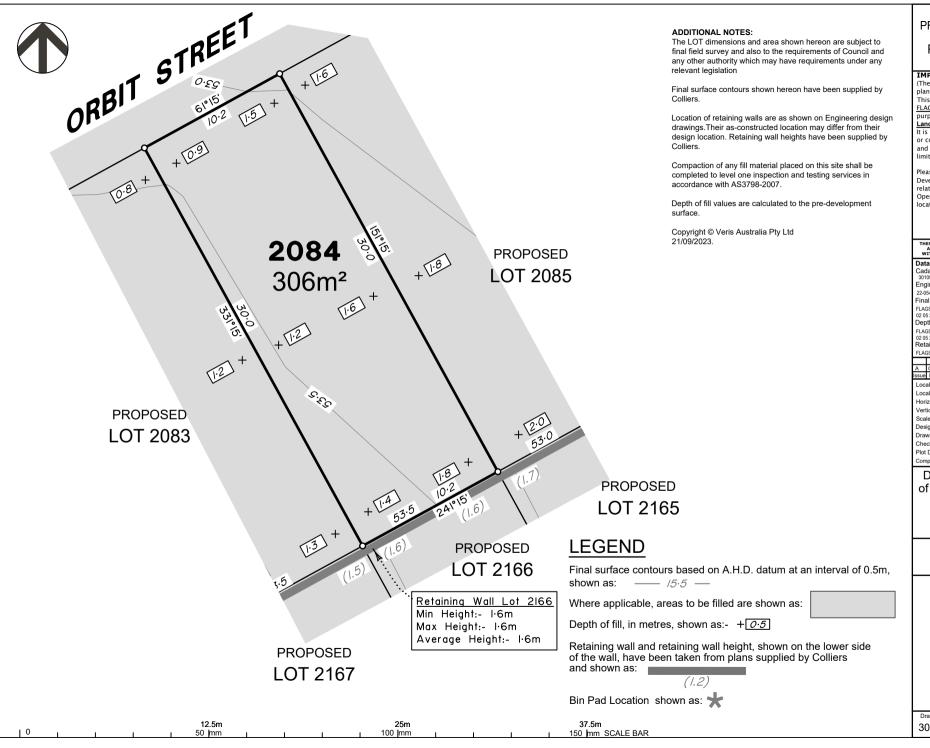
WHITSUNDAYS CAIRNS

MACKAY

(07) 4252 9400 veris.com.au

ACN 615 735 727 Veris Australia Pty Ltd

Drawing No 30109-DP-2083



PEET FLAGSTONE CITY PTY LTD

IMPORTANT NOTES:

(These notes are an integral part of this nlan)

This plan has been prepared for PEET FLAGSTONE CITY PTY LTD for the purposes of A Disclosure Plan Under the Land Sales Act 1984 (as amended).

It is not to be used by any other person or corporation or for any other purposes and is subject to the following limitations:

Please refer to the approved Development Application for conditions relating to the LOT and to approved Operational Works drawings for services location and possible easements.

THESE DESIGNS AND DRAWINGS ARE COPYRIGHT
AND ARE NOT TO BE USED OR REPRODUCED
WITHOUT THE WRITTEN PERMISSION OF VERIS

Data Sources

Cadastral Boundaries 30109-I C-Master(DF) FS94 2014 dwg Engineering Design

22-0549 X BASE DESIGN ISTAGE 5FI.dwg Final Surface Contours

FLAGSTONE - STAGE 5 - DISCLOSURE INFO -02 05 2023 - Design Tin.dxl Depth of Fill

FLAGSTONE - STAGE 5 - DISCLOSURE INFO -02 05 2023 - Depth Contours.dwg Retaining Wall

FLAGSTONE - 5 BEW - OPW - DRAFTSET - 27.04.23

Locality: FLAGSTONE LOGAN CITY COUNCIL Local Authority: Horizontal Meridian: MGA Zone 56

Vertical Level Datum: AHD D 1:250 @ A4 Designed: Colliers

BK 21/09/2023 Drawn: Checked: DE 21/09/2023 22 Sep. 2023 Plot Date:

Computer File Ref: 30109-St5F-DP-(A).dwg DISCLOSURE PLAN

of Proposed LOT 2084 being part of Lot 911 on SP337423









BRISBANE WHITSUNDAYS MACKAY

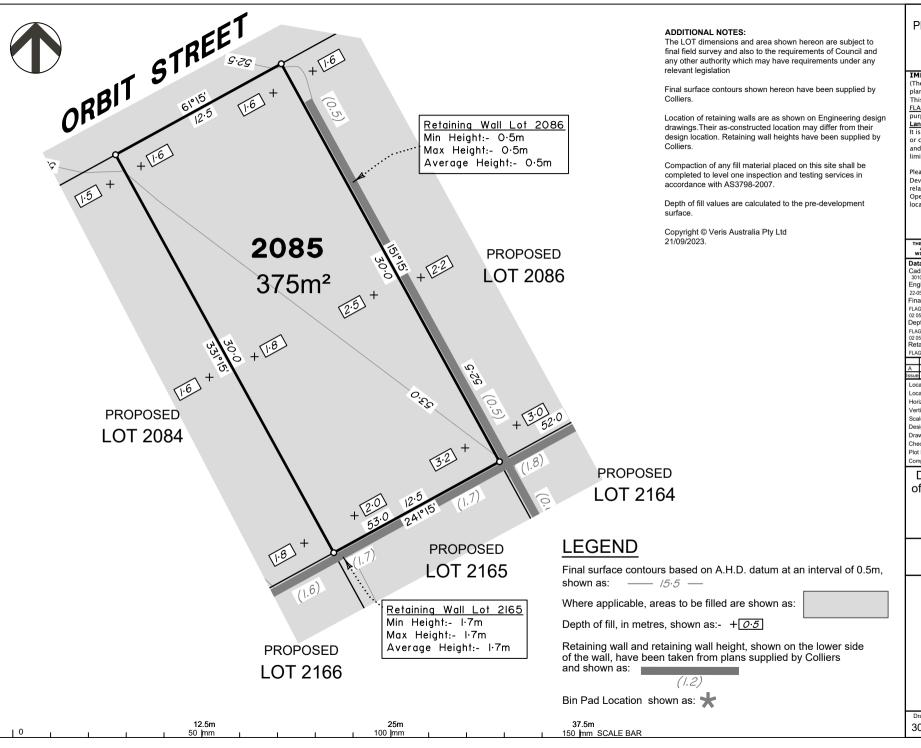
CAIRNS

Α

(07) 4252 9400 veris.com.au

ACN 615 735 727 Veris Australia Pty Ltd

Drawing No



PEET FLAGSTONE CITY PTY LTD

IMPORTANT NOTES:

(These notes are an integral part of this nlan)

This plan has been prepared for PEET FLAGSTONE CITY PTY LTD for the purposes of A Disclosure Plan Under the

Land Sales Act 1984 (as amended). It is not to be used by any other person or corporation or for any other purposes and is subject to the following limitations:

Please refer to the approved Development Application for conditions relating to the LOT and to approved Operational Works drawings for services location and possible easements.

THESE DESIGNS AND DRAWINGS ARE COPYRIGHT
AND ARE NOT TO BE USED OR REPRODUCED
WITHOUT THE WRITTEN PERMISSION OF VERIS

Data Sources

Cadastral Boundaries 30109-I C-Master(DF) FS94 2014 dwg Engineering Design

22-0549 X BASE DESIGN ISTAGE 5Fl.dwg Final Surface Contours

FLAGSTONE - STAGE 5 - DISCLOSURE INFO -

Depth of Fill FLAGSTONE - STAGE 5 - DISCLOSURE INFO -

02 05 2023 - Depth Contours.dwg Retaining Wall

FLAGSTONE - 5 BEW - OPW - DRAFTSET - 27.04.23

Α	Original		21.09.2023	BK
Issue	Revisions		Date	Drawn
Locality:		FLAGS	TONE	
Local Authority:		LOGAN CITY COUNCIL		
Horizontal Meridian:		MGA Z	one 56	

Vertical Level Datum: AHD D 1:250 @ A4 Designed:

BK 21/09/2023 Drawn: Checked: DE 21/09/2023 22 Sep. 2023 Plot Date:

Computer File Ref: 30109-St5F-DP-(A).dwg

DISCLOSURE PLAN of Proposed LOT 2085 being part of Lot 911 on SP337423







BRISBANE WHITSUNDAYS CAIRNS

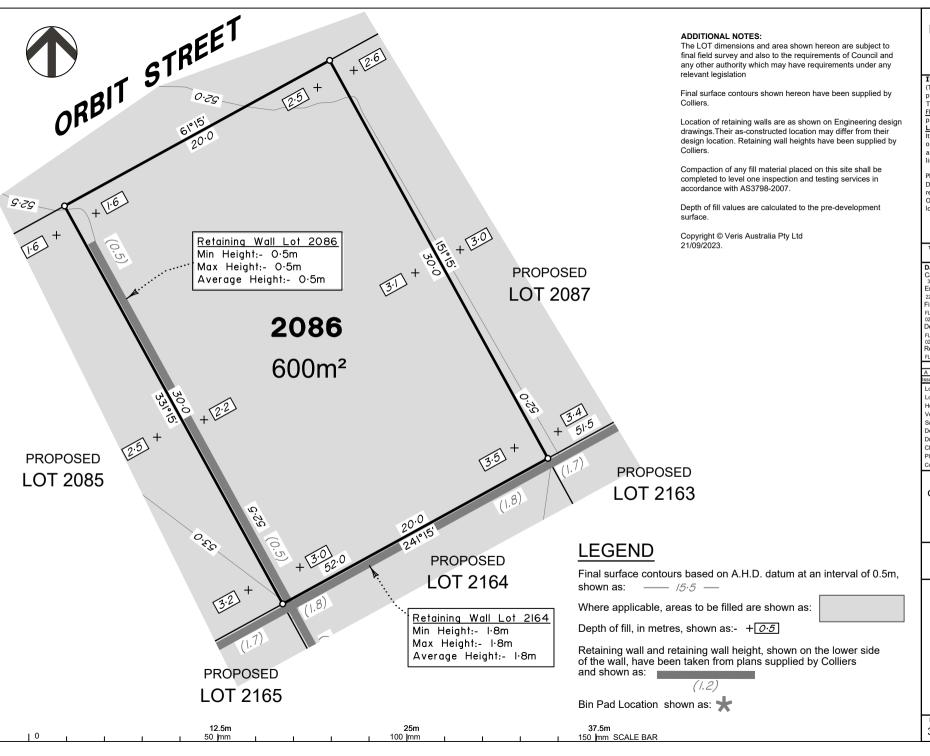
MACKAY

(07) 4252 9400 veris.com.au

Α

ACN 615 735 727 Veris Australia Pty Ltd

Drawing No 30109-DP-2085



PEET FLAGSTONE CITY PTY LTD

IMPORTANT NOTES:

(These notes are an integral part of this plan)

This plan has been prepared for PEET FLAGSTONE CITY PTY LTD for the purposes of A Disclosure Plan Under the

Land Sales Act 1984 (as amended). It is not to be used by any other person or corporation or for any other purposes and is subject to the following limitations:

Please refer to the approved Development Application for conditions relating to the LOT and to approved Operational Works drawings for services location and possible easements.

THESE DESIGNS AND DRAWINGS ARE COPYRIGHT
AND ARE NOT TO BE USED OR REPRODUCED
WITHOUT THE WRITTEN PERMISSION OF VERIS

Data Sources

Cadastral Boundaries 30109-I C-Master(DF) FS94 2014 dwg Engineering Design

22-0549 X BASE DESIGN ISTAGE 5Fl.dwg Final Surface Contours

FLAGSTONE - STAGE 5 - DISCLOSURE INFO -Depth of Fill

FLAGSTONE - STAGE 5 - DISCLOSURE INFO -02 05 2023 - Depth Contours.dwg

Retaining Wall

FLAGSTONE - 5 BEW - OPW - DRAFTSET - 27.04.23

Α	Original		21.09.2023	BK
Issu	e Revisions		Date	Drawn
Lo	cality:	FLAGS	STONE	
Lo	cal Authority:	LOGA	N CITY CC	UNCI
Ho	rizontal Meridian	: MGA Z	one 56	
Ve	rtical Level Datur	n: AHD D)	
Sc	ale:	1:250 (@ A4	
De	signed:	Colliers		
Dr	awn:	BK 21/09/2	2023	
01				

DE 21/09/2023 Checked Plot Date: 22 Sep. 2023 Computer File Ref: 30109-St5F-DP-(A).dwg

DISCLOSURE PLAN of Proposed LOT 2086 being part of Lot 911





on SP337423





BRISBANE WHITSUNDAYS

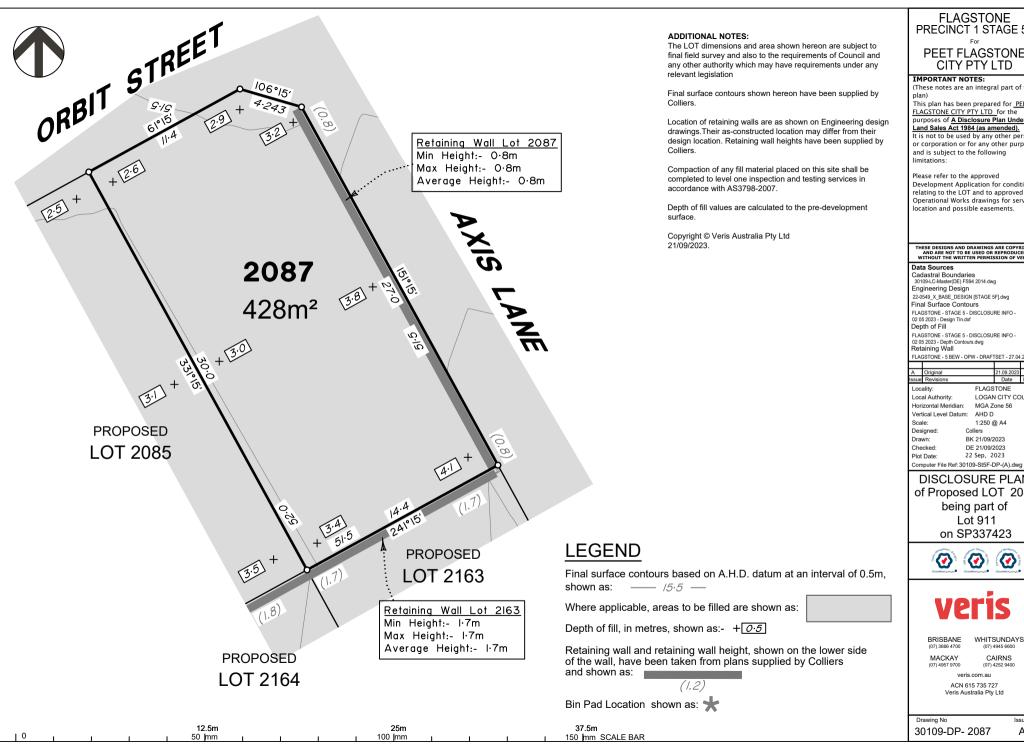
CAIRNS

(07) 4252 9400

MACKAY

veris.com.au ACN 615 735 727 Veris Australia Pty Ltd

Drawing No 30109-DP-2086



PEET FLAGSTONE CITY PTY LTD

IMPORTANT NOTES:

(These notes are an integral part of this nlan)

This plan has been prepared for PEET FLAGSTONE CITY PTY LTD for the purposes of A Disclosure Plan Under the Land Sales Act 1984 (as amended).

It is not to be used by any other person or corporation or for any other purposes and is subject to the following limitations:

Please refer to the approved Development Application for conditions relating to the LOT and to approved Operational Works drawings for services location and possible easements.

THESE DESIGNS AND DRAWINGS ARE COPYRIGHT
AND ARE NOT TO BE USED OR REPRODUCED
WITHOUT THE WRITTEN PERMISSION OF VERIS

Data Sources

Cadastral Boundaries 30109-I C-Master(DF) FS94 2014 dwg Engineering Design

22-0549 X BASE DESIGN ISTAGE 5Fl.dwg Final Surface Contours

FLAGSTONE - STAGE 5 - DISCLOSURE INFO -Depth of Fill

FLAGSTONE - STAGE 5 - DISCLOSURE INFO -02 05 2023 - Depth Contours.dwg Retaining Wall

FLAGSTONE - 5 BEW - OPW - DRAFTSET - 27.04.23

	l			
Α	Original		21.09.2023	BK
Issue	Revisions		Date	Drav
Loc	ality:	FLAGS	TONE	
Loc	al Authority:	LOGAN	N CITY CC	UNC
Hor	izontal Meridian:	MGA Z	one 56	
Ver	tical Level Datur	n: AHD D		
Sca	le:	1:250 (@ A4	
Des	igned:	Colliers		
Dra	wn:	BK 21/09/2	2023	
Che	cked:	DE 21/09/2	2023	
Plot	Date:	22 Sep. 2	023	

DISCLOSURE PLAN of Proposed LOT 2087 being part of Lot 911

on SP337423







BRISBANE

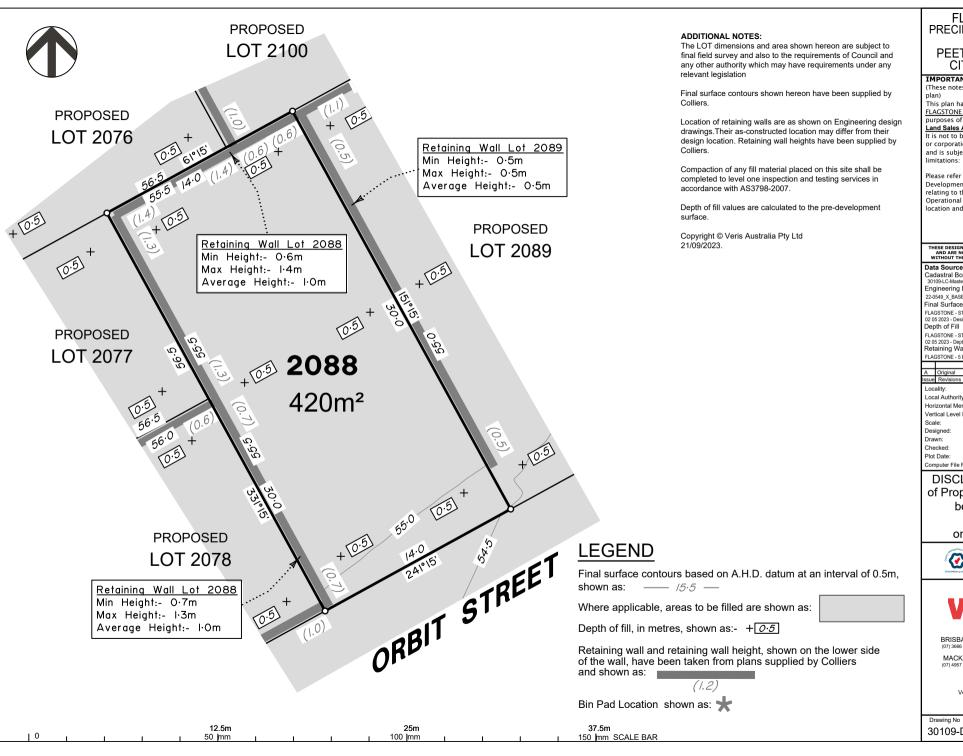
WHITSUNDAYS CAIRNS

(07) 4252 9400

MACKAY

veris.com.au ACN 615 735 727 Veris Australia Pty Ltd

Drawing No 30109-DP-2087



PEET FLAGSTONE CITY PTY LTD

IMPORTANT NOTES:

(These notes are an integral part of this nlan)

This plan has been prepared for PEET FLAGSTONE CITY PTY LTD for the purposes of A Disclosure Plan Under the Land Sales Act 1984 (as amended).

It is not to be used by any other person or corporation or for any other purposes and is subject to the following limitations:

Please refer to the approved Development Application for conditions relating to the LOT and to approved Operational Works drawings for services location and possible easements.

THESE DESIGNS AND DRAWINGS ARE COPYRIGHT AND ARE NOT TO BE USED OR REPRODUCED WITHOUT THE WRITTEN PERMISSION OF VERIS

Data Sources

Cadastral Boundaries 30109-I C-Master(DF) FS94 2014 dwg Engineering Design

22-0549 X BASE DESIGN ISTAGE 5Fl.dwg Final Surface Contours

FLAGSTONE - STAGE 5 - DISCLOSURE INFO -

FLAGSTONE - STAGE 5 - DISCLOSURE INFO -02 05 2023 - Depth Contours.dwg

Retaining Wall

FLAGSTONE - 5 BEW - OPW - DRAFTSET - 27.04.23

Α	Original			21.09.2023	В	
Issue	Revisions			Date	Dra	
Loc	ality:		FLAGS	TONE		
Loc	al Authority:		LOGAN CITY COUN			
Hori	Horizontal Meridian:			MGA Zone 56		
Verl	tical Level Datu	m:	AHD D			
Sca	le:		1:250 (@ A4		
Des	igned:	Co	lliers			
Drav	wn:	BŁ	(21/09/2	2023		
Che	cked:	DE	21/09/2	2023		
Plot	Date:	22	Sep, 2	023		
Con	nputer File Ref: 3	010	9-St5F-[OP-(A).dwg	9	

DISCLOSURE PLAN of Proposed LOT 2088 being part of Lot 911 on SP337423







Α



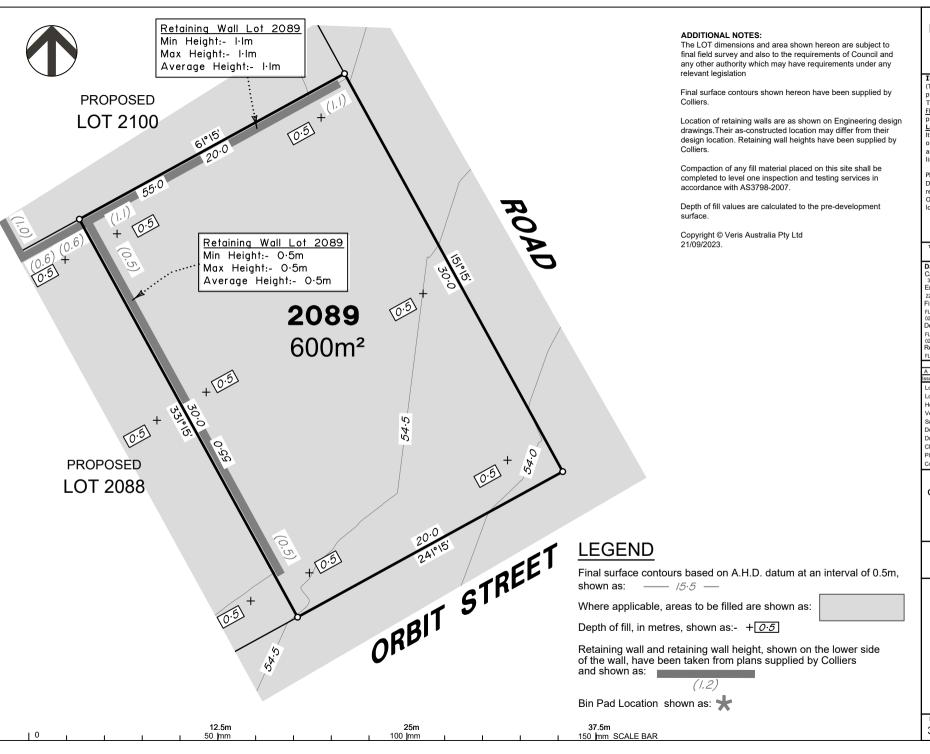
BRISBANE

WHITSUNDAYS CAIRNS

MACKAY (07) 4252 9400 veris.com.au

ACN 615 735 727 Veris Australia Pty Ltd

Drawing No 30109-DP-2088



PEET FLAGSTONE CITY PTY LTD

IMPORTANT NOTES:

(These notes are an integral part of this nlan)

This plan has been prepared for PEET FLAGSTONE CITY PTY LTD for the purposes of A Disclosure Plan Under the Land Sales Act 1984 (as amended).

It is not to be used by any other person or corporation or for any other purposes and is subject to the following limitations:

Please refer to the approved Development Application for conditions relating to the LOT and to approved Operational Works drawings for services location and possible easements.

THESE DESIGNS AND DRAWINGS ARE COPYRIGHT
AND ARE NOT TO BE USED OR REPRODUCED
WITHOUT THE WRITTEN PERMISSION OF VERIS

Data Sources

Cadastral Boundaries 30109-I C-Master(DF) FS94 2014 dwg Engineering Design

22-0549 X BASE DESIGN ISTAGE 5Fl.dwg

Final Surface Contours FLAGSTONE - STAGE 5 - DISCLOSURE INFO -

Depth of Fill FLAGSTONE - STAGE 5 - DISCLOSURE INFO -

02 05 2023 - Depth Contours.dwg Retaining Wall

FLAGSTONE - 5 BEW - OPW - DRAFTSET - 27.04.23

Α	Original		21.09.2023	BK
Issue	Revisions		Date	Drawn
Locality:		FLAGS	TONE	
Local Authority:		LOGAN	N CITY CC	UNCIL

Horizontal Meridian MGA Zone 56 Vertical Level Datum: AHD D 1:250 @ A4 Scale:

Designed: Colliers Drawn: BK 21/09/2023

Checked: DE 21/09/2023 22 Sep. 2023 Plot Date: Computer File Ref: 30109-St5F-DP-(A).dwg

DISCLOSURE PLAN of Proposed LOT 2089 being part of Lot 911 on SP337423







Α



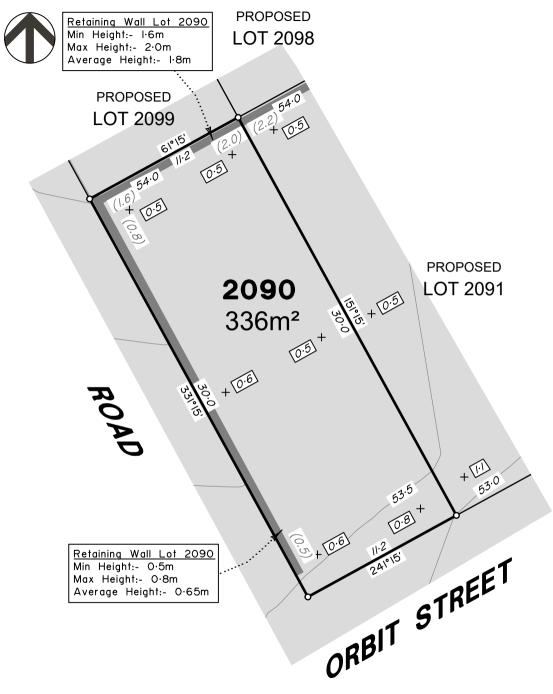
BRISBANE WHITSUNDAYS

MACKAY CAIRNS

(07) 4252 9400 veris.com.au

ACN 615 735 727 Veris Australia Pty Ltd

Drawing No



12.5m

50 mm

ADDITIONAL NOTES:

The LOT dimensions and area shown hereon are subject to final field survey and also to the requirements of Council and any other authority which may have requirements under any relevant legislation

Final surface contours shown hereon have been supplied by

Location of retaining walls are as shown on Engineering design drawings. Their as-constructed location may differ from their design location. Retaining wall heights have been supplied by

Compaction of any fill material placed on this site shall be completed to level one inspection and testing services in accordance with AS3798-2007.

Depth of fill values are calculated to the pre-development

Copyright © Veris Australia Pty Ltd 21/09/2023.

LEGEND

Final surface contours based on A.H.D. datum at an interval of 0.5m, shown as: —— /5·5 —

Where applicable, areas to be filled are shown as:

Depth of fill, in metres, shown as:- $+ \boxed{0.5}$

Retaining wall and retaining wall height, shown on the lower side of the wall, have been taken from plans supplied by Colliers and shown as:

Bin Pad Location shown as: *

37.5m 150 mm SCALE BAR

FLAGSTONE PRECINCT 1 STAGE 5F

PEET FLAGSTONE CITY PTY LTD

IMPORTANT NOTES:

(These notes are an integral part of this nlan)

This plan has been prepared for PEET FLAGSTONE CITY PTY LTD for the purposes of A Disclosure Plan Under the

Land Sales Act 1984 (as amended). It is not to be used by any other person or corporation or for any other purposes and is subject to the following limitations:

Please refer to the approved Development Application for conditions relating to the LOT and to approved Operational Works drawings for services location and possible easements.

THESE DESIGNS AND DRAWINGS ARE COPYRIGHT
AND ARE NOT TO BE USED OR REPRODUCED
WITHOUT THE WRITTEN PERMISSION OF VERIS

Data Sources

Cadastral Boundaries 30109-I C-Master(DF) FS94 2014 dwg Engineering Design

22-0549 X BASE DESIGN ISTAGE 5Fl.dwg Final Surface Contours

FLAGSTONE - STAGE 5 - DISCLOSURE INFO -Depth of Fill

FLAGSTONE - STAGE 5 - DISCLOSURE INFO -02 05 2023 - Depth Contours.dwg

Retaining Wall

FLAGSTONE - 5 BEW - OPW - DRAFTSET - 27.04.23

Α	Original			21.09.2023	BK
Issue	Revisions			Date	Drav
Loc	ality:	FLA	GS	TONE	
Loc	al Authority:	LOC	1A6	N CITY CC	UNC
Hor	izontal Meridian	: MG	ΑZ	one 56	
Ver	tical Level Datur	n: AHI	D O		
Sca	le:	1:25	0 (@ A4	
Des	igned:	Colliers			
Dra	wn:	BK 21/0	9/2	2023	
Che	cked:	DE 21/0)9/2	2023	
Plot	Date:	22 Sep.	. 2	023	

Computer File Ref: 30109-St5F-DP-(A).dwa

DISCLOSURE PLAN of Proposed LOT 2090 being part of Lot 911 on SP337423









BRISBANE WHITSUNDAYS

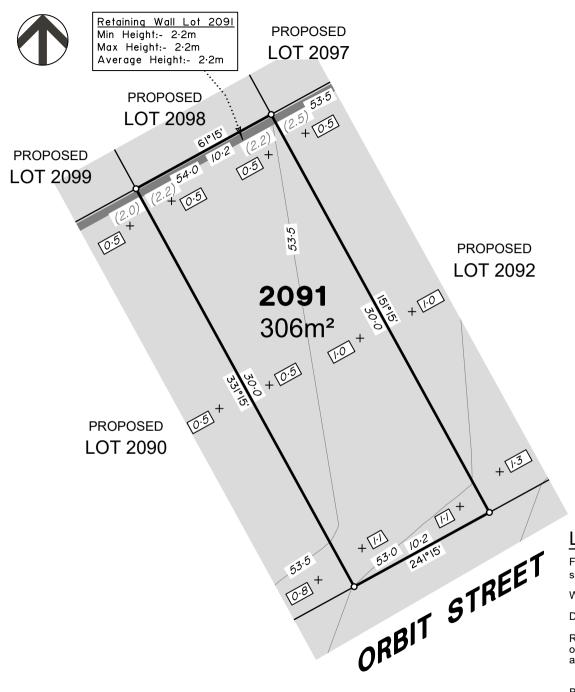
MACKAY CAIRNS

(07) 4252 9400 veris.com.au

ACN 615 735 727 Veris Australia Pty Ltd

Drawing No

30109-DP-2090 Α



100 mm

12.5m

50 mm

ADDITIONAL NOTES:

final field survey and also to the requirements of Council and any other authority which may have requirements under any relevant legislation

drawings. Their as-constructed location may differ from their design location. Retaining wall heights have been supplied by

Compaction of any fill material placed on this site shall be completed to level one inspection and testing services in accordance with AS3798-2007.

21/09/2023.

The LOT dimensions and area shown hereon are subject to

Final surface contours shown hereon have been supplied by

Location of retaining walls are as shown on Engineering design

Depth of fill values are calculated to the pre-development

Copyright © Veris Australia Pty Ltd

LEGEND

Final surface contours based on A.H.D. datum at an interval of 0.5m, shown as: —— /5·5 —

Where applicable, areas to be filled are shown as:

Depth of fill, in metres, shown as:- $+ \boxed{0.5}$

Retaining wall and retaining wall height, shown on the lower side of the wall, have been taken from plans supplied by Colliers and shown as:

Bin Pad Location shown as: *

37.5m 150 mm SCALE BAR

FLAGSTONE PRECINCT 1 STAGE 5F

PEET FLAGSTONE CITY PTY LTD

IMPORTANT NOTES:

(These notes are an integral part of this nlan)

This plan has been prepared for PEET FLAGSTONE CITY PTY LTD for the purposes of A Disclosure Plan Under the

Land Sales Act 1984 (as amended). It is not to be used by any other person or corporation or for any other purposes and is subject to the following limitations:

Please refer to the approved Development Application for conditions relating to the LOT and to approved Operational Works drawings for services location and possible easements.

THESE DESIGNS AND DRAWINGS ARE COPYRIGHT
AND ARE NOT TO BE USED OR REPRODUCED
WITHOUT THE WRITTEN PERMISSION OF VERIS

Data Sources

Cadastral Boundaries 30109-I C-Master(DF) FS94 2014 dwg Engineering Design

22-0549 X BASE DESIGN ISTAGE 5Fl.dwg

Final Surface Contours FLAGSTONE - STAGE 5 - DISCLOSURE INFO -

02 05 2023 - Design Tin.dxl Depth of Fill FLAGSTONE - STAGE 5 - DISCLOSURE INFO -

02 05 2023 - Depth Contours.dwg

Retaining Wall FLAGSTONE - 5 BEW - OPW - DRAFTSET - 27.04.23

Locality: FLAGSTONE LOGAN CITY COUNCIL Local Authority: Horizontal Meridian: MGA Zone 56 Vertical Level Datum: AHD D

1:250 @ A4 Designed: Colliers

BK 21/09/2023 Drawn: Checked: DE 21/09/2023 22 Sep. 2023 Plot Date: Computer File Ref: 30109-St5F-DP-(A).dwg

DISCLOSURE PLAN of Proposed LOT 2091 being part of Lot 911 on SP337423









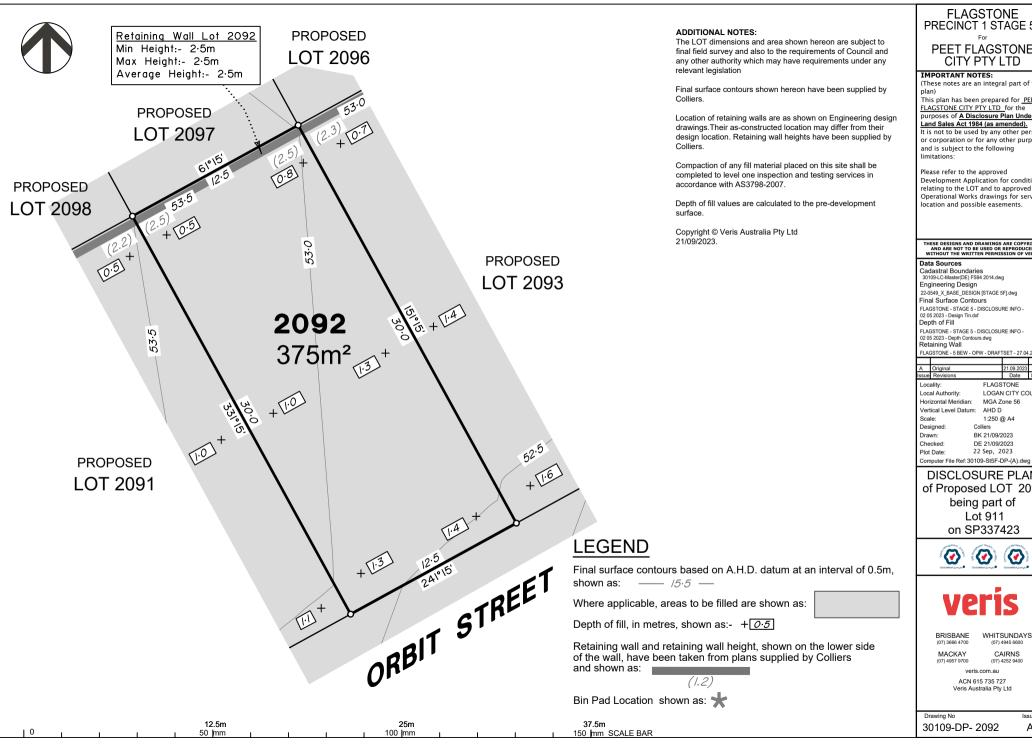
BRISBANE WHITSUNDAYS

MACKAY CAIRNS (07) 4252 9400

> veris.com.au ACN 615 735 727

Veris Australia Pty Ltd

Drawing No 30109-DP-2091



PEET FLAGSTONE CITY PTY LTD

IMPORTANT NOTES:

(These notes are an integral part of this nlan)

This plan has been prepared for PEET FLAGSTONE CITY PTY LTD for the purposes of A Disclosure Plan Under the Land Sales Act 1984 (as amended).

It is not to be used by any other person or corporation or for any other purposes and is subject to the following limitations:

Please refer to the approved Development Application for conditions relating to the LOT and to approved Operational Works drawings for services location and possible easements.

THESE DESIGNS AND DRAWINGS ARE COPYRIGHT
AND ARE NOT TO BE USED OR REPRODUCED
WITHOUT THE WRITTEN PERMISSION OF VERIS

Data Sources

Cadastral Boundaries 30109-I C-Master(DF) FS94 2014 dwg Engineering Design 22-0549 X BASE DESIGN ISTAGE 5Fl.dwg

Final Surface Contours

FLAGSTONE - STAGE 5 - DISCLOSURE INFO -Depth of Fill

FLAGSTONE - STAGE 5 - DISCLOSURE INFO -02 05 2023 - Depth Contours.dwg Retaining Wall

FLAGSTONE - 5 BEW - OPW - DRAFTSET - 27.04.23

Α	Original		21.09.2023	BK
Issue	Revisions		Date	Draw
Loc	ality:	FLAGS	STONE	
Loc	al Authority:	LOGA	N CITY CC	UNC
Hor	izontal Meridian	MGA Z	one 56	
Ver	tical Level Datur	n: AHD D	1	
Sca	ile:	1:250 (@ A4	
Des	signed:	Colliers		
Dra	wn:	BK 21/09/2	2023	
Che	ecked:	DE 21/09/2	2023	
Plot	Date:	22 Sep, 2	023	

DISCLOSURE PLAN of Proposed LOT 2092 being part of Lot 911 on SP337423









BRISBANE

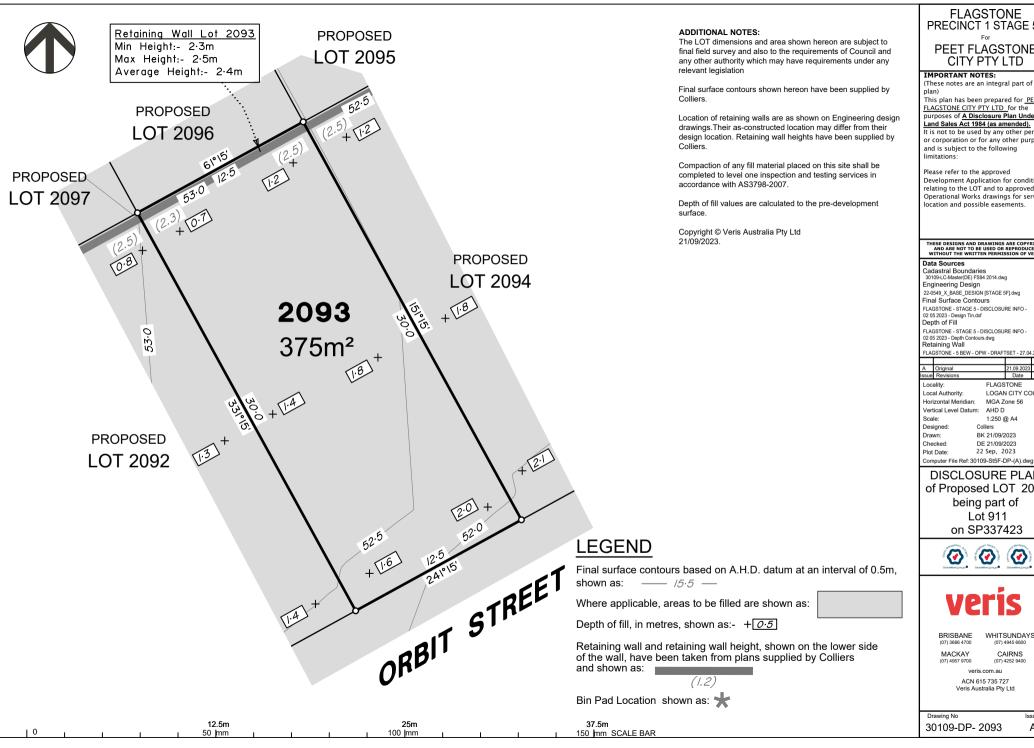
WHITSUNDAYS CAIRNS

Α

MACKAY (07) 4252 9400 veris.com.au

ACN 615 735 727 Veris Australia Pty Ltd

Drawing No



PEET FLAGSTONE CITY PTY LTD

IMPORTANT NOTES:

(These notes are an integral part of this plan)

This plan has been prepared for PEET FLAGSTONE CITY PTY LTD for the purposes of A Disclosure Plan Under the Land Sales Act 1984 (as amended).

It is not to be used by any other person or corporation or for any other purposes and is subject to the following limitations:

Please refer to the approved Development Application for conditions relating to the LOT and to approved Operational Works drawings for services location and possible easements.

THESE DESIGNS AND DRAWINGS ARE COPYRIGHT
AND ARE NOT TO BE USED OR REPRODUCED
WITHOUT THE WRITTEN PERMISSION OF VERIS

Data Sources

Cadastral Boundaries 30109-I C-Master(DF) FS94 2014 dwg Engineering Design

22-0549 X BASE DESIGN ISTAGE 5Fl.dwg Final Surface Contours

FLAGSTONE - STAGE 5 - DISCLOSURE INFO -

FLAGSTONE - STAGE 5 - DISCLOSURE INFO -02 05 2023 - Depth Contours.dwg

Retaining Wall

FLAGSTONE - 5 BEW - OPW - DRAFTSET - 27.04.23

Α	Original		21.09.2023	BK
Issu	Revisions		Date	Drawi
Lo	cality:	FLAGS	TONE	
Lo	cal Authority:	LOGAN	N CITY CO	UNCI
Но	rizontal Meridian:	MGA Z	one 56	
Ve	rtical Level Datur	n: AHD D		
Sc	ale:	1:250 (@ A4	
De	signed:	Colliers		
Dra	awn:	BK 21/09/2	2023	
Ch	ecked:	DE 21/09/2	2023	
Plo	t Date:	22 Sep. 2	023	

DISCLOSURE PLAN of Proposed LOT 2093 being part of Lot 911 on SP337423









BRISBANE

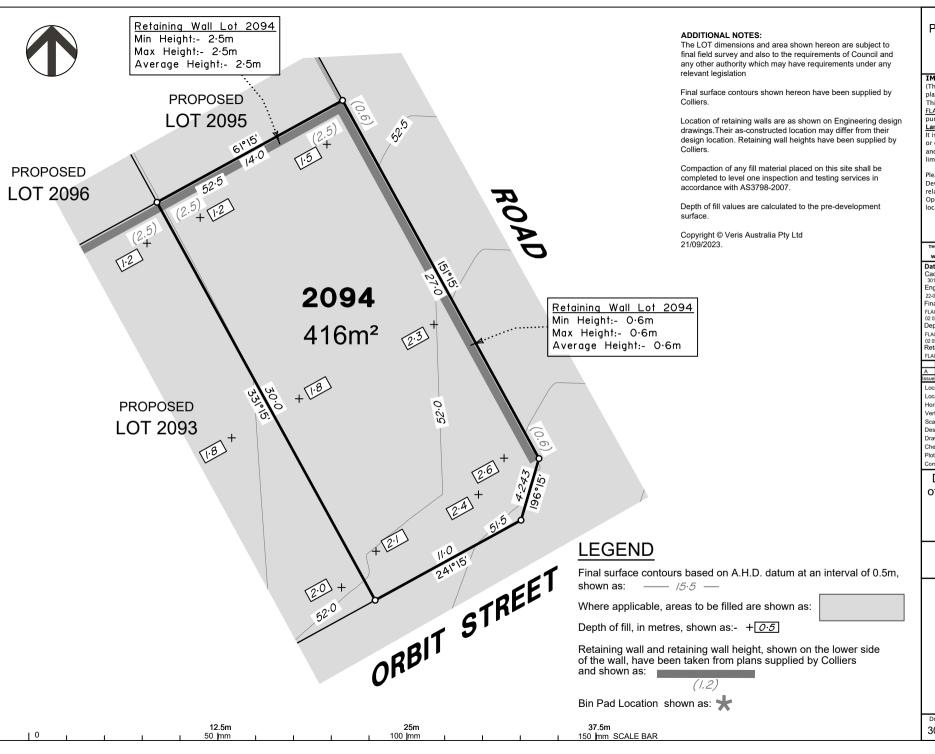
WHITSUNDAYS CAIRNS (07) 4252 9400

MACKAY

veris.com.au ACN 615 735 727

Veris Australia Pty Ltd

Drawing No 30109-DP-2093



PEET FLAGSTONE CITY PTY LTD

IMPORTANT NOTES:

(These notes are an integral part of this plan)

This plan has been prepared for PEET FLAGSTONE CITY PTY LTD for the purposes of A Disclosure Plan Under the Land Sales Act 1984 (as amended).

It is not to be used by any other person or corporation or for any other purposes and is subject to the following limitations:

Please refer to the approved Development Application for conditions relating to the LOT and to approved Operational Works drawings for services location and possible easements.

THESE DESIGNS AND DRAWINGS ARE COPYRIGHT
AND ARE NOT TO BE USED OR REPRODUCED
WITHOUT THE WRITTEN PERMISSION OF VERIS

Data Sources

Cadastral Boundaries 30109-I C-Master(DF) FS94 2014 dwg Engineering Design

22-0549 X BASE DESIGN ISTAGE 5Fl.dwg Final Surface Contours

FLAGSTONE - STAGE 5 - DISCLOSURE INFO -02 05 2023 - Design Tin.dxf Depth of Fill

FLAGSTONE - STAGE 5 - DISCLOSURE INFO -02 05 2023 - Depth Contours.dwg Retaining Wall

FLAGSTONE - 5 BEW - OPW - DRAFTSET - 27.04.23

Α	Original			21.09.2023	B
Issue	Revisions			Date	Dra
Loc	ality:		FLAGS	TONE	
Loc	al Authority:		LOGAN CITY COUN		
Hori	izontal Meridian	c	MGA Z	one 56	
Verl	tical Level Datu	m:	AHD D		
Sca	le:		1:250 (@ A4	
Des	igned:	Co	lliers		
Drav	wn:	Вŀ	(21/09/2	2023	
Che	cked:	DE	21/09/2	2023	
Plot	Date:	22	Sep, 2	023	
Con	puter File Ref: 3	010	9-St5F-[OP-(A).dwg	g

DISCLOSURE PLAN of Proposed LOT 2094 being part of Lot 911 on SP337423









BRISBANE WHITSUNDAYS

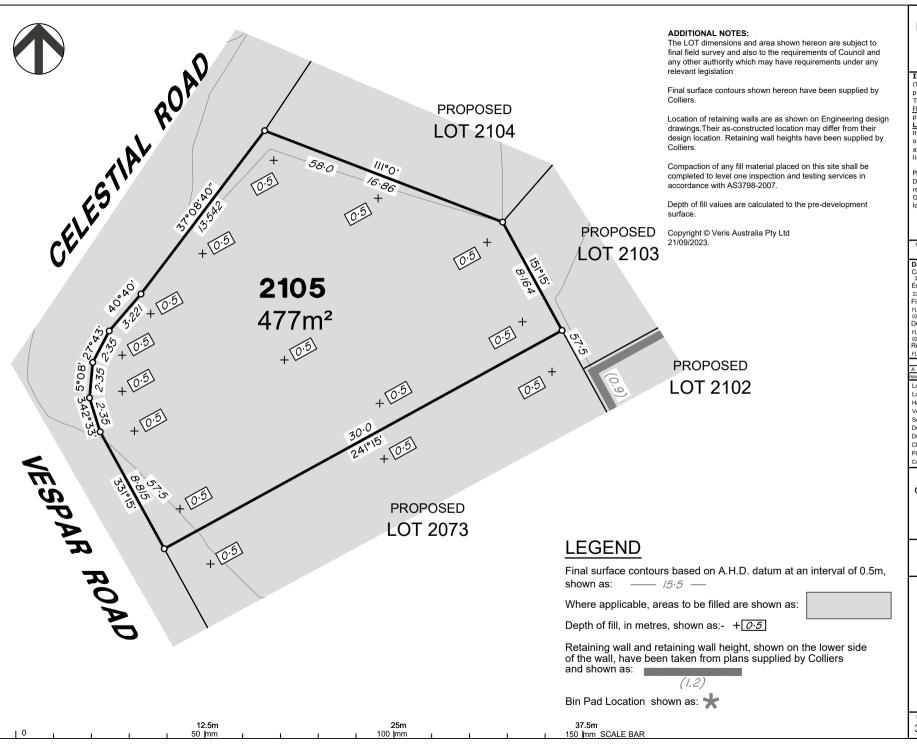
CAIRNS MACKAY

(07) 4252 9400

veris.com.au

ACN 615 735 727 Veris Australia Pty Ltd

Drawing No 30109-DP-2094



PEET FLAGSTONE CITY PTY LTD

IMPORTANT NOTES:

(These notes are an integral part of this plan)

This plan has been prepared for PEET FLAGSTONE CITY PTY LTD for the purposes of A Disclosure Plan Under the Land Sales Act 1984 (as amended).

It is not to be used by any other person or corporation or for any other purposes and is subject to the following limitations:

Please refer to the approved Development Application for conditions relating to the LOT and to approved Operational Works drawings for services location and possible easements.

THESE DESIGNS AND DRAWINGS ARE COPYRIGHT
AND ARE NOT TO BE USED OR REPRODUCED
WITHOUT THE WRITTEN PERMISSION OF VERIS

Data Sources

Cadastral Boundaries 30109-I C-Master(DF) FS94 2014 dwg Engineering Design

22-0549 X BASE DESIGN ISTAGE 5Fl.dwg

Final Surface Contours FLAGSTONE - STAGE 5 - DISCLOSURE INFO -

02 05 2023 - Design Tin.dxf Depth of Fill

FLAGSTONE - STAGE 5 - DISCLOSURE INFO -02 05 2023 - Depth Contours.dwg Retaining Wall

FLAGSTONE - 5 BEW - OPW - DRAFTSET - 27.04.23

Α	Original		21.09.2023	BK	
Issue	Revisions		Date	Drawi	
Loc	ality:	FLAGS	TONE		
Loc	al Authority:	LOGAN	LOGAN CITY COUNCI		
Hor	zontal Meridian	MGA Z	one 56		
Verl	tical Level Datur	n: AHD D			
Sca	le:	1:250 (@ A4		
Des	igned:	Colliers			

BK 21/09/2023 Drawn: Checked: DE 21/09/2023 22 Sep, 2023

Plot Date: Computer File Ref: 30109-St5F-DP-(A).dwg DISCLOSURE PLAN

of Proposed LOT 2105 being part of Lot 911 on SP337423









BRISBANE WHITSUNDAYS

MACKAY

CAIRNS (07) 4252 9400

veris.com.au ACN 615 735 727 Veris Australia Pty Ltd

Drawing No

30109-DP-2105 Α