

100 mm

150 mm SCALE BAR

12.5m

50 mm

FLAGSTONE PRECINCT 1 STAGE 5B(i)

PEET FLAGSTONE CITY PTY LTD

IMPORTANT NOTES:

(These notes are an integral part of this plan)

This plan has been prepared for PEET FLAGSTONE CITY PTY LTD for the purposes of A Disclosure

Plan Under the Land Sales Act 1984 (as amended).

It is not to be used by any other person or corporation or for any other purposes and is subject to the following limitations:

Please refer to the approved Development Application for conditions relating to the LOT and to approved Operational Works drawings for services location and possible easements.

THESE DESIGNS AND DRAWINGS ARE COPYRIGHT AND ARE NOT TO BE USED OR REPRODUCED WITHOUT THE WRITTEN PERMISSION OF VERIS

Data Sources Cadastral Boundaries 30109-LC-Master(CW) FS94 2014.dwg

Engineering Design

FLAGSTONE - BASE - STAGE 5A 5B - DISCLOSURE INFO - 27 01 2022.dwg

Final Surface Contours

FLAGSTONE - BASE - STAGE 5A 5B - DISCLOSURE INFO - 27 01 2022.dwg

Depth of Fill

ELACSTONE - DEDTH PANCE CONTOLIPS -

	Α	Original		11.03.2022	BK	
	Issue Revisions		Date	Drawn		
	Locality:		FLAGSTONE			
	Local Authority: Horizontal Meridian:		LOGAN CITY COUNCIL			
			MGA, Zone 56			

Vertical Level Datum: AHD D 1:250 @ A4 Designed: Peak Urban BK 11/03/2022 Drawn:

DE 11/03/2022 Checked 11 Mar, 2022 Plot Date: Computer File Ref: 30109-St5Bi-DP-(A).dwg

DISCLOSURE PLAN of Proposed LOT 2275 being part of

> Lot 911 on SP321079









BRISBANE

WHITSUNDAYS

CAIRNS

(07) 4252 9400

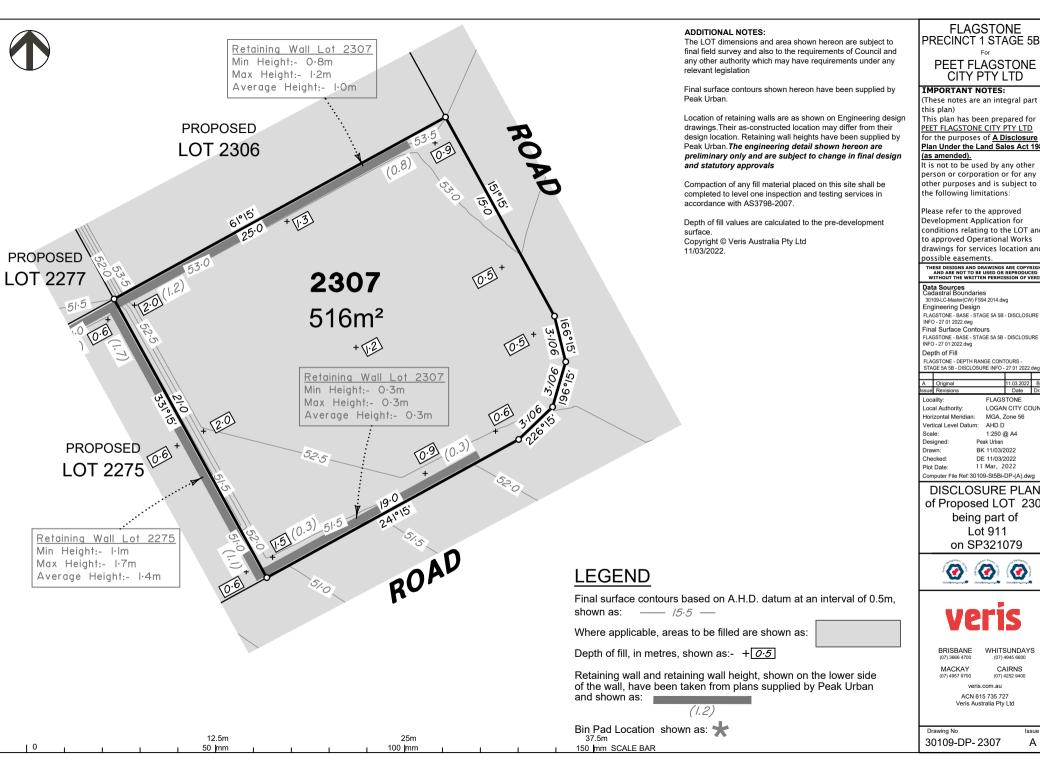
MACKAY

veris.com.au ACN 615 735 727

Veris Australia Pty Ltd

Drawing No 30109-DP-2275

Issue



PEET FLAGSTONE CITY PTY LTD

(These notes are an integral part of

This plan has been prepared for PEET FLAGSTONE CITY PTY LTD for the purposes of A Disclosure

Plan Under the Land Sales Act 1984

It is not to be used by any other person or corporation or for any other purposes and is subject to the following limitations:

Please refer to the approved Development Application for conditions relating to the LOT and to approved Operational Works drawings for services location and possible easements.

THESE DESIGNS AND DRAWINGS ARE COPYRIGH AND ARE NOT TO BE USED OR REPRODUCED WITHOUT THE WRITTEN PERMISSION OF VERIS

FLAGSTONE - BASE - STAGE 5A 5B - DISCLOSURE

FLAGSTONE - BASE - STAGE 5A 5B - DISCLOSURE

ELACSTONE - DEDTH PANCE CONTOLIPS -

Α	Original	11.03.2022	BK
Issue	Revisions	Date	Drawn

FLAGSTONE LOGAN CITY COUNCIL MGA, Zone 56

AHD D 1:250 @ A4 Peak Urban BK 11/03/2022 DF 11/03/2022

11 Mar, 2022 Computer File Ref: 30109-St5Bi-DP-(A).dwg

DISCLOSURE PLAN of Proposed LOT 2307 being part of Lot 911 on SP321079







WHITSUNDAYS CAIRNS


(07) 4252 9400

Issue

veris.com.au ACN 615 735 727

Veris Australia Pty Ltd

30109-DP-2307



PEET FLAGSTONE CITY PTY LTD

(These notes are an integral part of

This plan has been prepared for PEET FLAGSTONE CITY PTY LTD for the purposes of A Disclosure

Plan Under the Land Sales Act 1984

It is not to be used by any other person or corporation or for any other purposes and is subject to the following limitations:

Please refer to the approved Development Application for conditions relating to the LOT and to approved Operational Works drawings for services location and possible easements.

THESE DESIGNS AND DRAWINGS ARE COPYRIGHT AND ARE NOT TO BE USED OR REPRODUCED WITHOUT THE WRITTEN PERMISSION OF VERIS

INFO - 27 01 2022.dwg

FLAGSTONE - BASE - STAGE 5A 5B - DISCLOSURE

ELACSTONE - DEDTH PANCE CONTOLIPS -STAGE 5A 5B - DISCLOSURE INFO - 27 01 2022.dwg

Α	Original	11.03.2022	BK	
Issue	Revisions	Date	Drawn	
Loca	ality: FLAGS	FLAGSTONE		

LOGAN CITY COUNCI Horizontal Meridian MGA, Zone 56 Vertical Level Datum: AHD D 1:250 @ A4

Peak Urban BK 11/03/2022 DE 11/03/2022 11 Mar, 2022

DISCLOSURE PLAN of Proposed LOT 2308

> being part of Lot 911 on SP321079








WHITSUNDAYS CAIRNS (07) 4252 9400

veris.com.au ACN 615 735 727

Veris Australia Pty Ltd

30109-DP-2308

Issue Α



PEET FLAGSTONE CITY PTY LTD

IMPORTANT NOTES:

(These notes are an integral part of this plan)

This plan has been prepared for PEET FLAGSTONE CITY PTY LTD for the purposes of A Disclosure

Plan Under the Land Sales Act 1984 (as amended).

It is not to be used by any other person or corporation or for any other purposes and is subject to the following limitations:

Please refer to the approved Development Application for conditions relating to the LOT and to approved Operational Works drawings for services location and possible easements.

THESE DESIGNS AND DRAWINGS ARE COPYRIGHT AND ARE NOT TO BE USED OR REPRODUCED WITHOUT THE WRITTEN PERMISSION OF VERIS

Data Sources Cadastral Boundaries 30109-LC-Master(CW) FS94 2014.dwg

Engineering Design

FLAGSTONE - BASE - STAGE 5A 5B - DISCLOSURE INFO - 27 01 2022.dwg

Final Surface Contours

FLAGSTONE - BASE - STAGE 5A 5B - DISCLOSURE INFO - 27 01 2022.dwg

Depth of Fill

ELACSTONE - DEDTH PANCE CONTOLIRS

STAGE 5A 5B - DISCLOSURE INFO - 27 01 2022.dwg

Α	Original		11.03.2022	BK
Issue	Revisions		Date	Drawn
Loca	ality:	FLAGS	TONE	

Local Authority: LOGAN CITY COUNCIL Horizontal Meridian: MGA Zone 56 Vertical Level Datum: AHD D

1:250 @ A4 Designed: Peak Urban BK 11/03/2022 Drawn: Checked DE 11/03/2022

11 Mar, 2022 Plot Date:

Computer File Ref: 30109-St5Bi-DP-(A).dwg DISCLOSURE PLAN of Proposed LOT 2317

> being part of Lot 911

on SP321079







BRISBANE

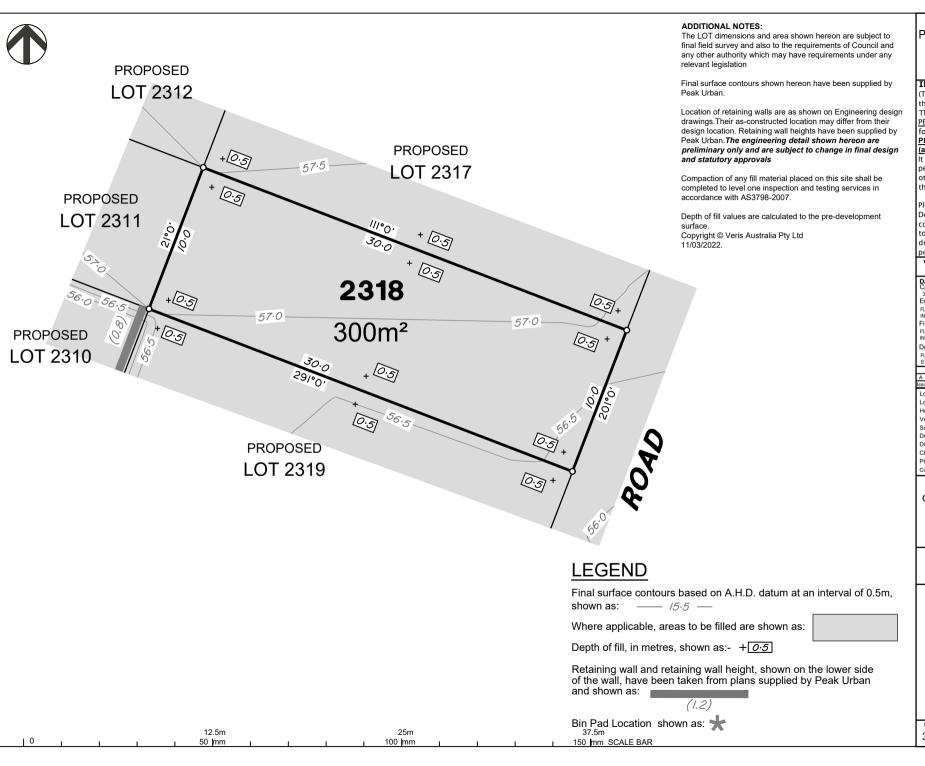
WHITSUNDAYS CAIRNS

MACKAY

(07) 4252 9400 veris.com.au

ACN 615 735 727 Veris Australia Pty Ltd

Issue Α



PEET FLAGSTONE CITY PTY LTD

IMPORTANT NOTES:

(These notes are an integral part of this plan)

This plan has been prepared for PEET FLAGSTONE CITY PTY LTD for the purposes of A Disclosure

Plan Under the Land Sales Act 1984 (as amended).

It is not to be used by any other person or corporation or for any other purposes and is subject to the following limitations:

Please refer to the approved Development Application for conditions relating to the LOT and to approved Operational Works drawings for services location and possible easements.

THESE DESIGNS AND DRAWINGS ARE COPYRIGHT AND ARE NOT TO BE USED OR REPRODUCED WITHOUT THE WRITTEN PERMISSION OF VERIS

Data Sources Cadastral Boundaries 30109-LC-Master(CW) FS94 2014.dwg

Engineering Design

FLAGSTONE - BASE - STAGE 5A 5B - DISCLOSURE INFO - 27 01 2022.dwg

Final Surface Contours

FLAGSTONE - BASE - STAGE 5A 5B - DISCLOSURE INFO - 27 01 2022.dwg

Depth of Fill

ELACSTONE - DEDTH PANCE CONTOLIRS STAGE 5A 5B - DISCLOSURE INFO - 27 01 2022.dwg

Locality: FLAGSTONE LOGAN CITY COUNCI Local Authority:

Horizontal Meridian: MGA, Zone 56 Vertical Level Datum: AHD D 1:250 @ A4 Scale Designed: Peak Urban BK 11/03/2022 Drawn:

DE 11/03/2022 Checked 11 Mar, 2022 Plot Date: Computer File Ref: 30109-St5Bi-DP-(A).dwg

DISCLOSURE PLAN of Proposed LOT 2318 being part of Lot 911 on SP321079









BRISBANE

WHITSUNDAYS

CAIRNS

(07) 4252 9400

MACKAY

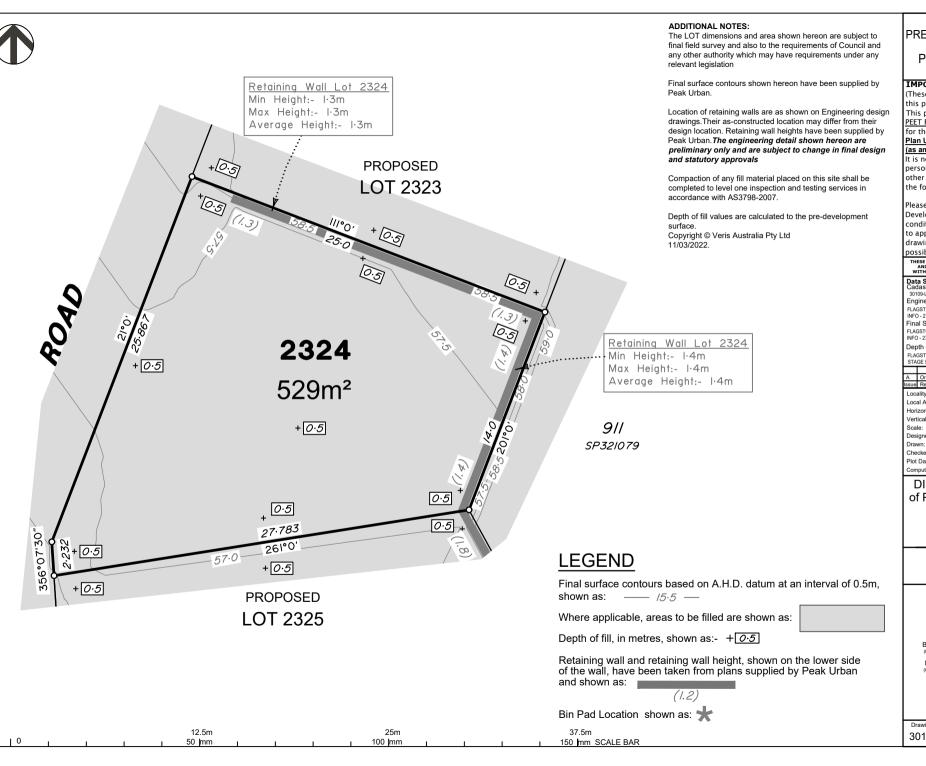
veris.com.au ACN 615 735 727

Veris Australia Pty Ltd

Drawing No 30109-DP-2318

Α

Issue



PEET FLAGSTONE CITY PTY LTD

IMPORTANT NOTES:

(These notes are an integral part of this plan)

This plan has been prepared for PEET FLAGSTONE CITY PTY LTD for the purposes of A Disclosure

Plan Under the Land Sales Act 1984 (as amended).

It is not to be used by any other person or corporation or for any other purposes and is subject to the following limitations:

Please refer to the approved Development Application for conditions relating to the LOT and to approved Operational Works drawings for services location and possible easements.

THESE DESIGNS AND DRAWINGS ARE COPYRIGHT AND ARE NOT TO BE USED OR REPRODUCED WITHOUT THE WRITTEN PERMISSION OF VERIS

Data Sources Cadastral Boundaries 30109-LC-Master(CW) FS94 2014.dwg

Engineering Design

FLAGSTONE - BASE - STAGE 5A 5B - DISCLOSURE INFO - 27 01 2022.dwg

Final Surface Contours

FLAGSTONE - BASE - STAGE 5A 5B - DISCLOSURE INFO - 27 01 2022.dwg

Depth of Fill

ELACSTONE - DEDTH PANCE CONTOLIPS -STAGE 5A 5B - DISCLOSURE INFO - 27 01 2022.dwg

	Α	Original		11.03.2022	BK
	Issue	Revisions		Date	Drawn
ı	Locality:		FLAGS	TONE	

LOGAN CITY COUNCIL Local Authority: Horizontal Meridian MGA, Zone 56 Vertical Level Datum: AHD D

1:250 @ A4 Designed: Peak Urban BK 11/03/2022 DF 11/03/2022 Checked

11 Mar, 2022 Plot Date: Computer File Ref: 30109-St5Bi-DP-(A).dwg

DISCLOSURE PLAN of Proposed LOT 2324 being part of Lot 911

on SP321079







BRISBANE WHITSUNDAYS

MACKAY

CAIRNS (07) 4252 9400

veris.com.au

ACN 615 735 727 Veris Australia Pty Ltd

Drawing No

30109-DP-2324 Α

Issue



PROPOSED PROPOSED LOT 2388 LOT 2391 + [0.5] 0.51+ 2390 300m² 79.0 **PROPOSED**

ADDITIONAL NOTES:

The LOT dimensions and area shown hereon are subject to final field survey and also to the requirements of Council and any other authority which may have requirements under any relevant legislation

Final surface contours shown hereon have been supplied by Peak Urban.

Location of retaining walls are as shown on Engineering design drawings. Their as-constructed location may differ from their design location. Retaining wall heights have been supplied by Peak Urban. The engineering detail shown hereon are preliminary only and are subject to change in final design and statutory approvals

Compaction of any fill material placed on this site shall be completed to level one inspection and testing services in accordance with AS3798-2007.

Depth of fill values are calculated to the pre-development

Copyright © Veris Australia Pty Ltd 11/03/2022.

FLAGSTONE PRECINCT 1 STAGE 5B(i)

PEET FLAGSTONE CITY PTY LTD

IMPORTANT NOTES:

(These notes are an integral part of this plan)

This plan has been prepared for PEET FLAGSTONE CITY PTY LTD for the purposes of A Disclosure

Plan Under the Land Sales Act 1984 (as amended).

It is not to be used by any other person or corporation or for any other purposes and is subject to the following limitations:

Please refer to the approved Development Application for conditions relating to the LOT and to approved Operational Works drawings for services location and possible easements.

THESE DESIGNS AND DRAWINGS ARE COPYRIGHT AND ARE NOT TO BE USED OR REPRODUCED WITHOUT THE WRITTEN PERMISSION OF VERIS

Data Sources Cadastral Boundaries 30109-LC-Master(CW) FS94 2014.dwg

Engineering Design

FLAGSTONE - BASE - STAGE 5A 5B - DISCLOSURE INFO - 27 01 2022.dwg

Final Surface Contours

FLAGSTONE - BASE - STAGE 5A 5B - DISCLOSURE INFO - 27 01 2022.dwg

Depth of Fill

ELACSTONE - DEDTH PANCE CONTOLIPS STAGE 5A 5B - DISCLOSURE INFO - 27 01 2022.dwg

Α	Original		11.03.2022	BK
Issue	Revisions		Date	Drawn
Locality:		FLAGSTONE		

Local Authority: LOGAN CITY COUNCIL Horizontal Meridian: MGA, Zone 56

Vertical Level Datum: AHD D 1:250 @ A4 Scale Designed: Peak Urban BK 11/03/2022 Drawn: Checked

DE 11/03/2022 11 Mar, 2022 Plot Date: Computer File Ref: 30109-St5Bi-DP-(A).dwg

DISCLOSURE PLAN of Proposed LOT 2390 being part of Lot 911









BRISBANE

WHITSUNDAYS

MACKAY

CAIRNS (07) 4252 9400 veris.com.au

Issue

Α

ACN 615 735 727 Veris Australia Pty Ltd

Drawing No 30109-DP-2390

LEGEND

Final surface contours based on A.H.D. datum at an interval of 0.5m. shown as: —— /5·5 —

Where applicable, areas to be filled are shown as:

Depth of fill, in metres, shown as:- + 0.5

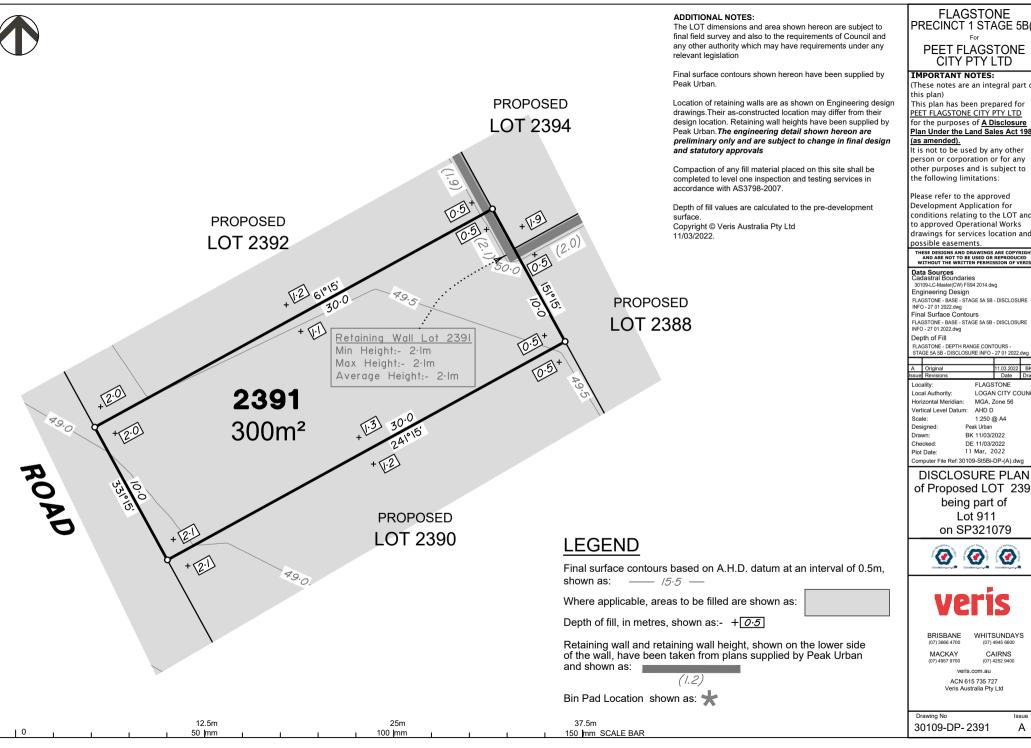
Retaining wall and retaining wall height, shown on the lower side of the wall, have been taken from plans supplied by Peak Urban

and shown as:

Bin Pad Location shown as:

12.5m 100 mm 150 mm SCALE BAR 50 mm

LOT 2389



PEET FLAGSTONE CITY PTY LTD

IMPORTANT NOTES:

(These notes are an integral part of this plan)

This plan has been prepared for PEET FLAGSTONE CITY PTY LTD for the purposes of A Disclosure

Plan Under the Land Sales Act 1984 (as amended).

It is not to be used by any other person or corporation or for any other purposes and is subject to the following limitations:

Please refer to the approved Development Application for conditions relating to the LOT and to approved Operational Works drawings for services location and possible easements.

THESE DESIGNS AND DRAWINGS ARE COPYRIGHT AND ARE NOT TO BE USED OR REPRODUCED WITHOUT THE WRITTEN PERMISSION OF VERIS

Data Sources Cadastral Boundaries 30109-LC-Master(CW) FS94 2014.dwg

Engineering Design

FLAGSTONE - BASE - STAGE 5A 5B - DISCLOSURE

INFO - 27 01 2022.dwg Final Surface Contours

FLAGSTONE - BASE - STAGE 5A 5B - DISCLOSURE

INFO - 27 01 2022.dwg

Depth of Fill

ELACSTONE - DEDTH PANCE CONTOLIRS

STAGE 5A 5B - DISCLOSURE INFO - 27 01 2022.dwg

	Α	Original		11.03.2022	BK	
	Issue	Revisions		Date	Drawi	
	Locality: Local Authority:		FLAGSTONE			
			LOGAN	I CITY CC	UNCI	

Horizontal Meridian: MGA, Zone 56 Vertical Level Datum: AHD D Scale: 1:250 @ A4 Designed: Peak Urban

BK 11/03/2022 Drawn: Checked DE 11/03/2022 11 Mar, 2022 Plot Date:

Computer File Ref: 30109-St5Bi-DP-(A).dwg

of Proposed LOT 2391 being part of Lot 911

on SP321079







BRISBANE

WHITSUNDAYS

MACKAY

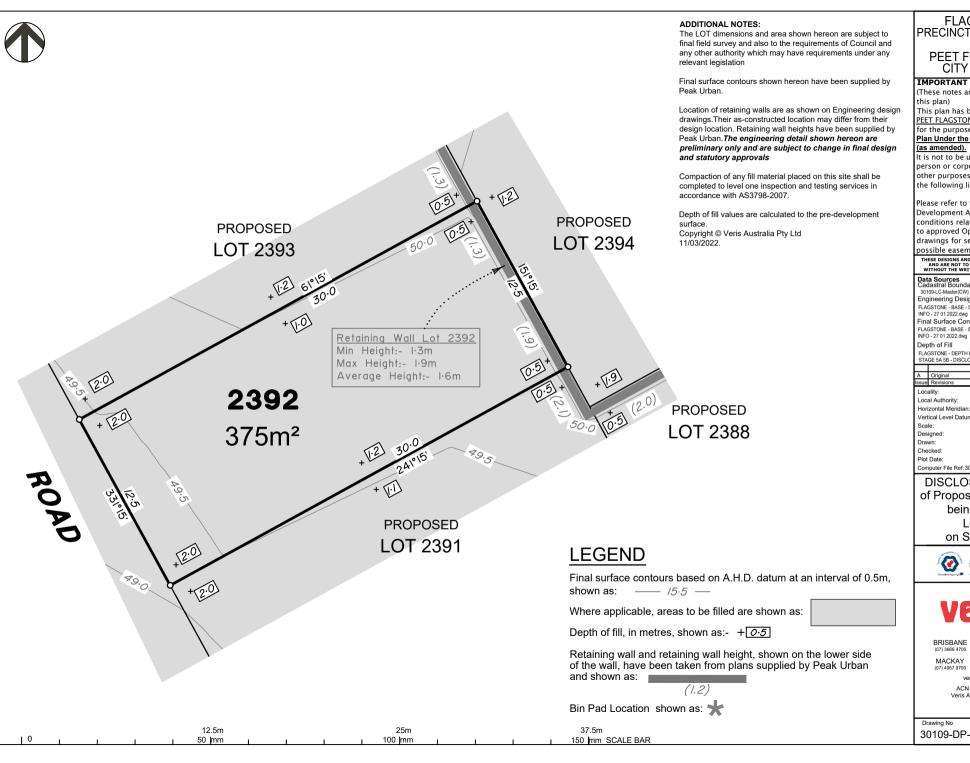
CAIRNS (07) 4252 9400 veris.com.au

Issue

ACN 615 735 727 Veris Australia Pty Ltd

Drawing No 30109-DP-2391

Α



PEET FLAGSTONE CITY PTY LTD

IMPORTANT NOTES:

(These notes are an integral part of this plan)

This plan has been prepared for PEET FLAGSTONE CITY PTY LTD for the purposes of A Disclosure

Plan Under the Land Sales Act 1984 (as amended).

It is not to be used by any other person or corporation or for any other purposes and is subject to the following limitations:

Please refer to the approved Development Application for conditions relating to the LOT and to approved Operational Works drawings for services location and possible easements.

THESE DESIGNS AND DRAWINGS ARE COPYRIGHT AND ARE NOT TO BE USED OR REPRODUCED WITHOUT THE WRITTEN PERMISSION OF VERIS

Data Sources Cadastral Boundaries 30109-LC-Master(CW) FS94 2014.dwg

Engineering Design

FLAGSTONE - BASE - STAGE 5A 5B - DISCLOSURE

Final Surface Contours

FLAGSTONE - BASE - STAGE 5A 5B - DISCLOSURE

INFO - 27 01 2022.dwg

ELACSTONE - DEDTH PANCE CONTOLIRS STAGE 5A 5B - DISCLOSURE INFO - 27 01 2022.dwg

	Α	Original		11.03.2022	BK
	Issue	Revisions		Date	Drawn
	Locality:		FLAGSTONE		

Local Authority: LOGAN CITY COUNCIL Horizontal Meridian: MGA, Zone 56 Vertical Level Datum: AHD D 1:250 @ A4

Peak Urban BK 11/03/2022 DE 11/03/2022

11 Mar, 2022 Computer File Ref: 30109-St5Bi-DP-(A).dwg

DISCLOSURE PLAN of Proposed LOT 2392 being part of Lot 911









BRISBANE

WHITSUNDAYS

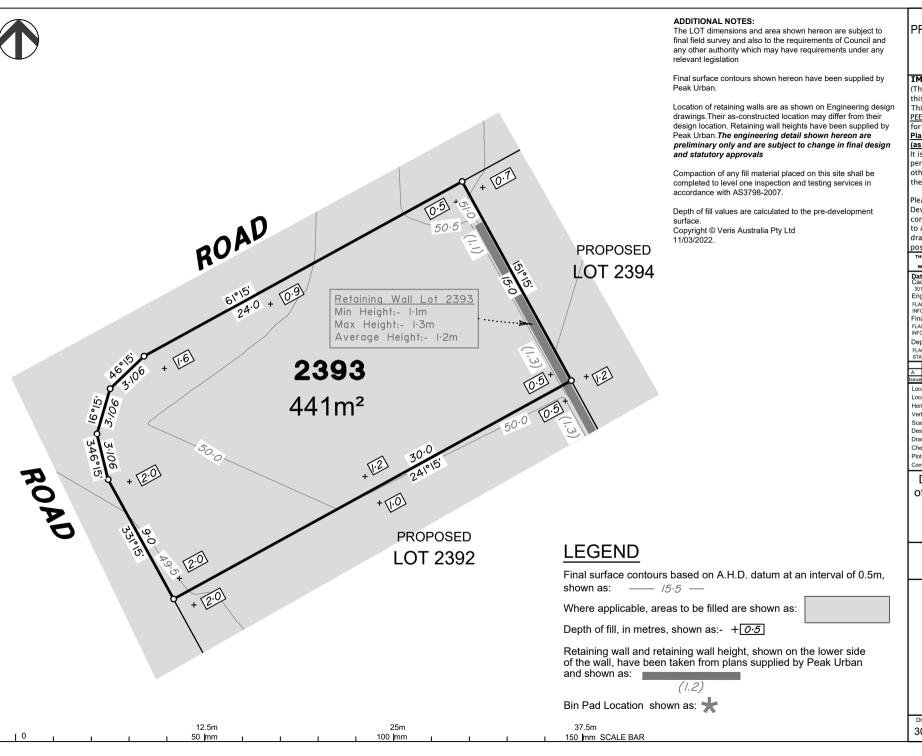
MACKAY

CAIRNS (07) 4252 9400 veris.com.au

ACN 615 735 727 Veris Australia Pty Ltd

Drawing No 30109-DP-2392

Issue



PEET FLAGSTONE CITY PTY LTD

IMPORTANT NOTES:

(These notes are an integral part of this plan)

This plan has been prepared for PEET FLAGSTONE CITY PTY LTD for the purposes of A Disclosure

Plan Under the Land Sales Act 1984 (as amended).

It is not to be used by any other person or corporation or for any other purposes and is subject to the following limitations:

Please refer to the approved Development Application for conditions relating to the LOT and to approved Operational Works drawings for services location and possible easements.

THESE DESIGNS AND DRAWINGS ARE COPYRIGHT AND ARE NOT TO BE USED OR REPRODUCED WITHOUT THE WRITTEN PERMISSION OF VERIS

Data Sources Cadastral Boundaries

30109-LC-Master(CW) FS94 2014.dwg

Engineering Design

FLAGSTONE - BASE - STAGE 5A 5B - DISCLOSURE INFO - 27 01 2022.dwg

Final Surface Contours

FLAGSTONE - BASE - STAGE 5A 5B - DISCLOSURE

INFO - 27 01 2022.dwg

Depth of Fill

ELACSTONE - DEDTH PANCE CONTOLIPS -

STAGE 5A 5B - DISCLOSURE INFO - 27 01 2022.dwg

Α	Original		11.03.2022	BK
Issue	Revisions		Date	Drawn
Locality:		FLAGSTONE		
	at Acade and to a	10044	LOIDLOC	

Horizontal Meridian: MGA, Zone 56 Vertical Level Datum: AHD D 1:250 @ A4

Designed: Peak Urban BK 11/03/2022 Drawn: Checked DE 11/03/2022

11 Mar, 2022 Plot Date: Computer File Ref: 30109-St5Bi-DP-(A).dwg

DISCLOSURE PLAN of Proposed LOT 2393 being part of Lot 911

on SP321079









BRISBANE

WHITSUNDAYS

MACKAY (07) 4957 9700

(07) 4252 9400 veris.com.au

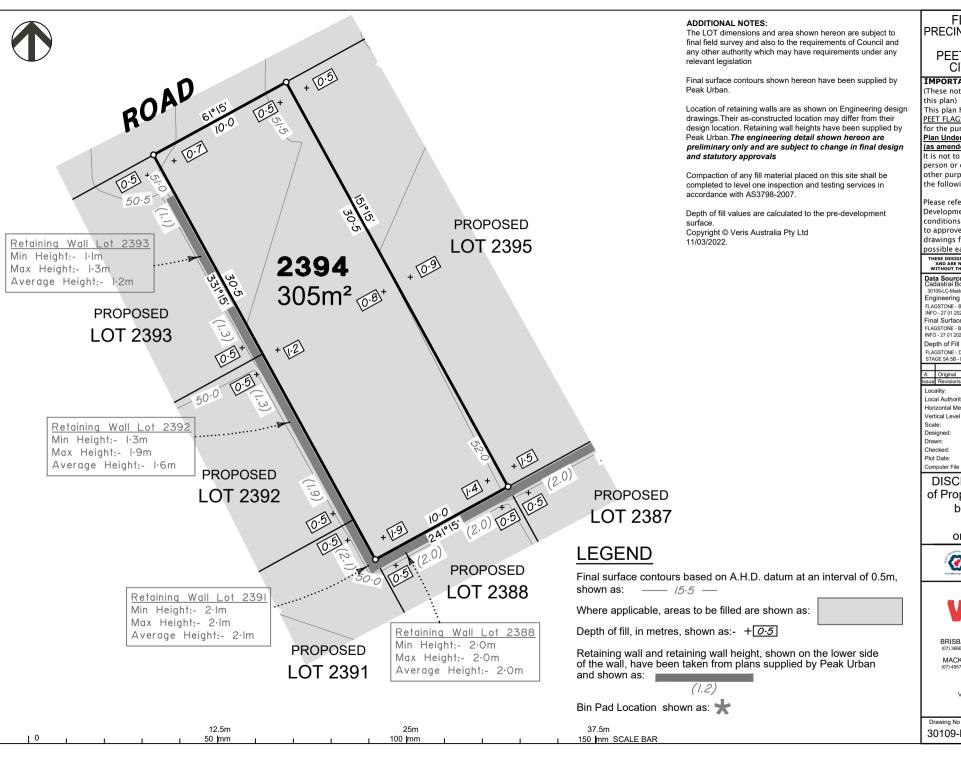
CAIRNS

Issue

ACN 615 735 727 Veris Australia Pty Ltd

Drawing No

30109-DP-2393 Α



PEET FLAGSTONE CITY PTY LTD

IMPORTANT NOTES:

(These notes are an integral part of this plan)

This plan has been prepared for PEET FLAGSTONE CITY PTY LTD for the purposes of A Disclosure

Plan Under the Land Sales Act 1984 (as amended).

It is not to be used by any other person or corporation or for any other purposes and is subject to the following limitations:

Please refer to the approved Development Application for conditions relating to the LOT and to approved Operational Works drawings for services location and possible easements.

THESE DESIGNS AND DRAWINGS ARE COPYRIGH AND ARE NOT TO BE USED OR REPRODUCED WITHOUT THE WRITTEN PERMISSION OF VERIS

Data Sources Cadastral Boundaries

30109-LC-Master(CW) FS94 2014.dwg

Engineering Design

FLAGSTONE - BASE - STAGE 5A 5B - DISCLOSURE INFO - 27 01 2022.dwg

Final Surface Contours

FLAGSTONE - BASE - STAGE 5A 5B - DISCLOSURE

INFO - 27 01 2022.dwg

Depth of Fill

ELACSTONE - DEPTH PANCE CONTOLIPS -

	Α	Original		11.03.2022	BK		
	Issue	Revisions		Date	Drawn		
	Locality: Local Authority:		FLAGSTONE				
			LOGAN CITY COUNCIL				

Vertical Level Datum: AHD D 1:250 @ A4 Designed: Peak Urban BK 11/03/2022 DF 11/03/2022 Checked

11 Mar, 2022 Computer File Ref: 30109-St5Bi-DP-(A).dwg

DISCLOSURE PLAN of Proposed LOT 2394 being part of Lot 911 on SP321079







BRISBANE

WHITSUNDAYS

MACKAY

CAIRNS (07) 4252 9400

Issue

Α

veris.com.au ACN 615 735 727

Veris Australia Pty Ltd

30109-DP-2394



PEET FLAGSTONE CITY PTY LTD

IMPORTANT NOTES:

(These notes are an integral part of this plan)

This plan has been prepared for PEET FLAGSTONE CITY PTY LTD for the purposes of A Disclosure

Plan Under the Land Sales Act 1984 (as amended).

It is not to be used by any other person or corporation or for any other purposes and is subject to the following limitations:

Please refer to the approved Development Application for conditions relating to the LOT and to approved Operational Works drawings for services location and possible easements.

THESE DESIGNS AND DRAWINGS ARE COPYRIGH AND ARE NOT TO BE USED OR REPRODUCED WITHOUT THE WRITTEN PERMISSION OF VERIS

Data Sources Cadastral Boundaries

30109-LC-Master(CW) FS94 2014.dwg Engineering Design

FLAGSTONE - BASE - STAGE 5A 5B - DISCLOSURE INFO - 27 01 2022.dwg

Final Surface Contours

FLAGSTONE - BASE - STAGE 5A 5B - DISCLOSURE INFO - 27 01 2022.dwg

Depth of Fill

ELACSTONE - DEDTH PANCE CONTOLIPS -STAGE 5A 5B - DISCLOSURE INFO - 27 01 2022.dwg

Α	Original		11.03.2022	BK
Issue	Revisions		Date	Drawn
Locality:		FLAGSTONE		

Local Authority: LOGAN CITY COUNCI Horizontal Meridian MGA Zone 56 Vertical Level Datum: AHD D 1:250 @ A4

Peak Urban BK 11/03/2022 DF 11/03/2022 Checked 11 Mar, 2022 Plot Date: Computer File Ref: 30109-St5Bi-DP-(A).dwg

DISCLOSURE PLAN of Proposed LOT 2395

> being part of Lot 911 on SP321079









BRISBANE

WHITSUNDAYS CAIRNS (07) 4252 9400


Issue

Α

MACKAY

veris.com.au ACN 615 735 727 Veris Australia Pty Ltd

30109-DP-2395



PEET FLAGSTONE CITY PTY LTD

IMPORTANT NOTES:

(These notes are an integral part of this plan)

This plan has been prepared for PEET FLAGSTONE CITY PTY LTD for the purposes of A Disclosure

Plan Under the Land Sales Act 1984 (as amended).

It is not to be used by any other person or corporation or for any other purposes and is subject to the following limitations:

Please refer to the approved Development Application for conditions relating to the LOT and to approved Operational Works drawings for services location and possible easements.

THESE DESIGNS AND DRAWINGS ARE COPYRIGH AND ARE NOT TO BE USED OR REPRODUCED WITHOUT THE WRITTEN PERMISSION OF VERIS

Data Sources Cadastral Boundaries 30109-LC-Master(CW) FS94 2014.dwg

Engineering Design

FLAGSTONE - BASE - STAGE 5A 5B - DISCLOSURE

INFO - 27 01 2022.dwg

Final Surface Contours

FLAGSTONE - BASE - STAGE 5A 5B - DISCLOSURE

INFO - 27 01 2022.dwg

Depth of Fill

ELACSTONE - DEDTH PANCE CONTOLIRS

Locality: FLAGSTONE LOGAN CITY COUNCI Local Authority:

Horizontal Meridian: MGA, Zone 56 Vertical Level Datum: AHD D 1:250 @ A4 Designed: Peak Urban

BK 11/03/2022 DF 11/03/2022 Checked 11 Mar, 2022 Plot Date:

Computer File Ref: 30109-St5Bi-DP-(A).dwg

DISCLOSURE PLAN of Proposed LOT 2396 being part of Lot 911

on SP321079







BRISBANE

WHITSUNDAYS

MACKAY

CAIRNS (07) 4252 9400

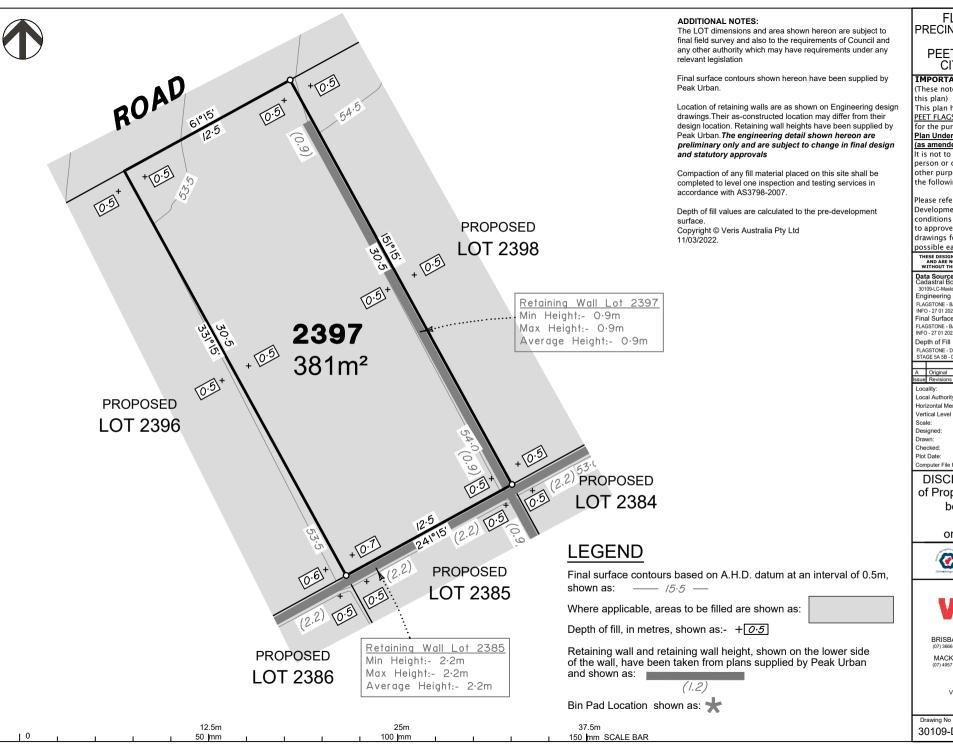
veris.com.au ACN 615 735 727

Veris Australia Pty Ltd

30109-DP-2396

Α

Issue



PEET FLAGSTONE CITY PTY LTD

IMPORTANT NOTES:

(These notes are an integral part of this plan)

This plan has been prepared for PEET FLAGSTONE CITY PTY LTD for the purposes of A Disclosure

Plan Under the Land Sales Act 1984 (as amended).

It is not to be used by any other person or corporation or for any other purposes and is subject to the following limitations:

Please refer to the approved Development Application for conditions relating to the LOT and to approved Operational Works drawings for services location and possible easements.

THESE DESIGNS AND DRAWINGS ARE COPYRIGHT AND ARE NOT TO BE USED OR REPRODUCED WITHOUT THE WRITTEN PERMISSION OF VERIS

Data Sources Cadastral Boundaries

30109-LC-Master(CW) FS94 2014.dwg

Engineering Design

FLAGSTONE - BASE - STAGE 5A 5B - DISCLOSURE INFO - 27 01 2022.dwg

Final Surface Contours

FLAGSTONE - BASE - STAGE 5A 5B - DISCLOSURE

INFO - 27 01 2022.dwg

ELACSTONE - DEDTH PANCE CONTOLIPS -STAGE 5A 5B - DISCLOSURE INFO - 27 01 2022.dwg

Α	Original	11.03.2022	BK	
Issue	Revisions	Date	Drawn	
Loca	ality: FLAGS	FLAGSTONE		

LOGAN CITY COUNCI Local Authority: Horizontal Meridian MGA Zone 56 Vertical Level Datum: AHD D 1:250 @ A4 Designed: Peak Urban

BK 11/03/2022 Checked DF 11/03/2022 11 Mar, 2022 Plot Date: Computer File Ref: 30109-St5Bi-DP-(A).dwg

DISCLOSURE PLAN of Proposed LOT 2397 being part of Lot 911 on SP321079







WHITSUNDAYS

BRISBANE MACKAY

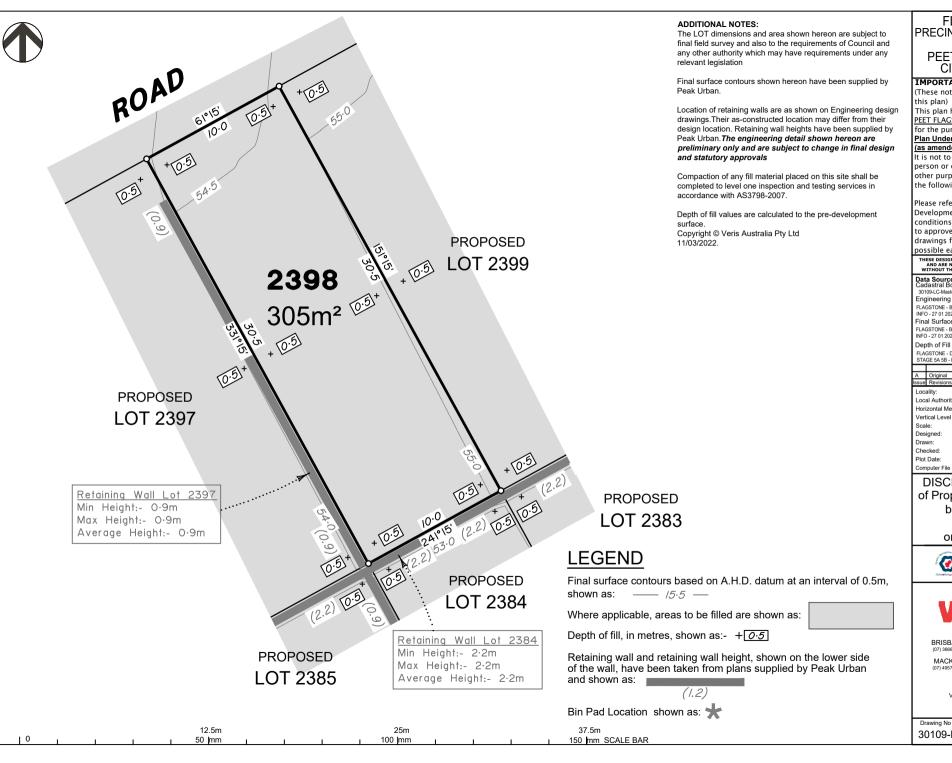
CAIRNS (07) 4252 9400

veris.com.au

ACN 615 735 727 Veris Australia Pty Ltd

Drawing No 30109-DP-2397

Issue Α



PEET FLAGSTONE CITY PTY LTD

IMPORTANT NOTES:

(These notes are an integral part of this plan)

This plan has been prepared for PEET FLAGSTONE CITY PTY LTD for the purposes of A Disclosure

Plan Under the Land Sales Act 1984 (as amended).

It is not to be used by any other person or corporation or for any other purposes and is subject to the following limitations:

Please refer to the approved Development Application for conditions relating to the LOT and to approved Operational Works drawings for services location and possible easements.

THESE DESIGNS AND DRAWINGS ARE COPYRIGH AND ARE NOT TO BE USED OR REPRODUCED WITHOUT THE WRITTEN PERMISSION OF VERIS

Data Sources Cadastral Boundaries

30109-LC-Master(CW) FS94 2014.dwg

Engineering Design

FLAGSTONE - BASE - STAGE 5A 5B - DISCLOSURE INFO - 27 01 2022.dwg

Final Surface Contours

FLAGSTONE - BASE - STAGE 5A 5B - DISCLOSURE INFO - 27 01 2022.dwg

Depth of Fill

ELACSTONE - DEDTH PANCE CONTOLIRS STAGE 5A 5B - DISCLOSURE INFO - 27 01 2022.dwg

Α	Original	11.03.2022	BK
Issue	Revisions	Date	Drawn

Locality: FLAGSTONE Local Authority: LOGAN CITY COUNCIL

Horizontal Meridian: MGA, Zone 56 Vertical Level Datum: AHD D 1:250 @ A4

Peak Urban BK 11/03/2022 DF 11/03/2022 Checked 11 Mar, 2022 Plot Date:

Computer File Ref: 30109-St5Bi-DP-(A).dwg

DISCLOSURE PLAN of Proposed LOT 2398 being part of Lot 911









BRISBANE

WHITSUNDAYS

MACKAY

CAIRNS (07) 4252 9400

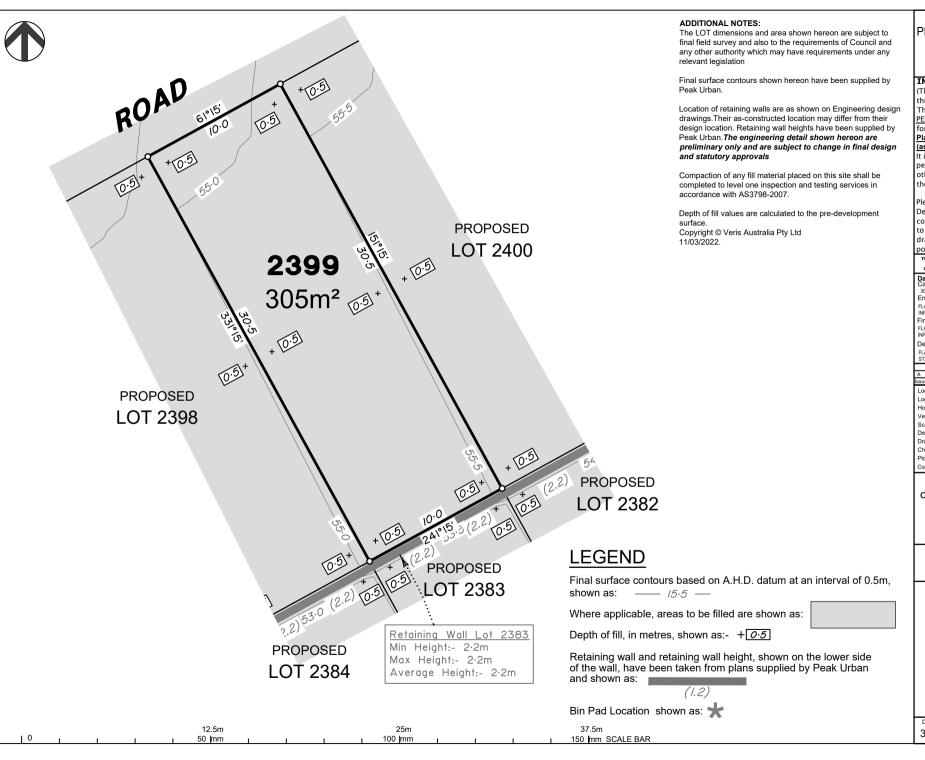
Issue

Α

veris.com.au ACN 615 735 727

Veris Australia Pty Ltd

30109-DP-2398



PEET FLAGSTONE CITY PTY LTD

IMPORTANT NOTES:

(These notes are an integral part of this plan)

This plan has been prepared for PEET FLAGSTONE CITY PTY LTD for the purposes of A Disclosure

Plan Under the Land Sales Act 1984 (as amended).

It is not to be used by any other person or corporation or for any other purposes and is subject to the following limitations:

Please refer to the approved Development Application for conditions relating to the LOT and to approved Operational Works drawings for services location and possible easements.

THESE DESIGNS AND DRAWINGS ARE COPYRIGH AND ARE NOT TO BE USED OR REPRODUCED WITHOUT THE WRITTEN PERMISSION OF VERIS

Data Sources Cadastral Boundaries 30109-LC-Master(CW) FS94 2014.dwg

Engineering Design

FLAGSTONE - BASE - STAGE 5A 5B - DISCLOSURE INFO - 27 01 2022.dwg

Final Surface Contours

FLAGSTONE - BASE - STAGE 5A 5B - DISCLOSURE INFO - 27 01 2022.dwg

Depth of Fill

ELACSTONE - DEDTH PANCE CONTOLIRS STAGE 5A 5B - DISCLOSURE INFO - 27 01 2022.dwg

Α	Original	11.03.2022	BK
Issue	Revisions	Date	Drawn
Loca	ality: FL	AGSTONE	

LOGAN CITY COUNCIL Local Authority: Horizontal Meridian MGA, Zone 56 Vertical Level Datum: AHD D

1:250 @ A4 Designed: Peak Urban BK 11/03/2022 Drawn: DE 11/03/2022 Checked Plot Date:

11 Mar, 2022 Computer File Ref: 30109-St5Bi-DP-(A).dwg

DISCLOSURE PLAN of Proposed LOT 2399 being part of Lot 911

on SP321079







BRISBANE

WHITSUNDAYS

MACKAY

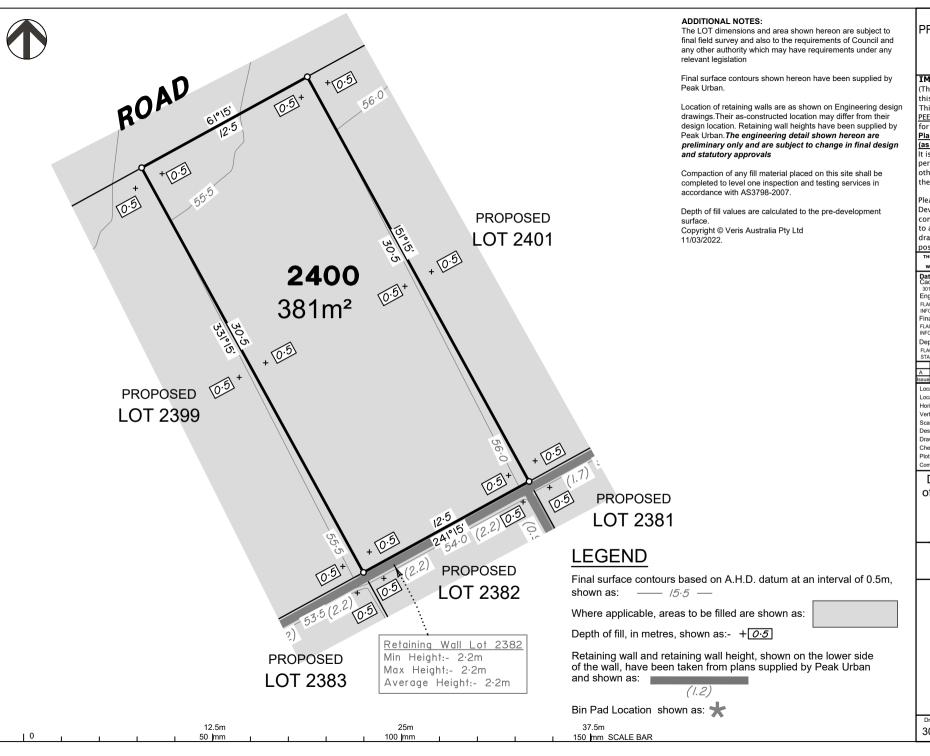
CAIRNS (07) 4252 9400

veris.com.au ACN 615 735 727

Veris Australia Pty Ltd

Drawing No 30109-DP-2399

Issue Α



PEET FLAGSTONE CITY PTY LTD

IMPORTANT NOTES:

(These notes are an integral part of this plan)

This plan has been prepared for PEET FLAGSTONE CITY PTY LTD for the purposes of A Disclosure

Plan Under the Land Sales Act 1984 (as amended).

It is not to be used by any other person or corporation or for any other purposes and is subject to the following limitations:

Please refer to the approved Development Application for conditions relating to the LOT and to approved Operational Works drawings for services location and possible easements.

THESE DESIGNS AND DRAWINGS ARE COPYRIGHT AND ARE NOT TO BE USED OR REPRODUCED WITHOUT THE WRITTEN PERMISSION OF VERIS

Data Sources Cadastral Boundaries 30109-LC-Master(CW) FS94 2014.dwg

Engineering Design

FLAGSTONE - BASE - STAGE 5A 5B - DISCLOSURE INFO - 27 01 2022.dwg

Final Surface Contours

FLAGSTONE - BASE - STAGE 5A 5B - DISCLOSURE INFO - 27 01 2022.dwg

Depth of Fill

ELACSTONE - DEDTH PANCE CONTOLIRS STAGE 5A 5B - DISCLOSURE INFO - 27 01 2022.dwg

Locality: FLAGSTONE

LOGAN CITY COUNCI Local Authority: Horizontal Meridian: MGA, Zone 56 Vertical Level Datum: AHD D

1:250 @ A4 Designed: Peak Urban BK 11/03/2022 Drawn: DE 11/03/2022 Checked Plot Date:

11 Mar, 2022 Computer File Ref: 30109-St5Bi-DP-(A).dwg

DISCLOSURE PLAN of Proposed LOT 2400 being part of Lot 911









BRISBANE

WHITSUNDAYS CAIRNS

(07) 4252 9400

Issue

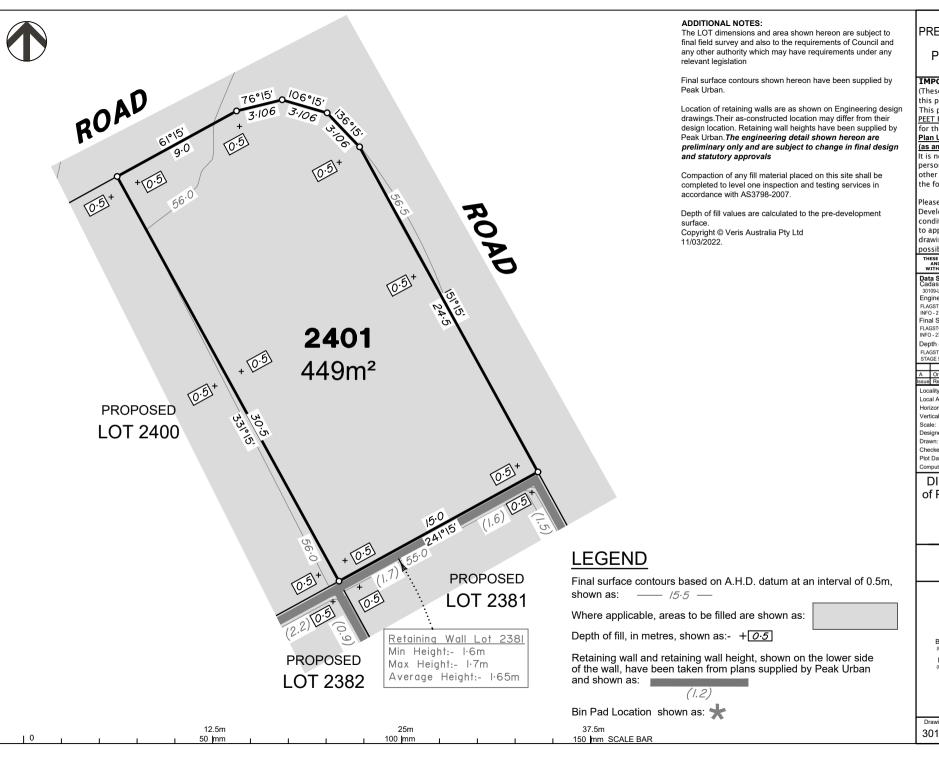
Α

MACKAY

veris.com.au ACN 615 735 727 Veris Australia Pty Ltd

Drawing No

30109-DP-2400



PEET FLAGSTONE CITY PTY LTD

IMPORTANT NOTES:

(These notes are an integral part of this plan)

This plan has been prepared for PEET FLAGSTONE CITY PTY LTD for the purposes of A Disclosure

Plan Under the Land Sales Act 1984 (as amended).

It is not to be used by any other person or corporation or for any other purposes and is subject to the following limitations:

Please refer to the approved Development Application for conditions relating to the LOT and to approved Operational Works drawings for services location and possible easements.

THESE DESIGNS AND DRAWINGS ARE COPYRIGHT AND ARE NOT TO BE USED OR REPRODUCED WITHOUT THE WRITTEN PERMISSION OF VERIS

Data Sources Cadastral Boundaries

30109-LC-Master(CW) FS94 2014.dwg

Engineering Design

FLAGSTONE - BASE - STAGE 5A 5B - DISCLOSURE INFO - 27 01 2022.dwg

Final Surface Contours

FLAGSTONE - BASE - STAGE 5A 5B - DISCLOSURE INFO - 27 01 2022.dwg

Depth of Fill

ELACSTONE - DEDTH PANCE CONTOLIPS -

STAGE 5A 5B - DISCLOSURE INFO - 27 01 2022.dwg

Α	Original		11.03.2022	BK
Issue	Revisions		Date	Drawn
Loca	ality:	FLAGS	TONE	

Local Authority: LOGAN CITY COUNCI Horizontal Meridian MGA, Zone 56 Vertical Level Datum: AHD D

1:250 @ A4 Designed: Peak Urban BK 11/03/2022 DF 11/03/2022 Checked

11 Mar, 2022 Plot Date: Computer File Ref: 30109-St5Bi-DP-(A).dwg

DISCLOSURE PLAN of Proposed LOT 2401 being part of Lot 911 on SP321079









BRISBANE

WHITSUNDAYS CAIRNS (07) 4252 9400

MACKAY

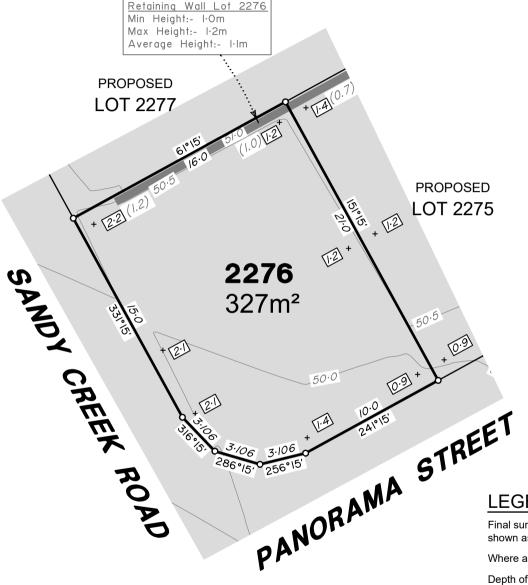
veris.com.au ACN 615 735 727

Veris Australia Pty Ltd

Drawing No 30109-DP-2401

Issue Α





25m

100 **|**mm

12.5m

50 mm

ADDITIONAL NOTES:

The LOT dimensions and area shown hereon are subject to final field survey and also to the requirements of Council and any other authority which may have requirements under any relevant legislation

Final surface contours shown hereon have been supplied by Colliers.

Location of retaining walls are as shown on Engineering design drawings. Their as-constructed location may differ from their design location. Retaining wall heights have been supplied by Colliers. The engineering detail shown hereon are preliminary only and are subject to change in final design and statutory approvals

Compaction of any fill material placed on this site shall be completed to level one inspection and testing services in accordance with AS3798-2007.

Depth of fill values are calculated to the pre-development

Copyright © Veris Australia Ptv Ltd 11/05/2023.

FLAGSTONE PRECINCT 1 STAGE 5B(i)

PEET FLAGSTONE CITY PTY LTD

IMPORTANT NOTES:

(These notes are an integral part of this plan)

This plan has been prepared for PEET FLAGSTONE CITY PTY LTD for the purposes of A Disclosure

Plan Under the Land Sales Act 1984 (as amended).

It is not to be used by any other person or corporation or for any other purposes and is subject to the following limitations:

Please refer to the approved Development Application for conditions relating to the LOT and to approved Operational Works drawings for services location and possible easements.

THESE DESIGNS AND DRAWINGS ARE COPYRIGHT AND ARE NOT TO BE USED OR REPRODUCED WITHOUT THE WRITTEN PERMISSION OF VERIS

Data Sources Cadastral Boundaries 30109-LC-Master(CW) FS94 2014.dwg

Engineering Design

FLAGSTONE - BASE - STAGE 5A 5B - DISCLOSURE INFO - 27 01 2022.dwg

Final Surface Contours

FLAGSTONE - BASE - STAGE 5A 5B - DISCLOSURE

INFO - 27 01 2022.dwg

Depth of Fill

ELACSTONE - DEDTH DANCE CONTOLIDS -STAGE 5A 5B - DISCLOSURE INFO - 27 01 2022.dwg

В	Retaining Wall Detail Update	11.05.2023	BK
Α	Original	11.03.2022	BK
Issue	Revisions	Date	Drawn

Locality: FLAGSTONE

LOGAN CITY COUNCIL Local Authority: Horizontal Meridian: MGA. Zone 56

Vertical Level Datum: AHD D 1:250 @ A4 Scale:

Designed: Colliers BK 11/03/2022 Drawn:

Checked: DE 11/03/2022 11 May, 2023 Plot Date:

Computer File Ref: 30109-St5Bi-DP-(B).dwg

DISCLOSURE PLAN of Proposed LOT 2276 being part of

Lot 911 on SP333235







BRISBANE WHITSUNDAYS (07) 3666 4700

MACKAY

CAIRNS (07) 4252 9400

veris.com.au ACN 615 735 727

Veris Australia Pty Ltd

В

Drawing No 30109-DP-2276

LEGEND

Final surface contours based on A.H.D. datum at an interval of 0.5m, shown as: —— /5.5 —

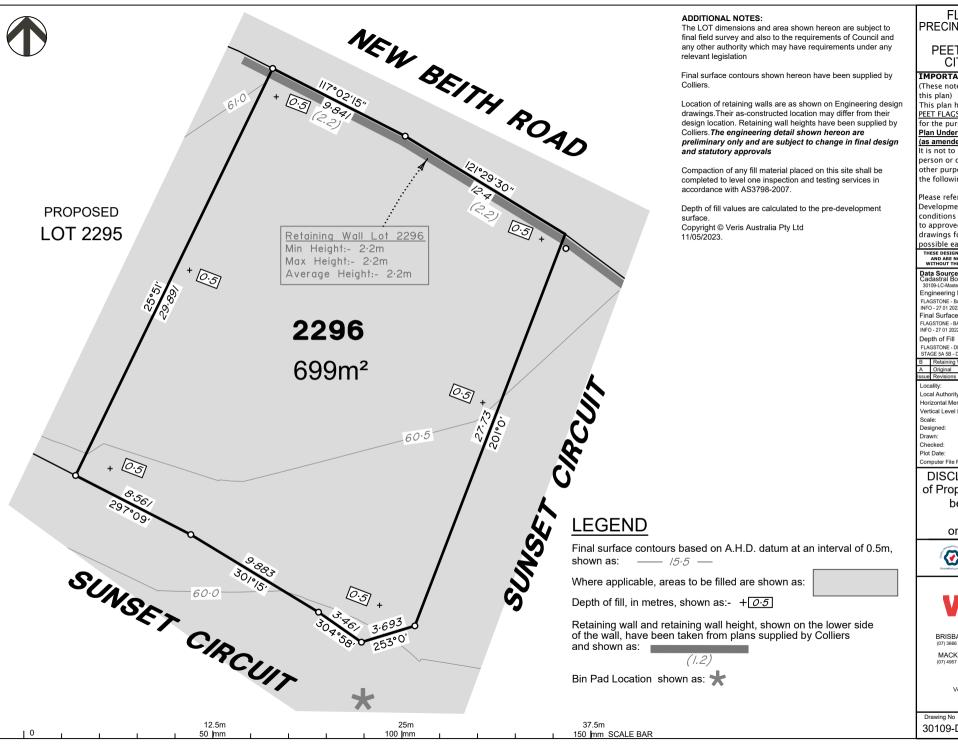
Where applicable, areas to be filled are shown as:

Depth of fill. in metres, shown as:- $+ \boxed{0.5}$

Retaining wall and retaining wall height, shown on the lower side of the wall, have been taken from plans supplied by Colliers and shown as:

Bin Pad Location shown as:

150 mm SCALE BAR



PEET FLAGSTONE CITY PTY LTD

IMPORTANT NOTES:

(These notes are an integral part of this plan)

This plan has been prepared for PEET FLAGSTONE CITY PTY LTD for the purposes of A Disclosure

Plan Under the Land Sales Act 1984 (as amended).

It is not to be used by any other person or corporation or for any other purposes and is subject to the following limitations:

Please refer to the approved Development Application for conditions relating to the LOT and to approved Operational Works drawings for services location and possible easements.

THESE DESIGNS AND DRAWINGS ARE COPYRIGHT AND ARE NOT TO BE USED OR REPRODUCED WITHOUT THE WRITTEN PERMISSION OF VERIS

Data Sources Cadastral Boundaries 30109-LC-Master(CW) FS94 2014.dwg

Engineering Design

FLAGSTONE - BASE - STAGE 5A 5B - DISCLOSURE INFO - 27 01 2022.dwg

Final Surface Contours

FLAGSTONE - BASE - STAGE 5A 5B - DISCLOSURE

INFO - 27 01 2022.dwg

ELACSTONE - DEDTH PANCE CONTOLIPS -STAGE 5A 5B - DISCLOSURE INFO - 27 01 2022.dwg

	В	Retaining Wall Detail Update	11.05.2023	BK
	Α	Original	11.03.2022	BK
	Issue	Revisions	Date	Draw

FLAGSTONE Local Authority: LOGAN CITY COUNCIL Horizontal Meridian: MGA. Zone 56

Vertical Level Datum: AHD D 1:250 @ A4 Scale:

Designed: Colliers BK 11/03/2022 Drawn:

DE 11/03/2022 Checked 11 May, 2023 Plot Date: Computer File Ref: 30109-St5Bi-DP-(B).dwg

DISCLOSURE PLAN of Proposed LOT 2296 being part of Lot 911

on SP333235









BRISBANE (07) 3666 4700


WHITSUNDAYS CAIRNS (07) 4252 9400

В

MACKAY

veris.com.au ACN 615 735 727 Veris Australia Pty Ltd

Drawing No 30109-DP-2296



PEET FLAGSTONE CITY PTY LTD

(These notes are an integral part of

This plan has been prepared for PEET FLAGSTONE CITY PTY LTD for the purposes of A Disclosure

Plan Under the Land Sales Act 1984

It is not to be used by any other person or corporation or for any other purposes and is subject to the following limitations:

Please refer to the approved Development Application for conditions relating to the LOT and to approved Operational Works drawings for services location and possible easements.

THESE DESIGNS AND DRAWINGS ARE COPYRIGHT AND ARE NOT TO BE USED OR REPRODUCED WITHOUT THE WRITTEN PERMISSION OF VERIS

FLAGSTONE - BASE - STAGE 5A 5B - DISCLOSURE

Final Surface Contours

FLAGSTONE - BASE - STAGE 5A 5B - DISCLOSURE

STAGE 5A 5B - DISCLOSURE INFO - 27 01 2022.dwg

В	Retaining Wall Detail Update	11.05.2023	BK
Α	Original	11.03.2022	BK
Issue	Revisions	Date	Drawn

FLAGSTONE

LOGAN CITY COUNCIL MGA. Zone 56

Vertical Level Datum: AHD D 1:250 @ A4

Colliers BK 11/03/2022

DE 11/03/2022 11 May, 2023

Computer File Ref: 30109-St5Bi-DP-(B).dwg

DISCLOSURE PLAN of Proposed LOT 2315 being part of Lot 911

on SP333235









WHITSUNDAYS

MACKAY

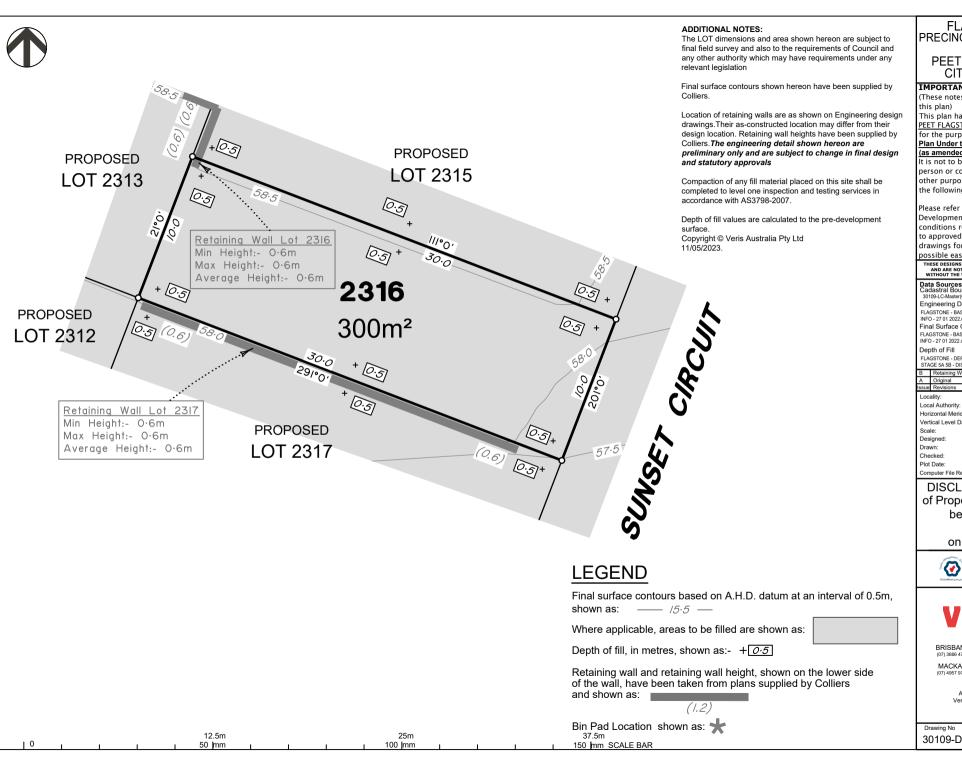
CAIRNS (07) 4252 9400

veris.com.au ACN 615 735 727

Veris Australia Pty Ltd

30109-DP-2315

В



PEET FLAGSTONE CITY PTY LTD

IMPORTANT NOTES:

(These notes are an integral part of this plan)

This plan has been prepared for PEET FLAGSTONE CITY PTY LTD for the purposes of A Disclosure

Plan Under the Land Sales Act 1984 (as amended).

It is not to be used by any other person or corporation or for any other purposes and is subject to the following limitations:

Please refer to the approved Development Application for conditions relating to the LOT and to approved Operational Works drawings for services location and possible easements.

THESE DESIGNS AND DRAWINGS ARE COPYRIGHT AND ARE NOT TO BE USED OR REPRODUCED WITHOUT THE WRITTEN PERMISSION OF VERIS

Data Sources Cadastral Boundaries 30109-LC-Master(CW) FS94 2014.dwg

Engineering Design

FLAGSTONE - BASE - STAGE 5A 5B - DISCLOSURE INFO - 27 01 2022.dwg

Final Surface Contours

FLAGSTONE - BASE - STAGE 5A 5B - DISCLOSURE

INFO - 27 01 2022.dwg

Depth of Fill

ELACSTONE - DEDTH DANCE CONTOLIPS -

STAGE 5A 5B - DISCLOSURE INFO - 27 01 2022.dwg

	Retaining Wall Detail Update		
Α	Original	11.03.2022	BK
legue	Revisions	Date	Draw

FLAGSTONE

LOGAN CITY COUNCIL Horizontal Meridian: MGA. Zone 56

Vertical Level Datum: AHD D 1:250 @ A4

Designed: Colliers BK 11/03/2022 Drawn:

Checked: DE 11/03/2022

11 May, 2023 Plot Date: Computer File Ref: 30109-St5Bi-DP-(B).dwg

DISCLOSURE PLAN of Proposed LOT 2316 being part of

Lot 911 on SP333235









BRISBANE

WHITSUNDAYS

CAIRNS

(07) 4252 9400

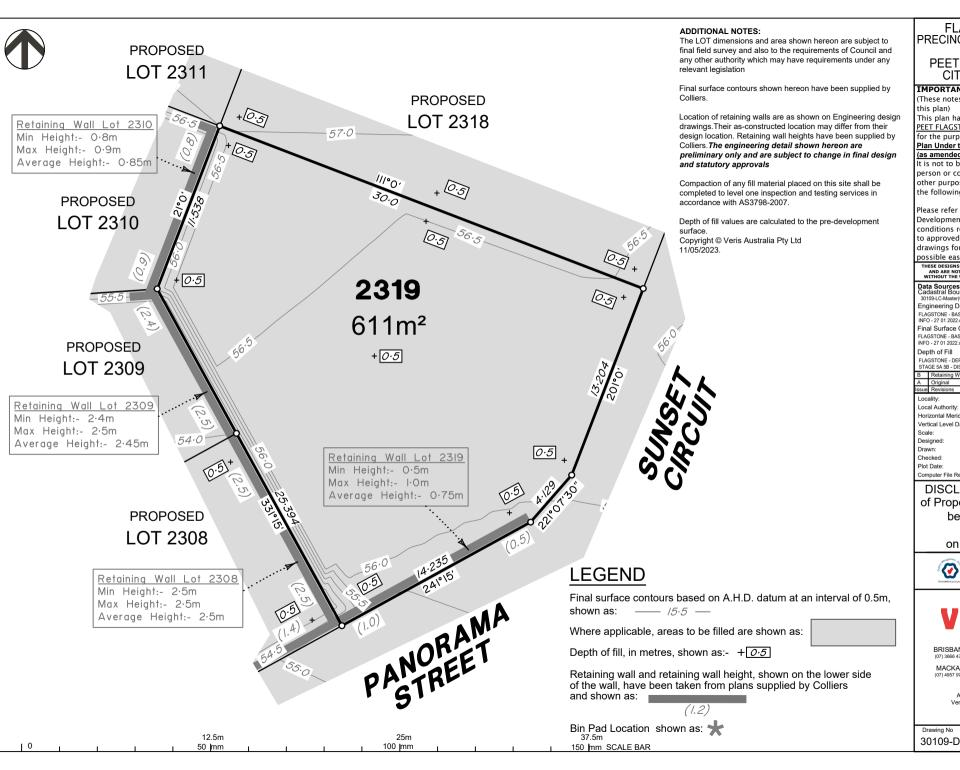
MACKAY

veris.com.au

ACN 615 735 727 Veris Australia Pty Ltd

Drawing No 30109-DP-2316

В



PEET FLAGSTONE CITY PTY LTD

IMPORTANT NOTES:

(These notes are an integral part of this plan)

This plan has been prepared for PEET FLAGSTONE CITY PTY LTD for the purposes of A Disclosure

Plan Under the Land Sales Act 1984 (as amended).

It is not to be used by any other person or corporation or for any other purposes and is subject to the following limitations:

Please refer to the approved Development Application for conditions relating to the LOT and to approved Operational Works drawings for services location and possible easements.

THESE DESIGNS AND DRAWINGS ARE COPYRIGHT AND ARE NOT TO BE USED OR REPRODUCED WITHOUT THE WRITTEN PERMISSION OF VERIS

Data Sources Cadastral Boundaries 30109-LC-Master(CW) FS94 2014.dwg

Engineering Design

FLAGSTONE - BASE - STAGE 5A 5B - DISCLOSURE INFO - 27 01 2022 dwg

Final Surface Contours

FLAGSTONE - BASE - STAGE 5A 5B - DISCLOSURE

INFO - 27 01 2022.dwg

Depth of Fill

ELAGSTONE - DEDTH PANGE CONTOLIPS -

STAGE 5A 5B - DISCLOSURE INFO - 27 01 2022.dwg

В	Retaining Wall Detail Update	11.05.2023	BK
Α	Original	11.03.2022	BK
Issue	Revisions	Date	Drav

Locality: FLAGSTONE

LOGAN CITY COUNCIL Horizontal Meridian: MGA. Zone 56

Vertical Level Datum: AHD D 1:250 @ A4

Designed: Colliers BK 11/03/2022

Checked: DE 11/03/2022

11 May, 2023 Plot Date:

Computer File Ref: 30109-St5Bi-DP-(B).dwg DISCLOSURE PLAN of Proposed LOT 2319

being part of Lot 911

on SP333235







BRISBANE

WHITSUNDAYS

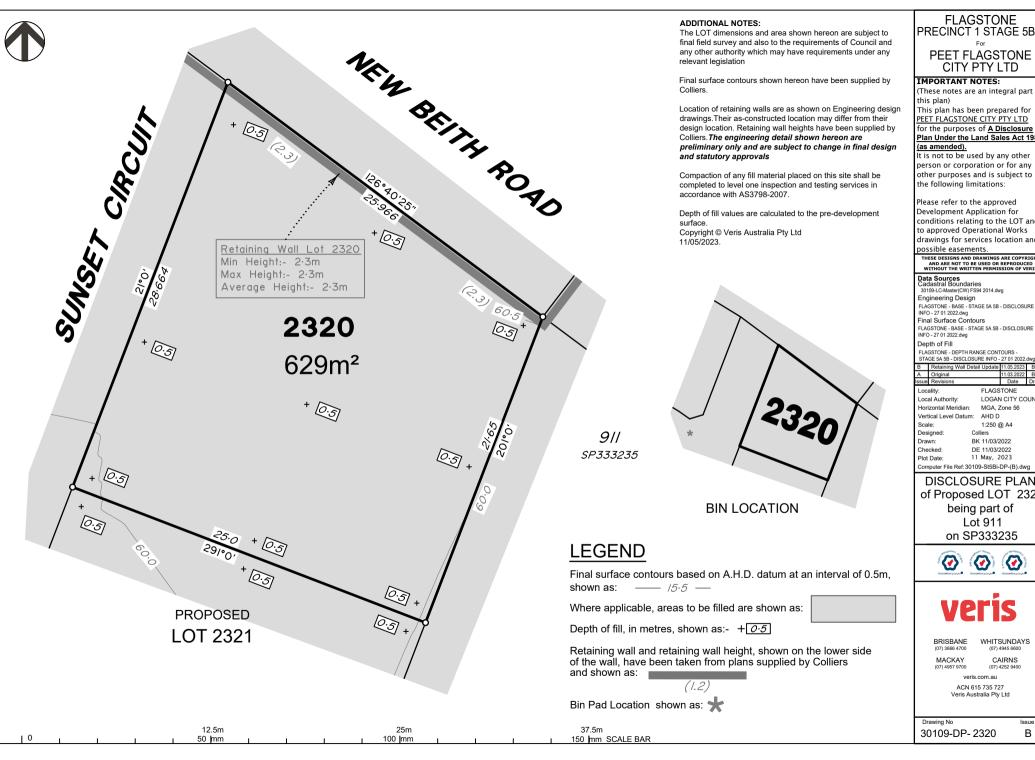
MACKAY

CAIRNS (07) 4252 9400

veris.com.au

ACN 615 735 727 Veris Australia Pty Ltd

Drawing No 30109-DP-2319



PEET FLAGSTONE CITY PTY LTD

IMPORTANT NOTES:

(These notes are an integral part of this plan)

This plan has been prepared for PEET FLAGSTONE CITY PTY LTD

for the purposes of A Disclosure Plan Under the Land Sales Act 1984 (as amended).

It is not to be used by any other person or corporation or for any other purposes and is subject to the following limitations:

Please refer to the approved Development Application for conditions relating to the LOT and to approved Operational Works drawings for services location and possible easements.

THESE DESIGNS AND DRAWINGS ARE COPYRIGHT AND ARE NOT TO BE USED OR REPRODUCED WITHOUT THE WRITTEN PERMISSION OF VERIS

Data Sources Cadastral Boundaries 30109-LC-Master(CW) FS94 2014.dwg

Engineering Design

FLAGSTONE - BASE - STAGE 5A 5B - DISCLOSURE INFO - 27 01 2022.dwg

Final Surface Contours

FLAGSTONE - BASE - STAGE 5A 5B - DISCLOSURE

ELACSTONE - DEPTH PANCE CONTOLIPS

A Original Locality: FLAGSTONE LOGAN CITY COUNCIL

Horizontal Meridian: MGA. Zone 56 Vertical Level Datum: AHD D

1:250 @ A4 Colliers BK 11/03/2022

DE 11/03/2022 11 May, 2023 Computer File Ref: 30109-St5Bi-DP-(B).dwg

DISCLOSURE PLAN of Proposed LOT 2320 being part of Lot 911 on SP333235









BRISBANE

WHITSUNDAYS CAIRNS

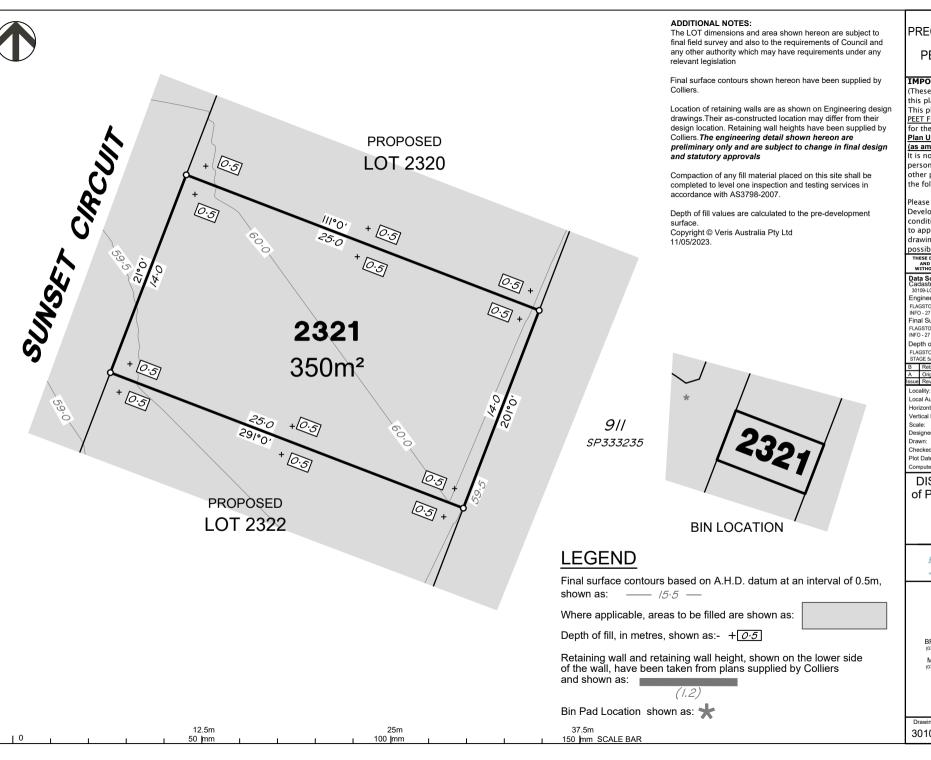
MACKAY

(07) 4252 9400 veris.com.au

ACN 615 735 727 Veris Australia Pty Ltd

Drawing No 30109-DP-2320

В



PEET FLAGSTONE CITY PTY LTD

IMPORTANT NOTES:

(These notes are an integral part of this plan)

This plan has been prepared for PEET FLAGSTONE CITY PTY LTD for the purposes of A Disclosure

Plan Under the Land Sales Act 1984 (as amended).

It is not to be used by any other person or corporation or for any other purposes and is subject to the following limitations:

Please refer to the approved Development Application for conditions relating to the LOT and to approved Operational Works drawings for services location and possible easements.

THESE DESIGNS AND DRAWINGS ARE COPYRIGHT AND ARE NOT TO BE USED OR REPRODUCED WITHOUT THE WRITTEN PERMISSION OF VERIS

Data Sources Cadastral Boundaries 30109-LC-Master(CW) FS94 2014.dwg

Engineering Design

FLAGSTONE - BASE - STAGE 5A 5B - DISCLOSURE INFO - 27 01 2022.dwg

Final Surface Contours

FLAGSTONE - BASE - STAGE 5A 5B - DISCLOSURE

INFO - 27 01 2022.dwg Depth of Fill

ELACSTONE - DEDTH DANCE CONTOLIPS -

STAGE 5A 5B - DISCLOSURE INFO - 27 01 2022.dwg

В	Retaining Wall Detail Update	11.05.2023	BK
Α	Original	11.03.2022	BK
Issue	Revisions	Date	Drawn

FLAGSTONE

Local Authority: LOGAN CITY COUNCIL Horizontal Meridian: MGA. Zone 56

Vertical Level Datum: AHD D 1:250 @ A4

Designed: Colliers BK 11/03/2022

Checked: DE 11/03/2022

11 May, 2023 Plot Date: Computer File Ref: 30109-St5Bi-DP-(B).dwg

DISCLOSURE PLAN of Proposed LOT 2321 being part of Lot 911

on SP333235









BRISBANE

WHITSUNDAYS CAIRNS

(07) 4252 9400

MACKAY

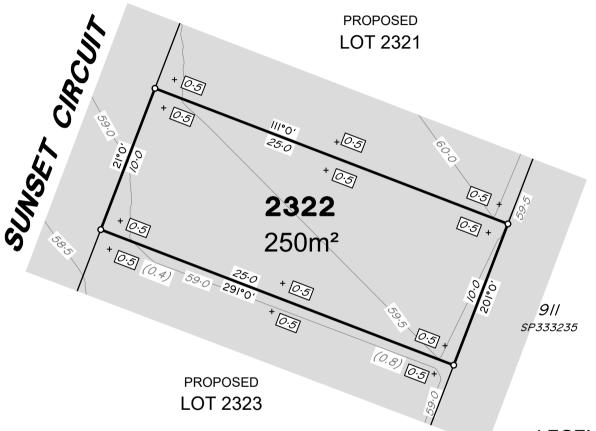
veris.com.au

ACN 615 735 727 Veris Australia Pty Ltd

Drawing No 30109-DP-2321

В





ADDITIONAL NOTES:

The LOT dimensions and area shown hereon are subject to final field survey and also to the requirements of Council and any other authority which may have requirements under any relevant legislation

Final surface contours shown hereon have been supplied by Colliers.

Location of retaining walls are as shown on Engineering design drawings. Their as-constructed location may differ from their design location. Retaining wall heights have been supplied by Colliers. The engineering detail shown hereon are preliminary only and are subject to change in final design and statutory approvals

Compaction of any fill material placed on this site shall be completed to level one inspection and testing services in accordance with AS3798-2007.

Depth of fill values are calculated to the pre-development

Copyright © Veris Australia Ptv Ltd 11/05/2023.

FLAGSTONE PRECINCT 1 STAGE 5B(i)

PEET FLAGSTONE CITY PTY LTD

IMPORTANT NOTES:

(These notes are an integral part of this plan)

This plan has been prepared for PEET FLAGSTONE CITY PTY LTD for the purposes of A Disclosure

Plan Under the Land Sales Act 1984 (as amended).

It is not to be used by any other person or corporation or for any other purposes and is subject to the following limitations:

Please refer to the approved Development Application for conditions relating to the LOT and to approved Operational Works drawings for services location and possible easements.

THESE DESIGNS AND DRAWINGS ARE COPYRIGHT AND ARE NOT TO BE USED OR REPRODUCED WITHOUT THE WRITTEN PERMISSION OF VERIS

Data Sources Cadastral Boundaries 30109-LC-Master(CW) FS94 2014.dwg

Engineering Design

FLAGSTONE - BASE - STAGE 5A 5B - DISCLOSURE INFO - 27 01 2022.dwg

Final Surface Contours

FLAGSTONE - BASE - STAGE 5A 5B - DISCLOSURE

INFO - 27 01 2022.dwg Depth of Fill

FLAGSTONE - DEPTH RANGE CONTOURS -

	Š	OF 3M 3B - DIOCEOSOIVE IN O -	27 01 2022.	uwy
	В	Retaining Wall Detail Update	11.05.2023	BK
			11.03.2022	BK
	leeua	Pavisions	Date	Drawn

Locality: FLAGSTONE Local Authority: LOGAN CITY COUNCIL

Horizontal Meridian: MGA. Zone 56 Vertical Level Datum: AHD D

1:250 @ A4 Scale: Designed: Colliers BK 11/03/2022 Drawn:

Checked: DE 11/03/2022 11 May, 2023 Plot Date: Computer File Ref: 30109-St5Bi-DP-(B).dwg

DISCLOSURE PLAN of Proposed LOT 2322 being part of Lot 911

on SP333235









BRISBANE

WHITSUNDAYS

MACKAY

CAIRNS (07) 4252 9400 veris.com.au

В

ACN 615 735 727 Veris Australia Pty Ltd

Drawing No

30109-DP-2322

LEGEND

Final surface contours based on A.H.D. datum at an interval of 0.5m, shown as: —— /5.5 —

Where applicable, areas to be filled are shown as:

Depth of fill, in metres, shown as:- $+ \boxed{0.5}$

Retaining wall and retaining wall height, shown on the lower side of the wall, have been taken from plans supplied by Colliers and shown as:

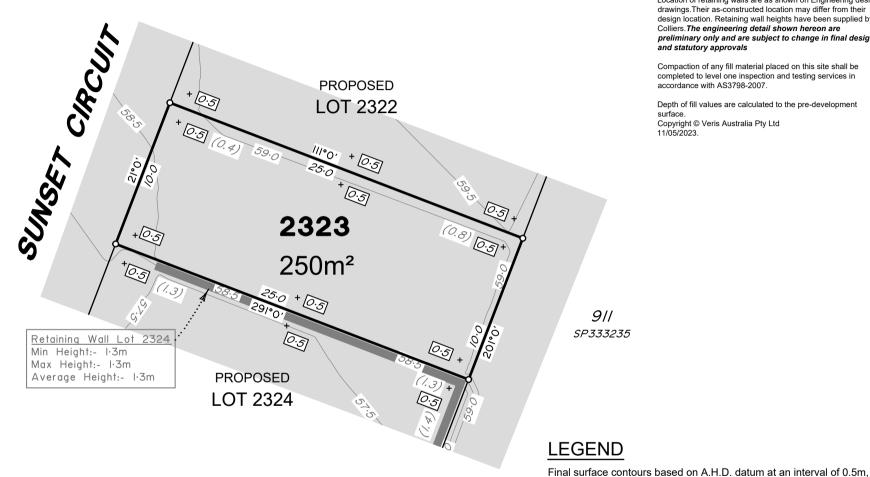
Bin Pad Location shown as:

150 mm SCALE BAR

12.5m 50 mm

25m 100 **|**mm





12.5m

50 mm

ADDITIONAL NOTES:

The LOT dimensions and area shown hereon are subject to final field survey and also to the requirements of Council and any other authority which may have requirements under any relevant legislation

Final surface contours shown hereon have been supplied by Colliers.

Location of retaining walls are as shown on Engineering design drawings. Their as-constructed location may differ from their design location. Retaining wall heights have been supplied by Colliers. The engineering detail shown hereon are preliminary only and are subject to change in final design and statutory approvals

Compaction of any fill material placed on this site shall be completed to level one inspection and testing services in accordance with AS3798-2007.

Depth of fill values are calculated to the pre-development

Copyright © Veris Australia Ptv Ltd 11/05/2023.

FLAGSTONE PRECINCT 1 STAGE 5B(i)

PEET FLAGSTONE CITY PTY LTD

IMPORTANT NOTES:

(These notes are an integral part of this plan)

This plan has been prepared for PEET FLAGSTONE CITY PTY LTD for the purposes of A Disclosure

Plan Under the Land Sales Act 1984 (as amended).

It is not to be used by any other person or corporation or for any other purposes and is subject to the following limitations:

Please refer to the approved Development Application for conditions relating to the LOT and to approved Operational Works drawings for services location and possible easements.

THESE DESIGNS AND DRAWINGS ARE COPYRIGHT AND ARE NOT TO BE USED OR REPRODUCED WITHOUT THE WRITTEN PERMISSION OF VERIS

Data Sources Cadastral Boundaries 30109-LC-Master(CW) FS94 2014.dwg

Engineering Design

FLAGSTONE - BASE - STAGE 5A 5B - DISCLOSURE INFO - 27 01 2022.dwg

Final Surface Contours

FLAGSTONE - BASE - STAGE 5A 5B - DISCLOSURE

INFO - 27 01 2022.dwg Depth of Fill

FLAGSTONE - DEPTH RANGE CONTOURS -

			5
В	Retaining Wall Detail Update	11.05.2023	BK
Α	Original	11.03.2022	BK
	Deviates	D-t-	D

Locality: FLAGSTONE LOGAN CITY COUNCIL Local Authority:

Horizontal Meridian: MGA. Zone 56

Vertical Level Datum: AHD D 1:250 @ A4 Scale:

Designed: Colliers BK 11/03/2022 Drawn:

DE 11/03/2022 Checked 11 May, 2023

Plot Date: Computer File Ref: 30109-St5Bi-DP-(B).dwg

DISCLOSURE PLAN of Proposed LOT 2323 being part of

Lot 911 on SP333235







BRISBANE

WHITSUNDAYS

(07) 4252 9400 veris.com.au

В

ACN 615 735 727 Veris Australia Pty Ltd

Drawing No





MACKAY CAIRNS

30109-DP-2323

and shown as:

Bin Pad Location shown as: 🖈

shown as: —— /5.5 —

Where applicable, areas to be filled are shown as: Depth of fill, in metres, shown as:- $+ \boxed{0.5}$

Retaining wall and retaining wall height, shown on the lower side

of the wall, have been taken from plans supplied by Colliers

25m 100 **|**mm 150 mm SCALE BAR