

**SEE INSET** 943 SP331519 944 SP331519 945 SP331519 STREET 946 SP331519 947 SP331519 948 SP331519 MALLEE 949 SP331519

Plan of ADAC Survey Data

Project Name: Eden's Crossing Estate - Stage 29 Description: Subdivision

Works Approval ID: 22-PNT-55208 Receiver: Urban Utilities Construction date: 2023-08-18 Status: As Constructed

ADAC version: 5.0.1 Horizontal coordinates: MGA zone 56 (GDA2020)

Vertical datum: AHD derived

Notes: Vertical Origin: PM203676, RL 74.071 Surveyor: Saunders Havill Group (Reg ID 4611)

Engineer: KN Group

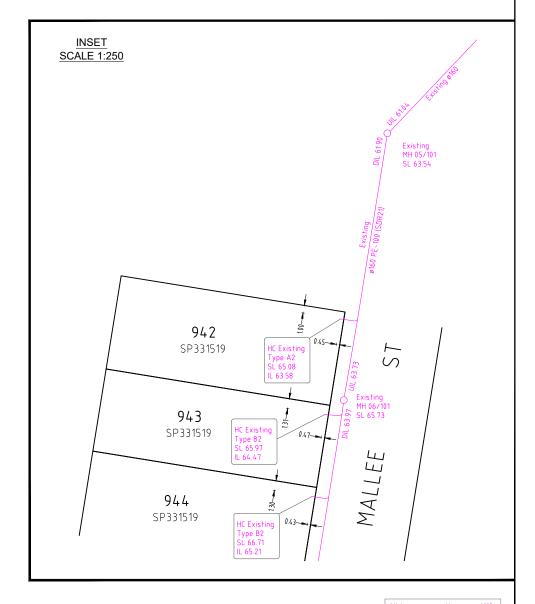
Note: See ADAC xml file for full attribute information

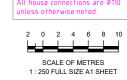
## REGISTERED SURVEYOR'S CERTIFICATION

EDEN'S CROSSING - STAGE 29

Saunders Havill Group Pty Ltd, Registered Surveyor, hereby certify that the vertical and horizontal locations and dimensions shown on this plan are a true and correct record and were located by survey.

M. Kleine \_\_\_\_\_ Authorised Signatory Reg. Surveyor No. 4611 Date: 21-11-2023





Δ1									
							DRAWN	CM	23/08/2023
							CHECKED	CU	28/08/2023
	Α	21/11/2023	Original Issue				APPROVED		
	REV NO	DATE	REVISION PURPOSE / DESCRIPTION	DRAWN	RPEQ	RPEQ No		INITIALS	DATE





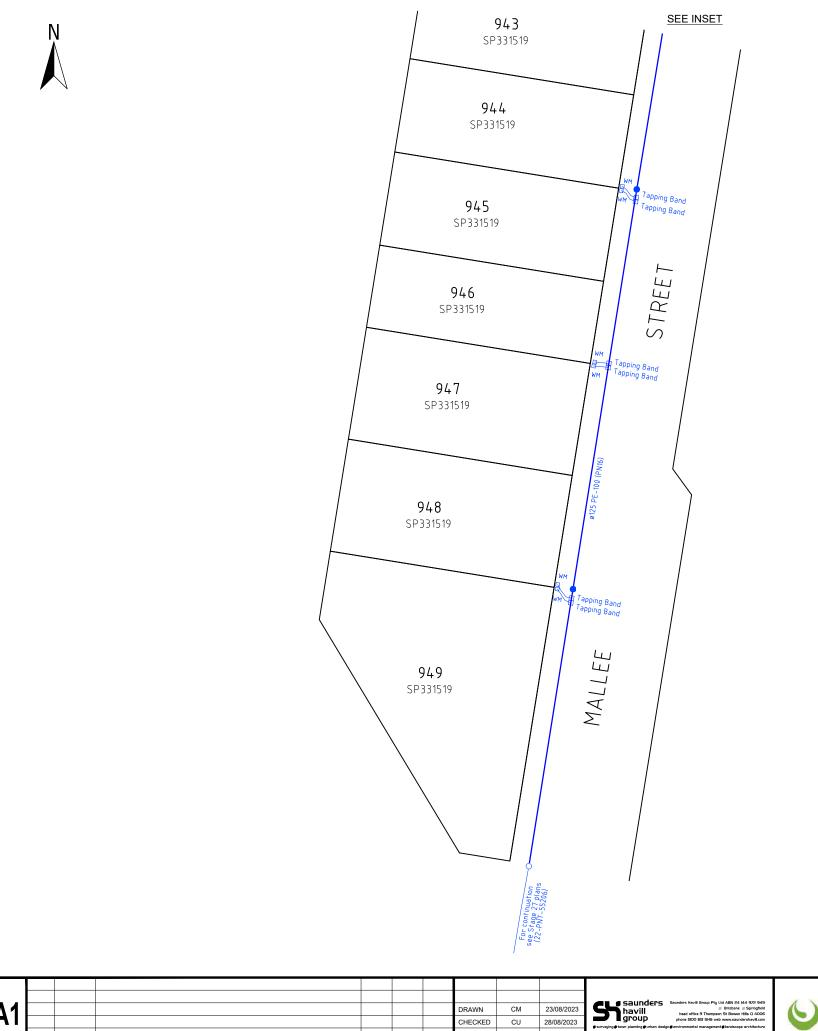
EDEN'S CROSSING ESTATE - STAGE 29 MALLEE STREET, REDBANK PLAINS

PLAN OF ADAC SURVEY DATA SEWERAGE RETICULATION 22-PNT-55208

AS CONSTRUCTED SHEET 1 OF 1 SHEETS

Α

DRAWING NO.



Plan of ADAC Survey Data

Project Name: Eden's Crossing Estate - Stage 29 Description: Subdivision Works Approval ID: 22-PNT-55208

Receiver: Urban Utilities Construction date: 2023-08-18 Status: As Constructed

ADAC version: 5.0.1 Horizontal coordinates: MGA zone 56 (GDA2020)

Vertical datum: AHD derived

Notes: Vertical Origin: PM203676, RL 74.071 Surveyor: Saunders Havill Group (Reg ID 4611)

Engineer: KN Group

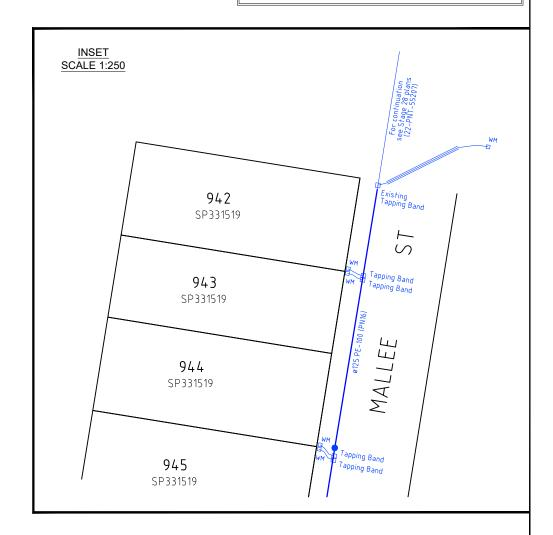
Note: See ADAC xml file for full attribute information

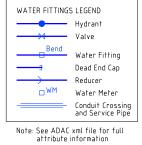
## REGISTERED SURVEYOR'S CERTIFICATION

EDEN'S CROSSING - STAGE 29

Saunders Havill Group Pty Ltd, Registered Surveyor, hereby certify that the vertical and horizontal locations and dimensions shown on this plan are a true and correct record and were located by survey.

M. Kleine
Authorised Signatory Reg. Surveyor No. 4611 Date: 21-11-2023





SCALE OF METRES 1:250 FULL SIZE A1 SHEET

Α

<b>\1</b>										Г
										l
							DRAWN	СМ	23/08/2023	ľ
							CHECKED	CU	28/08/2023	Ľ
	Α	21/11/2023	Original Issue				APPROVED			•
	REV NO	DATE	REVISION PURPOSE / DESCRIPTION	DRAWN	RPEQ	RPEQ No		INITIALS	DATE	-



EDEN'S CROSSING ESTATE - STAGE 29 MALLEE STREET, REDBANK PLAINS

PLAN OF ADAC SURVEY DATA WATER RETICULATION 22-PNT-55208

AS CONSTRUCTED SHEET 1 OF 1 SHEETS

DRAWING NO.