



Brisbane Springfield Rockhampton head office 9 Thompson St Bowen Hills Q 4006 phone 1300 123 SHG web www.saundershavill.com

🏿 surveying 🎜 town planning 🗗 urban design 🗗 environmental management 🗗 landscape architecture

NOT be used for any other purpose, particularly As-constructed purposes. This information is compiled from Design plans only, unless otherwise stated, and therefore is subject to final survey and construction of operational works.

Described as part of Lot 9001 (Restricted) on SP302893 Existing Title Reference: 51192607

Locality of Redbank Plains (Ipswich City Council)

36.76	Finished Surface Design Level						
RL 38.78	Preferred Pad Level						
1.0	Depth of Fill						
(Not all items i shown hereon	n this legend may be relevant to the lot )						
NOTES							
This plan has been prepared from preliminary survey plan (SP302894) and engineering plans & mark-ups provided on the 22/03/2019 by Premise Engineering.							
Lot 670 is restricted to the depth of 15.24 metres below the surface, as defined on the plan M3172.							
Development Approval for reconfiguration of a let							

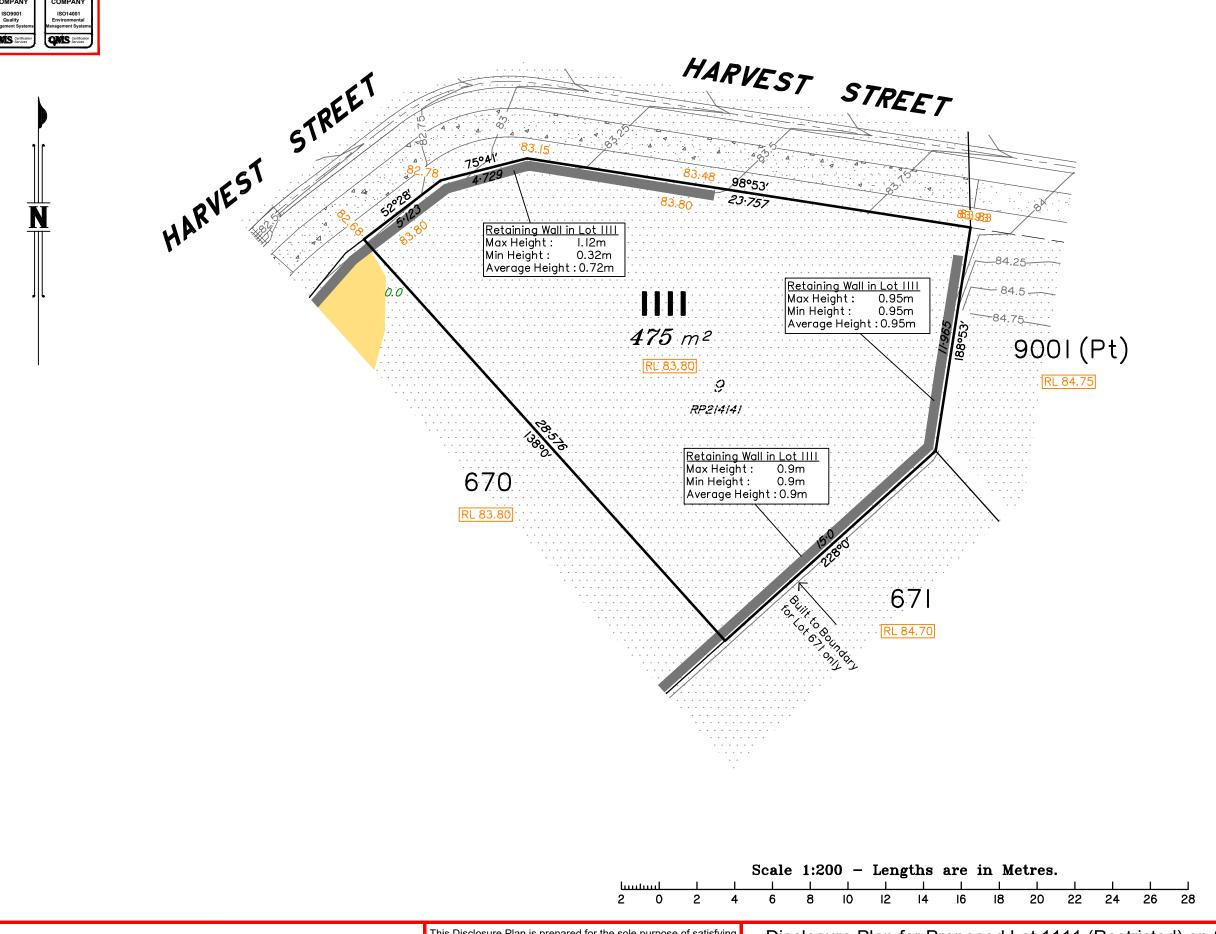
All fill shall be placed and compacted in a

controlled manner so that Level 1 level of responsibility may be achieved and certified as

senss	No.	by	Date	Description				
	Α	TBG	04/06/18	Original Issue				
	В	TBG	30/08/18	Earthworks Update over Stage 14				
Ö	С	TBG	29/03/19	, , ,				
	D	TBG	13/12/19					

Level Datum: AHD der. Origin of Levels: PM203515 RL of Origin: 86.32 Contour Interval: 0.25m

Scale @A3 1: 200



Area of Fill

Area of Cut

Design Contours

Built-to-Boundary Location

Retaining Wall

38.78 Finished Surface Design Level

RL 38.78 Preferred Pad Level

// O Depth of Fill

(Not all items in this legend may be relevant to the lot shown hereon)

### NOTES


This plan has been prepared from preliminary survey plan (SP302894) and engineering plans & mark-ups provided on the 22/03/2019 by Premise Engineering.

Lot 1111 is restricted to the depth of 15.24 metres below the surface, as defined on the plan M3172.

Development Approval for reconfiguration of a lot and material change of use (Application 1489/17/MAMC/B) have been approved by Ipswich City Council (14/12/2018).

Development Approval has been granted for Operational Works for the proposed lot.

All fill shall be placed and compacted in a controlled manner so that Level 1 level of responsibility may be achieved and certified as per AS3798-2007.





Saunders Havill Group Pty Ltd ABN 24 144 972 949
Brisbane Springfield Rockhampton
head office 9 Thompson St Bowen Hills Q 4006
phone 1300 123 SHG web www.saundershavill.com

🏿 surveying 🎜 town planning 🗗 urban design 🗗 environmental management 🗗 landscape architecture

This Disclosure Plan is prepared for the sole purpose of satisfying the Disclosure requirements of the Land Sales Act and SHOULD NOT be used for any other purpose, particularly As-constructed purposes. This information is compiled from Design plans only, unless otherwise stated, and therefore is subject to final survey and construction of operational works.

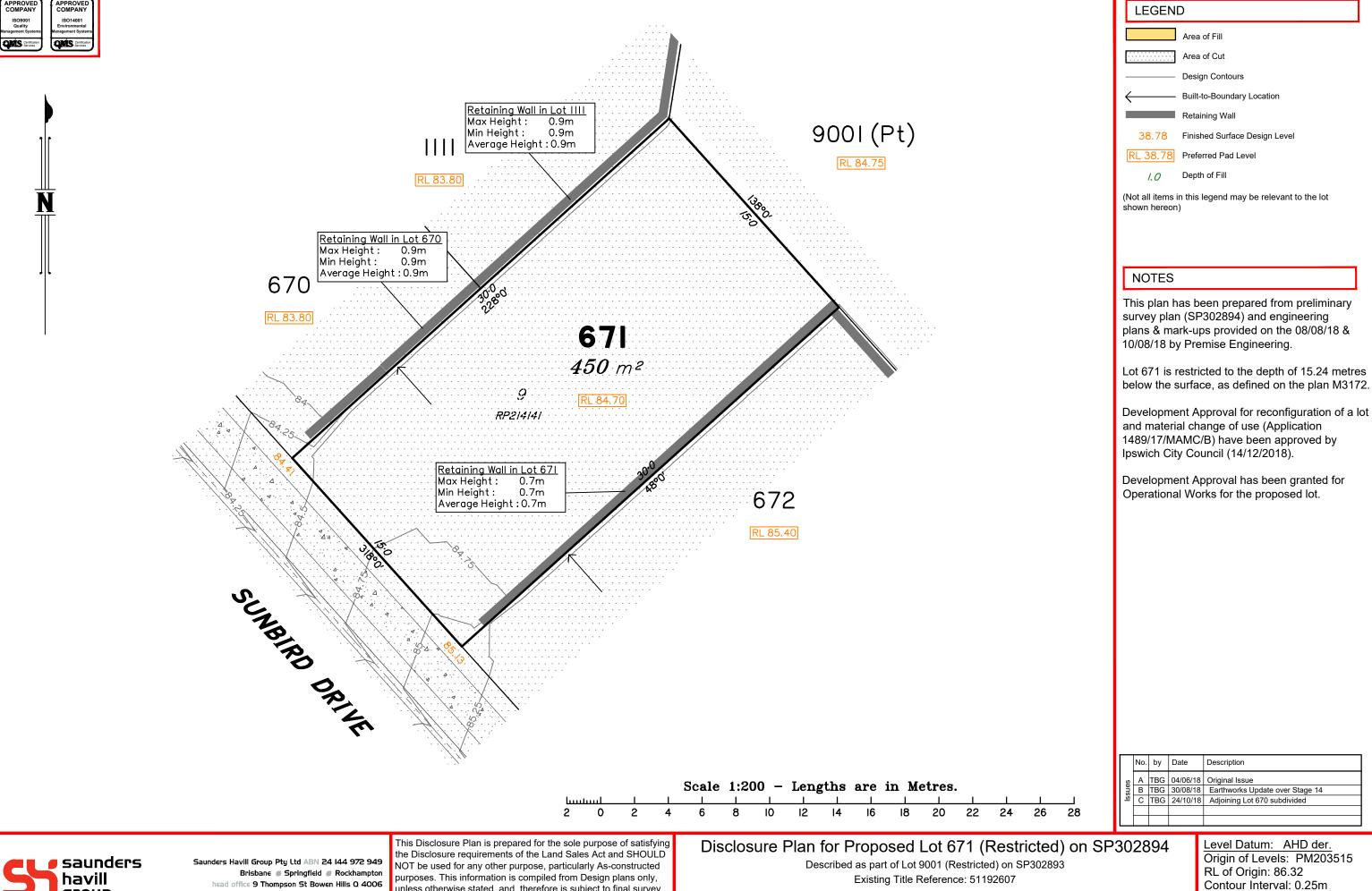
## Disclosure Plan for Proposed Lot 1111 (Restricted) on SP302894

Described as part of Lot 9001 (Restricted) on SP302893
Existing Title Reference: 51192607

Locality of Redbank Plains (Ipswich City Council)

Level Datum: AHD der. Origin of Levels: PM203515 RL of Origin: 86.32 Contour Interval: 0.25m

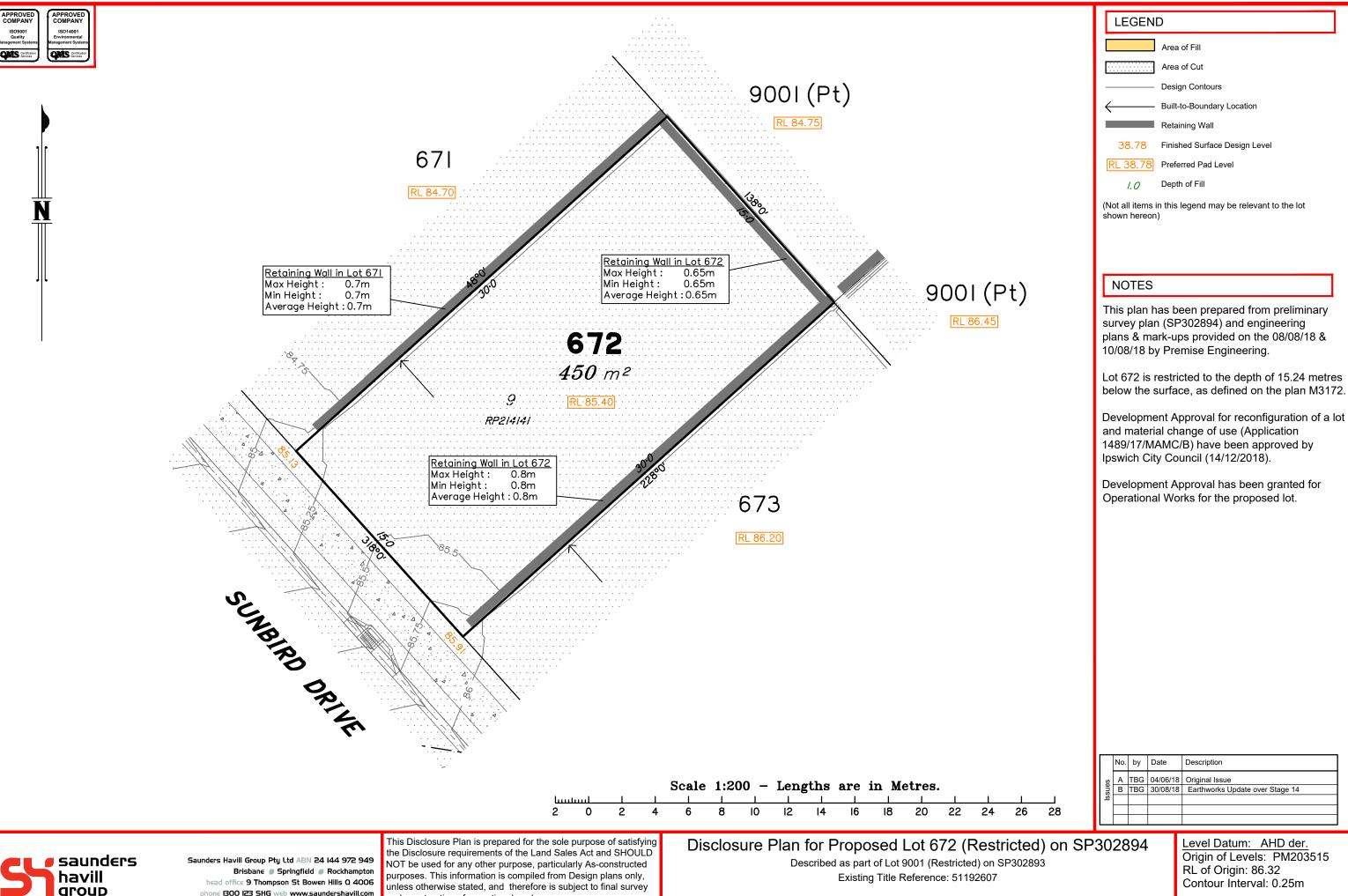
Scale @A3 1: 200



unless otherwise stated, and therefore is subject to final survey and construction of operational works.

Locality of Redbank Plains (Ipswich City Council)

Scale @A3 1: 200



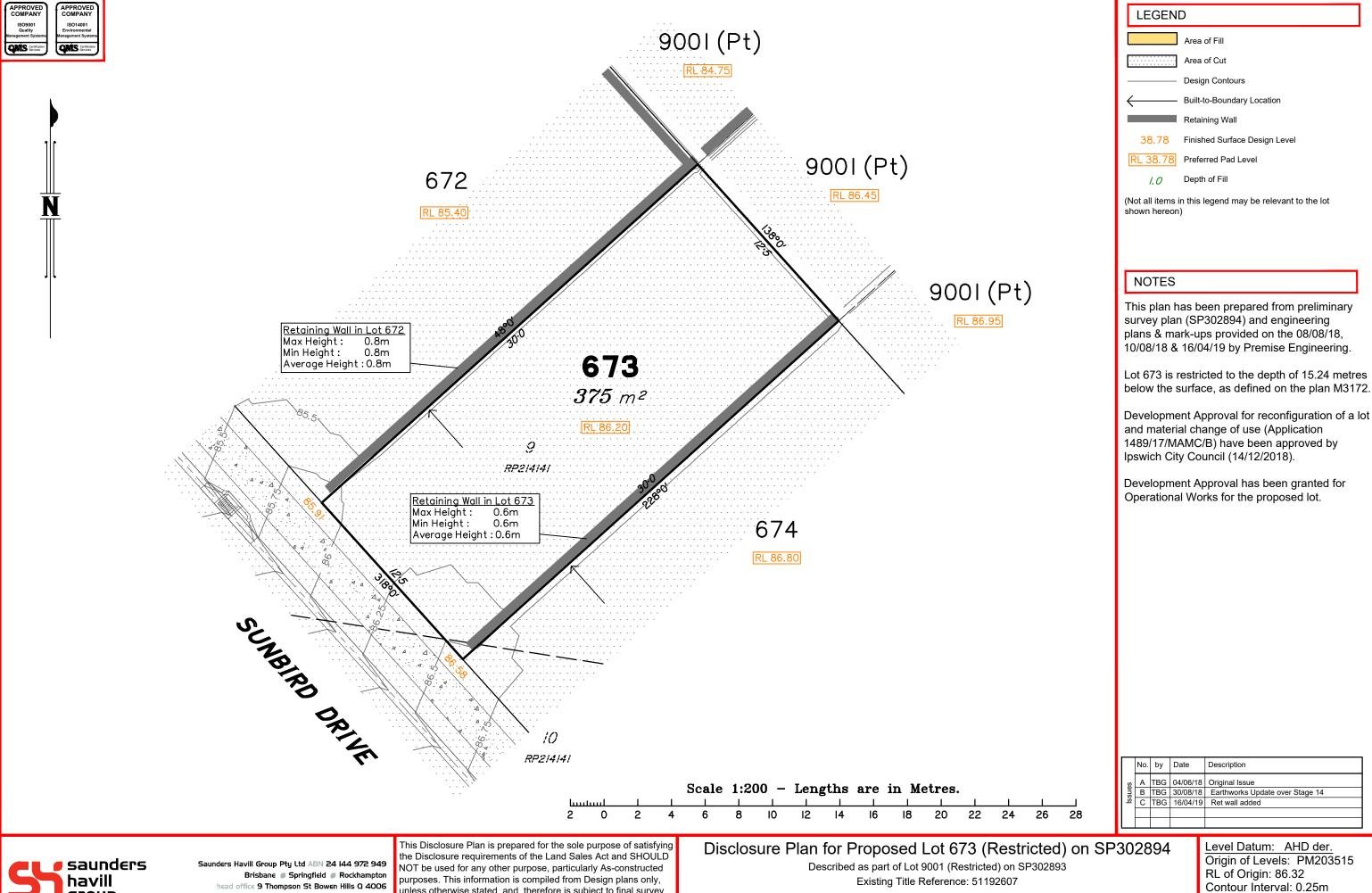
🏿 surveying 🎜 town planning 🗗 urban design 🗗 environmental management 🗗 landscape architecture

phone 1300 123 SHG web www.saundershavill.com

and construction of operational works.

Locality of Redbank Plains (Ipswich City Council)

Scale @A3 1: 200

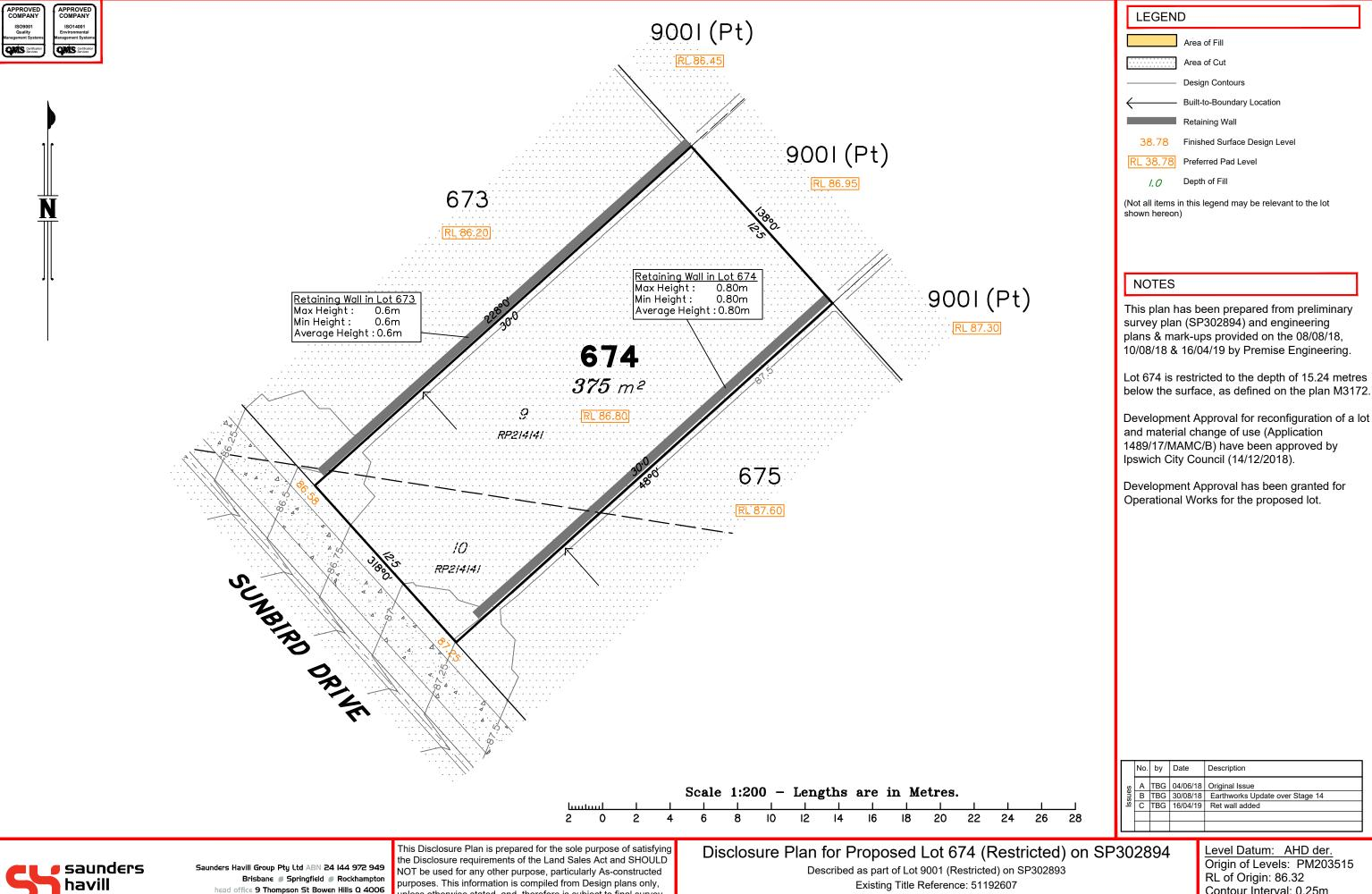


🏿 surveying 🎜 town planning 🗗 urban design 🗗 environmental management 🗗 landscape architecture

unless otherwise stated, and therefore is subject to final survey and construction of operational works.

Locality of Redbank Plains (Ipswich City Council)

Scale @A3 1: 200

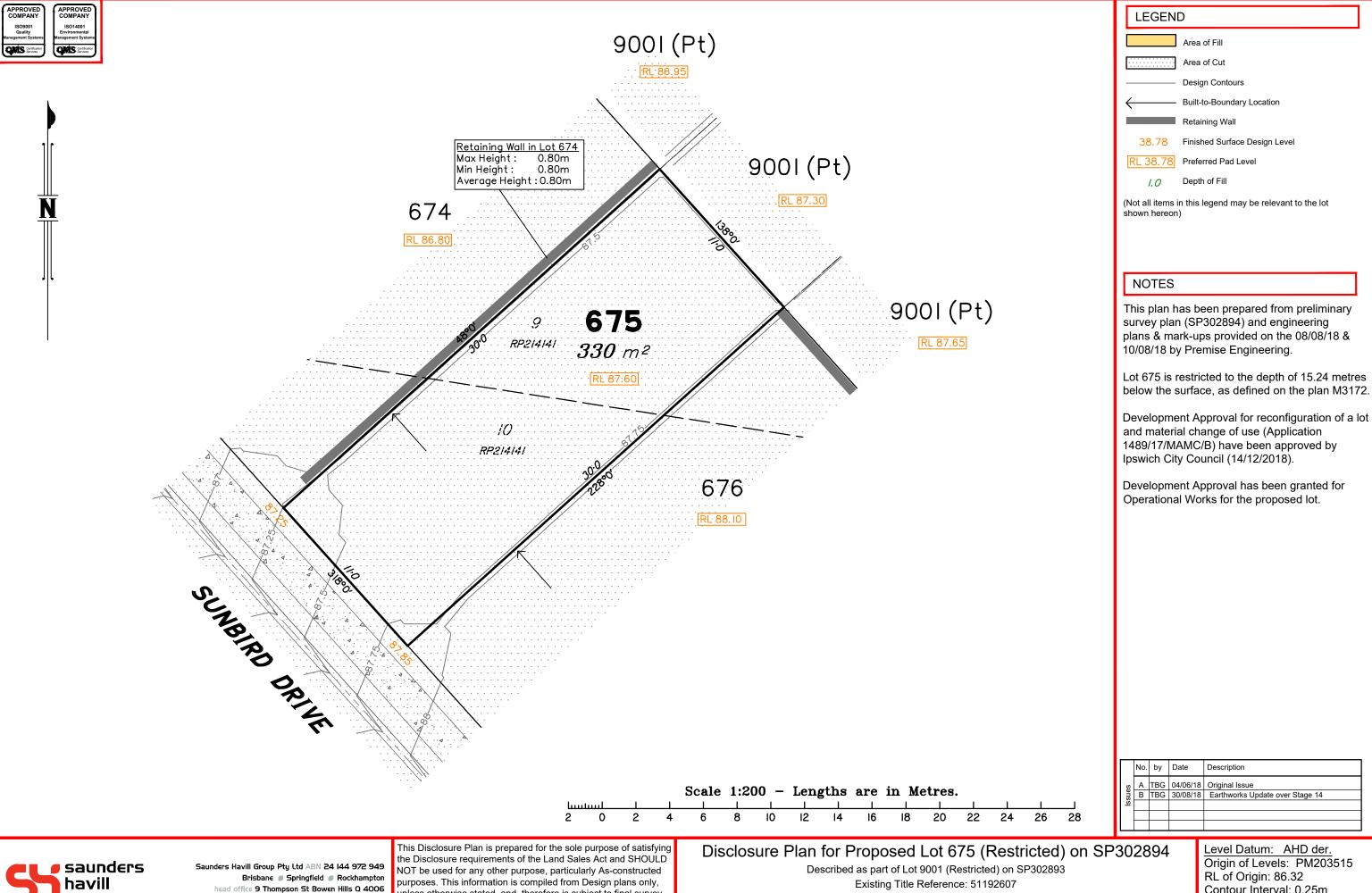


unless otherwise stated, and therefore is subject to final survey and construction of operational works.

Locality of Redbank Plains (Ipswich City Council)

Contour Interval: 0.25m

Scale @A3 1: 200



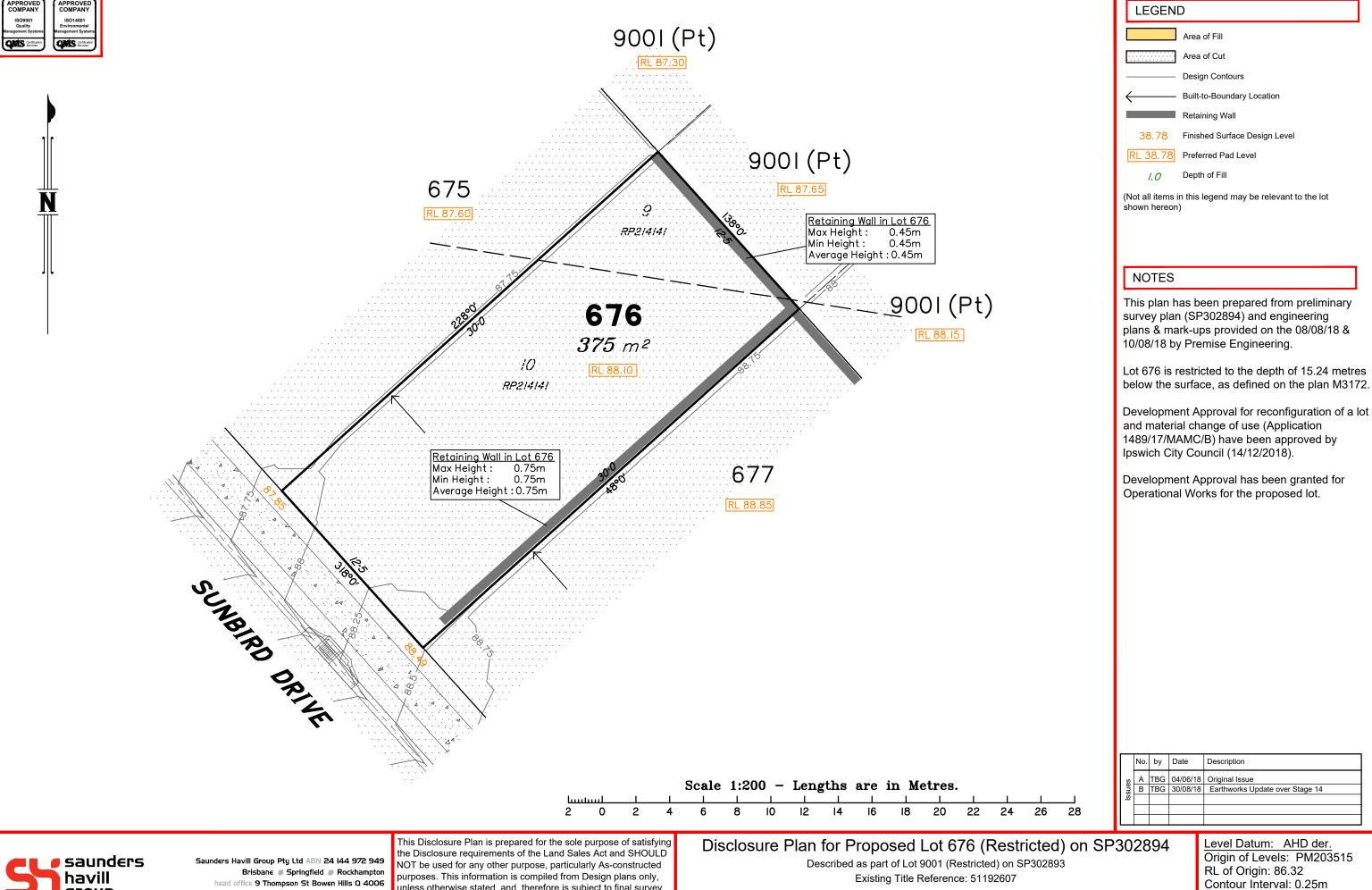
🏿 surveying 🎜 town planning 🗗 urban design 🗗 environmental management 🗗 landscape architecture

unless otherwise stated, and therefore is subject to final survey and construction of operational works.

Locality of Redbank Plains (Ipswich City Council)

Contour Interval: 0.25m

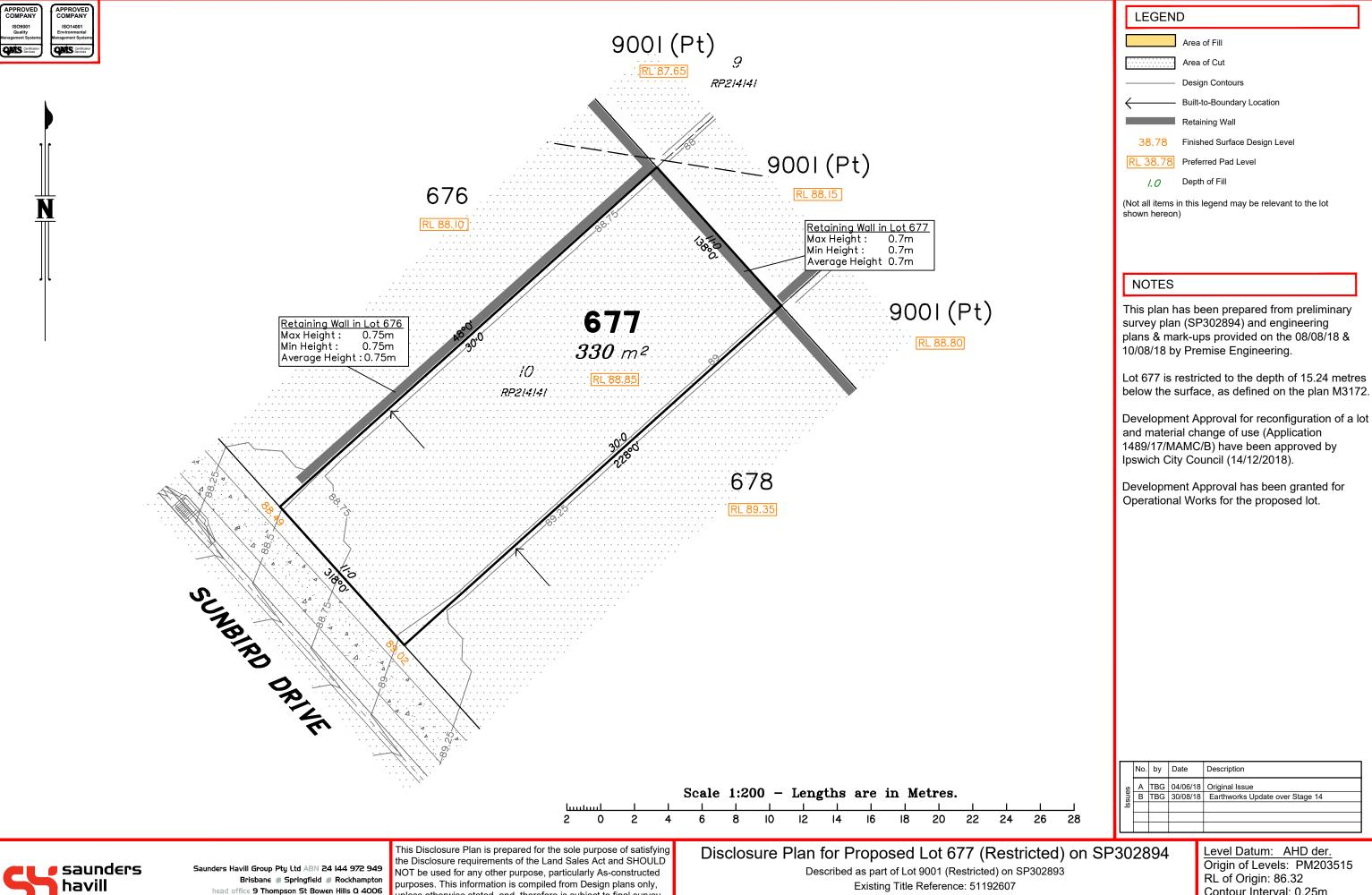
Scale @A3 1: 200



unless otherwise stated, and therefore is subject to final survey and construction of operational works.

Locality of Redbank Plains (Ipswich City Council)

Scale @A3 1: 200



group

phone 1300 123 SHG web www.saundershavill.com

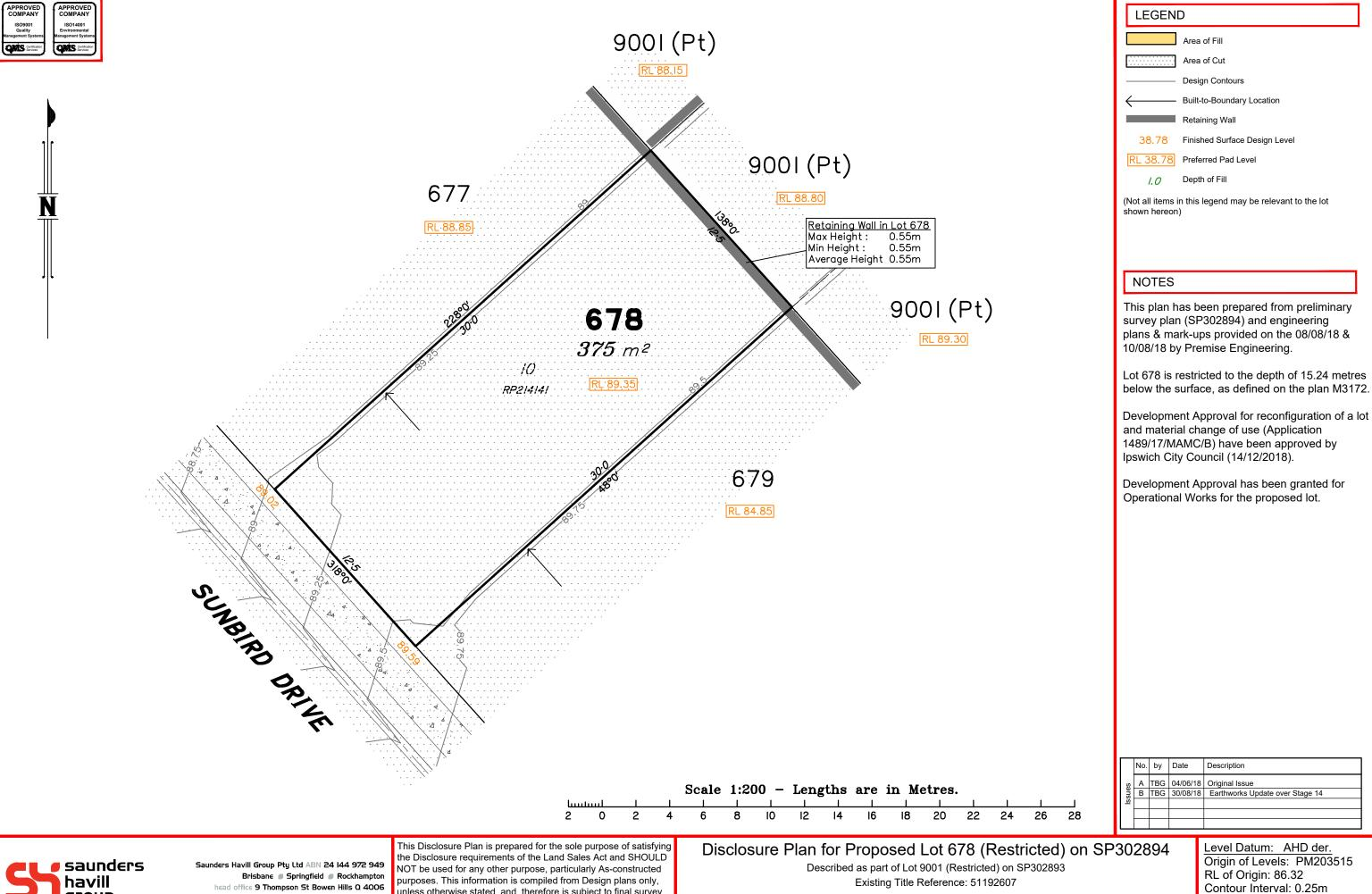
🏿 surveying 🎜 town planning 🗗 urban design 🗗 environmental management 🗗 landscape architecture

unless otherwise stated, and therefore is subject to final survey and construction of operational works.

Locality of Redbank Plains (Ipswich City Council)

Contour Interval: 0.25m

Scale @A3 1: 200

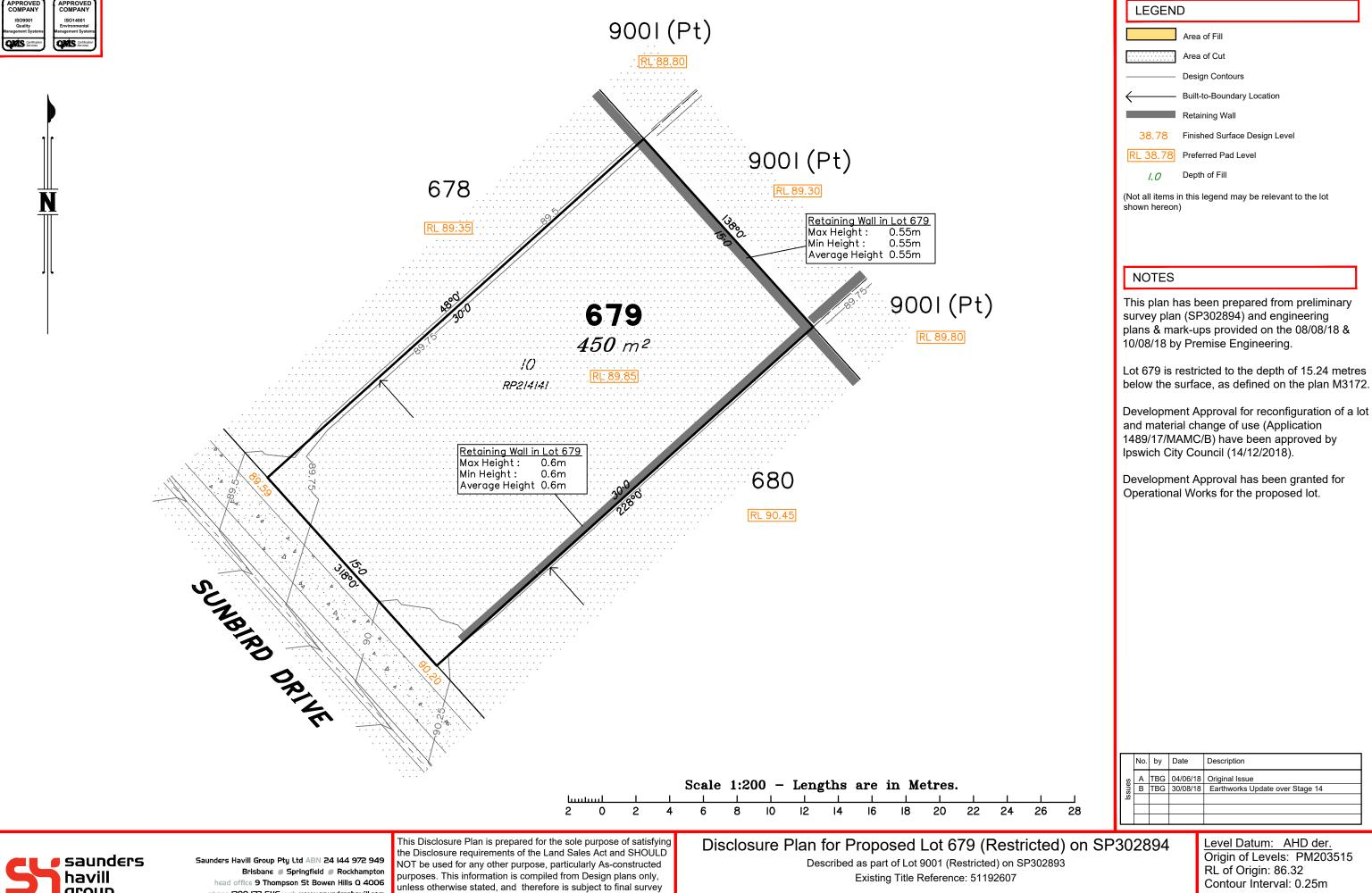


🏿 surveying 🎜 town planning 🗗 urban design 🗗 environmental management 🗗 landscape architecture

unless otherwise stated, and therefore is subject to final survey and construction of operational works.

Locality of Redbank Plains (Ipswich City Council)

Scale @A3 1: 200

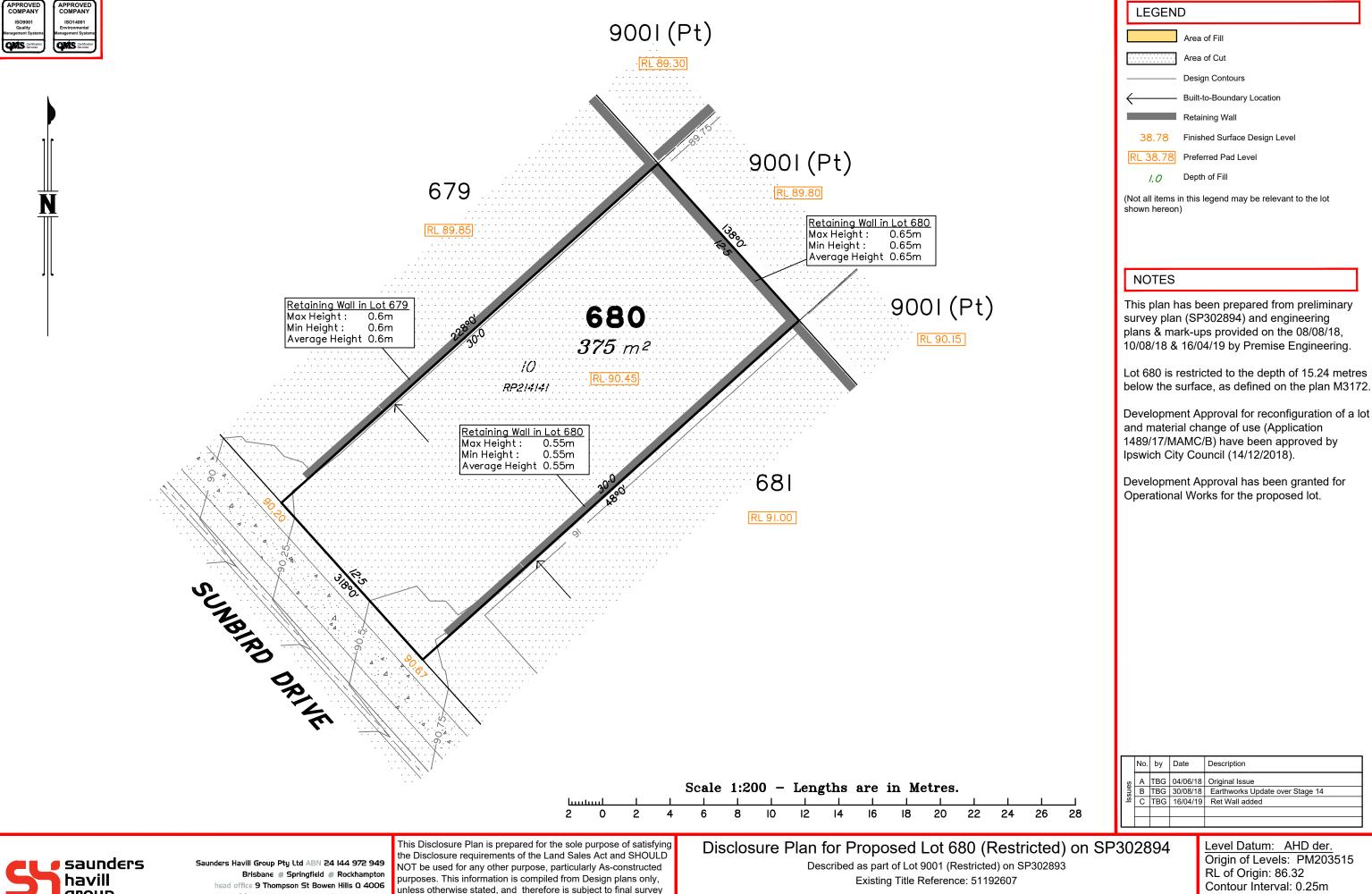


🏿 surveying 🎜 town planning 🗗 urban design 🗗 environmental management 🗗 landscape architecture

and construction of operational works.

Locality of Redbank Plains (Ipswich City Council)

Scale @A3 1: 200



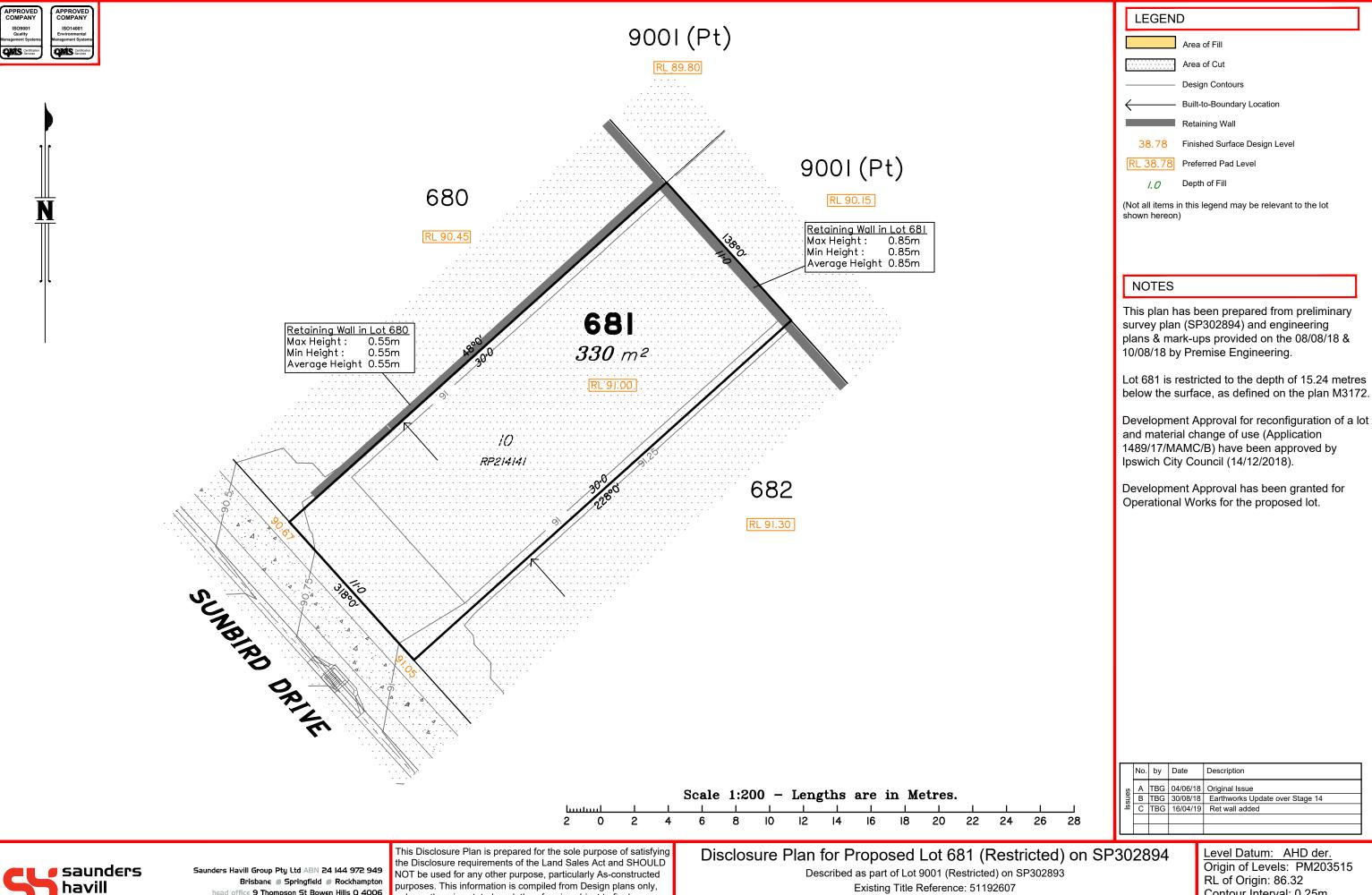


🏿 surveying 🎜 town planning 🗗 urban design 🗗 environmental management 🗗 landscape architecture

and construction of operational works.

Locality of Redbank Plains (Ipswich City Council)

Scale @A3 1: 200



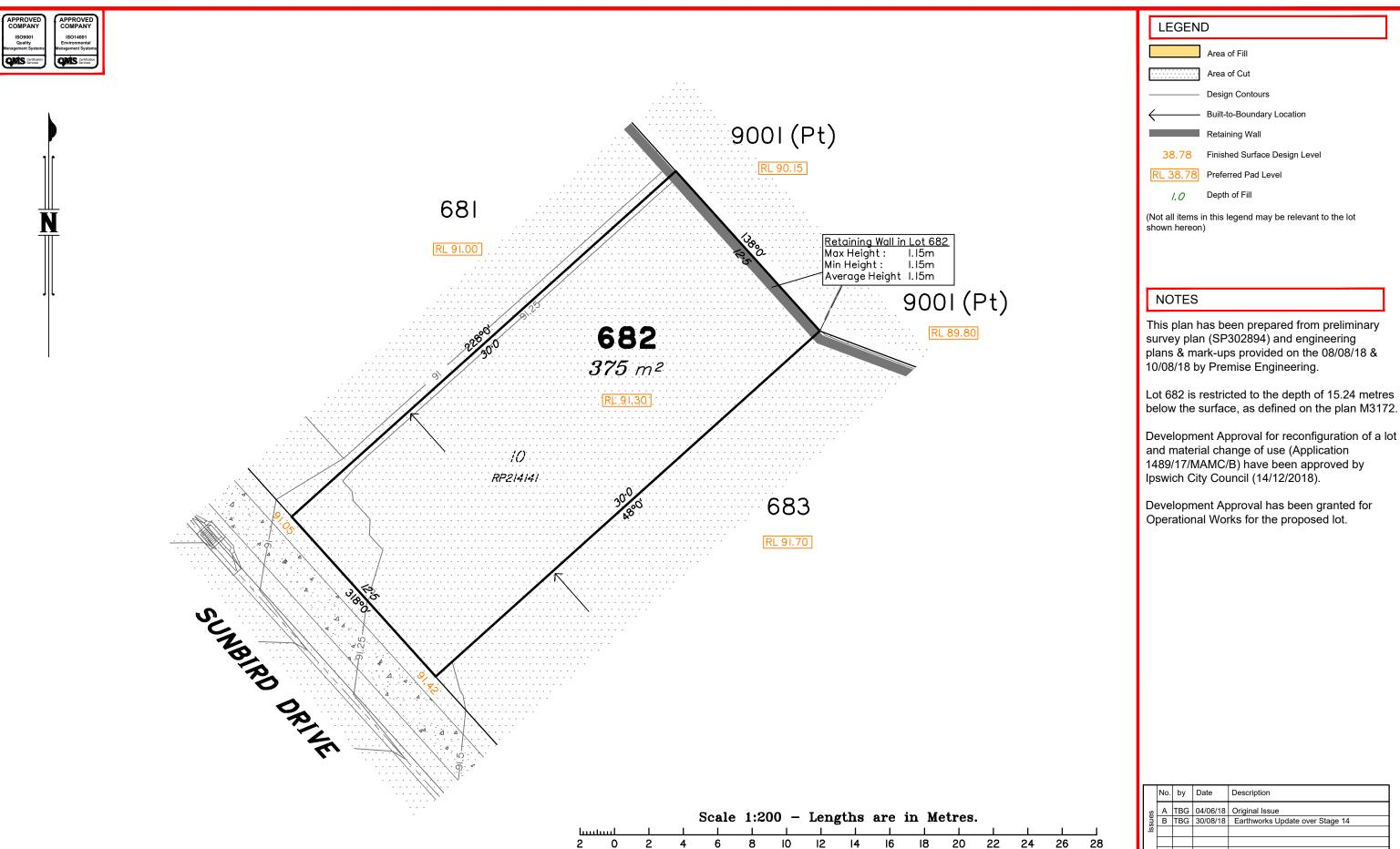
🏿 surveying 🎜 town planning 🗗 urban design 🗗 environmental management 🗗 landscape architecture

unless otherwise stated, and therefore is subject to final survey and construction of operational works.

Locality of Redbank Plains (Ipswich City Council)

Contour Interval: 0.25m

Scale @A3 1: 200





Saunders Havill Group Pty Ltd ABN 24 144 972 949 Brisbane Springfield Rockhampton head office 9 Thompson St Bowen Hills Q 4006 phone 1300 123 SHG web www.saundershavill.com

🏿 surveying 🎜 town planning 🗗 urban design 🗗 environmental management 🗗 landscape architecture

This Disclosure Plan is prepared for the sole purpose of satisfying the Disclosure requirements of the Land Sales Act and SHOULD NOT be used for any other purpose, particularly As-constructed purposes. This information is compiled from Design plans only, unless otherwise stated, and therefore is subject to final survey and construction of operational works.

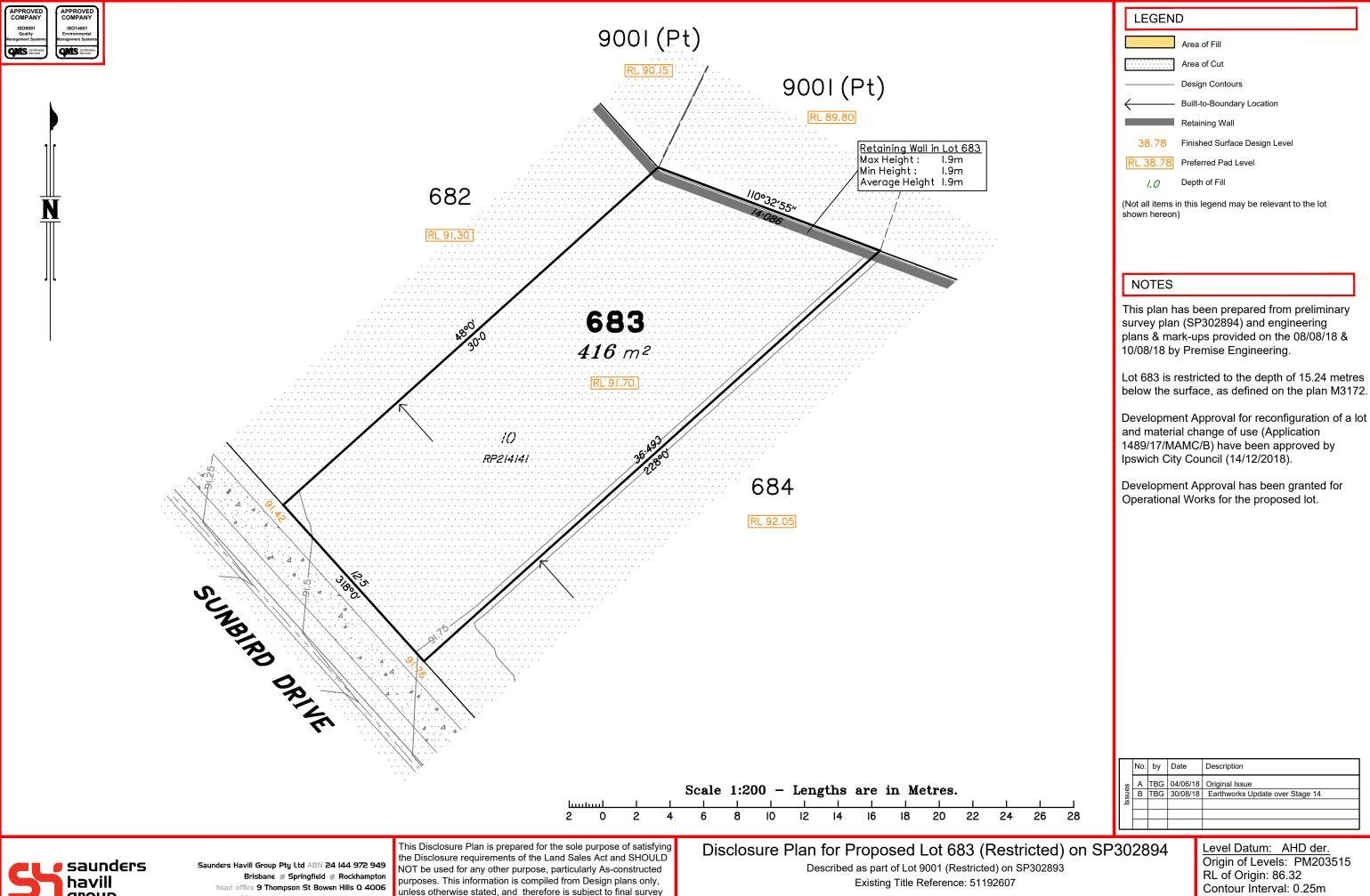
# Disclosure Plan for Proposed Lot 682 (Restricted) on SP302894

Described as part of Lot 9001 (Restricted) on SP302893 Existing Title Reference: 51192607

Locality of Redbank Plains (Ipswich City Council)

Level Datum: AHD der. Origin of Levels: PM203515 RL of Origin: 86.32 Contour Interval: 0.25m

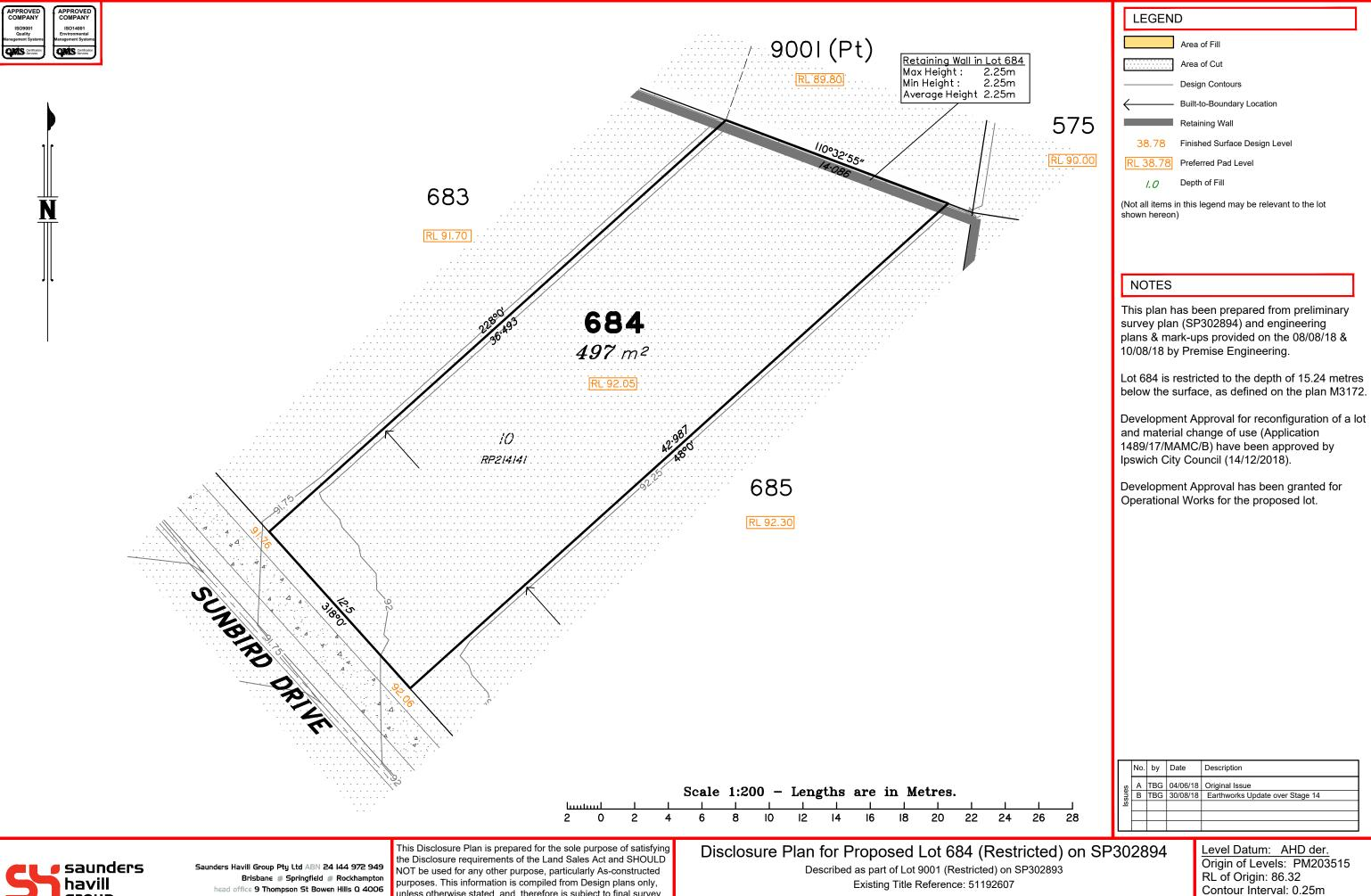
Scale @A3 1: 200



and construction of operational works. 🏿 surveying 🎜 town planning 🗗 urban design 🗗 environmental management 🗗 landscape architecture

Locality of Redbank Plains (Ipswich City Council)

Scale @A3 1: 200



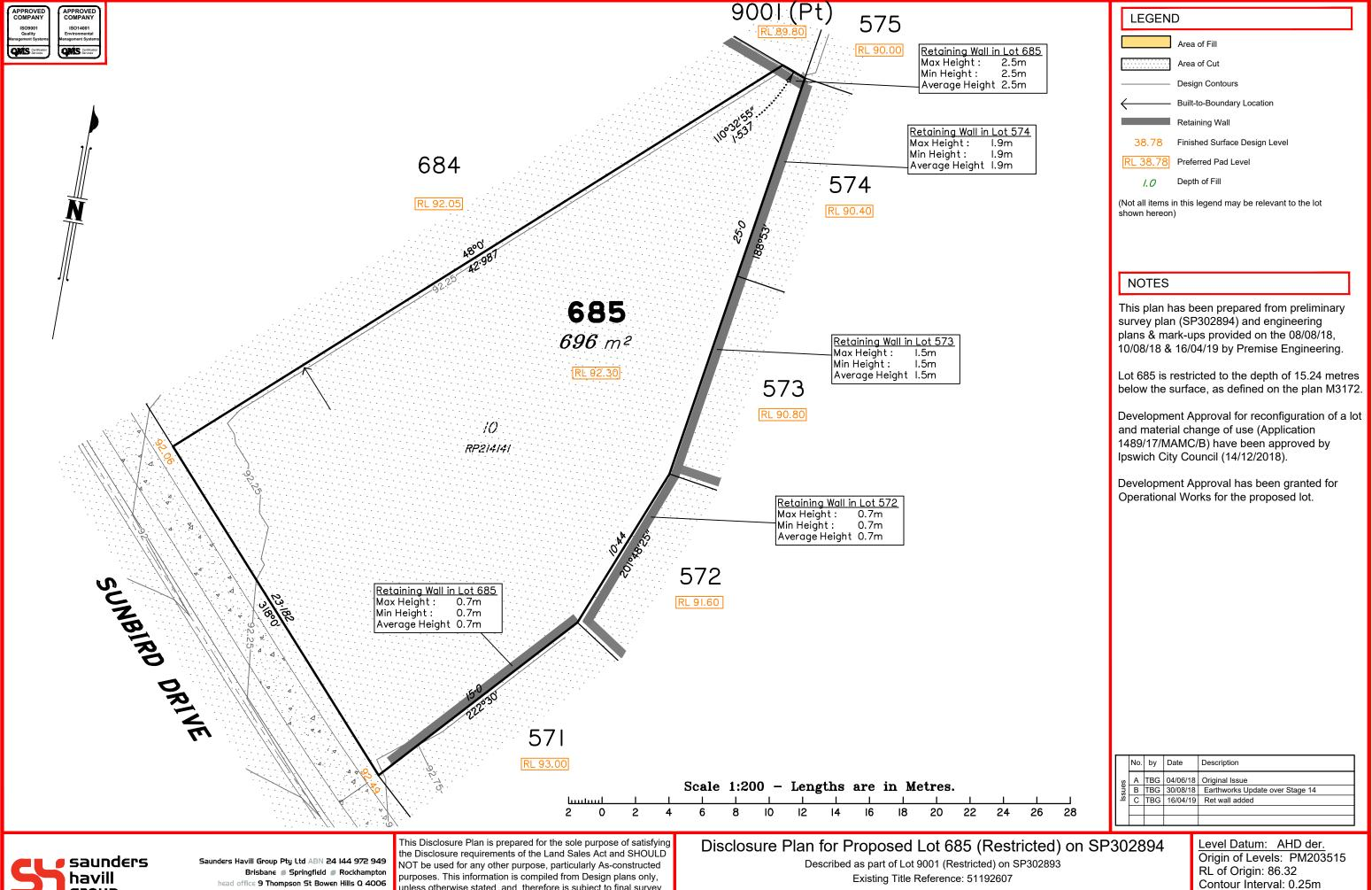


🏿 surveying 🎜 town planning 🗗 urban design 🗗 environmental management 🗗 landscape architecture

unless otherwise stated, and therefore is subject to final survey and construction of operational works.

Locality of Redbank Plains (Ipswich City Council)

Scale @A3 1: 200



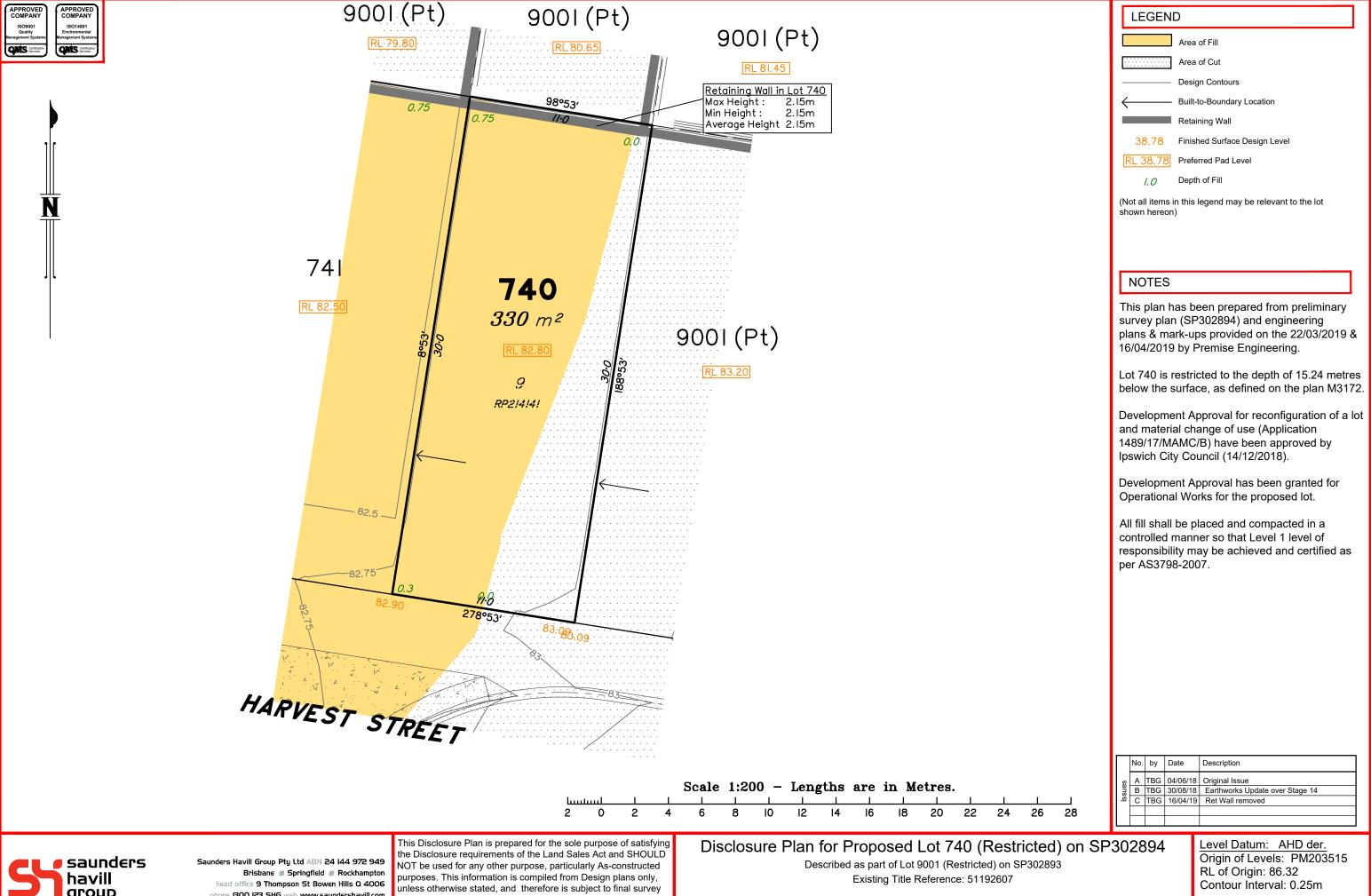
group

phone 1300 123 SHG web www.saundershavill.com 🏿 surveying 🎜 town planning 🗗 urban design 🗗 environmental management 🗗 landscape architecture

unless otherwise stated, and therefore is subject to final survey and construction of operational works.

Locality of Redbank Plains (Ipswich City Council)

Scale @A3 1: 200



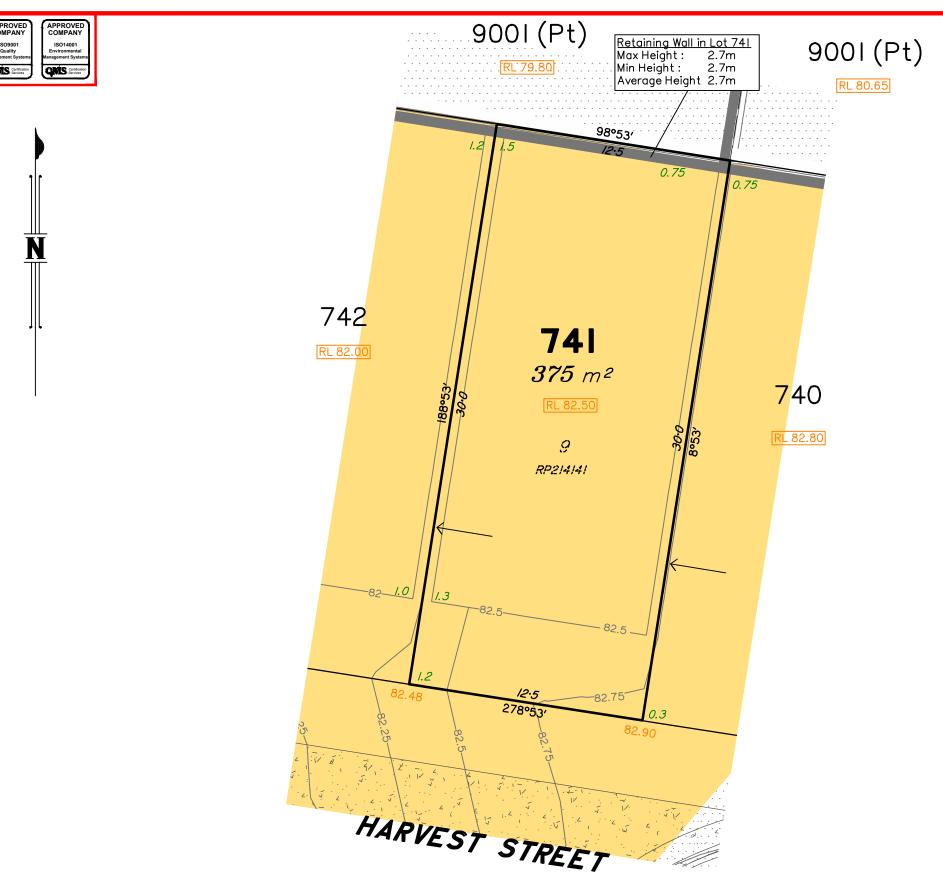
group

phone 1300 123 SHG web www.saundershavill.com 🏿 surveying 🎜 town planning 🗗 urban design 🗗 environmental management 🗗 landscape architecture

and construction of operational works.

Locality of Redbank Plains (Ipswich City Council)

Scale @A3 1: 200



Area of Fill

Area of Cut

Design Contours

Built-to-Boundary Location

Retaining Wall

38.78 Finished Surface Design Level

RL 38.78 Preferred Pad Level

/. 0 Depth of Fill

(Not all items in this legend may be relevant to the lot shown hereon)

### NOTES

This plan has been prepared from preliminary survey plan (SP302894) and engineering plans & mark-ups provided on the 22/03/2019 by Premise Engineering.

Lot 741 is restricted to the depth of 15.24 metres below the surface, as defined on the plan M3172.

Development Approval for reconfiguration of a lot and material change of use (Application 1489/17/MAMC/B) have been approved by Ipswich City Council (14/12/2018).

Development Approval has been granted for Operational Works for the proposed lot.

All fill shall be placed and compacted in a controlled manner so that Level 1 level of responsibility may be achieved and certified as per AS3798-2007.

									Г	No.	by	Date	Description
are in Metres.									s	A	TBG	04/06/18	Original Issue
	are	in Me	etres.						sne	В	TBG	30/08/18	Earthworks Update over Stage 14
									<u>88</u>	С	TBG	29/03/19	Earthworks Update
	16	18	20	22	24	26	28						



Saunders Havill Group Pty Ltd ABN 24 144 972 949
Brisbane Springfield Rockhampton
head office 9 Thompson St Bowen Hills Q 4006
phone 1300 123 SHG web www.saundershavill.com

🏿 surveying 🎜 town planning 🗗 urban design 🗗 environmental management 🗗 landscape architecture

This Disclosure Plan is prepared for the sole purpose of satisfying the Disclosure requirements of the Land Sales Act and SHOULD NOT be used for any other purpose, particularly As-constructed purposes. This information is compiled from Design plans only, unless otherwise stated, and therefore is subject to final survey and construction of operational works.

### Disclosure Plan for Proposed Lot 741 (Restricted) on SP302894

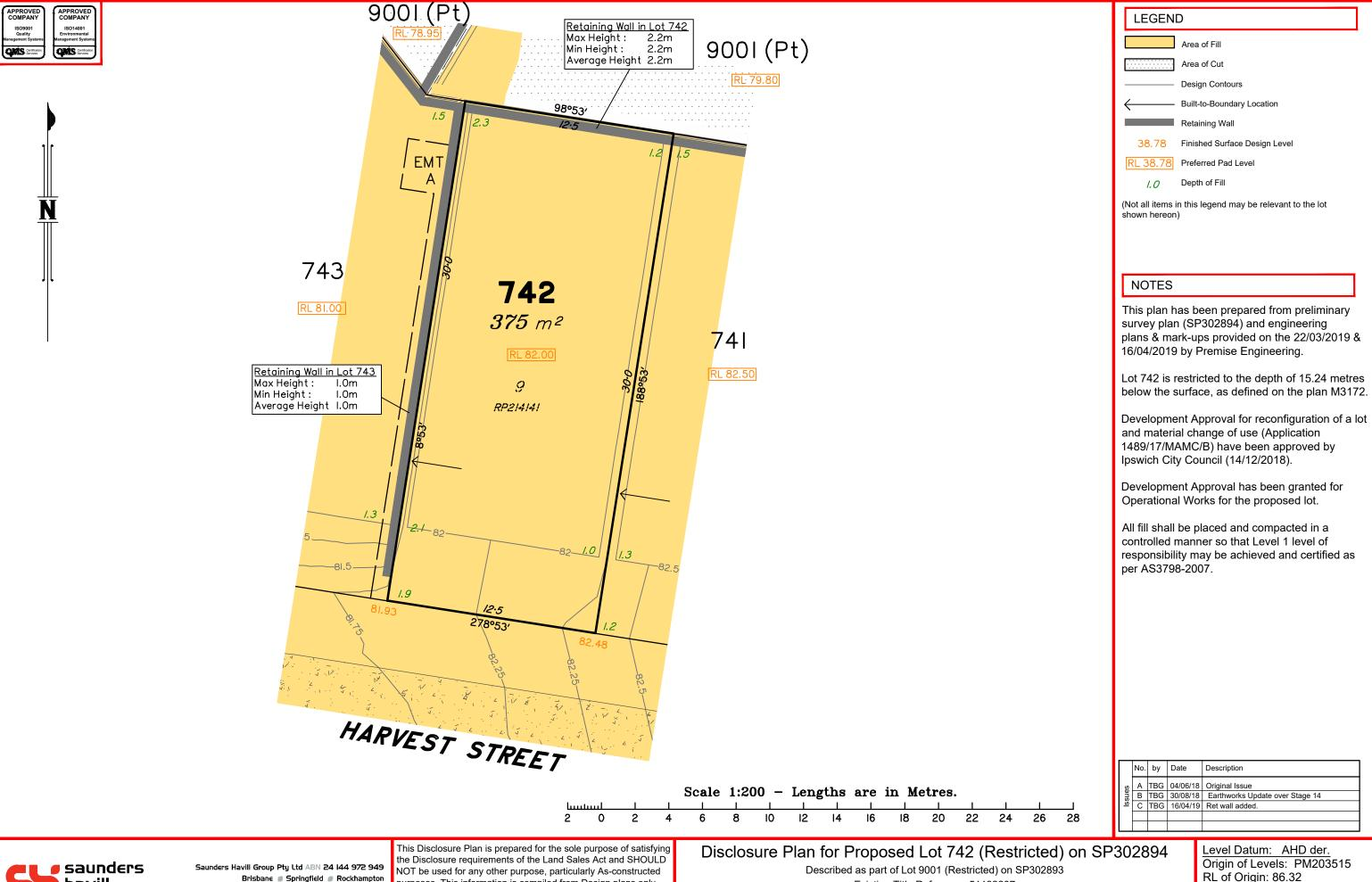
Scale 1:200 - Lengths

Described as part of Lot 9001 (Restricted) on SP302893 Existing Title Reference: 51192607

Locality of Redbank Plains (Ipswich City Council)

Level Datum: AHD der.
Origin of Levels: PM203515
RL of Origin: 86.32
Contour Interval: 0.25m

Scale @A3 1: 200





🏿 surveying 🎜 town planning 🗗 urban design 🗗 environmental management 🗗 landscape architecture

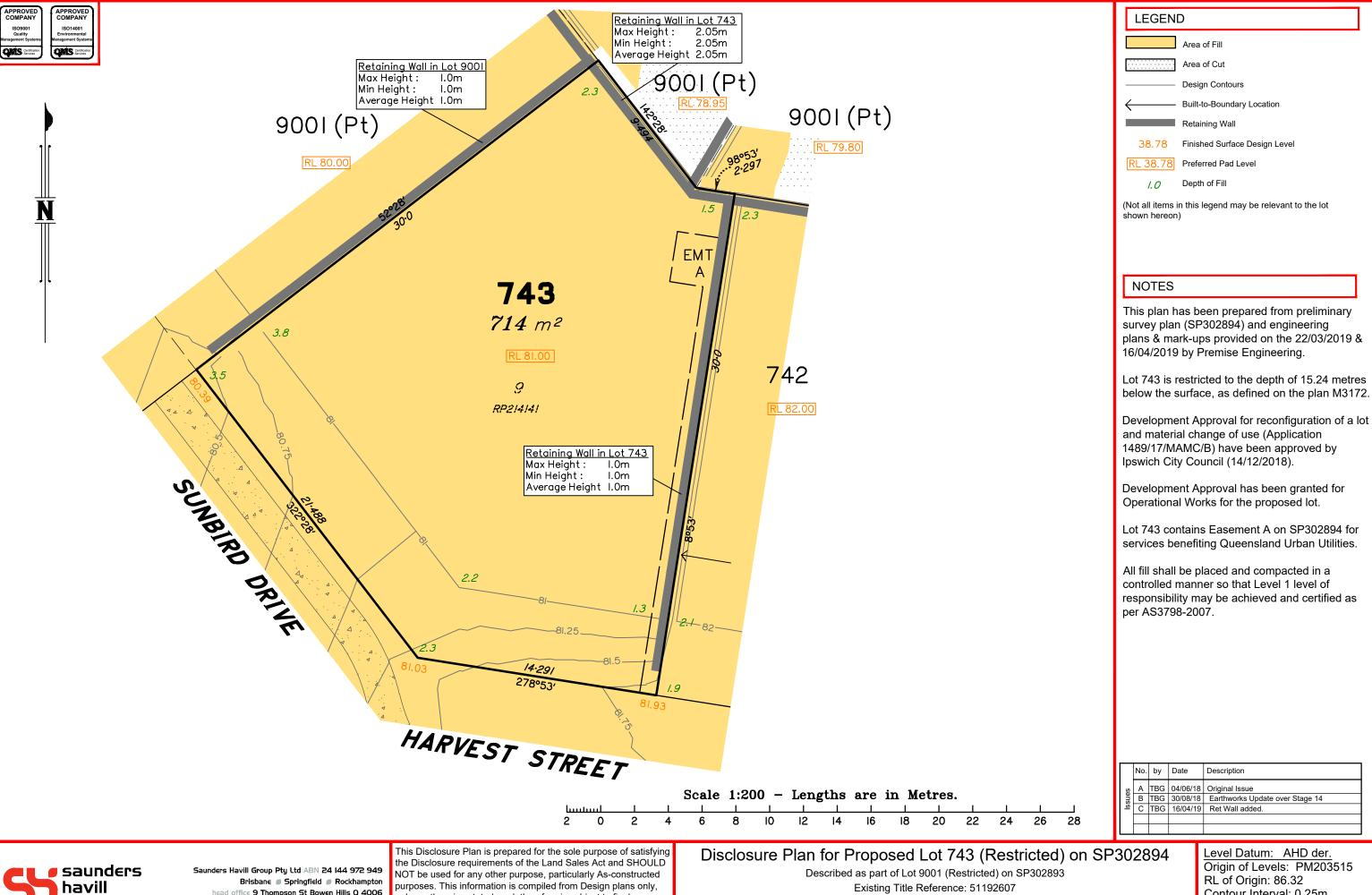
purposes. This information is compiled from Design plans only, unless otherwise stated, and therefore is subject to final survey and construction of operational works.

Existing Title Reference: 51192607

Locality of Redbank Plains (Ipswich City Council)

Contour Interval: 0.25m

Scale @A3 1: 200



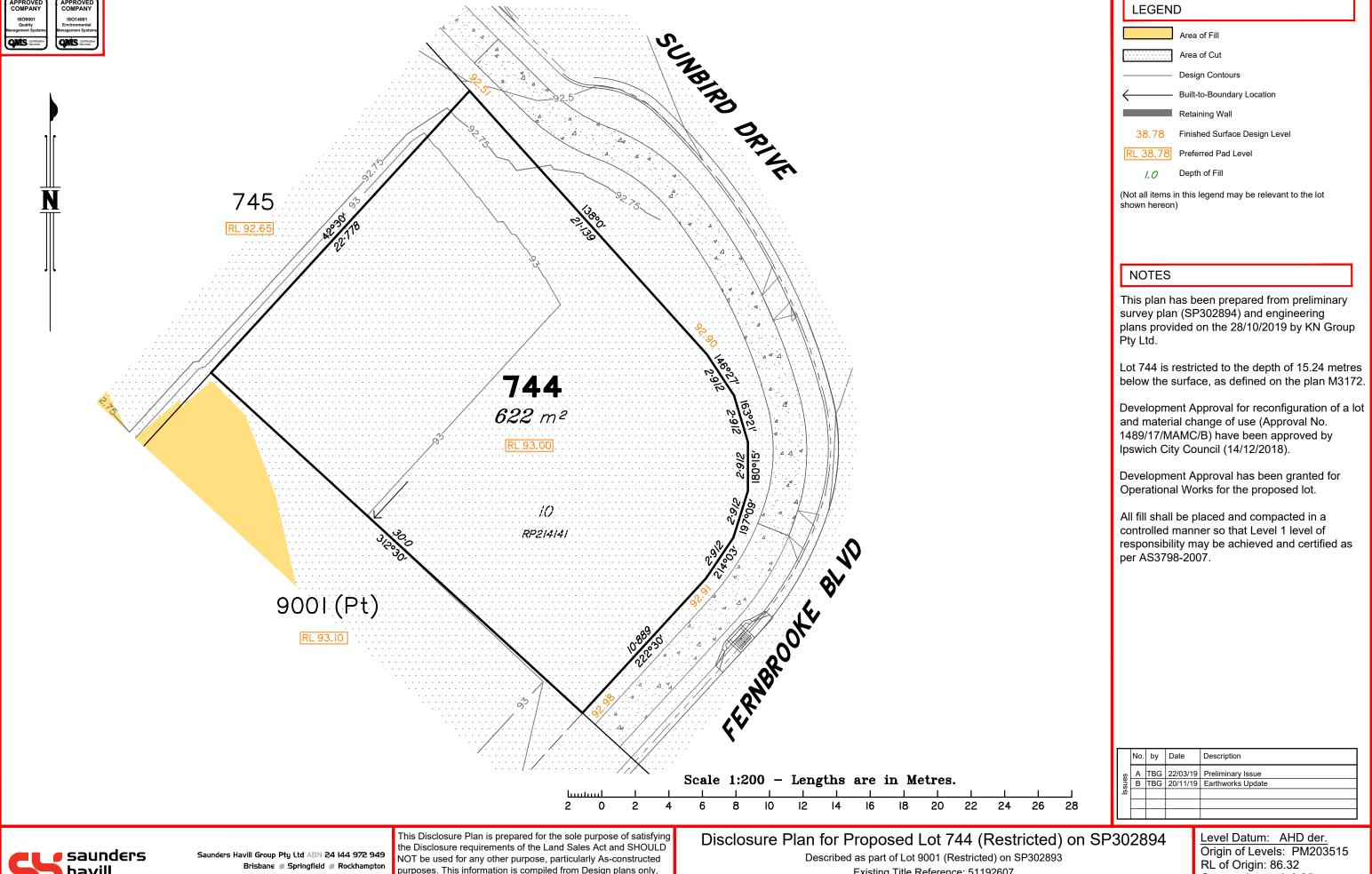
head office 9 Thompson St Bowen Hills Q 4006 phone 1300 123 SHG web www.saundershavill.com 🏿 surveying 🎜 town planning 🗗 urban design 🗗 environmental management 🗗 landscape architecture

unless otherwise stated, and therefore is subject to final survey and construction of operational works.

Locality of Redbank Plains (Ipswich City Council)

Contour Interval: 0.25m

Scale @A3 1: 200





🏿 surveying 🎜 town planning 🗗 urban design 🗗 environmental management 🗗 landscape architecture

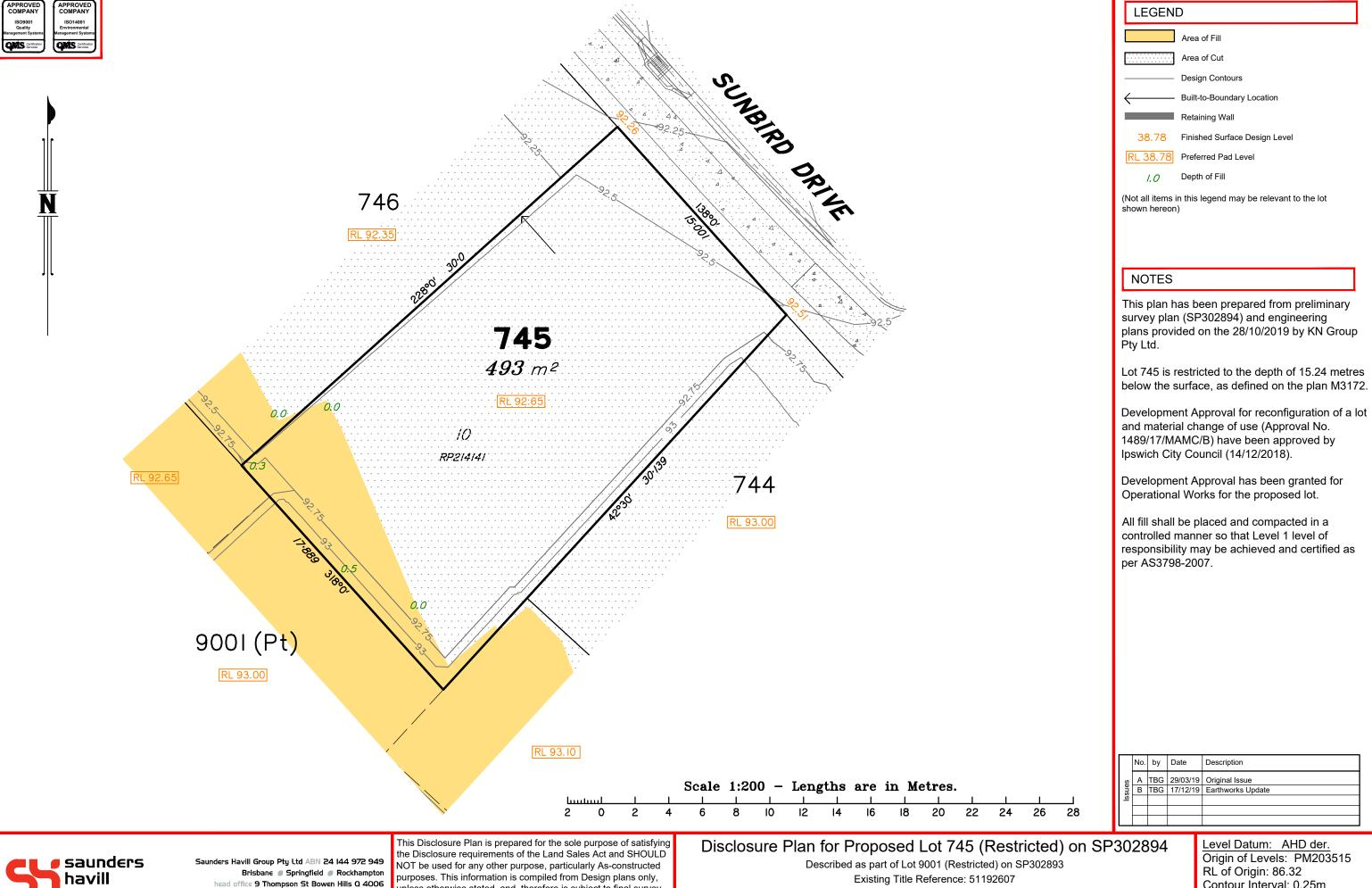
purposes. This information is compiled from Design plans only, unless otherwise stated, and therefore is subject to final survey and construction of operational works.

Existing Title Reference: 51192607

Locality of Redbank Plains (Ipswich City Council)

Contour Interval: 0.25m

Scale @A3 1: 200



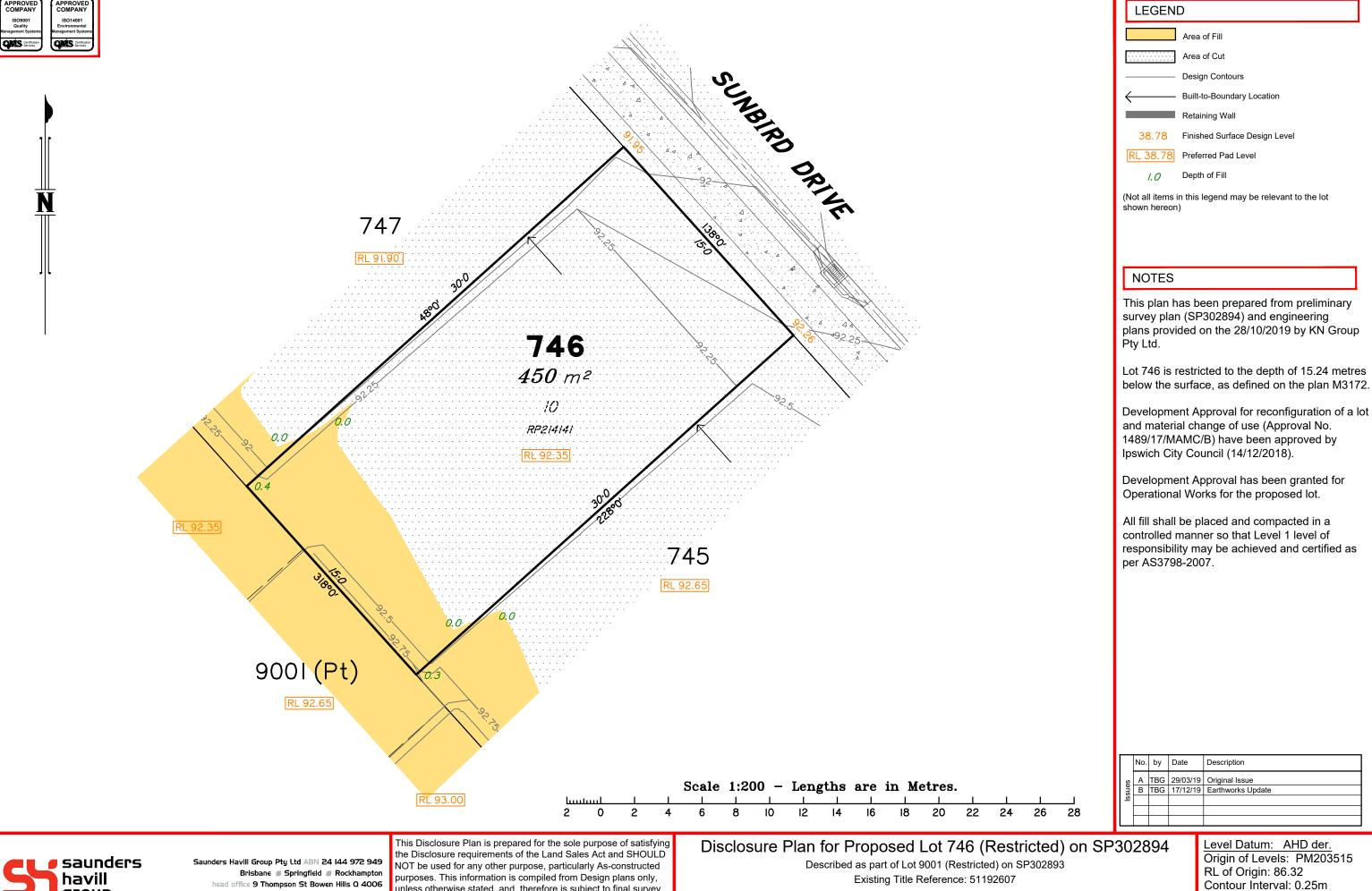


unless otherwise stated, and therefore is subject to final survey and construction of operational works.

Locality of Redbank Plains (Ipswich City Council)

Contour Interval: 0.25m

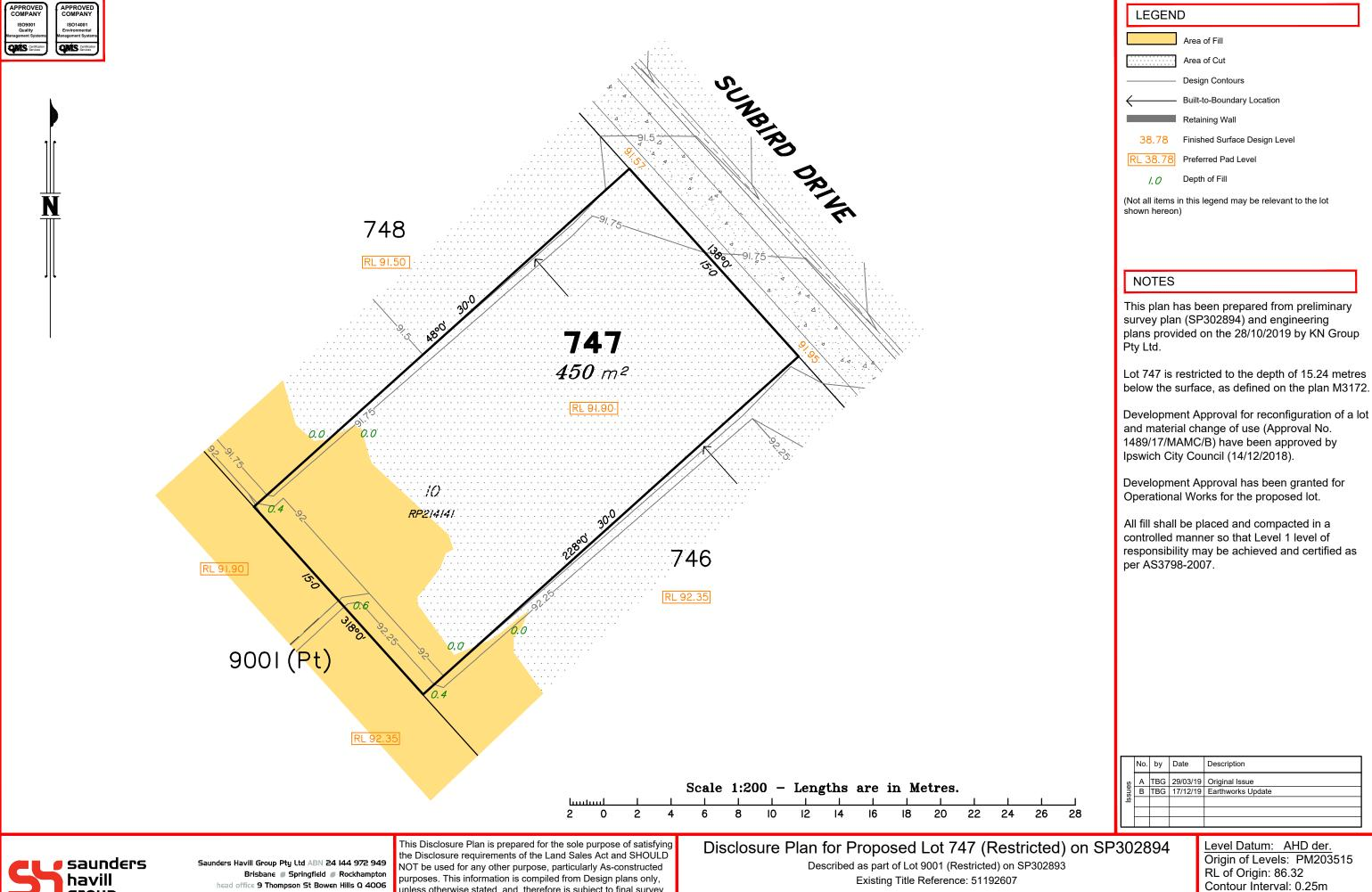
Scale @A3 1: 200



unless otherwise stated, and therefore is subject to final survey and construction of operational works.

Locality of Redbank Plains (Ipswich City Council)

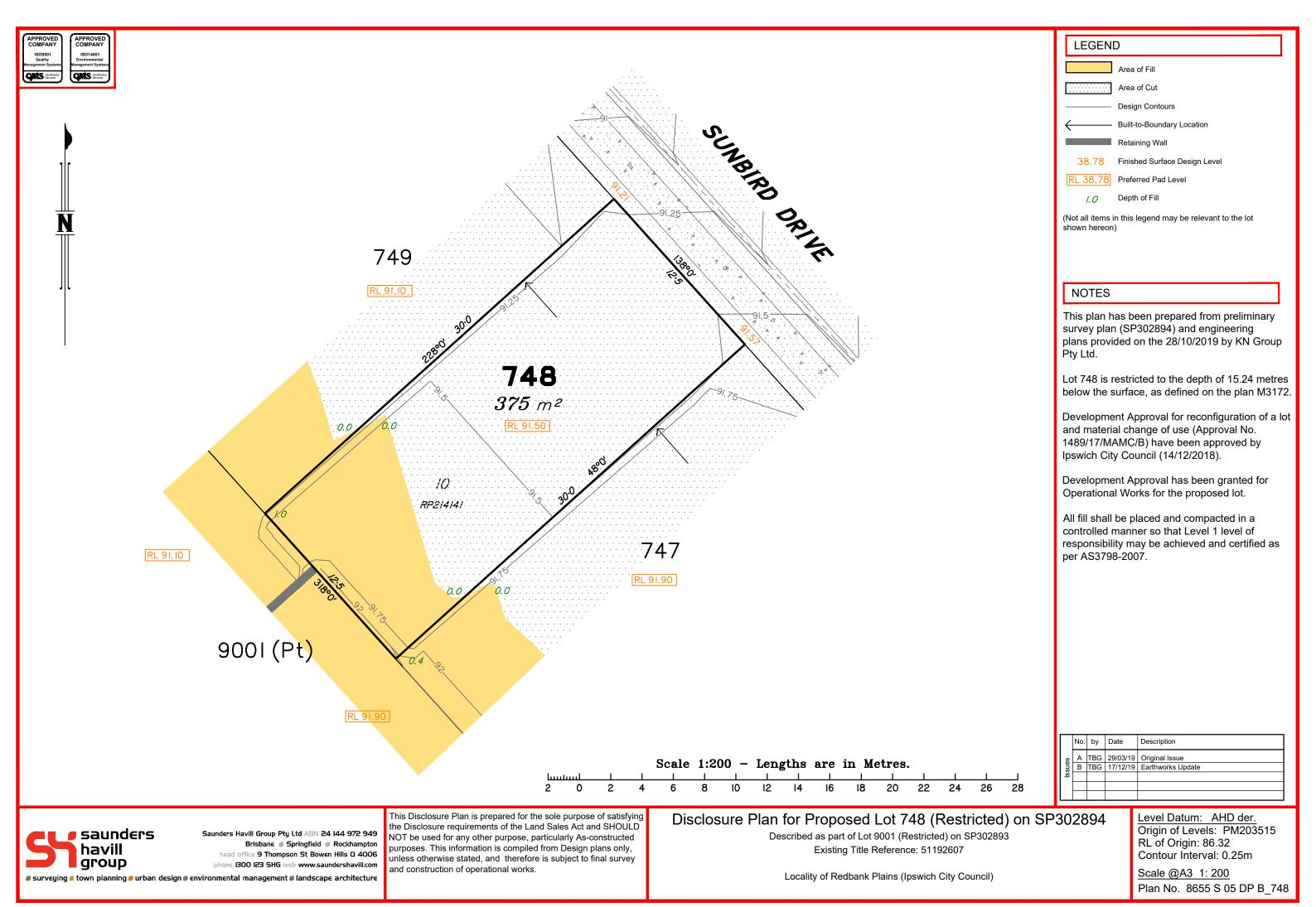
Scale @A3 1: 200

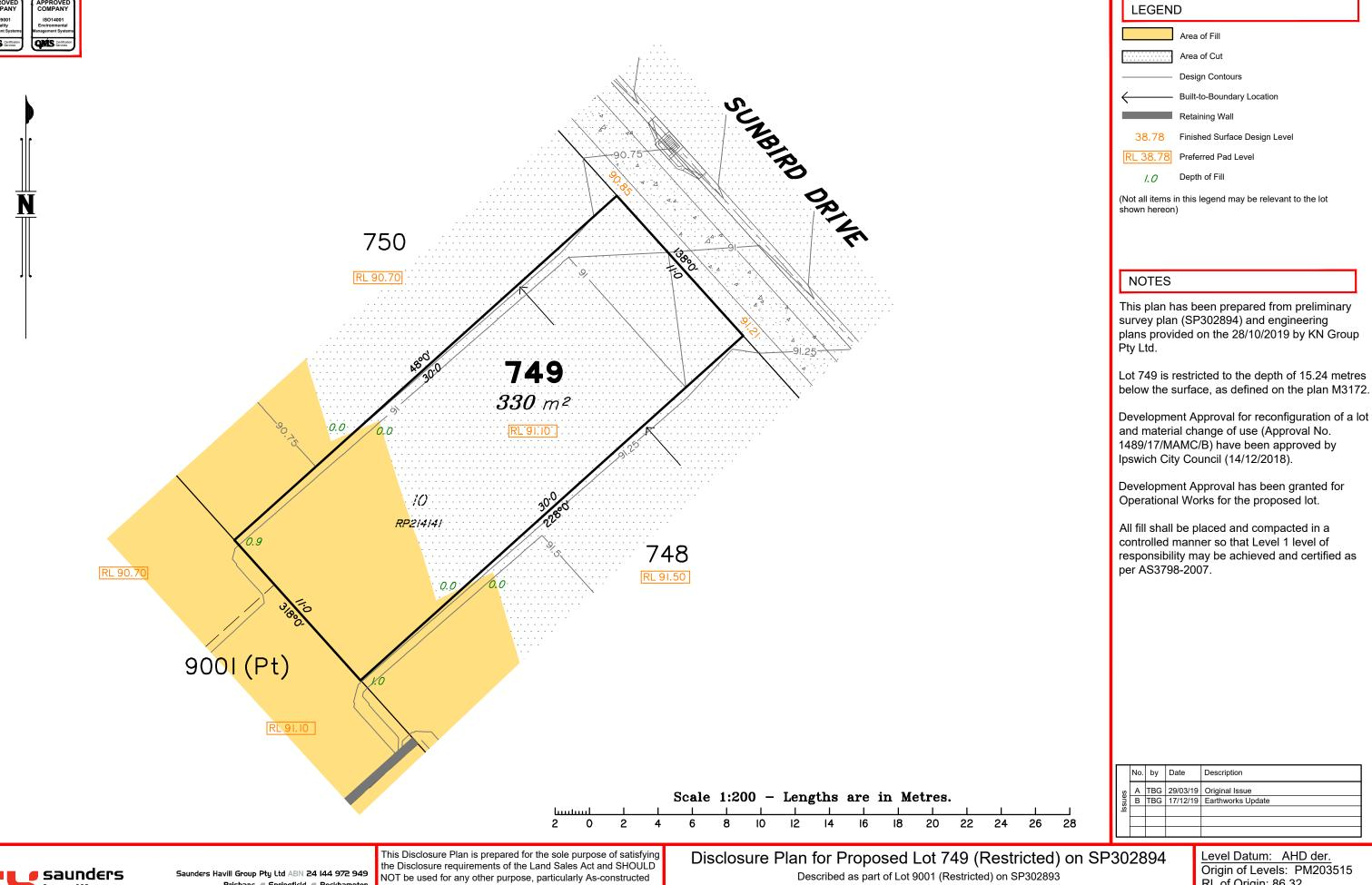


unless otherwise stated, and therefore is subject to final survey and construction of operational works.

Locality of Redbank Plains (Ipswich City Council)

Scale @A3 1: 200





Brisbane Springfield Rockhampton head office 9 Thompson St Bowen Hills Q 4006 phone 1300 123 SHG web www.saundershavill.com

🏿 surveying 🎜 town planning 🗗 urban design 🗗 environmental management 🗗 landscape architecture

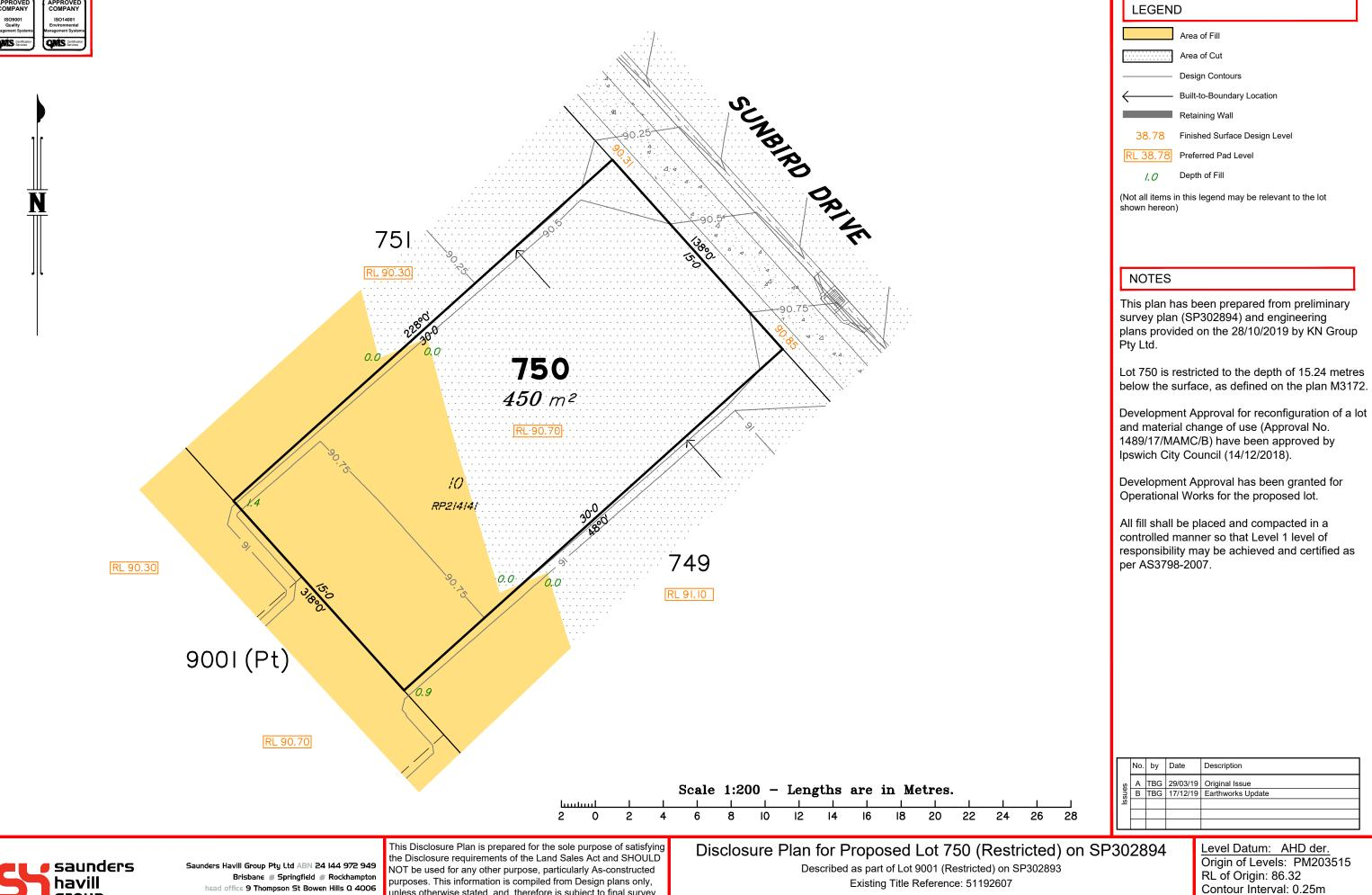
purposes. This information is compiled from Design plans only, unless otherwise stated, and therefore is subject to final survey and construction of operational works.

Existing Title Reference: 51192607

Locality of Redbank Plains (Ipswich City Council)

Level Datum: AHD der. Origin of Levels: PM203515 RL of Origin: 86.32 Contour Interval: 0.25m

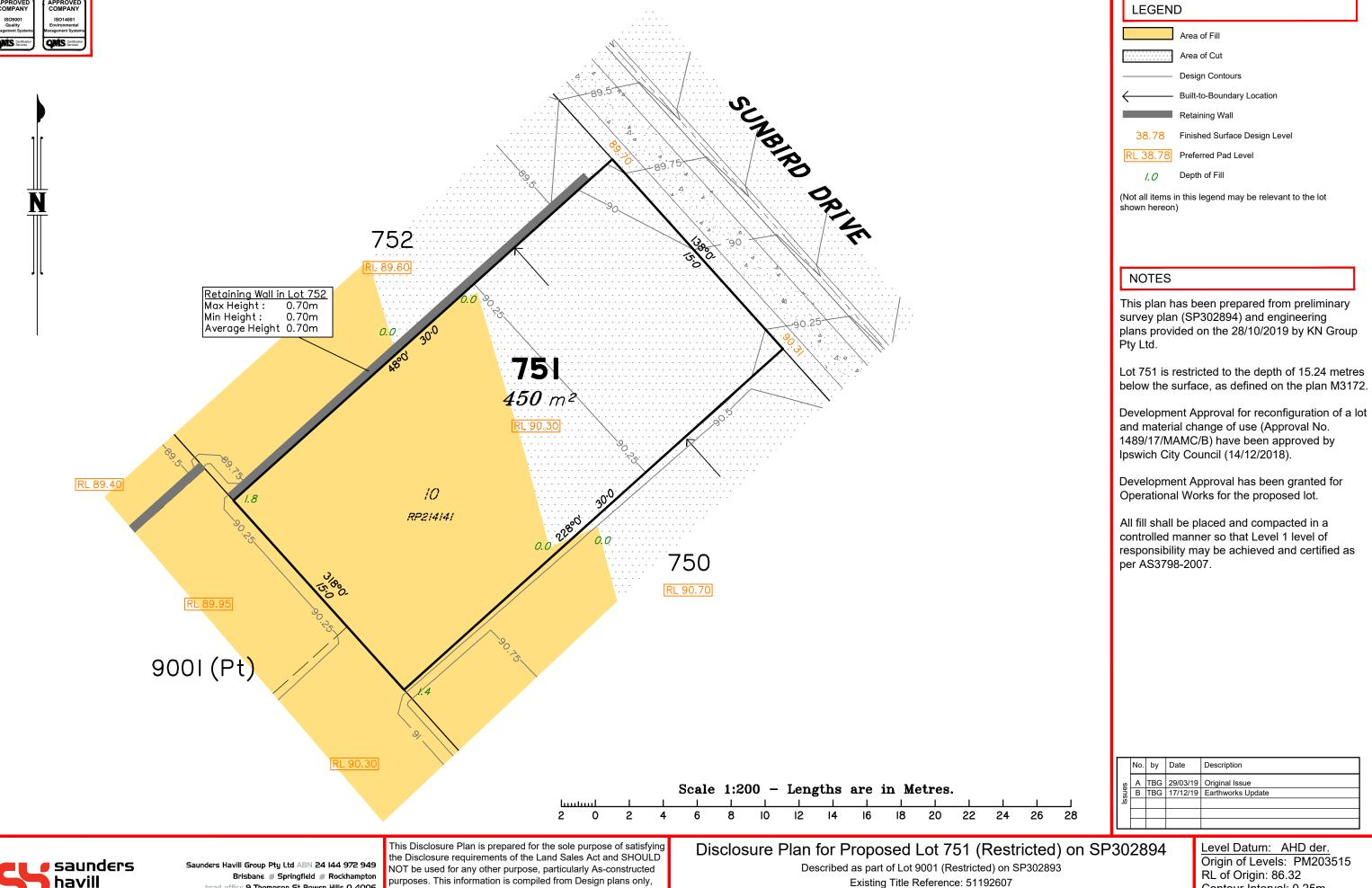
Scale @A3 1: 200



unless otherwise stated, and therefore is subject to final survey and construction of operational works.

Locality of Redbank Plains (Ipswich City Council)

Scale @A3 1: 200



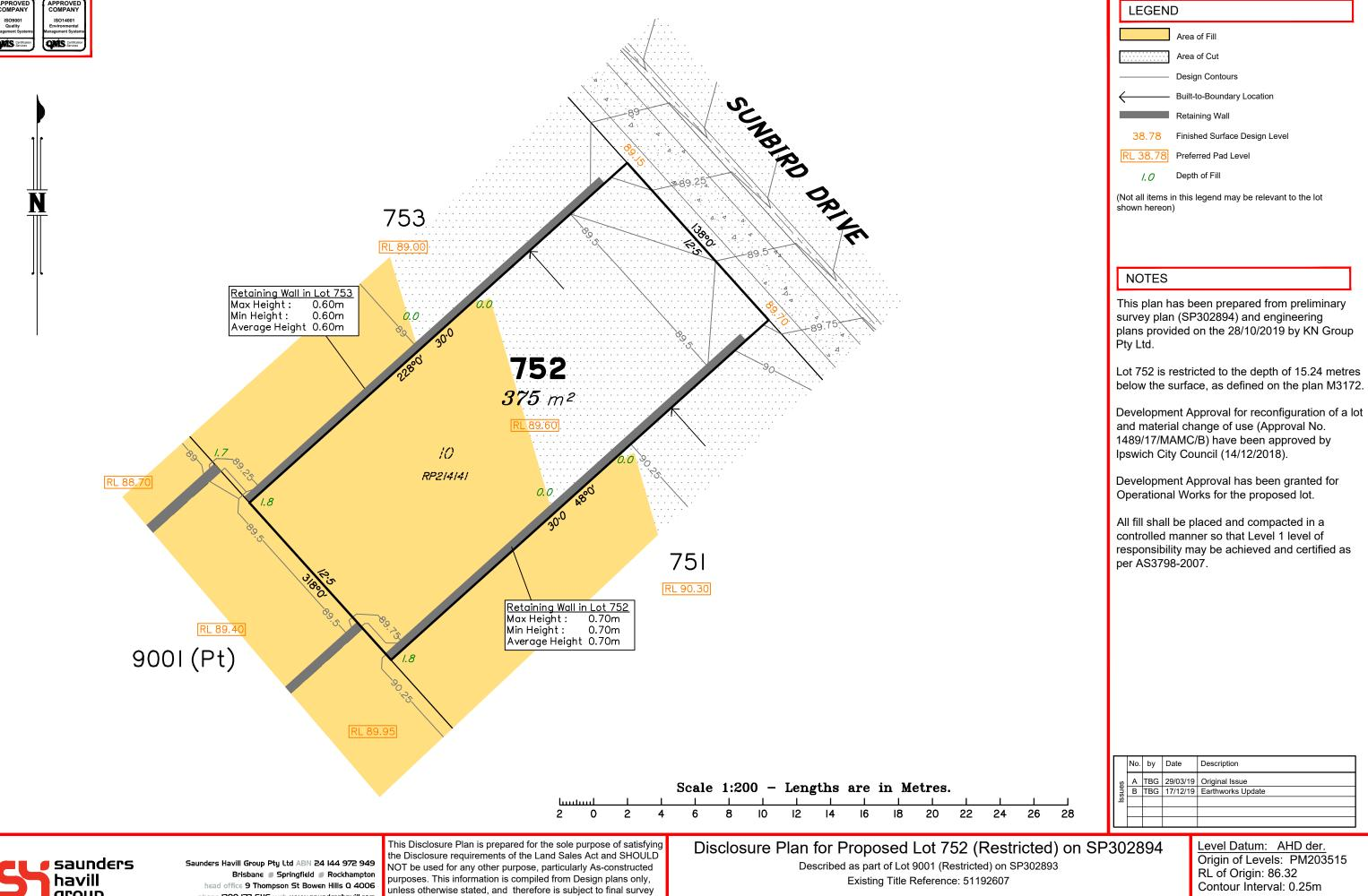
🏿 surveying 🎜 town planning 🗗 urban design 🗗 environmental management 🗗 landscape architecture

unless otherwise stated, and therefore is subject to final survey and construction of operational works.

Locality of Redbank Plains (Ipswich City Council)

Contour Interval: 0.25m

Scale @A3 1: 200



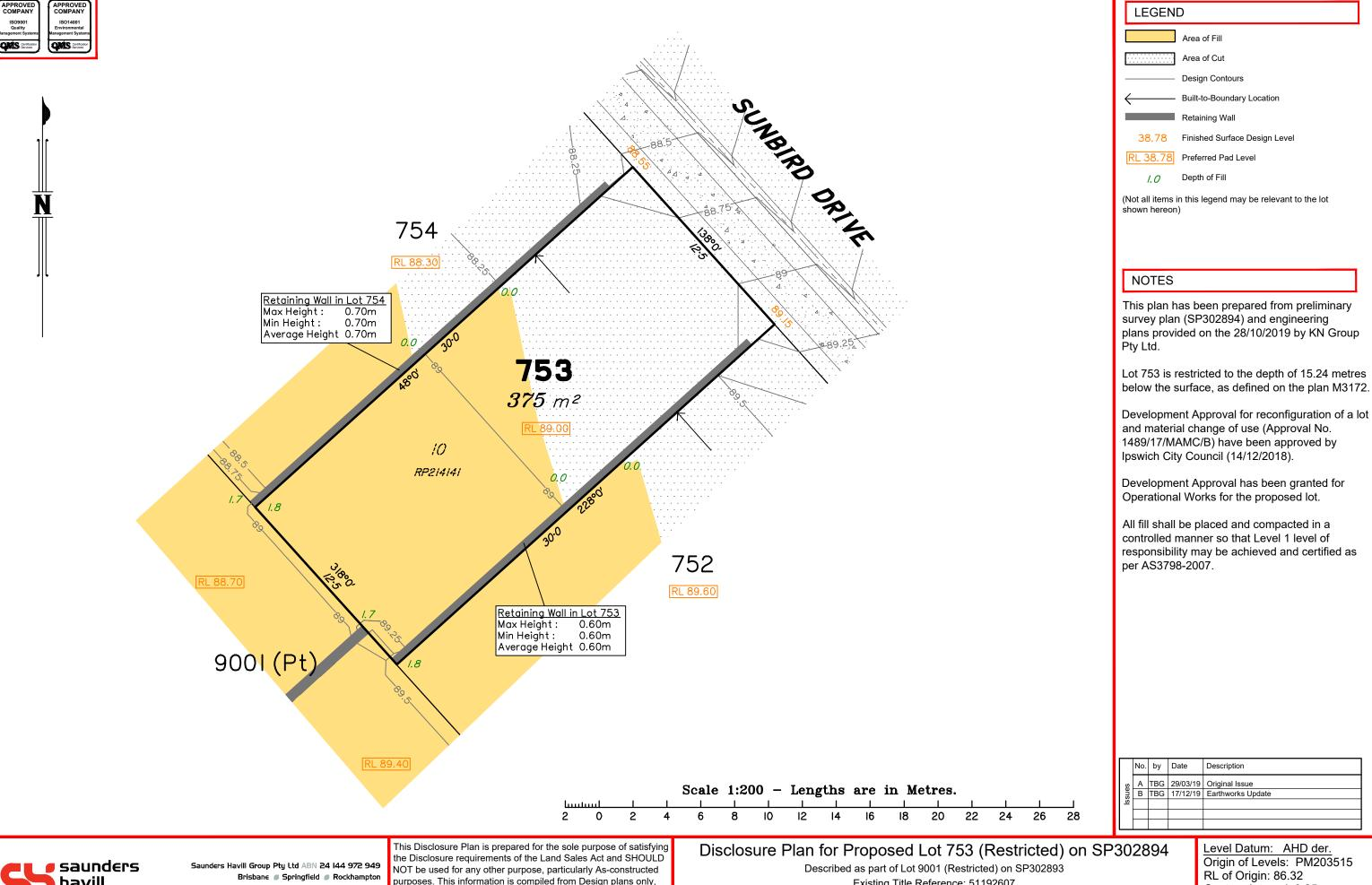


🏿 surveying 🎜 town planning 🗗 urban design 🗗 environmental management 🗗 landscape architecture

and construction of operational works.

Locality of Redbank Plains (Ipswich City Council)

Scale @A3 1: 200





🏿 surveying 🎜 town planning 🗗 urban design 🗗 environmental management 🗗 landscape architecture

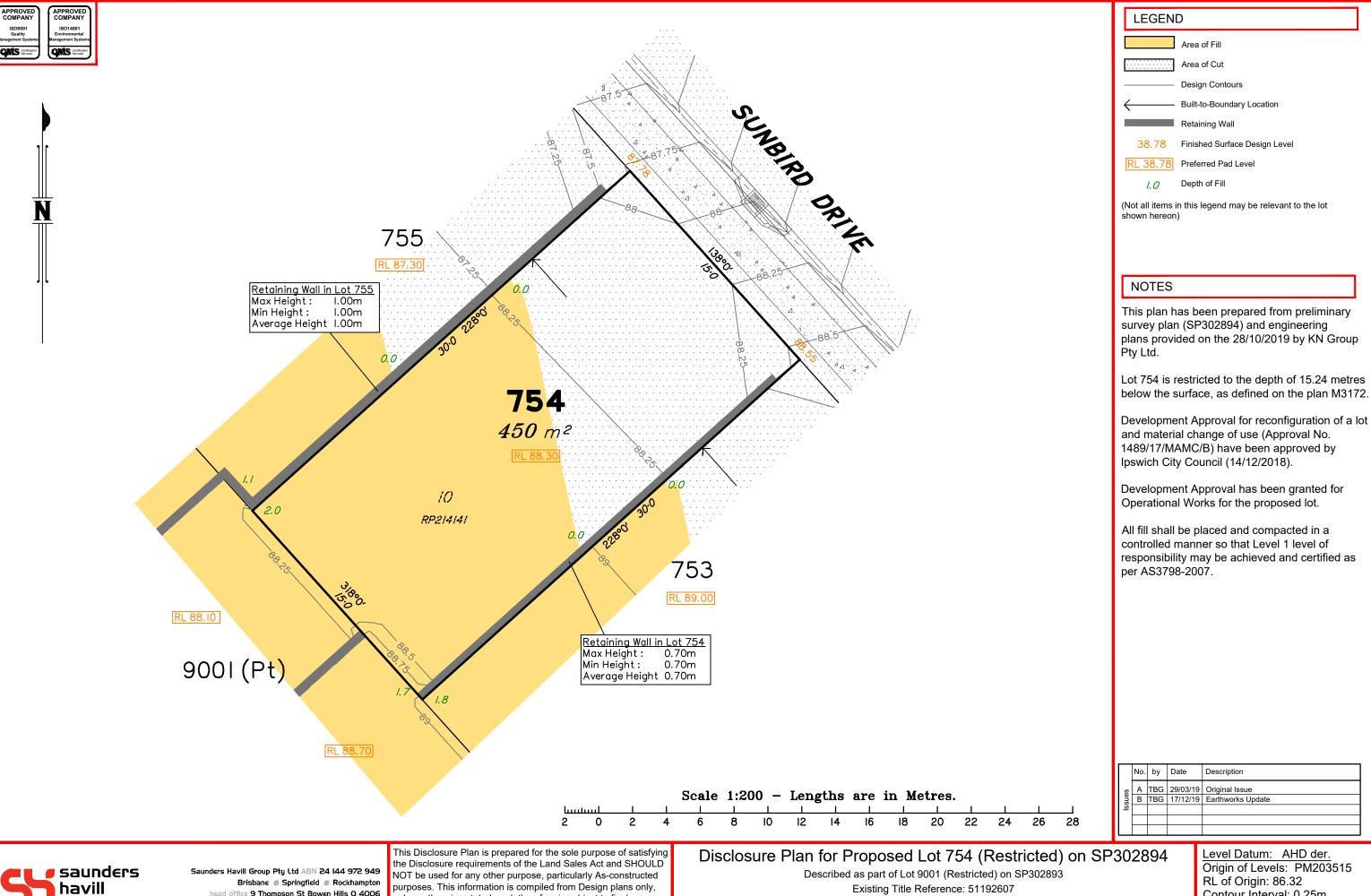
purposes. This information is compiled from Design plans only, unless otherwise stated, and therefore is subject to final survey and construction of operational works.

Existing Title Reference: 51192607

Locality of Redbank Plains (Ipswich City Council)

Contour Interval: 0.25m

Scale @A3 1: 200



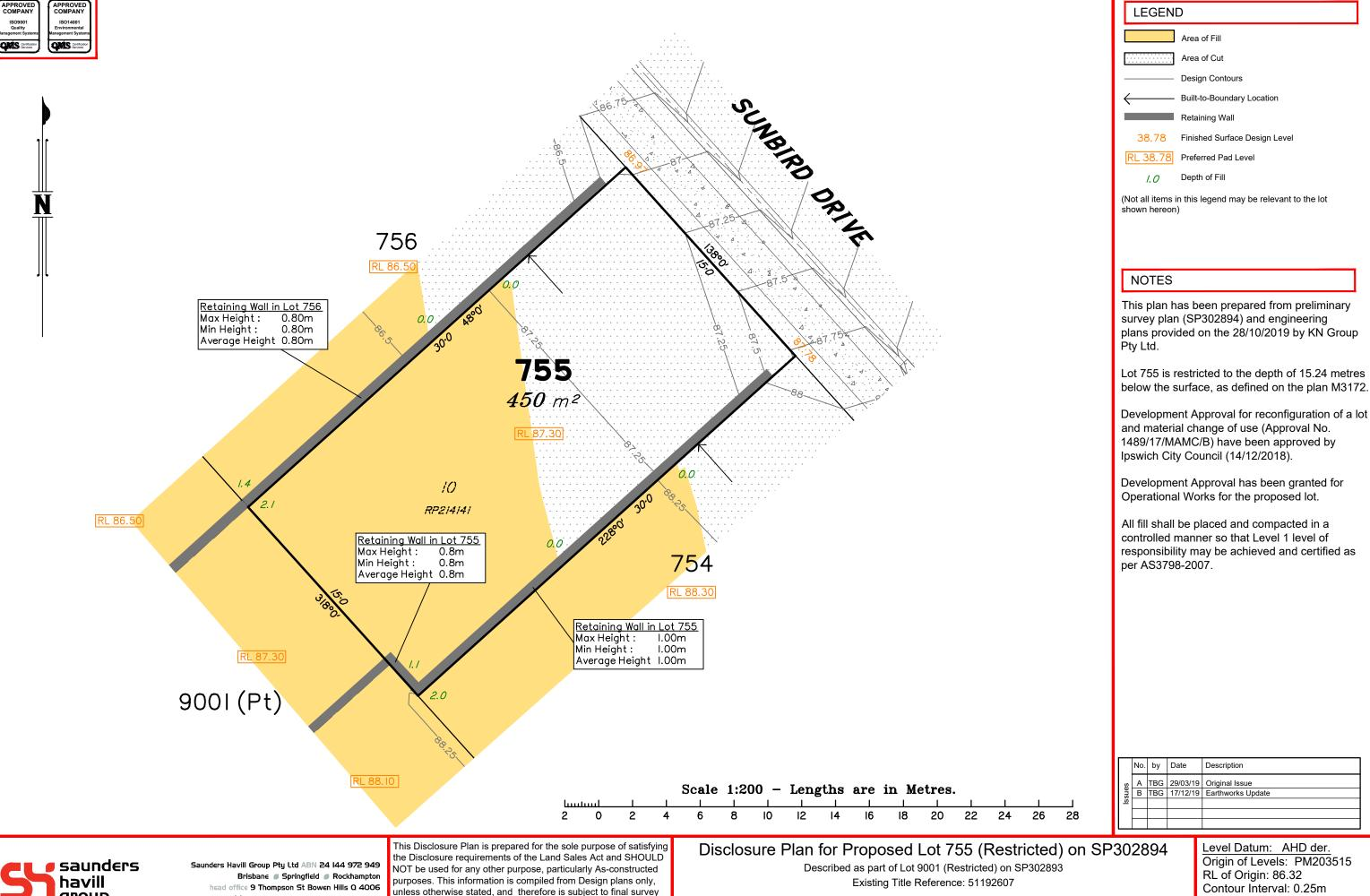
🏿 surveying 🎜 town planning 🗗 urban design 🗗 environmental management 🗗 landscape architecture

unless otherwise stated, and therefore is subject to final survey and construction of operational works.

Locality of Redbank Plains (Ipswich City Council)

Contour Interval: 0.25m

Scale @A3 1: 200



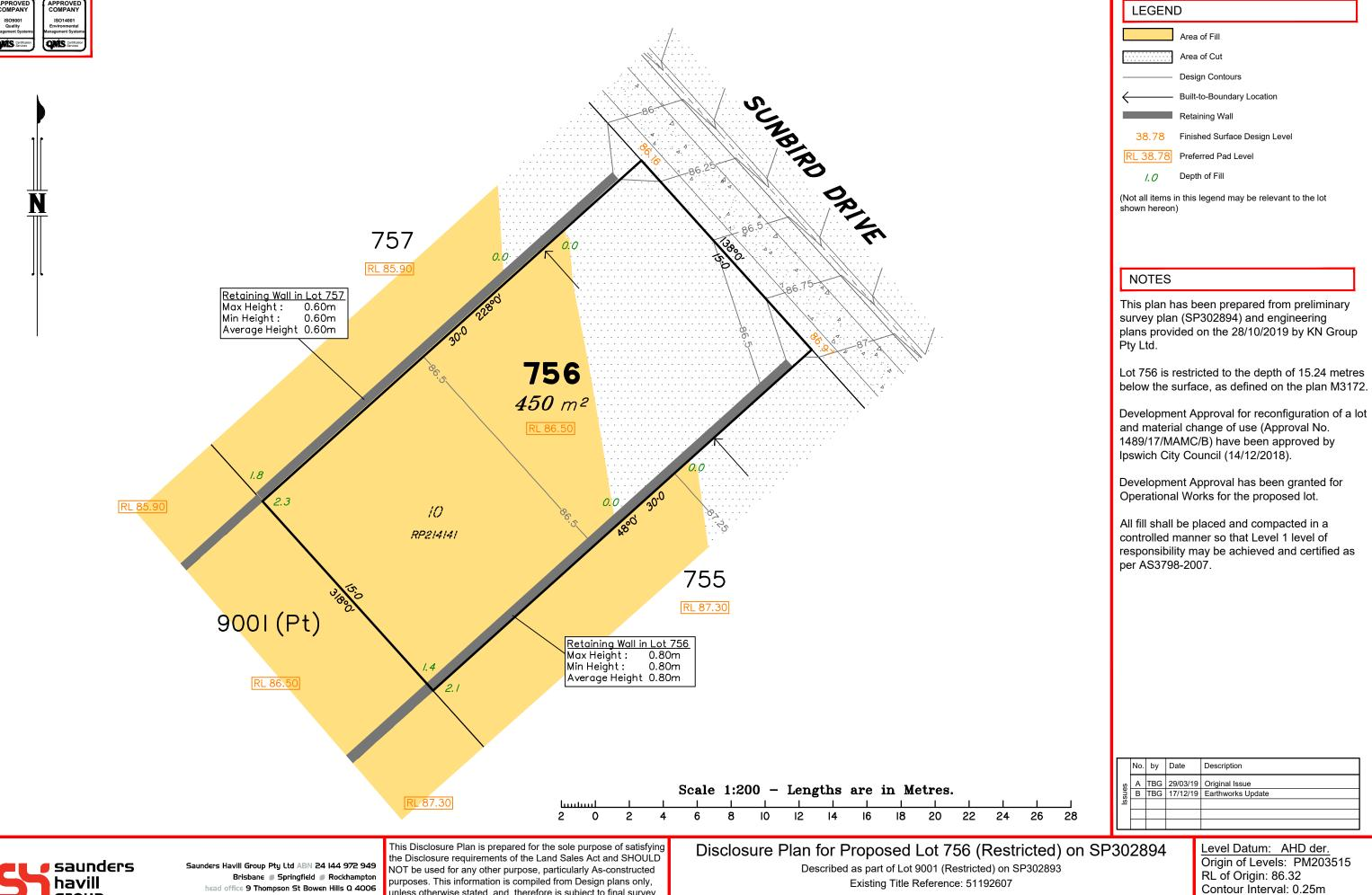


🏿 surveying 🎜 town planning 🗗 urban design 🗗 environmental management 🗗 landscape architecture

and construction of operational works.

Locality of Redbank Plains (Ipswich City Council)

Scale @A3 1: 200

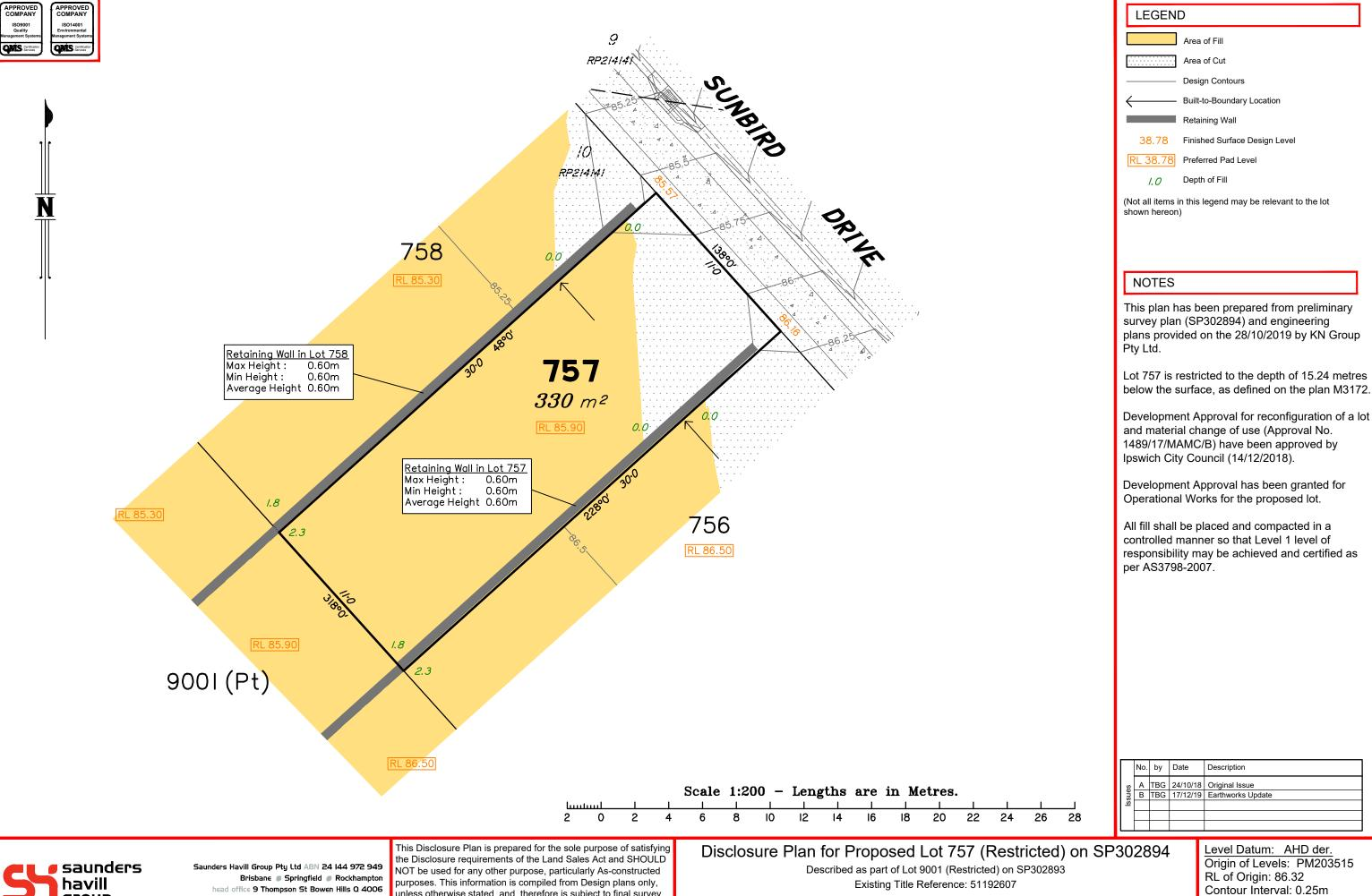




unless otherwise stated, and therefore is subject to final survey and construction of operational works. 🏿 surveying 🎜 town planning 🗗 urban design 🗗 environmental management 🗗 landscape architecture

Locality of Redbank Plains (Ipswich City Council)

Scale @A3 1: 200

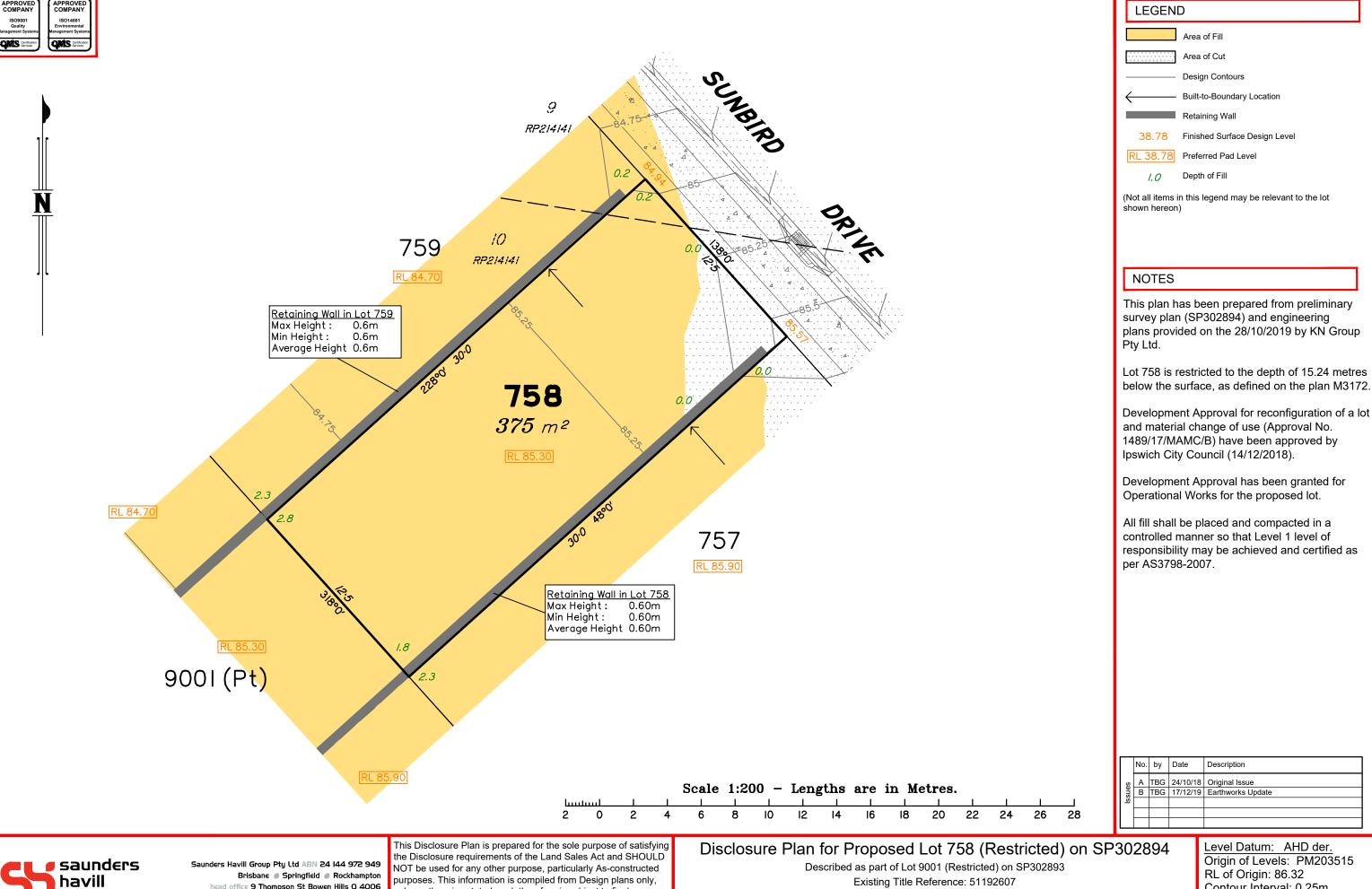


🏿 surveying 🎜 town planning 🗗 urban design 🗗 environmental management 🗗 landscape architecture

unless otherwise stated, and therefore is subject to final survey and construction of operational works.

Locality of Redbank Plains (Ipswich City Council)

Scale @A3 1: 200





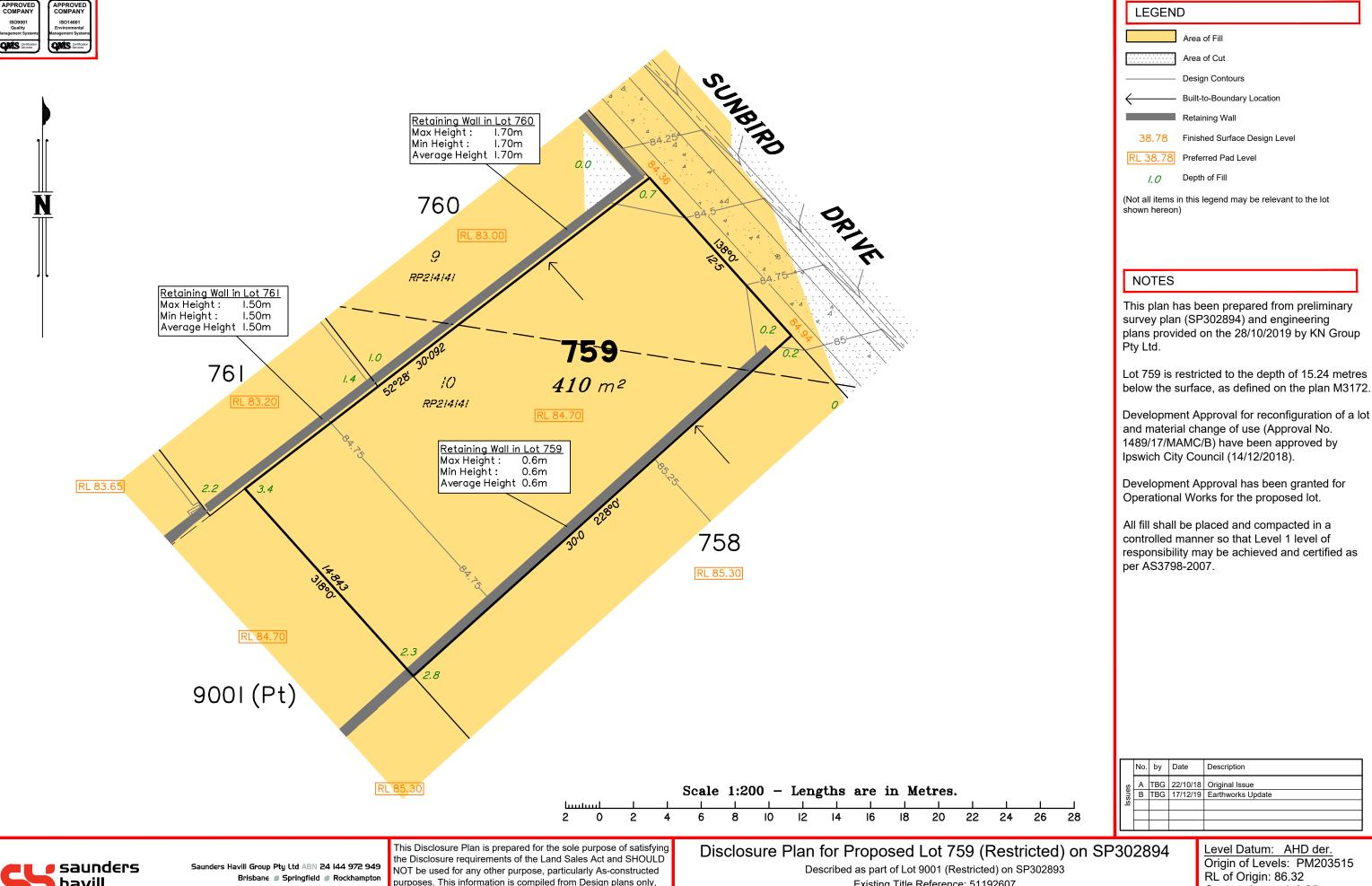
🏿 surveying 🎜 town planning 🗗 urban design 🗗 environmental management 🗗 landscape architecture

unless otherwise stated, and therefore is subject to final survey and construction of operational works.

Locality of Redbank Plains (Ipswich City Council)

Contour Interval: 0.25m

Scale @A3 1: 200



havill

🏿 surveying 🎜 town planning 🗗 urban design 🗗 environmental management 🗗 landscape architecture

head office 9 Thompson St Bowen Hills Q 4006 phone 1300 123 SHG web www.saundershavill.com

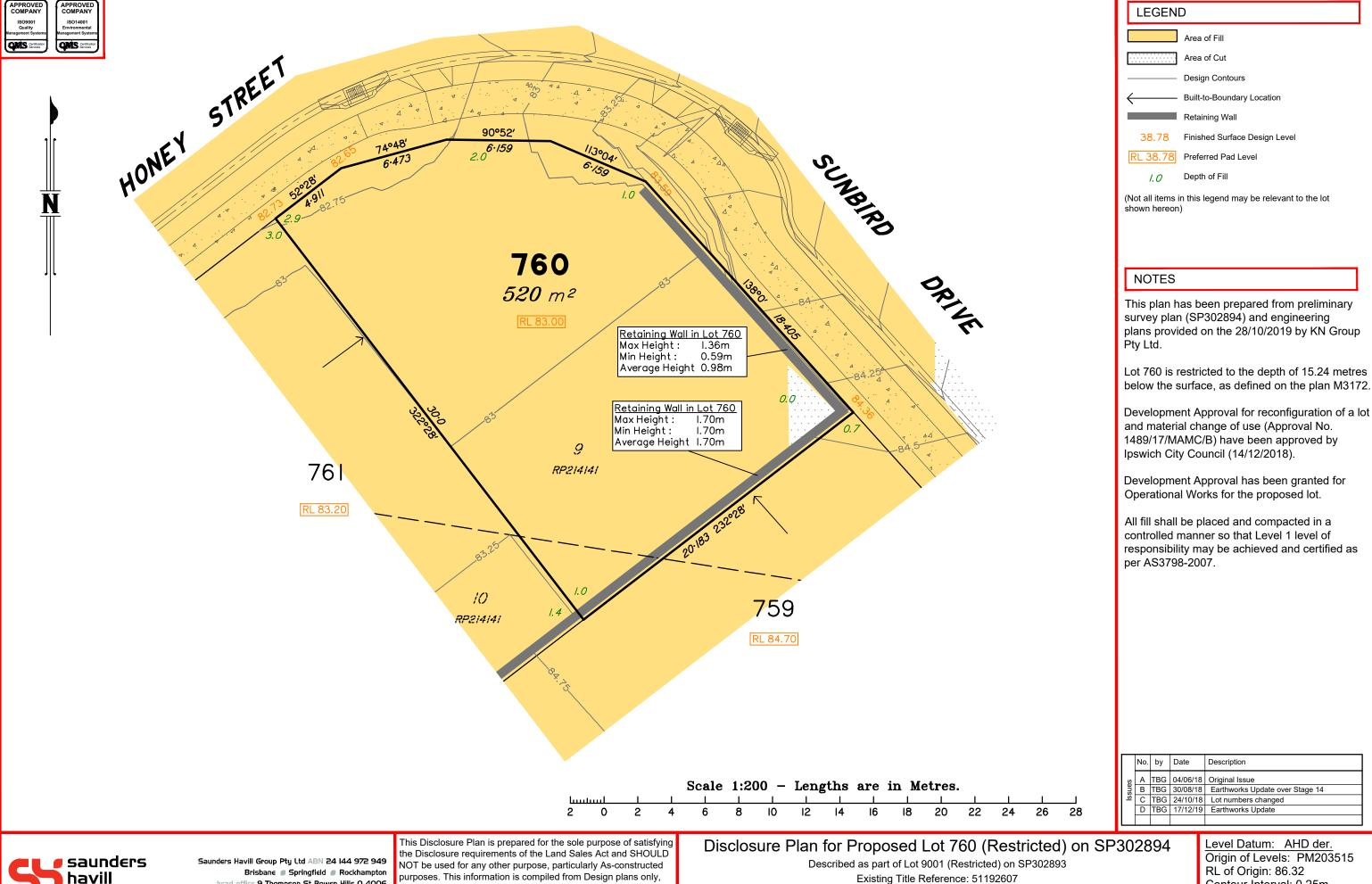
purposes. This information is compiled from Design plans only, unless otherwise stated, and therefore is subject to final survey and construction of operational works.

Existing Title Reference: 51192607

Locality of Redbank Plains (Ipswich City Council)

Contour Interval: 0.25m

Scale @A3 1: 200



havill

head office 9 Thompson St Bowen Hills Q 4006 phone 1300 123 SHG web www.saundershavill.com

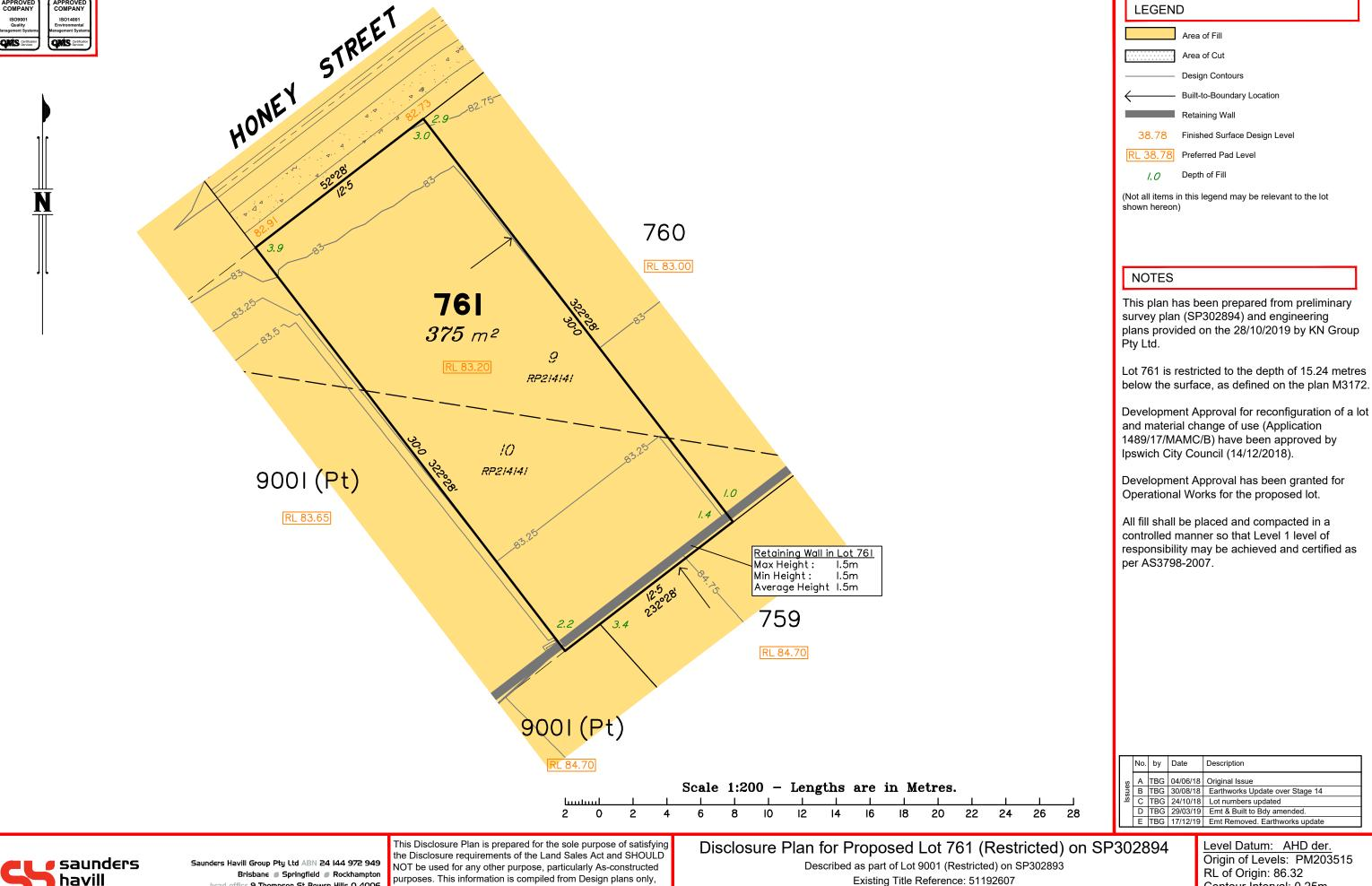
🏿 surveying 🎜 town planning 🗗 urban design 🗗 environmental management 🗗 landscape architecture

unless otherwise stated, and therefore is subject to final survey and construction of operational works.

Locality of Redbank Plains (Ipswich City Council)

Contour Interval: 0.25m

Scale @A3 1: 200



havill

head office 9 Thompson St Bowen Hills Q 4006 phone 1300 123 SHG web www.saundershavill.com

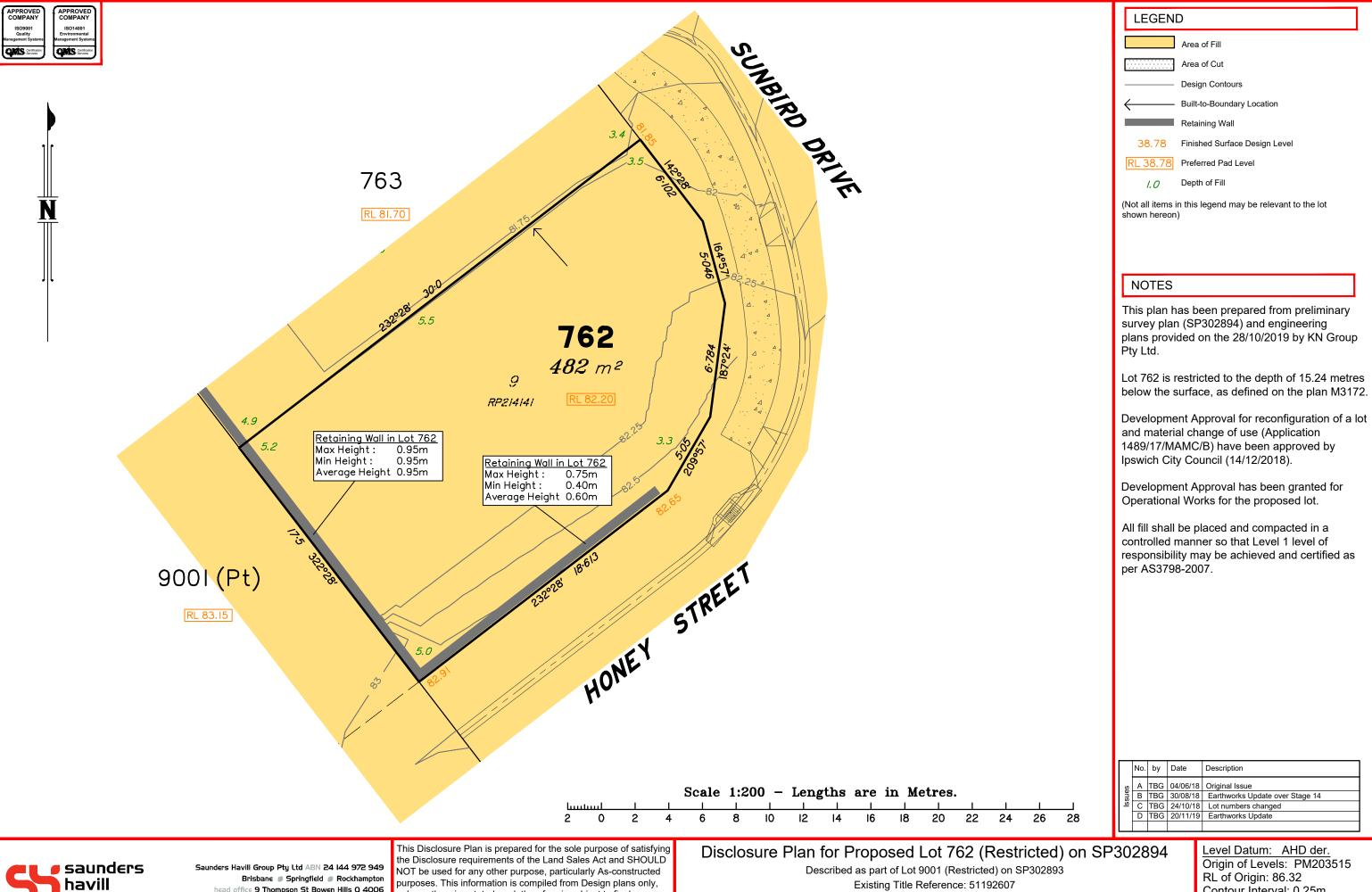
🏿 surveying 🎜 town planning 🗗 urban design 🗗 environmental management 🗗 landscape architecture

unless otherwise stated, and therefore is subject to final survey and construction of operational works.

Locality of Redbank Plains (Ipswich City Council)

Level Datum: AHD der. Origin of Levels: PM203515 Contour Interval: 0.25m

Scale @A3 1: 200





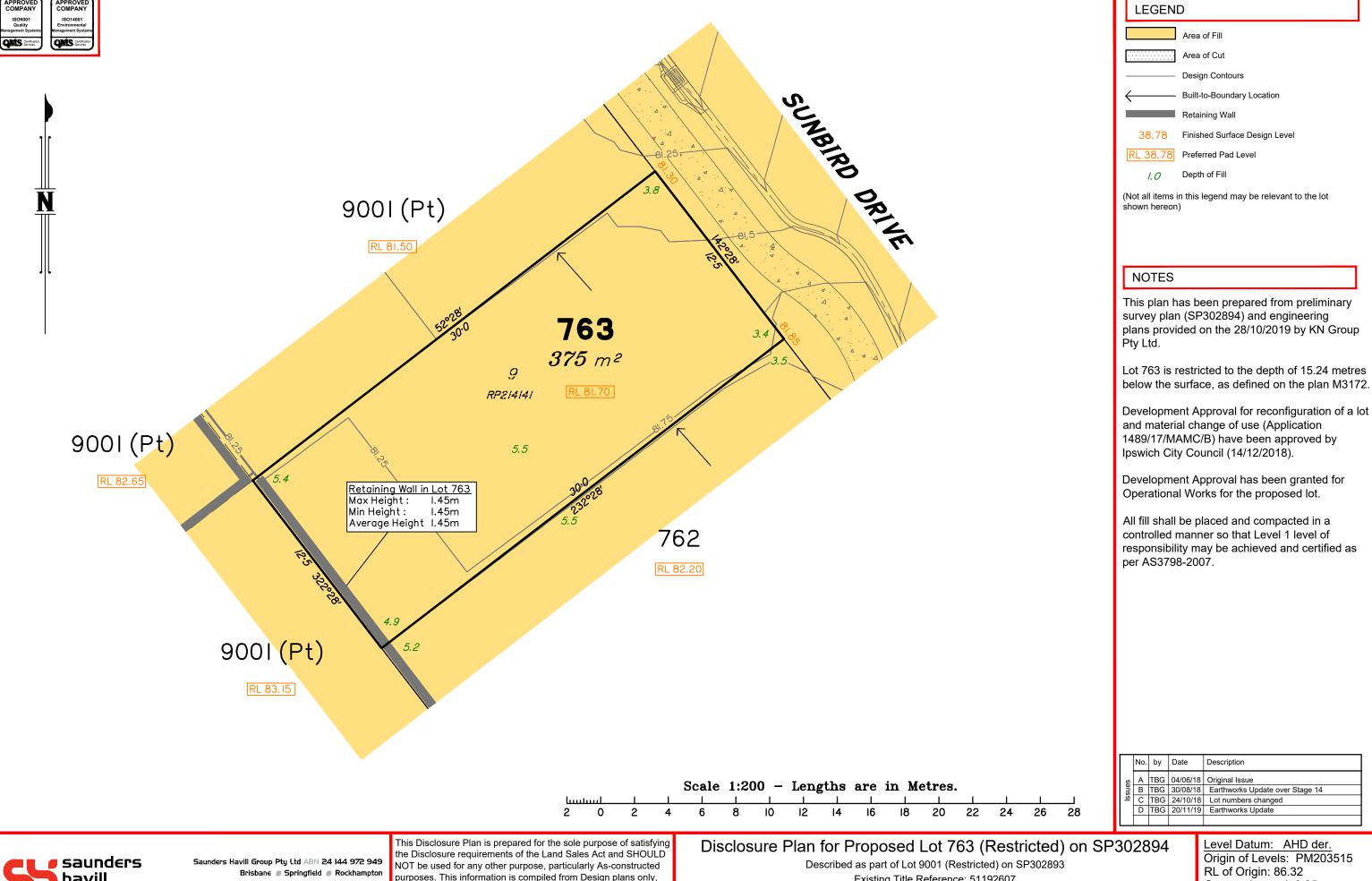
🏿 surveying 🎜 town planning 🗗 urban design 🗗 environmental management 🗗 landscape architecture

unless otherwise stated, and therefore is subject to final survey and construction of operational works.

Locality of Redbank Plains (Ipswich City Council)

Contour Interval: 0.25m

Scale @A3 1: 200





🏿 surveying 🎜 town planning 🗗 urban design 🗗 environmental management 🗗 landscape architecture

purposes. This information is compiled from Design plans only, unless otherwise stated, and therefore is subject to final survey and construction of operational works.

Existing Title Reference: 51192607

Locality of Redbank Plains (Ipswich City Council)

Contour Interval: 0.25m

Scale @A3 1: 200