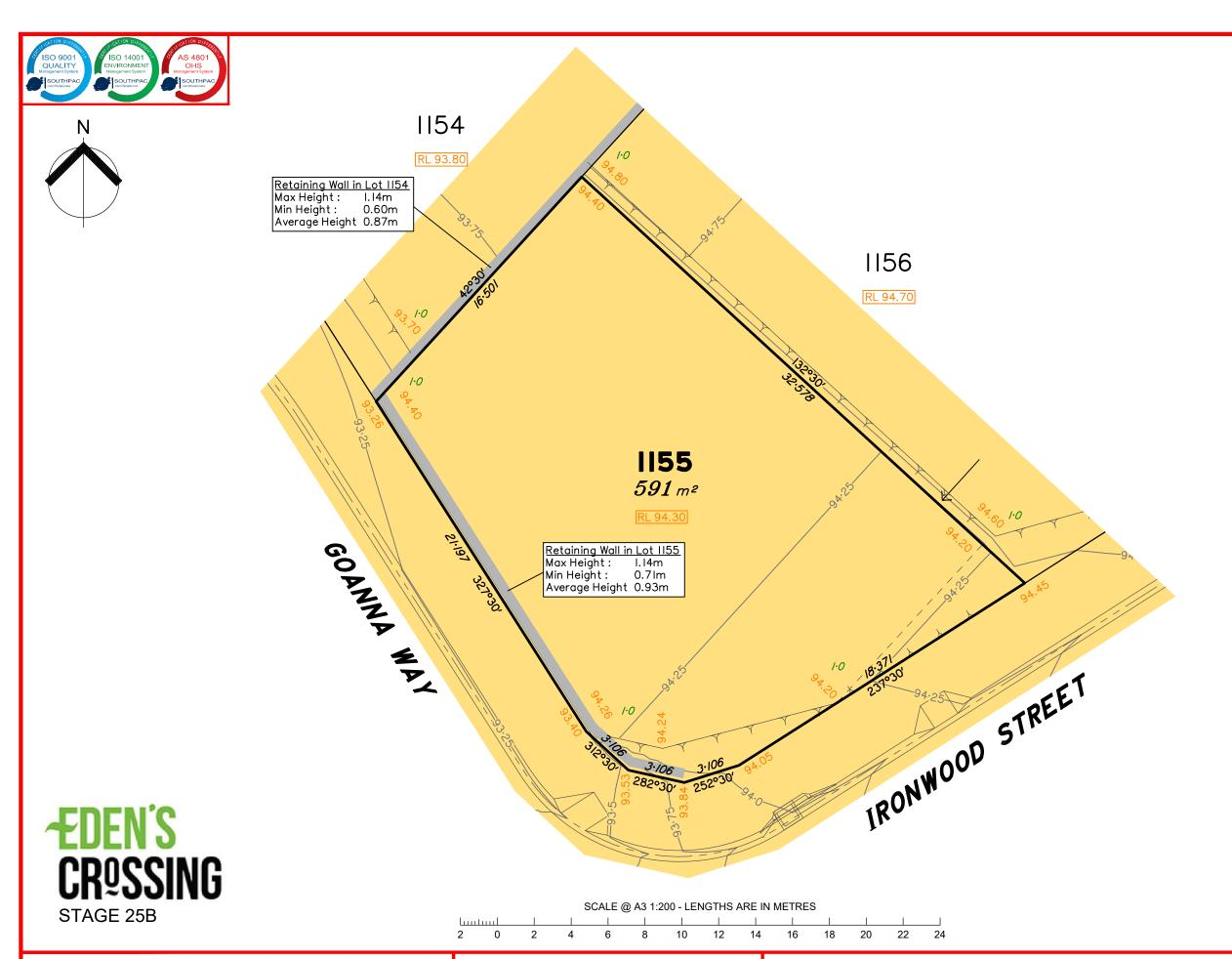
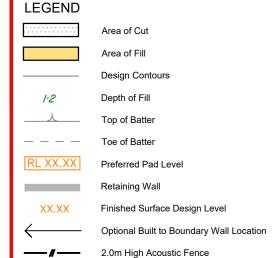


Locality of Redbank Plains (Ipswich City Council)

Scale @A3 1: 200





(Not all items in this legend may be relevant to the lot shown)

NOTES

This plan has been prepared from preliminary survey plan (SP330386) and engineering plans provided on the 07/12/2021 by KN Group Pty Ltd.

Development approval was granted for this subdivision by the Ipswich City Council on 18.12.2020 (Application No: 6898/2019/CA)

At the time of publication of the original issue of this plan, development approval for Operational Works for this lot, has not yet been approved.

A minimum of 1.0m of fill and capping is present on all Stage 25B lots. All fill shall be placed and compacted in a controlled manner under level 1 supervision and certification in accordance with A3798-2007.

PEET

	No.	by	Date	Chkd	Description
S	Α	TG	16/12/21	CU	Original Issue
senss					
<u> </u>					



Saunders Havill Group Pty Ltd ABN 24 144 972 949 Brisbane Springfield Rockhampton head office 9 Thompson St Bowen Hills Q 4006 phone 1300 123 SHG web www.saundershavill.com

■ surveying ■ town planning ■ urban design ■ environmental management ■ landscape architecture

This Disclosure Plan is prepared for the sole purpose of satisfying the Disclosure requirements of the Land Sales Act and SHOULD NOT be used for any other purpose, particularly As-constructed purposes. This information is compiled from Design plans only, unless otherwise stated, and therefore is subject to final survey and construction of operational works.

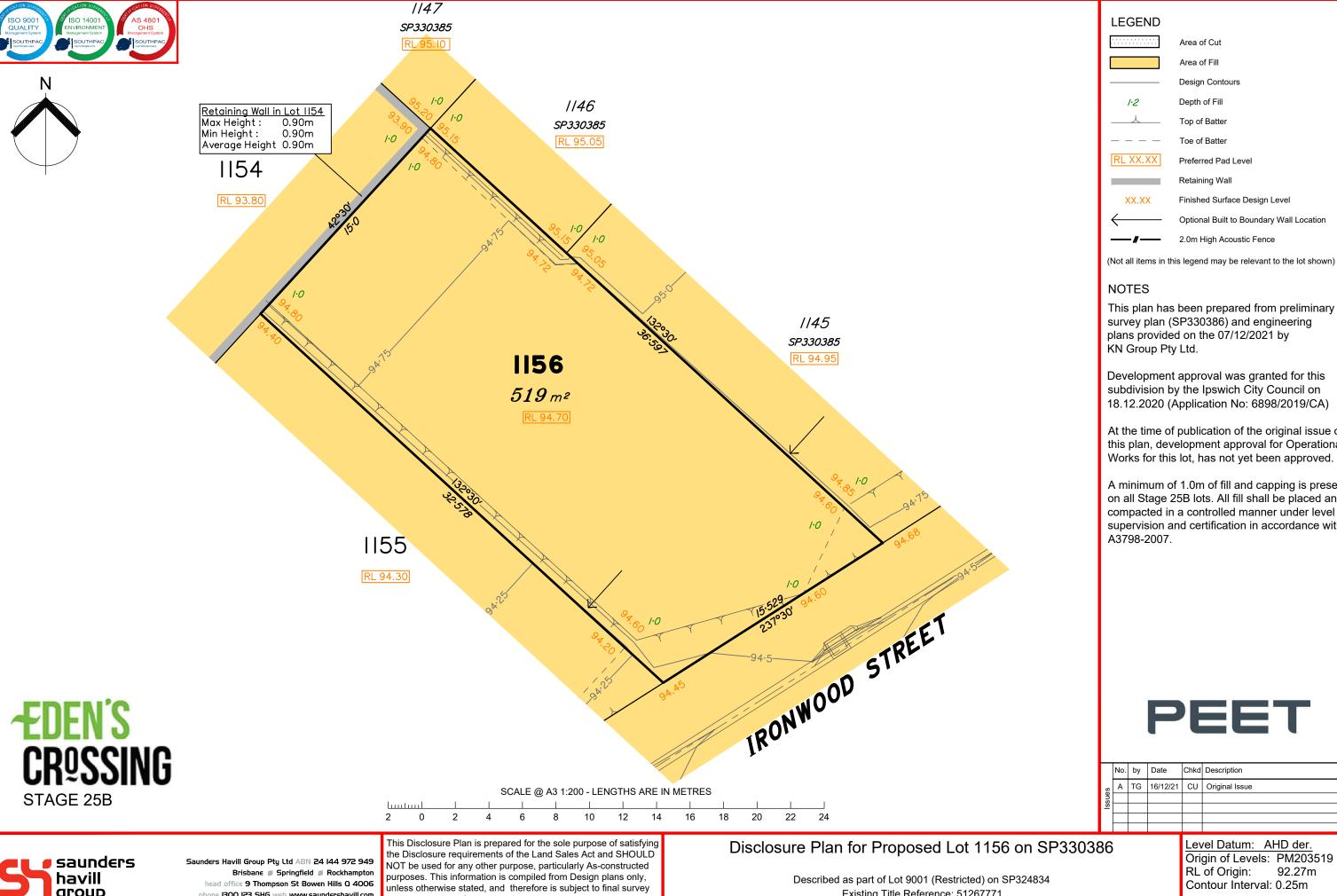
Disclosure Plan for Proposed Lot 1155 on SP330386

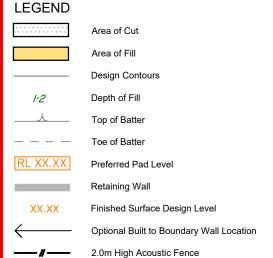
Described as part of Lot 9001 (Restricted) on SP324834 Existing Title Reference: 51267771

Locality of Redbank Plains (Ipswich City Council)

Level Datum: AHD der. Origin of Levels: PM203519 RL of Origin: 92.27m Contour Interval: 0.25m

Scale @A3 1: 200





This plan has been prepared from preliminary survey plan (SP330386) and engineering plans provided on the 07/12/2021 by KN Group Pty Ltd.

Development approval was granted for this subdivision by the Ipswich City Council on 18.12.2020 (Application No: 6898/2019/CA)

At the time of publication of the original issue of this plan, development approval for Operational Works for this lot, has not yet been approved.

A minimum of 1.0m of fill and capping is present on all Stage 25B lots. All fill shall be placed and compacted in a controlled manner under level 1 supervision and certification in accordance with A3798-2007.



	No.	by	Date	Chkd	Description
S	Α	TG	16/12/21	CU	Original Issue
enss					
<u>8</u>					



phone 1300 123 SHG web www.saundershavill.com

and construction of operational works.

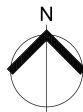
Existing Title Reference: 51267771

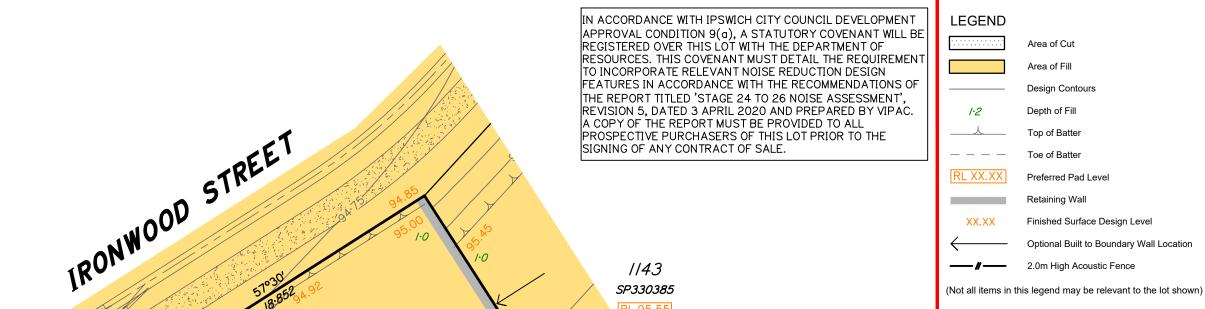
Locality of Redbank Plains (Ipswich City Council)

Level Datum: AHD der. Origin of Levels: PM203519 RL of Origin: 92.27m Contour Interval: 0.25m

Scale @A3 1: 200









1158

RL 95.00

CROSSING STAGE 25B

SCALE @ A3 1:200 - LENGTHS ARE IN METRES 18 20 16

PEET

Area of Cut

Area of Fill

Depth of Fill

Top of Batter

Toe of Batter Preferred Pad Level Retaining Wall

NOTES

KN Group Pty Ltd.

A3798-2007.

Finished Surface Design Level

2.0m High Acoustic Fence

This plan has been prepared from preliminary

survey plan (SP330386) and engineering plans provided on the 07/12/2021 by

Development approval was granted for this subdivision by the Ipswich City Council on

18.12.2020 (Application No: 6898/2019/CA)

At the time of publication of the original issue of this plan, development approval for Operational Works for this lot, has not yet been approved.

A minimum of 1.0m of fill and capping is present on all Stage 25B lots. All fill shall be placed and compacted in a controlled manner under level 1 supervision and certification in accordance with

Optional Built to Boundary Wall Location

Design Contours

	sen	No.	by	Date	Chkd	Description
		Α	TG	16/12/21	CU	Original Issue
	Iss					



Saunders Havill Group Pty Ltd ABN 24 144 972 949 Brisbane Springfield Rockhampton

head office 9 Thompson St Bowen Hills Q 4006 phone 1300 123 SHG web www.saundershavill.com ø surveying ø town planning ø urban design ø environmental management ø landscape architecture

This Disclosure Plan is prepared for the sole purpose of satisfying the Disclosure requirements of the Land Sales Act and SHOULD NOT be used for any other purpose, particularly As-constructed purposes. This information is compiled from Design plans only, unless otherwise stated, and therefore is subject to final survey and construction of operational works.

Disclosure Plan for Proposed Lot 1157 on SP330386

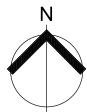
Described as part of Lot 9001 (Restricted) on SP324834 Existing Title Reference: 51267771

Locality of Redbank Plains (Ipswich City Council)

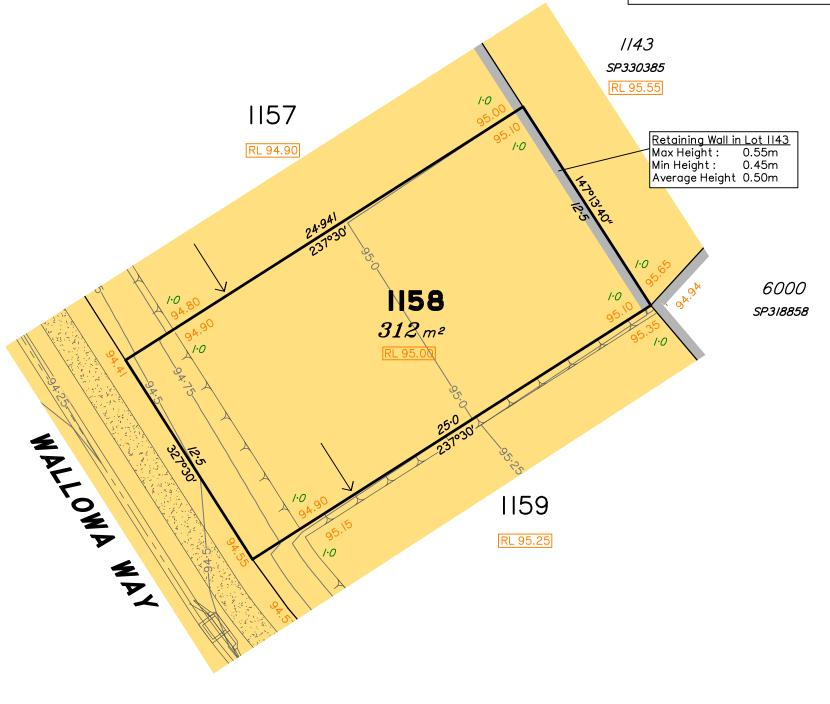
Level Datum: AHD der. Origin of Levels: PM203519 RL of Origin: 92.27m Contour Interval: 0.25m

Scale @A3 1: 200





IN ACCORDANCE WITH IPSWICH CITY COUNCIL DEVELOPMENT APPROVAL CONDITION 9(a), A STATUTORY COVENANT WILL BE REGISTERED OVER THIS LOT WITH THE DEPARTMENT OF RESOURCES. THIS COVENANT MUST DETAIL THE REQUIREMENT TO INCORPORATE RELEVANT NOISE REDUCTION DESIGN FEATURES IN ACCORDANCE WITH THE RECOMMENDATIONS OF THE REPORT TITLED 'STAGE 24 TO 26 NOISE ASSESSMENT', REVISION 5, DATED 3 APRIL 2020 AND PREPARED BY VIPAC. A COPY OF THE REPORT MUST BE PROVIDED TO ALL PROSPECTIVE PURCHASERS OF THIS LOT PRIOR TO THE SIGNING OF ANY CONTRACT OF SALE.



SCALE @ A3 1:200 - LENGTHS ARE IN METRES

18

16

20

LEGEND Area of Cut Area of Fill **Design Contours** Depth of Fill Top of Batter Toe of Batter Preferred Pad Level Retaining Wall Finished Surface Design Level Optional Built to Boundary Wall Location 2.0m High Acoustic Fence (Not all items in this legend may be relevant to the lot shown)

NOTES

This plan has been prepared from preliminary survey plan (SP330386) and engineering plans provided on the 07/12/2021 by KN Group Pty Ltd.

Development approval was granted for this subdivision by the Ipswich City Council on 18.12.2020 (Application No: 6898/2019/CA)

At the time of publication of the original issue of this plan, development approval for Operational Works for this lot, has not yet been approved.

A minimum of 1.0m of fill and capping is present on all Stage 25B lots. All fill shall be placed and compacted in a controlled manner under level 1 supervision and certification in accordance with A3798-2007.

PEET

	No.	by	Date	Chkd	Description
S	Α	TG	16/12/21	CU	Original Issue
enss					
<u>s</u>					



STAGE 25B

CROSSING

Saunders Havill Group Pty Ltd ABN 24 144 972 949

Brisbane Springfield Rockhampton head office 9 Thompson St Bowen Hills Q 4006 phone 1300 123 SHG web www.saundershavill.com ø surveying ø town planning ø urban design ø environmental management ø landscape architecture

This Disclosure Plan is prepared for the sole purpose of satisfying the Disclosure requirements of the Land Sales Act and SHOULD NOT be used for any other purpose, particularly As-constructed purposes. This information is compiled from Design plans only, unless otherwise stated, and therefore is subject to final survey and construction of operational works.

Disclosure Plan for Proposed Lot 1158 on SP330386

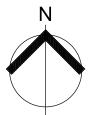
Described as part of Lot 9001 (Restricted) on SP324834 Existing Title Reference: 51267771

Locality of Redbank Plains (Ipswich City Council)

Level Datum: AHD der. Origin of Levels: PM203519 RL of Origin: 92.27m Contour Interval: 0.25m

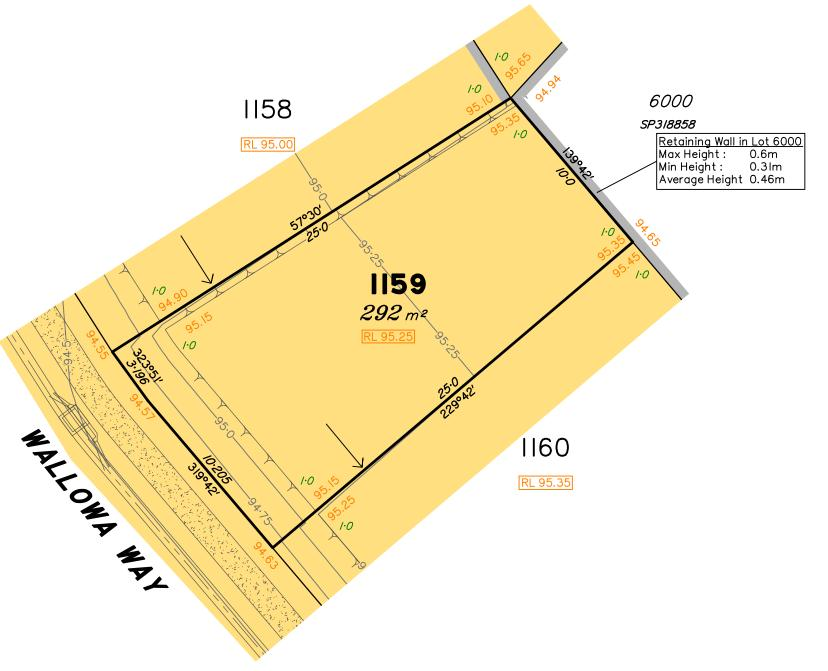
Scale @A3 1: 200





IN ACCORDANCE WITH IPSWICH CITY COUNCIL DEVELOPMENT APPROVAL CONDITION 9(a), A STATUTORY COVENANT WILL BE REGISTERED OVER THIS LOT WITH THE DEPARTMENT OF RESOURCES. THIS COVENANT MUST DETAIL THE REQUIREMENT TO INCORPORATE RELEVANT NOISE REDUCTION DESIGN FEATURES IN ACCORDANCE WITH THE RECOMMENDATIONS OF THE REPORT TITLED 'STAGE 24 TO 26 NOISE ASSESSMENT', REVISION 5, DATED 3 APRIL 2020 AND PREPARED BY VIPAC. A COPY OF THE REPORT MUST BE PROVIDED TO ALL PROSPECTIVE PURCHASERS OF THIS LOT PRIOR TO THE SIGNING OF ANY CONTRACT OF SALE.

//43 SP330385 RL 95.55



NOTES

LEGEND

Area of Cut

Area of Fill

Depth of Fill

Top of Batter

Toe of Batter

Preferred Pad Level Retaining Wall

Finished Surface Design Level

2.0m High Acoustic Fence

(Not all items in this legend may be relevant to the lot shown)

Optional Built to Boundary Wall Location

Design Contours

This plan has been prepared from preliminary survey plan (SP330386) and engineering plans provided on the 07/12/2021 by KN Group Pty Ltd.

Development approval was granted for this subdivision by the Ipswich City Council on 18.12.2020 (Application No: 6898/2019/CA)

At the time of publication of the original issue of this plan, development approval for Operational Works for this lot, has not yet been approved.

A minimum of 1.0m of fill and capping is present on all Stage 25B lots. All fill shall be placed and compacted in a controlled manner under level 1 supervision and certification in accordance with A3798-2007.

PEET

	No.	by	Date	Chkd	Description				
S	Α	TG	16/12/21	CU	Original Issue				
senss									
<u>s</u>									



SCALE @ A3 1:200 - LENGTHS ARE IN METRES 18 20 16

saunders havill group

Saunders Havill Group Pty Ltd ABN 24 144 972 949 Brisbane Springfield Rockhampton head office 9 Thompson St Bowen Hills Q 4006 phone 1300 123 SHG web www.saundershavill.com

the Disclosure requirements of the Land Sales Act and SHOULD NOT be used for any other purpose, particularly As-constructed purposes. This information is compiled from Design plans only, unless otherwise stated, and therefore is subject to final survey and construction of operational works. 🏿 surveying 🎜 town planning 🗗 urban design 🗗 environmental management 🗗 landscape architecture

This Disclosure Plan is prepared for the sole purpose of satisfying

Disclosure Plan for Proposed Lot 1159 on SP330386

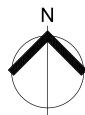
Described as part of Lot 9001 (Restricted) on SP324834 Existing Title Reference: 51267771

Locality of Redbank Plains (Ipswich City Council)

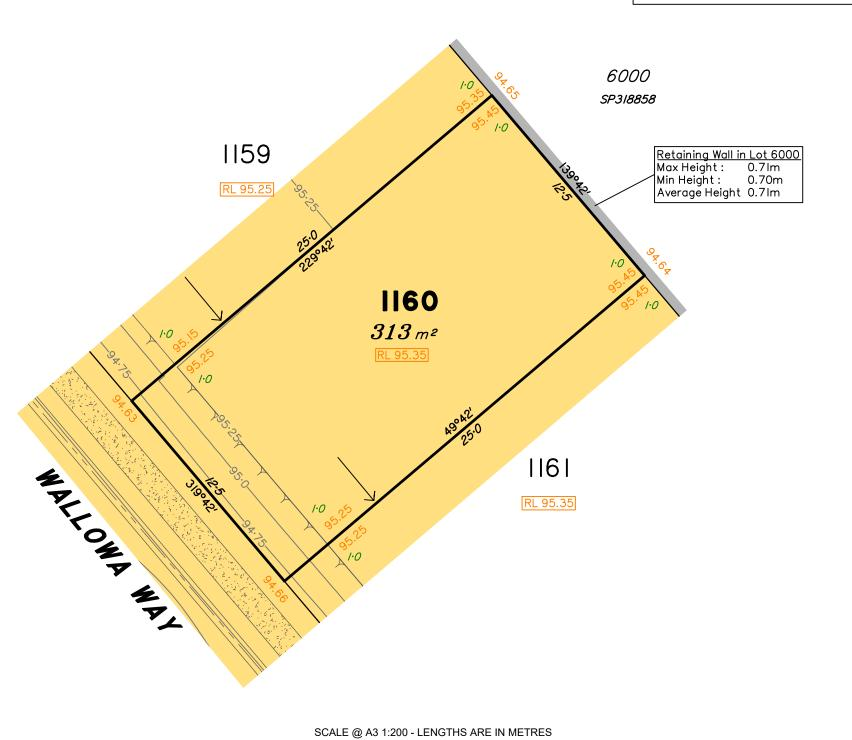
Level Datum: AHD der. Origin of Levels: PM203519 RL of Origin: 92.27m Contour Interval: 0.25m

Scale @A3 1: 200





IN ACCORDANCE WITH IPSWICH CITY COUNCIL DEVELOPMENT APPROVAL CONDITION 9(a), A STATUTORY COVENANT WILL BE REGISTERED OVER THIS LOT WITH THE DEPARTMENT OF RESOURCES. THIS COVENANT MUST DETAIL THE REQUIREMENT TO INCORPORATE RELEVANT NOISE REDUCTION DESIGN FEATURES IN ACCORDANCE WITH THE RECOMMENDATIONS OF THE REPORT TITLED 'STAGE 24 TO 26 NOISE ASSESSMENT', REVISION 5, DATED 3 APRIL 2020 AND PREPARED BY VIPAC. A COPY OF THE REPORT MUST BE PROVIDED TO ALL PROSPECTIVE PURCHASERS OF THIS LOT PRIOR TO THE SIGNING OF ANY CONTRACT OF SALE.



18

16

20

LEGEND Area of Cut Area of Fill **Design Contours** Depth of Fill Top of Batter Toe of Batter Preferred Pad Level Retaining Wall Finished Surface Design Level Optional Built to Boundary Wall Location 2.0m High Acoustic Fence (Not all items in this legend may be relevant to the lot shown)

NOTES

This plan has been prepared from preliminary survey plan (SP330386) and engineering plans provided on the 07/12/2021 by KN Group Pty Ltd.

Development approval was granted for this subdivision by the Ipswich City Council on 18.12.2020 (Application No: 6898/2019/CA)

At the time of publication of the original issue of this plan, development approval for Operational Works for this lot, has not yet been approved.

A minimum of 1.0m of fill and capping is present on all Stage 25B lots. All fill shall be placed and compacted in a controlled manner under level 1 supervision and certification in accordance with A3798-2007.

PEET

	No.	by	Date	Chkd	Description
Se	Α	TG	16/12/21	CU	Original Issue
ssue					
<u>s</u>					
•					



STAGE 25B

CROSSING

Saunders Havill Group Pty Ltd ABN 24 144 972 949 Brisbane Springfield Rockhampton head office 9 Thompson St Bowen Hills Q 4006

phone 1300 123 SHG web www.saundershavill.com

This Disclosure Plan is prepared for the sole purpose of satisfying the Disclosure requirements of the Land Sales Act and SHOULD NOT be used for any other purpose, particularly As-constructed purposes. This information is compiled from Design plans only, unless otherwise stated, and therefore is subject to final survey and construction of operational works.

luutuul

Disclosure Plan for Proposed Lot 1160 on SP330386

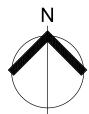
Described as part of Lot 9001 (Restricted) on SP324834 Existing Title Reference: 51267771

Locality of Redbank Plains (Ipswich City Council)

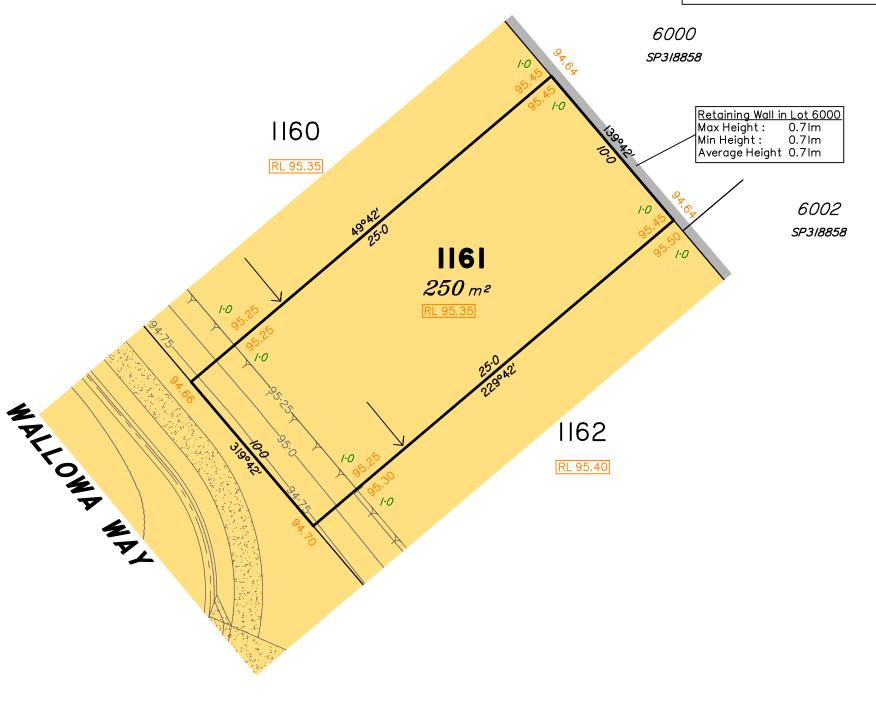
Level Datum: AHD der. Origin of Levels: PM203519 RL of Origin: 92.27m Contour Interval: 0.25m


Scale @A3 1: 200





IN ACCORDANCE WITH IPSWICH CITY COUNCIL DEVELOPMENT APPROVAL CONDITION 9(a), A STATUTORY COVENANT WILL BE REGISTERED OVER THIS LOT WITH THE DEPARTMENT OF RESOURCES. THIS COVENANT MUST DETAIL THE REQUIREMENT TO INCORPORATE RELEVANT NOISE REDUCTION DESIGN FEATURES IN ACCORDANCE WITH THE RECOMMENDATIONS OF THE REPORT TITLED 'STAGE 24 TO 26 NOISE ASSESSMENT', REVISION 5, DATED 3 APRIL 2020 AND PREPARED BY VIPAC. A COPY OF THE REPORT MUST BE PROVIDED TO ALL PROSPECTIVE PURCHASERS OF THIS LOT PRIOR TO THE SIGNING OF ANY CONTRACT OF SALE.





NOTES

This plan has been prepared from preliminary survey plan (SP330386) and engineering plans provided on the 07/12/2021 by KN Group Pty Ltd.

Development approval was granted for this subdivision by the Ipswich City Council on 18.12.2020 (Application No: 6898/2019/CA)

At the time of publication of the original issue of this plan, development approval for Operational Works for this lot, has not yet been approved.

A minimum of 1.0m of fill and capping is present on all Stage 25B lots. All fill shall be placed and compacted in a controlled manner under level 1 supervision and certification in accordance with A3798-2007.

PEET

		No.	by	Date	Chkd	Description			
	Se	Α	TG	16/12/21	CU	Original Issue			
	enssi								
	<u></u>								



STAGE 25B

CROSSING

Saunders Havill Group Pty Ltd ABN 24 144 972 949

Brisbane Springfield Rockhampton head office 9 Thompson St Bowen Hills Q 4006 phone 1300 123 SHG web www.saundershavill.com

This Disclosure Plan is prepared for the sole purpose of satisfying the Disclosure requirements of the Land Sales Act and SHOULD NOT be used for any other purpose, particularly As-constructed purposes. This information is compiled from Design plans only, unless otherwise stated, and therefore is subject to final survey and construction of operational works.

SCALE @ A3 1:200 - LENGTHS ARE IN METRES

18

16

20

Disclosure Plan for Proposed Lot 1161 on SP330386


Described as part of Lot 9001 (Restricted) on SP324834 Existing Title Reference: 51267771

Locality of Redbank Plains (Ipswich City Council)

Level Datum: AHD der. Origin of Levels: PM203519 RL of Origin: 92.27m Contour Interval: 0.25m

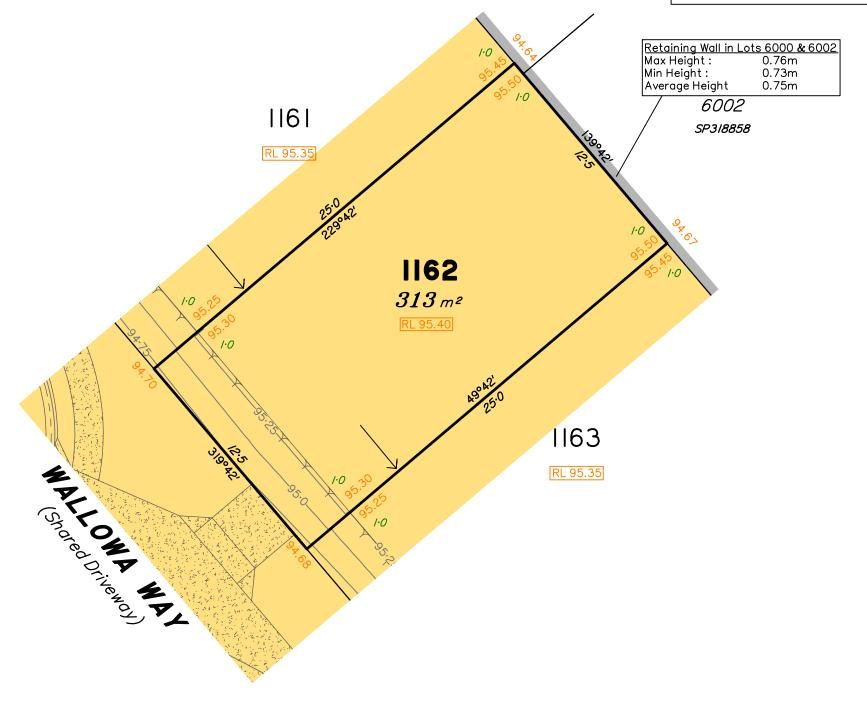
Scale @A3 1: 200





6000 SP318858

IN ACCORDANCE WITH IPSWICH CITY COUNCIL DEVELOPMENT APPROVAL CONDITION 9(a), A STATUTORY COVENANT WILL BE REGISTERED OVER THIS LOT WITH THE DEPARTMENT OF RESOURCES. THIS COVENANT MUST DETAIL THE REQUIREMENT TO INCORPORATE RELEVANT NOISE REDUCTION DESIGN FEATURES IN ACCORDANCE WITH THE RECOMMENDATIONS OF THE REPORT TITLED 'STAGE 24 TO 26 NOISE ASSESSMENT', REVISION 5, DATED 3 APRIL 2020 AND PREPARED BY VIPAC. A COPY OF THE REPORT MUST BE PROVIDED TO ALL PROSPECTIVE PURCHASERS OF THIS LOT PRIOR TO THE SIGNING OF ANY CONTRACT OF SALE.

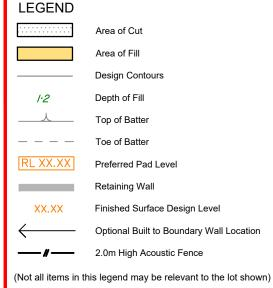


SCALE @ A3 1:200 - LENGTHS ARE IN METRES

18

16

20



NOTES

This plan has been prepared from preliminary survey plan (SP330386) and engineering plans provided on the 07/12/2021 by KN Group Pty Ltd.

Development approval was granted for this subdivision by the Ipswich City Council on 18.12.2020 (Application No: 6898/2019/CA)

At the time of publication of the original issue of this plan, development approval for Operational Works for this lot, has not yet been approved.

A minimum of 1.0m of fill and capping is present on all Stage 25B lots. All fill shall be placed and compacted in a controlled manner under level 1 supervision and certification in accordance with A3798-2007.

PEET

	No.	by	Date	Chkd	Description
Se	Α	TG	16/12/21	CU	Original Issue
enss					
<u>8</u>					



STAGE 25B

CROSSING

Saunders Havill Group Pty Ltd ABN 24 144 972 949 Brisbane Springfield Rockhampton head office 9 Thompson St Bowen Hills Q 4006 phone 1300 123 SHG web www.saundershavill.com

This Disclosure Plan is prepared for the sole purpose of satisfying the Disclosure requirements of the Land Sales Act and SHOULD NOT be used for any other purpose, particularly As-constructed purposes. This information is compiled from Design plans only, unless otherwise stated, and therefore is subject to final survey and construction of operational works.

Disclosure Plan for Proposed Lot 1162 on SP330386


Described as part of Lot 9001 (Restricted) on SP324834 Existing Title Reference: 51267771

Locality of Redbank Plains (Ipswich City Council)

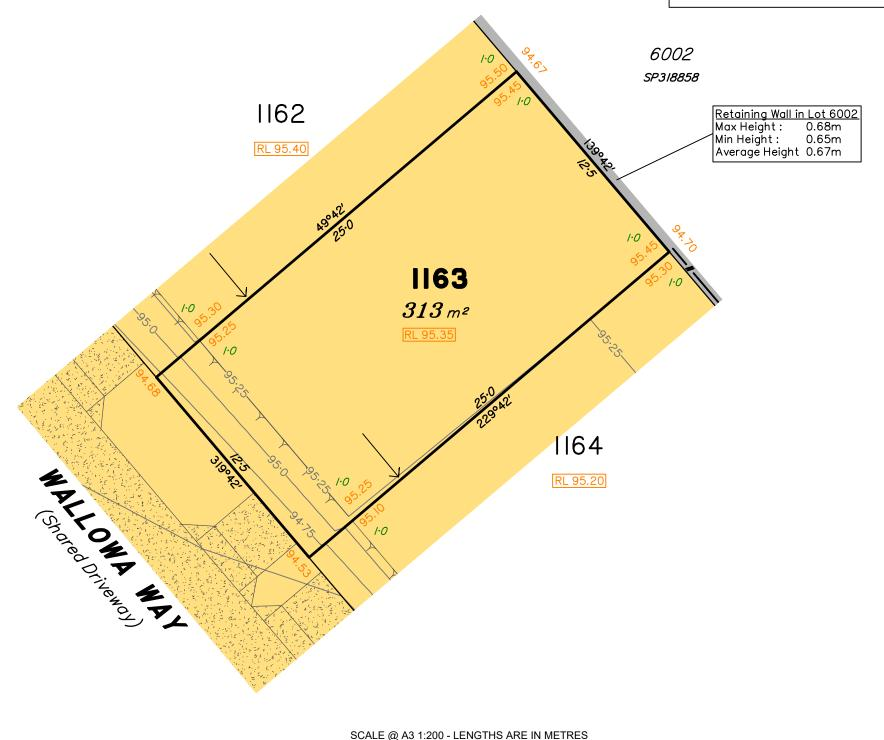
Level Datum: AHD der. Origin of Levels: PM203519 RL of Origin: 92.27m Contour Interval: 0.25m

Scale @A3 1: 200





IN ACCORDANCE WITH IPSWICH CITY COUNCIL DEVELOPMENT APPROVAL CONDITION 9(a), A STATUTORY COVENANT WILL BE REGISTERED OVER THIS LOT WITH THE DEPARTMENT OF RESOURCES. THIS COVENANT MUST DETAIL THE REQUIREMENT TO INCORPORATE RELEVANT NOISE REDUCTION DESIGN FEATURES IN ACCORDANCE WITH THE RECOMMENDATIONS OF THE REPORT TITLED 'STAGE 24 TO 26 NOISE ASSESSMENT', REVISION 5, DATED 3 APRIL 2020 AND PREPARED BY VIPAC. A COPY OF THE REPORT MUST BE PROVIDED TO ALL PROSPECTIVE PURCHASERS OF THIS LOT PRIOR TO THE SIGNING OF ANY CONTRACT OF SALE.



LEGEND Area of Cut Area of Fill **Design Contours** Depth of Fill Top of Batter Toe of Batter Preferred Pad Level Retaining Wall Finished Surface Design Level Optional Built to Boundary Wall Location 2.0m High Acoustic Fence (Not all items in this legend may be relevant to the lot shown)

NOTES

This plan has been prepared from preliminary survey plan (SP330386) and engineering plans provided on the 07/12/2021 by KN Group Pty Ltd.

Development approval was granted for this subdivision by the Ipswich City Council on 18.12.2020 (Application No: 6898/2019/CA)

At the time of publication of the original issue of this plan, development approval for Operational Works for this lot, has not yet been approved.

A minimum of 1.0m of fill and capping is present on all Stage 25B lots. All fill shall be placed and compacted in a controlled manner under level 1 supervision and certification in accordance with A3798-2007.

PEET

	No.	by	Date	Chkd	Description
Se	Α	TG	16/12/21	CU	Original Issue
enss					
<u>8</u>					



STAGE 25B

CROSSING

Saunders Havill Group Pty Ltd ABN 24 144 972 949

Brisbane Springfield Rockhampton head office 9 Thompson St Bowen Hills Q 4006 phone 1300 123 SHG web www.saundershavill.com

This Disclosure Plan is prepared for the sole purpose of satisfying the Disclosure requirements of the Land Sales Act and SHOULD NOT be used for any other purpose, particularly As-constructed purposes. This information is compiled from Design plans only, unless otherwise stated, and therefore is subject to final survey and construction of operational works.

Disclosure Plan for Proposed Lot 1163 on SP330386

18

16

20

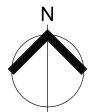
Described as part of Lot 9001 (Restricted) on SP324834 Existing Title Reference: 51267771

Locality of Redbank Plains (Ipswich City Council)

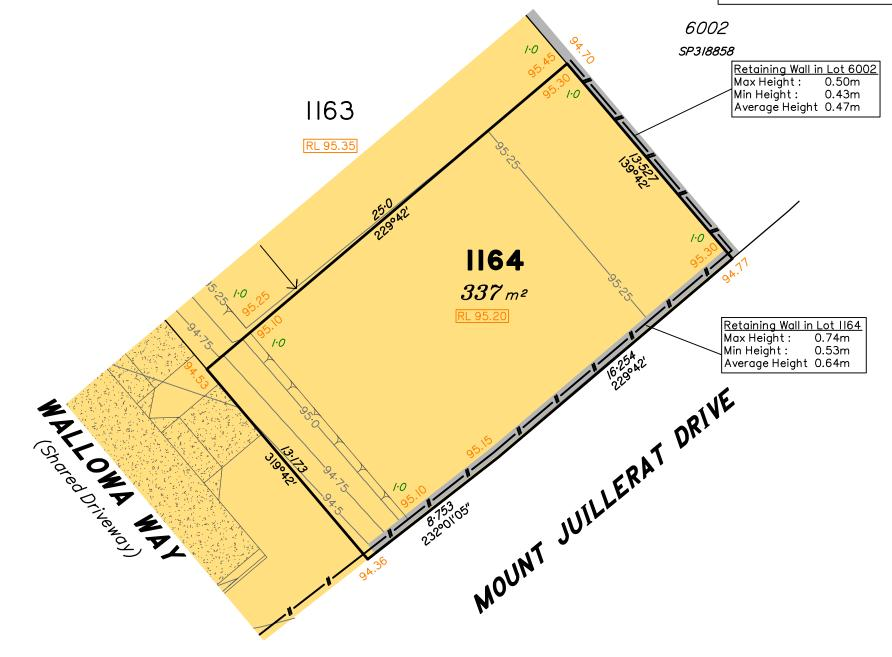
Level Datum: AHD der. Origin of Levels: PM203519 RL of Origin: 92.27m Contour Interval: 0.25m

Scale @A3 1: 200





IN ACCORDANCE WITH IPSWICH CITY COUNCIL DEVELOPMENT APPROVAL CONDITION 9(a), A STATUTORY COVENANT WILL BE REGISTERED OVER THIS LOT WITH THE DEPARTMENT OF RESOURCES. THIS COVENANT MUST DETAIL THE REQUIREMENT TO INCORPORATE RELEVANT NOISE REDUCTION DESIGN FEATURES IN ACCORDANCE WITH THE RECOMMENDATIONS OF THE REPORT TITLED 'STAGE 24 TO 26 NOISE ASSESSMENT', REVISION 5, DATED 3 APRIL 2020 AND PREPARED BY VIPAC. A COPY OF THE REPORT MUST BE PROVIDED TO ALL PROSPECTIVE PURCHASERS OF THIS LOT PRIOR TO THE SIGNING OF ANY CONTRACT OF SALE.



LEGEND Area of Cut Area of Fill **Design Contours** Depth of Fill Top of Batter Toe of Batter Preferred Pad Level Retaining Wall Finished Surface Design Level Optional Built to Boundary Wall Location 2.0m High Acoustic Fence (Not all items in this legend may be relevant to the lot shown)

NOTES

This plan has been prepared from preliminary survey plan (SP330386) and engineering plans provided on the 07/12/2021 by KN Group Pty Ltd.

Development approval was granted for this subdivision by the Ipswich City Council on 18.12.2020 (Application No: 6898/2019/CA)

At the time of publication of the original issue of this plan, development approval for Operational Works for this lot, has not yet been approved.

A minimum of 1.0m of fill and capping is present on all Stage 25B lots. All fill shall be placed and compacted in a controlled manner under level 1 supervision and certification in accordance with A3798-2007.

PEET

	No.	by	Date	Chkd	Description
S	Α	TG	16/12/21	CU	Original Issue
senss					
<u> </u>					



STAGE 25B

CROSSING

Saunders Havill Group Pty Ltd ABN 24 144 972 949 Brisbane Springfield Rockhampton head office 9 Thompson St Bowen Hills Q 4006 phone 1300 123 SHG web www.saundershavill.com

This Disclosure Plan is prepared for the sole purpose of satisfying the Disclosure requirements of the Land Sales Act and SHOULD NOT be used for any other purpose, particularly As-constructed purposes. This information is compiled from Design plans only, unless otherwise stated, and therefore is subject to final survey and construction of operational works.

SCALE @ A3 1:200 - LENGTHS ARE IN METRES

18

16

20

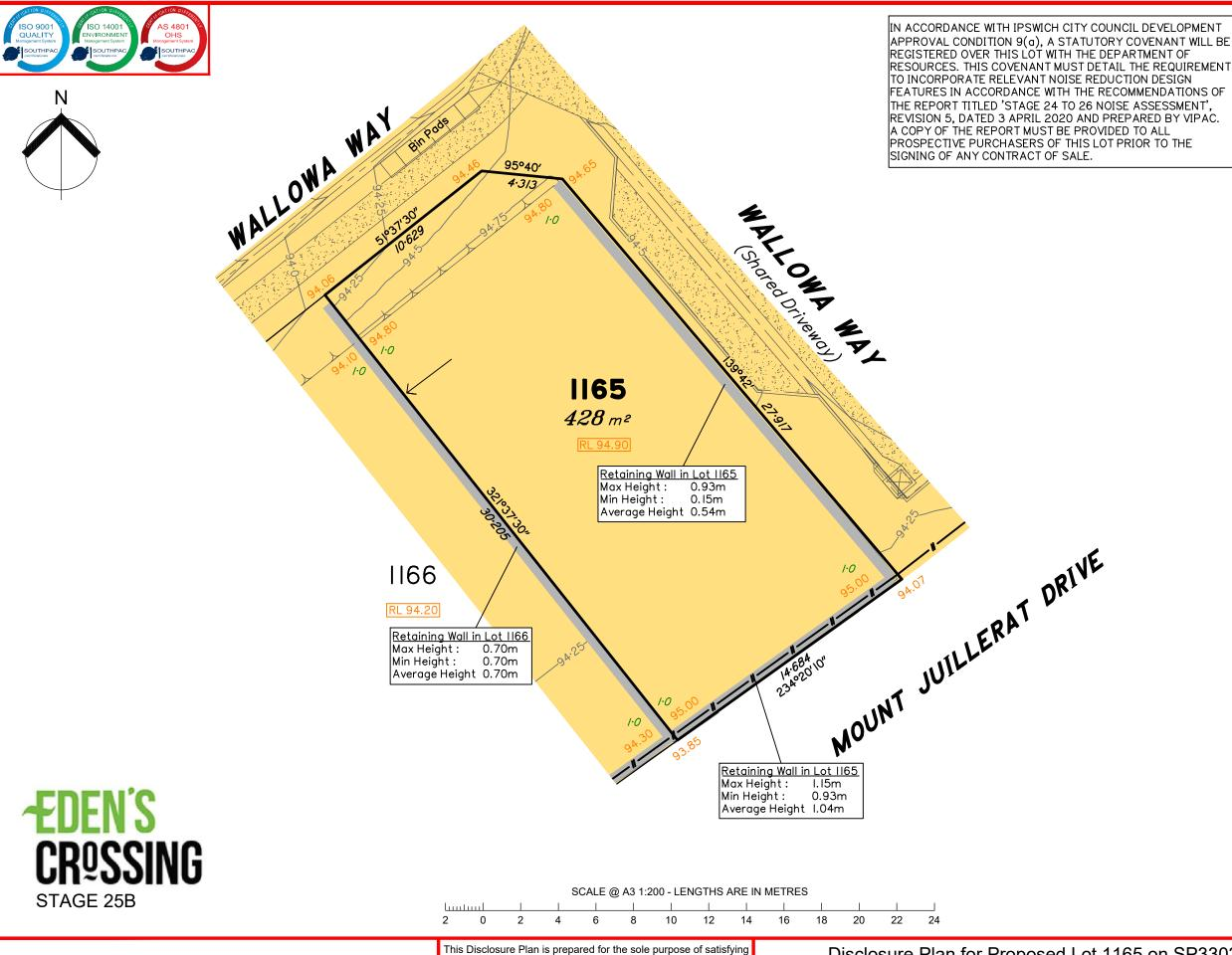
Disclosure Plan for Proposed Lot 1164 on SP330386


Described as part of Lot 9001 (Restricted) on SP324834 Existing Title Reference: 51267771

Locality of Redbank Plains (Ipswich City Council)

Level Datum: AHD der. Origin of Levels: PM203519 RL of Origin: 92.27m Contour Interval: 0.25m

Scale @A3 1: 200





This plan has been prepared from preliminary survey plan (SP330386) and engineering plans provided on the 07/12/2021 by KN Group Pty Ltd.

Development approval was granted for this subdivision by the Ipswich City Council on 18.12.2020 (Application No: 6898/2019/CA)

At the time of publication of the original issue of this plan, development approval for Operational Works for this lot, has not yet been approved.

A minimum of 1.0m of fill and capping is present on all Stage 25B lots. All fill shall be placed and compacted in a controlled manner under level 1 supervision and certification in accordance with A3798-2007.



	No.	by	Date	Chkd	Description
S	Α	TG	16/12/21	CU	Original Issue
enss					
<u>8</u>					



Saunders Havill Group Pty Ltd ABN 24 144 972 949 Brisbane Springfield Rockhampton head office 9 Thompson St Bowen Hills Q 4006 phone 1300 123 SHG web www.saundershavill.com

the Disclosure requirements of the Land Sales Act and SHOULD NOT be used for any other purpose, particularly As-constructed purposes. This information is compiled from Design plans only, unless otherwise stated, and therefore is subject to final survey and construction of operational works.

Disclosure Plan for Proposed Lot 1165 on SP330386

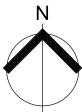
Described as part of Lot 9001 (Restricted) on SP324834 Existing Title Reference: 51267771

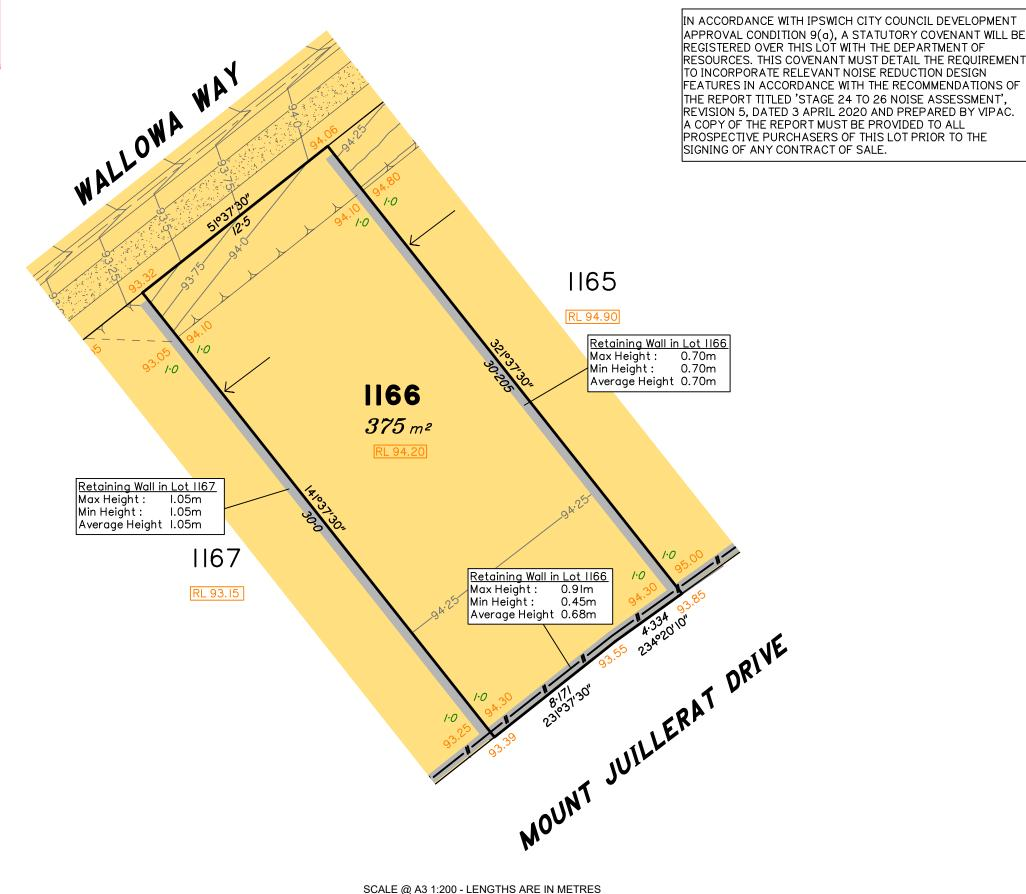
Locality of Redbank Plains (Ipswich City Council)

Level Datum: AHD der. Origin of Levels: PM203519 RL of Origin: 92.27m Contour Interval: 0.25m

Scale @A3 1: 200







LEGEND

Design Contours Depth of Fill

Top of Batter Toe of Batter

> Preferred Pad Level Retaining Wall

Area of Cut

Area of Fill

Finished Surface Design Level Optional Built to Boundary Wall Location

(Not all items in this legend may be relevant to the lot shown)

2.0m High Acoustic Fence

NOTES

This plan has been prepared from preliminary survey plan (SP330386) and engineering plans provided on the 07/12/2021 by KN Group Pty Ltd.

Development approval was granted for this subdivision by the Ipswich City Council on 18.12.2020 (Application No: 6898/2019/CA)

At the time of publication of the original issue of this plan, development approval for Operational Works for this lot, has not yet been approved.

A minimum of 1.0m of fill and capping is present on all Stage 25B lots. All fill shall be placed and compacted in a controlled manner under level 1 supervision and certification in accordance with A3798-2007.

PEET

	No.	by	Date	Chkd	Description				
Se	Α	TG	16/12/21	CU	Original Issue				
senss									
_									



STAGE 25B

CROSSING

Saunders Havill Group Pty Ltd ABN 24 144 972 949 Brisbane Springfield Rockhampton head office 9 Thompson St Bowen Hills Q 4006

phone 1300 123 SHG web www.saundershavill.com ø surveying ø town planning ø urban design ø environmental management ø landscape architecture

This Disclosure Plan is prepared for the sole purpose of satisfying the Disclosure requirements of the Land Sales Act and SHOULD NOT be used for any other purpose, particularly As-constructed purposes. This information is compiled from Design plans only, unless otherwise stated, and therefore is subject to final survey and construction of operational works.

luutuul

Disclosure Plan for Proposed Lot 1166 on SP330386

18

16

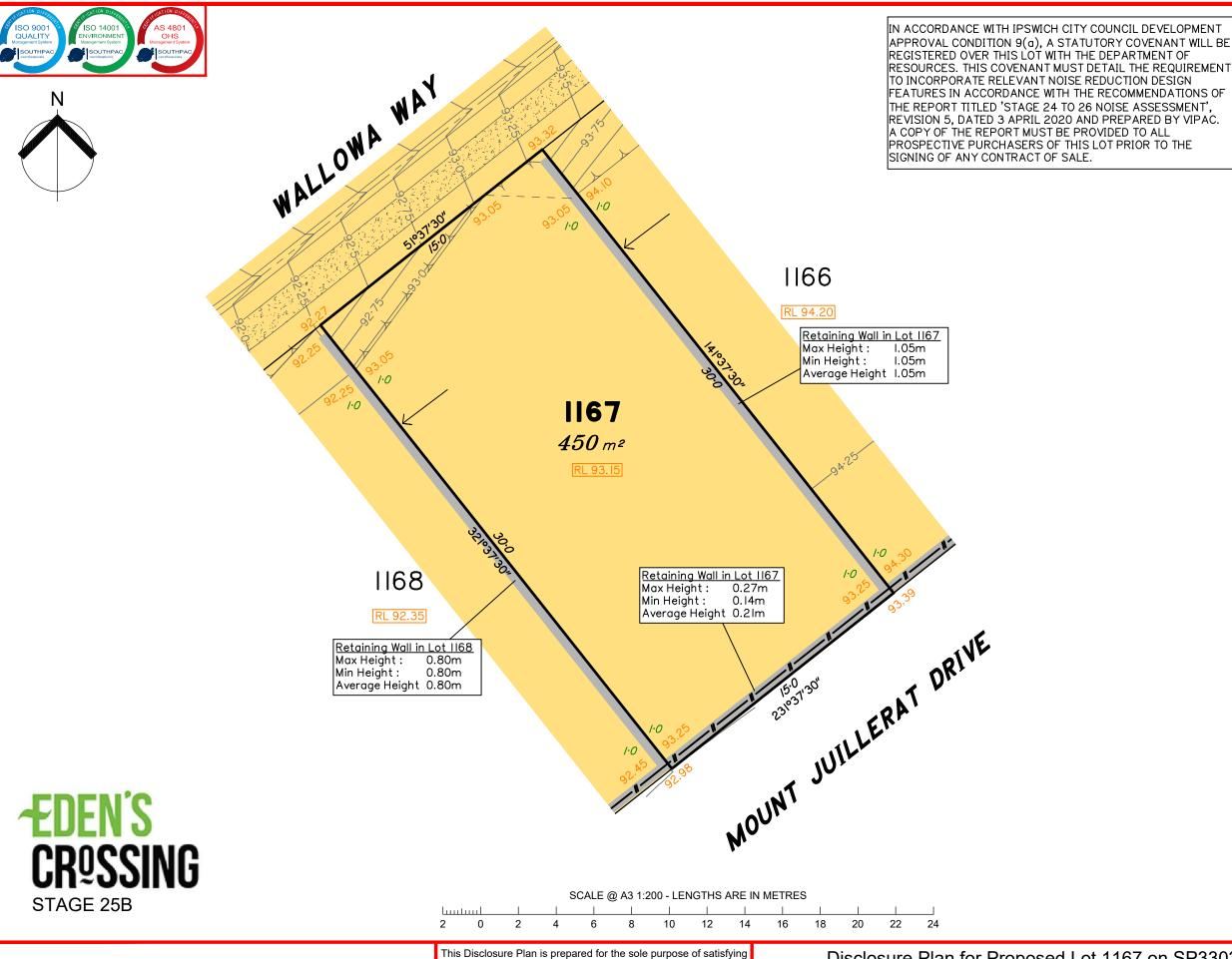
20

Described as part of Lot 9001 (Restricted) on SP324834 Existing Title Reference: 51267771

Locality of Redbank Plains (Ipswich City Council)

Level Datum: AHD der. Origin of Levels: PM203519 RL of Origin: 92.27m Contour Interval: 0.25m

Scale @A3 1: 200





(Not all items in this legend may be relevant to the lot shown)

NOTES

This plan has been prepared from preliminary survey plan (SP330386) and engineering plans provided on the 07/12/2021 by KN Group Pty Ltd.

Development approval was granted for this subdivision by the Ipswich City Council on 18.12.2020 (Application No: 6898/2019/CA)

At the time of publication of the original issue of this plan, development approval for Operational Works for this lot, has not yet been approved.

A minimum of 1.0m of fill and capping is present on all Stage 25B lots. All fill shall be placed and compacted in a controlled manner under level 1 supervision and certification in accordance with A3798-2007.

PEET

		No.	by	Date	Chkd	Description
	S	Α	TG	16/12/21	CU	Original Issue
	enss					
	<u>8</u>					



Saunders Havill Group Pty Ltd ABN 24 144 972 949 Brisbane Springfield Rockhampton

head office 9 Thompson St Bowen Hills Q 4006 phone 1300 123 SHG web www.saundershavill.com

the Disclosure requirements of the Land Sales Act and SHOULD NOT be used for any other purpose, particularly As-constructed purposes. This information is compiled from Design plans only, unless otherwise stated, and therefore is subject to final survey and construction of operational works.

Disclosure Plan for Proposed Lot 1167 on SP330386

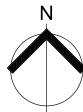
Described as part of Lot 9001 (Restricted) on SP324834 Existing Title Reference: 51267771

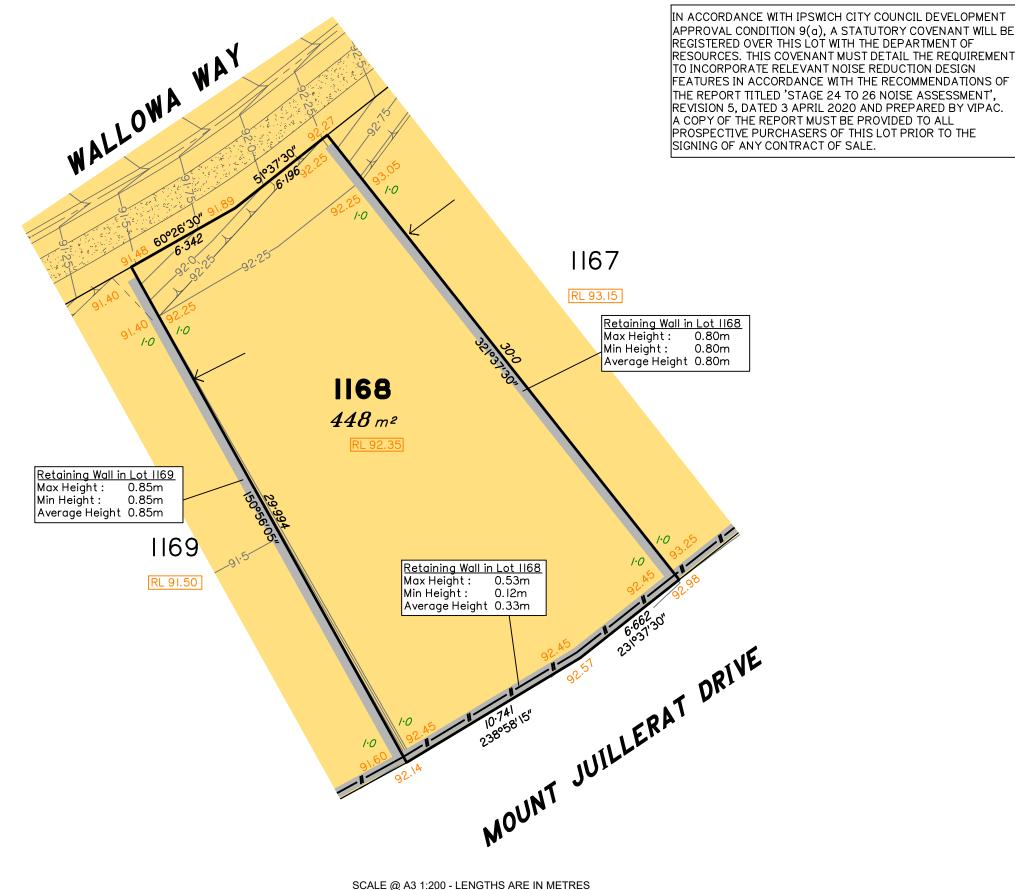
Locality of Redbank Plains (Ipswich City Council)

Level Datum: AHD der. Origin of Levels: PM203519 RL of Origin: 92.27m Contour Interval: 0.25m

Scale @A3 1: 200







LEGEND

Area of Cut Area of Fill Design Contours Depth of Fill Top of Batter Toe of Batter Preferred Pad Level Retaining Wall Finished Surface Design Level

(Not all items in this legend may be relevant to the lot shown)

2.0m High Acoustic Fence

Optional Built to Boundary Wall Location

NOTES

This plan has been prepared from preliminary survey plan (SP330386) and engineering plans provided on the 07/12/2021 by KN Group Pty Ltd.

Development approval was granted for this subdivision by the Ipswich City Council on 18.12.2020 (Application No: 6898/2019/CA)

At the time of publication of the original issue of this plan, development approval for Operational Works for this lot, has not yet been approved.

A minimum of 1.0m of fill and capping is present on all Stage 25B lots. All fill shall be placed and compacted in a controlled manner under level 1 supervision and certification in accordance with A3798-2007.

PEET

	No.	by	Date	Chkd	Description				
S	Α	TG	16/12/21	CU	Original Issue				
enss									
<u>~</u>									



STAGE 25B

CROSSING

Saunders Havill Group Pty Ltd ABN 24 144 972 949

Brisbane Springfield Rockhampton head office 9 Thompson St Bowen Hills Q 4006 phone 1300 123 SHG web www.saundershavill.com

This Disclosure Plan is prepared for the sole purpose of satisfying the Disclosure requirements of the Land Sales Act and SHOULD NOT be used for any other purpose, particularly As-constructed purposes. This information is compiled from Design plans only, unless otherwise stated, and therefore is subject to final survey and construction of operational works.

luutuul

Disclosure Plan for Proposed Lot 1168 on SP330386

18

16

20

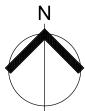
Described as part of Lot 9001 (Restricted) on SP324834 Existing Title Reference: 51267771

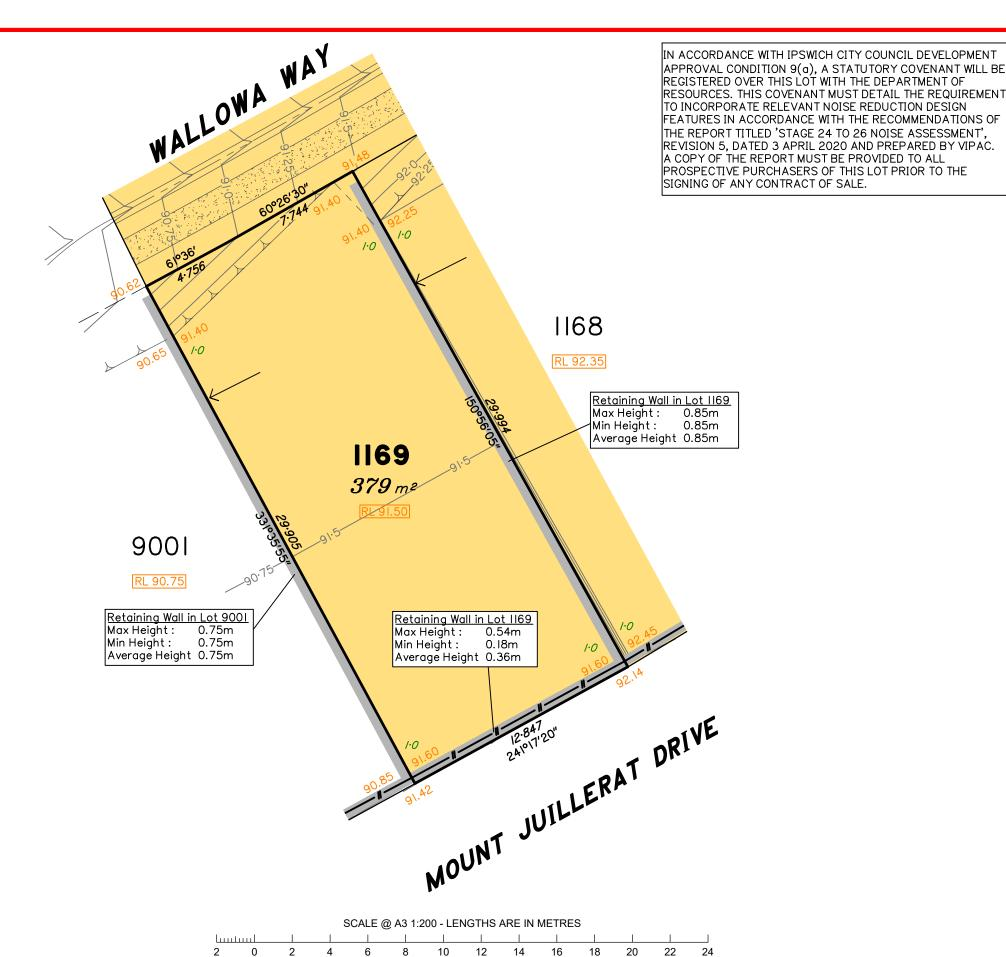
Locality of Redbank Plains (Ipswich City Council)

Level Datum: AHD der. Origin of Levels: PM203519 RL of Origin: 92.27m Contour Interval: 0.25m

Scale @A3 1: 200







LEGEND

Area of Cut

Area of Fill

Design Contours Depth of Fill

Toe of Batter

Top of Batter

Preferred Pad Level

Retaining Wall

Finished Surface Design Level Optional Built to Boundary Wall Location

2.0m High Acoustic Fence

(Not all items in this legend may be relevant to the lot shown)

NOTES

This plan has been prepared from preliminary survey plan (SP330386) and engineering plans provided on the 07/12/2021 by KN Group Pty Ltd.

Development approval was granted for this subdivision by the Ipswich City Council on 18.12.2020 (Application No: 6898/2019/CA)

At the time of publication of the original issue of this plan, development approval for Operational Works for this lot, has not yet been approved.

A minimum of 1.0m of fill and capping is present on all Stage 25B lots. All fill shall be placed and compacted in a controlled manner under level 1 supervision and certification in accordance with A3798-2007.

PEET

	No.	by	Date	Chkd	Description
S	Α	TG	16/12/21	CU	Original Issue
senss					
<u> </u>					



STAGE 25B

CROSSING

Saunders Havill Group Pty Ltd ABN 24 144 972 949 Brisbane Springfield Rockhampton head office 9 Thompson St Bowen Hills Q 4006

phone 1300 123 SHG web www.saundershavill.com

This Disclosure Plan is prepared for the sole purpose of satisfying the Disclosure requirements of the Land Sales Act and SHOULD NOT be used for any other purpose, particularly As-constructed purposes. This information is compiled from Design plans only, unless otherwise stated, and therefore is subject to final survey and construction of operational works.

Disclosure Plan for Proposed Lot 1169 on SP330386

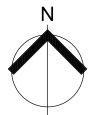
Described as part of Lot 9001 (Restricted) on SP324834 Existing Title Reference: 51267771

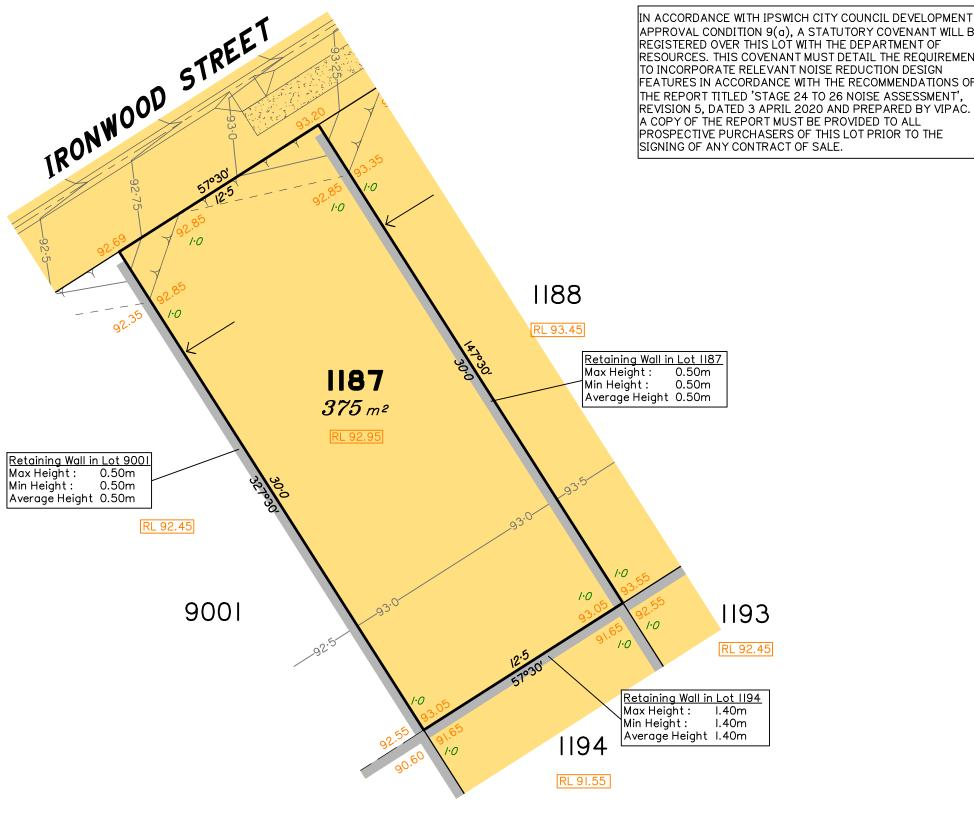
Locality of Redbank Plains (Ipswich City Council)

Level Datum: AHD der. Origin of Levels: PM203519 RL of Origin: 92.27m Contour Interval: 0.25m

Scale @A3 1: 200







APPROVAL CONDITION 9(a), A STATUTORY COVENANT WILL BE REGISTERED OVER THIS LOT WITH THE DEPARTMENT OF RESOURCES. THIS COVENANT MUST DETAIL THE REQUIREMENT TO INCORPORATE RELEVANT NOISE REDUCTION DESIGN FEATURES IN ACCORDANCE WITH THE RECOMMENDATIONS OF THE REPORT TITLED 'STAGE 24 TO 26 NOISE ASSESSMENT', REVISION 5, DATED 3 APRIL 2020 AND PREPARED BY VIPAC. A COPY OF THE REPORT MUST BE PROVIDED TO ALL PROSPECTIVE PURCHASERS OF THIS LOT PRIOR TO THE SIGNING OF ANY CONTRACT OF SALE.

Area of Cut Area of Fill **Design Contours** Depth of Fill Top of Batter Toe of Batter Preferred Pad Level Retaining Wall Finished Surface Design Level Optional Built to Boundary Wall Location 2.0m High Acoustic Fence (Not all items in this legend may be relevant to the lot shown)

NOTES

LEGEND

This plan has been prepared from preliminary survey plan (SP330386) and engineering plans provided on the 07/12/2021 by KN Group Pty Ltd.

Development approval was granted for this subdivision by the Ipswich City Council on 18.12.2020 (Application No: 6898/2019/CA)

At the time of publication of the original issue of this plan, development approval for Operational Works for this lot, has not yet been approved.

A minimum of 1.0m of fill and capping is present on all Stage 25B lots. All fill shall be placed and compacted in a controlled manner under level 1 supervision and certification in accordance with A3798-2007.



	No.	by	Date	Chkd	Description
S	Α	TG	16/12/21	CU	Original Issue
enss					
_					



SCALE @ A3 1:200 - LENGTHS ARE IN METRES luutuul 18 20 16



Saunders Havill Group Pty Ltd ABN 24 144 972 949 Brisbane Springfield Rockhampton head office 9 Thompson St Bowen Hills Q 4006 phone 1300 123 SHG web www.saundershavill.com

ø surveying ø town planning ø urban design ø environmental management ø landscape architecture

This Disclosure Plan is prepared for the sole purpose of satisfying the Disclosure requirements of the Land Sales Act and SHOULD NOT be used for any other purpose, particularly As-constructed purposes. This information is compiled from Design plans only, unless otherwise stated, and therefore is subject to final survey and construction of operational works.

RL 90.50

Disclosure Plan for Proposed Lot 1187 on SP330386

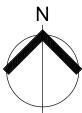
Described as part of Lot 9001 (Restricted) on SP324834 Existing Title Reference: 51267771

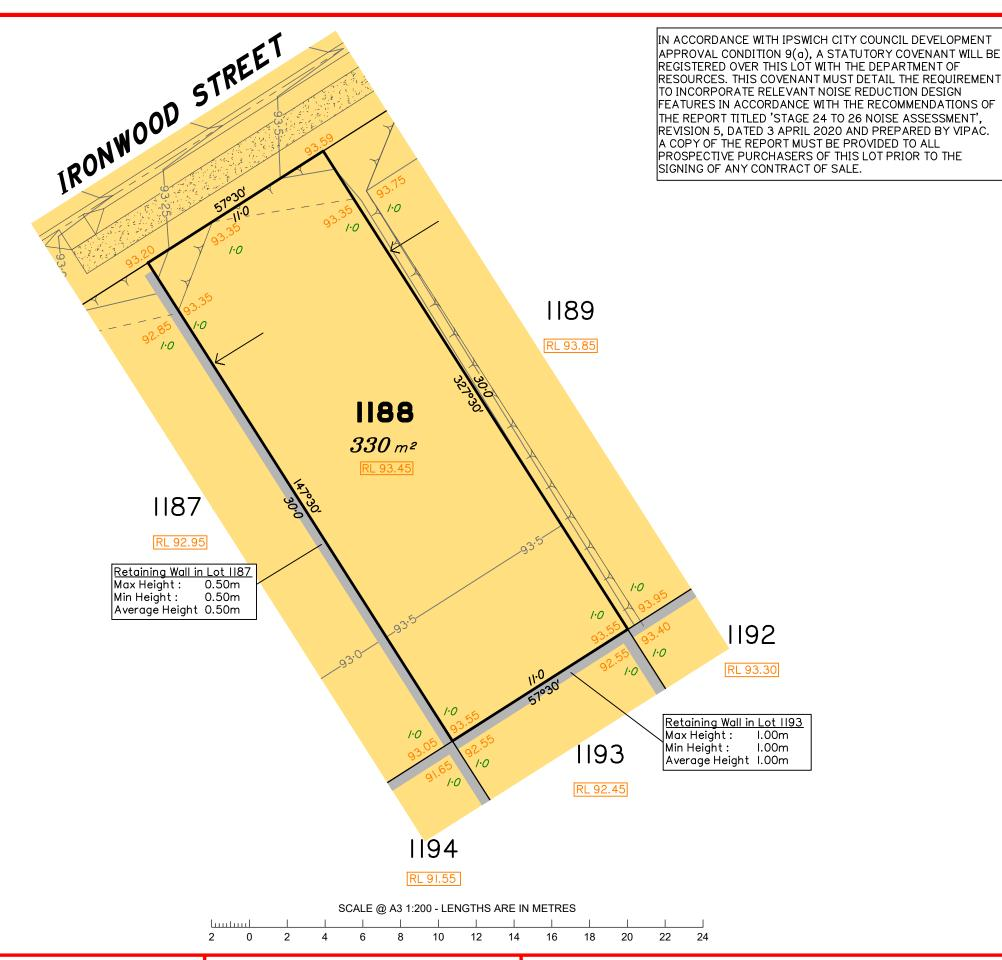
Locality of Redbank Plains (Ipswich City Council)

Level Datum: AHD der. Origin of Levels: PM203519 RL of Origin: 92.27m Contour Interval: 0.25m

Scale @A3 1: 200









Area of Cut

Area of Fill

Design Contours

Depth of Fill

Top of Batter Toe of Batter

Preferred Pad Level Retaining Wall

Finished Surface Design Level

Optional Built to Boundary Wall Location 2.0m High Acoustic Fence

(Not all items in this legend may be relevant to the lot shown)

NOTES

This plan has been prepared from preliminary survey plan (SP330386) and engineering plans provided on the 07/12/2021 by KN Group Pty Ltd.

Development approval was granted for this subdivision by the Ipswich City Council on 18.12.2020 (Application No: 6898/2019/CA)

At the time of publication of the original issue of this plan, development approval for Operational Works for this lot, has not yet been approved.

A minimum of 1.0m of fill and capping is present on all Stage 25B lots. All fill shall be placed and compacted in a controlled manner under level 1 supervision and certification in accordance with A3798-2007.



	No.	by	Date	Chkd	Description
တ္သ	Α	TG	16/12/21	CU	Original Issue
lssue					
<u>s</u>					



STAGE 25B

CROSSING

Saunders Havill Group Pty Ltd ABN 24 144 972 949 Brisbane Springfield Rockhampton head office 9 Thompson St Bowen Hills Q 4006 phone 1300 123 SHG web www.saundershavill.com

This Disclosure Plan is prepared for the sole purpose of satisfying the Disclosure requirements of the Land Sales Act and SHOULD NOT be used for any other purpose, particularly As-constructed purposes. This information is compiled from Design plans only, unless otherwise stated, and therefore is subject to final survey and construction of operational works.

Disclosure Plan for Proposed Lot 1188 on SP330386

Described as part of Lot 9001 (Restricted) on SP324834 Existing Title Reference: 51267771

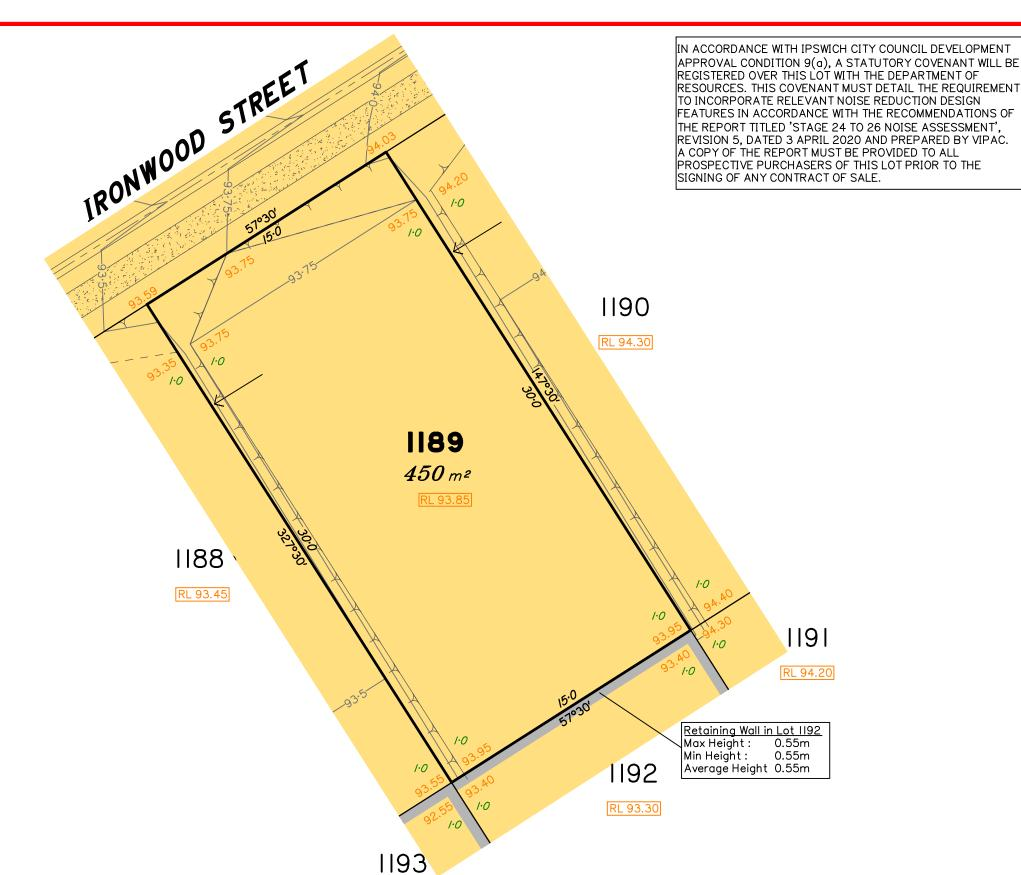
Locality of Redbank Plains (Ipswich City Council)

Level Datum: AHD der. Origin of Levels: PM203519 RL of Origin: 92.27m Contour Interval: 0.25m

Scale @A3 1: 200







CROSSING STAGE 25B

> This Disclosure Plan is prepared for the sole purpose of satisfying the Disclosure requirements of the Land Sales Act and SHOULD NOT be used for any other purpose, particularly As-constructed purposes. This information is compiled from Design plans only, unless otherwise stated, and therefore is subject to final survey and construction of operational works.

luutuul

SCALE @ A3 1:200 - LENGTHS ARE IN METRES

18

16

20

Disclosure Plan for Proposed Lot 1189 on SP330386

Existing Title Reference: 51267771

Locality of Redbank Plains (Ipswich City Council)

Area of Cut Area of Fill **Design Contours** Depth of Fill Top of Batter Toe of Batter Preferred Pad Level Retaining Wall Finished Surface Design Level Optional Built to Boundary Wall Location 2.0m High Acoustic Fence (Not all items in this legend may be relevant to the lot shown)

NOTES

LEGEND

This plan has been prepared from preliminary survey plan (SP330386) and engineering plans provided on the 07/12/2021 by KN Group Pty Ltd.

Development approval was granted for this subdivision by the Ipswich City Council on 18.12.2020 (Application No: 6898/2019/CA)

At the time of publication of the original issue of this plan, development approval for Operational Works for this lot, has not yet been approved.

A minimum of 1.0m of fill and capping is present on all Stage 25B lots. All fill shall be placed and compacted in a controlled manner under level 1 supervision and certification in accordance with A3798-2007.



	No.	by	Date	Chkd	Description
S	Α	TG	16/12/21	CU	Original Issue
enss					
<u>8</u>					



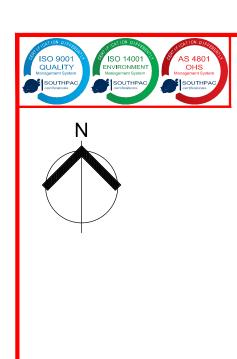
Saunders Havill Group Pty Ltd ABN 24 144 972 949 Brisbane Springfield Rockhampton head office 9 Thompson St Bowen Hills Q 4006 phone 1300 123 SHG web www.saundershavill.com

Described as part of Lot 9001 (Restricted) on SP324834

RL of Origin: 92.27m Contour Interval: 0.25m Scale @A3 1: 200

Level Datum: AHD der.

Origin of Levels: PM203519



IN ACCORDANCE WITH IPSWICH CITY COUNCIL DEVELOPMENT APPROVAL CONDITION 9(a), A STATUTORY COVENANT WILL BE REGISTERED OVER THIS LOT WITH THE DEPARTMENT OF RESOURCES. THIS COVENANT MUST DETAIL THE REQUIREMENT TO INCORPORATE RELEVANT NOISE REDUCTION DESIGN FEATURES IN ACCORDANCE WITH THE RECOMMENDATIONS OF THE REPORT TITLED 'STAGE 24 TO 26 NOISE ASSESSMENT', REVISION 5, DATED 3 APRIL 2020 AND PREPARED BY VIPAC. A COPY OF THE REPORT MUST BE PROVIDED TO ALL PROSPECTIVE PURCHASERS OF THIS LOT PRIOR TO THE SIGNING OF ANY CONTRACT OF SALE.

1191

RL 94.20

NOTES

LEGEND

Area of Cut

Area of Fill

Depth of Fill

Top of Batter

Toe of Batter
Preferred Pad Level
Retaining Wall

Design Contours

This plan has been prepared from preliminary survey plan (SP330386) and engineering plans provided on the 07/12/2021 by KN Group Pty Ltd.

Finished Surface Design Level

2.0m High Acoustic Fence
(Not all items in this legend may be relevant to the lot shown)

Optional Built to Boundary Wall Location

Development approval was granted for this subdivision by the Ipswich City Council on 18.12.2020 (Application No: 6898/2019/CA)

At the time of publication of the original issue of this plan, development approval for Operational Works for this lot, has not yet been approved.

A minimum of 1.0m of fill and capping is present on all Stage 25B lots. All fill shall be placed and compacted in a controlled manner under level 1 supervision and certification in accordance with A3798-2007.



SCALE @ A3 1:200 - LENGTHS ARE IN METRES

1192

RL 93.30

This Disclosure Plan is prepared for the sole purpose of satisfying

the Disclosure requirements of the Land Sales Act and SHOULD

NOT be used for any other purpose, particularly As-constructed

purposes. This information is compiled from Design plans only,

unless otherwise stated, and therefore is subject to final survey

and construction of operational works.

1190

486 m²

RL 94.30

Disclosure Plan for Proposed Lot 1190 on SP330386

Locality of Redbank Plains (Ipswich City Council)

No. by Date Chkd Description

A TG 16/12/21 CU Original Issue

PEET



Saunders Havill Group Pty Ltd ABN 24 144 972 949

Brisbane Springfield Rockhampton
head office 9 Thompson St Bowen Hills Q 4006
phone I300 I23 SHG web www.saundershavill.com

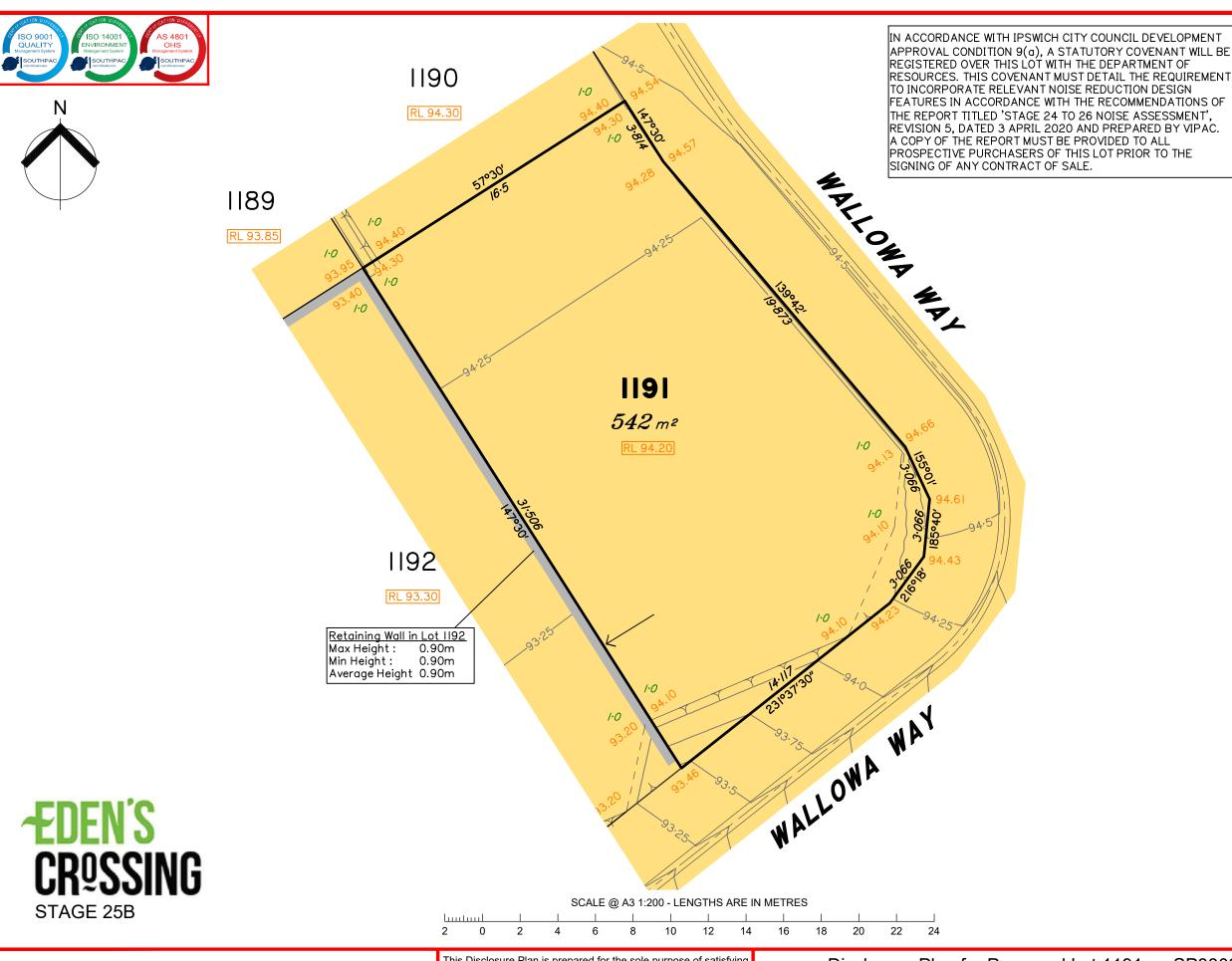
IRONWOOD STREET


1189

RL 93.85

surveying stown planning surban design senvironmental management slandscape architecture

Described as part of Lot 9001 (Restricted) on SP324834 Existing Title Reference: 51267771 Level Datum: AHD der.
Origin of Levels: PM203519
RL of Origin: 92.27m
Contour Interval: 0.25m
Scale @A3 1: 200





This plan has been prepared from preliminary survey plan (SP330386) and engineering plans provided on the 07/12/2021 by KN Group Pty Ltd.

Development approval was granted for this subdivision by the Ipswich City Council on 18.12.2020 (Application No: 6898/2019/CA)

At the time of publication of the original issue of this plan, development approval for Operational Works for this lot, has not yet been approved.

A minimum of 1.0m of fill and capping is present on all Stage 25B lots. All fill shall be placed and compacted in a controlled manner under level 1 supervision and certification in accordance with A3798-2007.



	No.	by	Date	Chkd	Description
S	Α	TG	16/12/21	CU	Original Issue
sne					
ISSI					



Saunders Havill Group Pty Ltd ABN 24 144 972 949 Brisbane Springfield Rockhampton head office 9 Thompson St Bowen Hills Q 4006 phone 1300 123 SHG web www.saundershavill.com

This Disclosure Plan is prepared for the sole purpose of satisfying the Disclosure requirements of the Land Sales Act and SHOULD NOT be used for any other purpose, particularly As-constructed purposes. This information is compiled from Design plans only, unless otherwise stated, and therefore is subject to final survey and construction of operational works.

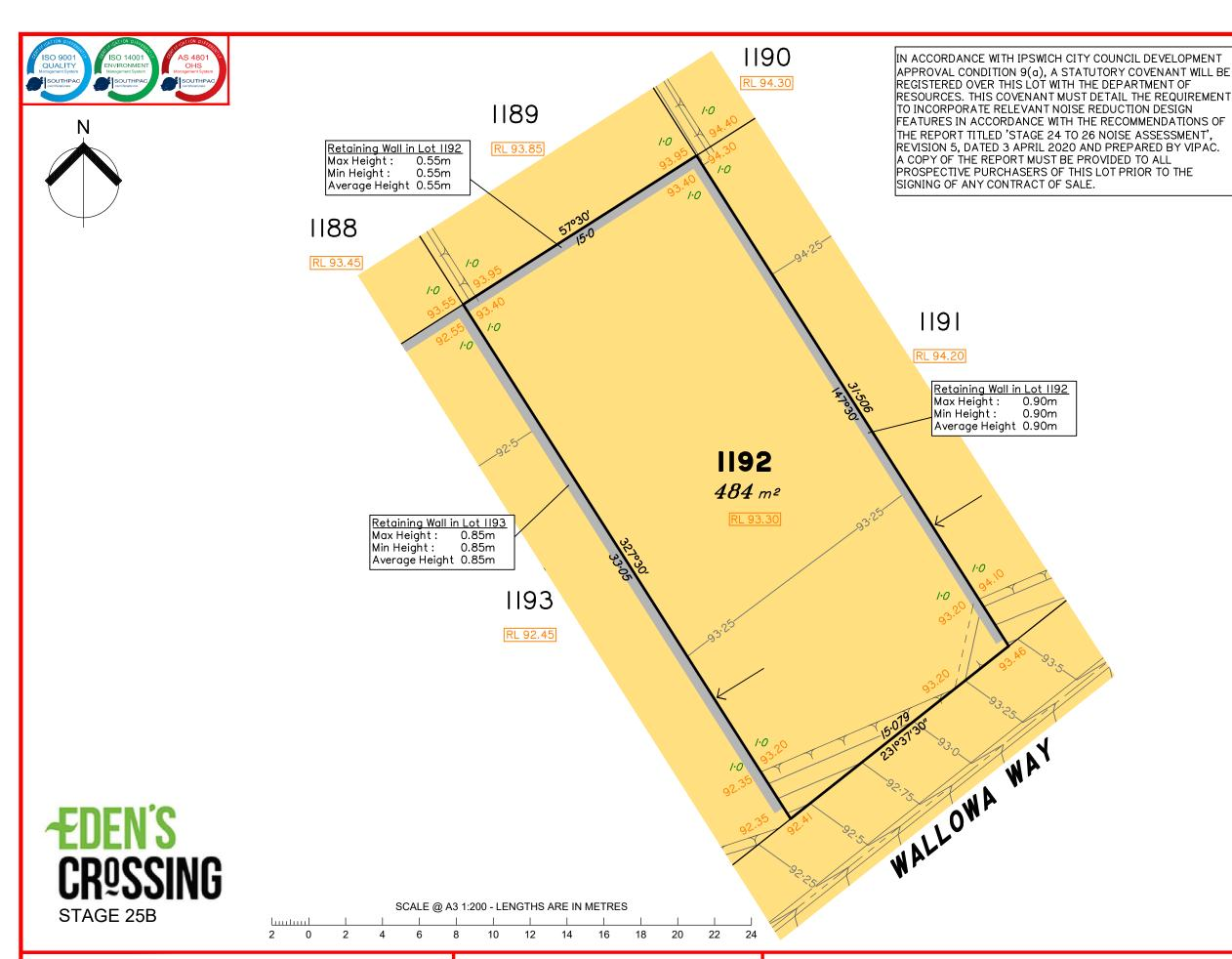
Disclosure Plan for Proposed Lot 1191 on SP330386

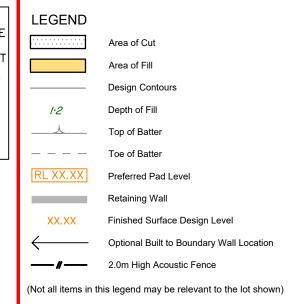
Described as part of Lot 9001 (Restricted) on SP324834 Existing Title Reference: 51267771

Locality of Redbank Plains (Ipswich City Council)

Level Datum: AHD der. Origin of Levels: PM203519 RL of Origin: 92.27m Contour Interval: 0.25m

Scale @A3 1: 200





This plan has been prepared from preliminary survey plan (SP330386) and engineering plans provided on the 07/12/2021 by KN Group Pty Ltd.

Development approval was granted for this subdivision by the Ipswich City Council on 18.12.2020 (Application No: 6898/2019/CA)

At the time of publication of the original issue of this plan, development approval for Operational Works for this lot, has not yet been approved.

A minimum of 1.0m of fill and capping is present on all Stage 25B lots. All fill shall be placed and compacted in a controlled manner under level 1 supervision and certification in accordance with A3798-2007.

PEET

	No.	by	Date	Chkd	Description
S	Α	TG	16/12/21	CU	Original Issue
enss					
<u> </u>					



Saunders Havill Group Pty Ltd ABN 24 144 972 949 Brisbane Springfield Rockhampton head office 9 Thompson St Bowen Hills Q 4006 phone 1300 123 SHG web www.saundershavill.com

This Disclosure Plan is prepared for the sole purpose of satisfying the Disclosure requirements of the Land Sales Act and SHOULD NOT be used for any other purpose, particularly As-constructed purposes. This information is compiled from Design plans only, unless otherwise stated, and therefore is subject to final survey and construction of operational works.

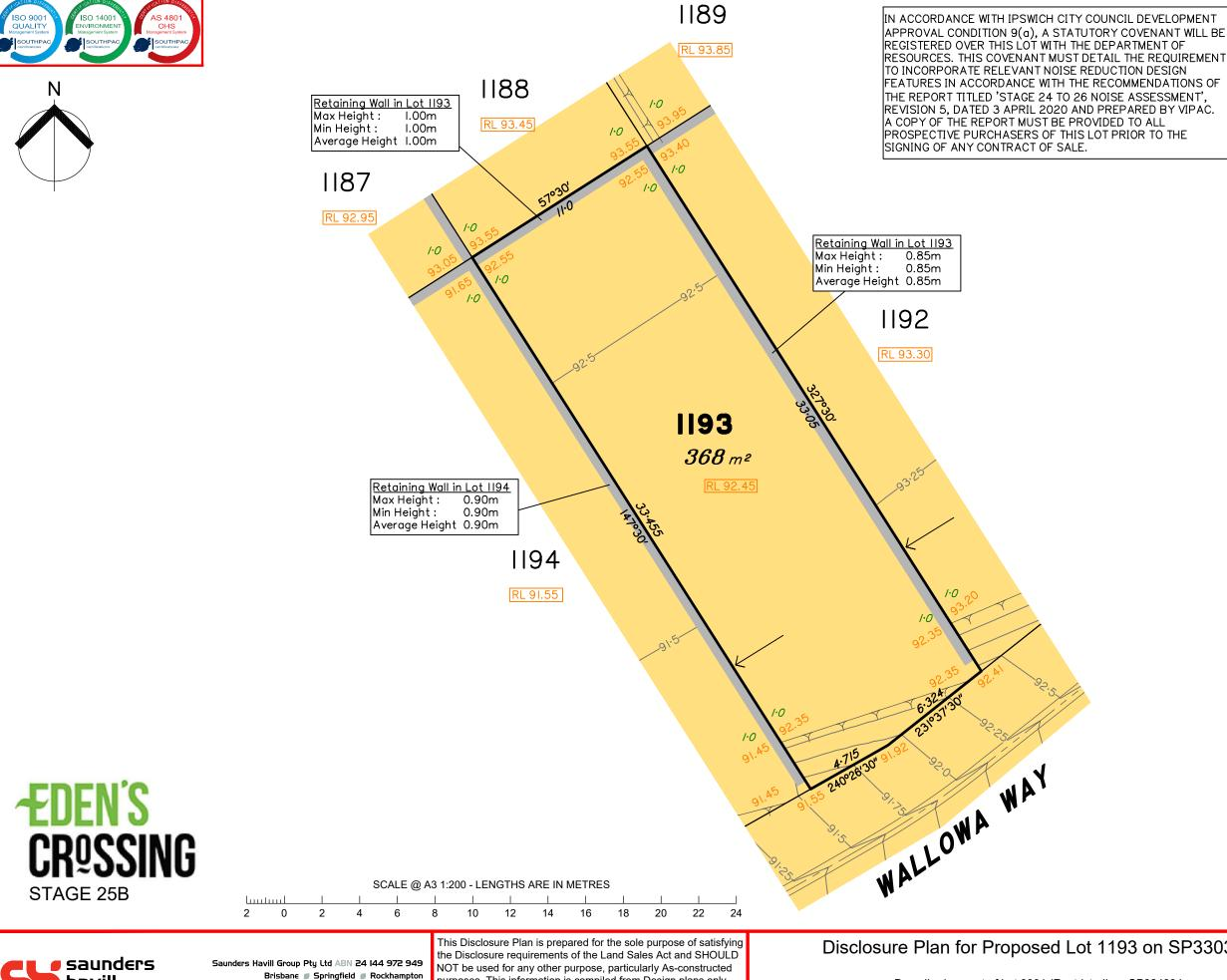
Disclosure Plan for Proposed Lot 1192 on SP330386

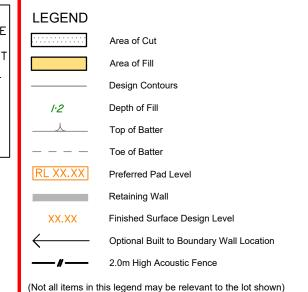
Described as part of Lot 9001 (Restricted) on SP324834 Existing Title Reference: 51267771

Locality of Redbank Plains (Ipswich City Council)

Level Datum: AHD der. Origin of Levels: PM203519 RL of Origin: 92.27m Contour Interval: 0.25m

Scale @A3 1: 200





This plan has been prepared from preliminary survey plan (SP330386) and engineering plans provided on the 07/12/2021 by KN Group Pty Ltd.

Development approval was granted for this subdivision by the Ipswich City Council on 18.12.2020 (Application No: 6898/2019/CA)

At the time of publication of the original issue of this plan, development approval for Operational Works for this lot, has not yet been approved.

A minimum of 1.0m of fill and capping is present on all Stage 25B lots. All fill shall be placed and compacted in a controlled manner under level 1 supervision and certification in accordance with A3798-2007.



	No.	by	Date	Chkd	Description
S	Α	TG	16/12/21	CU	Original Issue
ssne					
<u>8</u>					



head office 9 Thompson St Bowen Hills Q 4006 phone 1300 123 SHG web www.saundershavill.com

ø surveying ø town planning ø urban design ø environmental management ø landscape architecture

purposes. This information is compiled from Design plans only, unless otherwise stated, and therefore is subject to final survey and construction of operational works

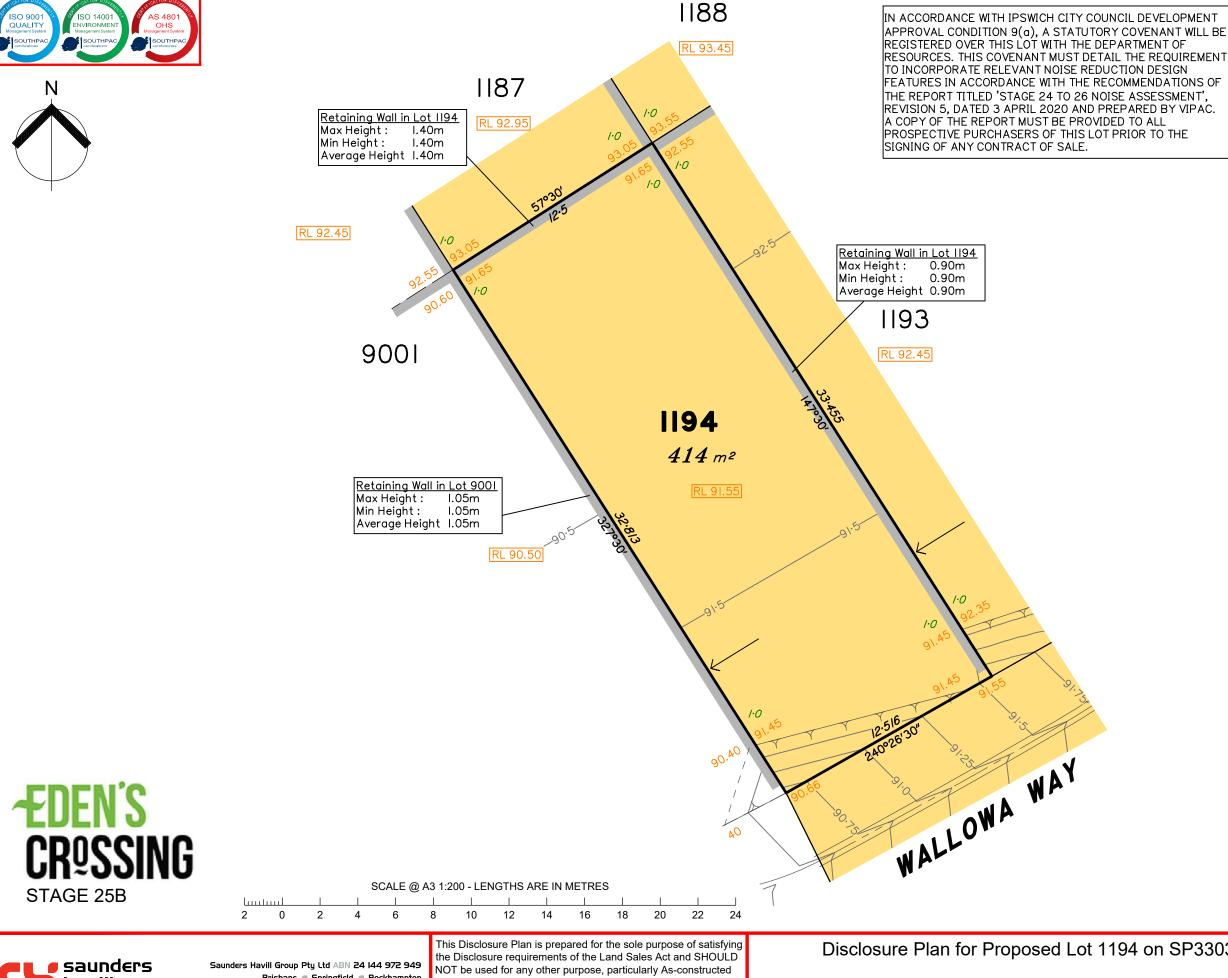
Disclosure Plan for Proposed Lot 1193 on SP330386

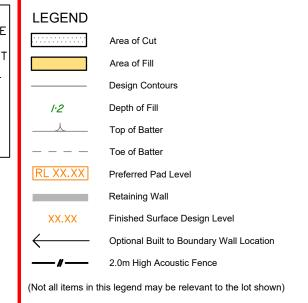
Described as part of Lot 9001 (Restricted) on SP324834 Existing Title Reference: 51267771

Locality of Redbank Plains (Ipswich City Council)

Level Datum: AHD der. Origin of Levels: PM203519 RL of Origin: 92.27m Contour Interval: 0.25m

Scale @A3 1: 200





This plan has been prepared from preliminary survey plan (SP330386) and engineering plans provided on the 07/12/2021 by KN Group Pty Ltd.

Development approval was granted for this subdivision by the Ipswich City Council on 18.12.2020 (Application No: 6898/2019/CA)

At the time of publication of the original issue of this plan, development approval for Operational Works for this lot, has not yet been approved.

A minimum of 1.0m of fill and capping is present on all Stage 25B lots. All fill shall be placed and compacted in a controlled manner under level 1 supervision and certification in accordance with A3798-2007.

PEET

	No.	by	Date	Chkd	Description
S	Α	TG	16/12/21	CU	Original Issue
senss					
<u>8</u>					



Brisbane Springfield Rockhampton head office 9 Thompson St Bowen Hills Q 4006 phone 1300 123 SHG web www.saundershavill.com

🏿 surveying 🎜 town planning 🗗 urban design 🗗 environmental management 🗗 landscape architecture

purposes. This information is compiled from Design plans only, unless otherwise stated, and therefore is subject to final survey and construction of operational works.

Disclosure Plan for Proposed Lot 1194 on SP330386

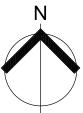
Described as part of Lot 9001 (Restricted) on SP324834 Existing Title Reference: 51267771

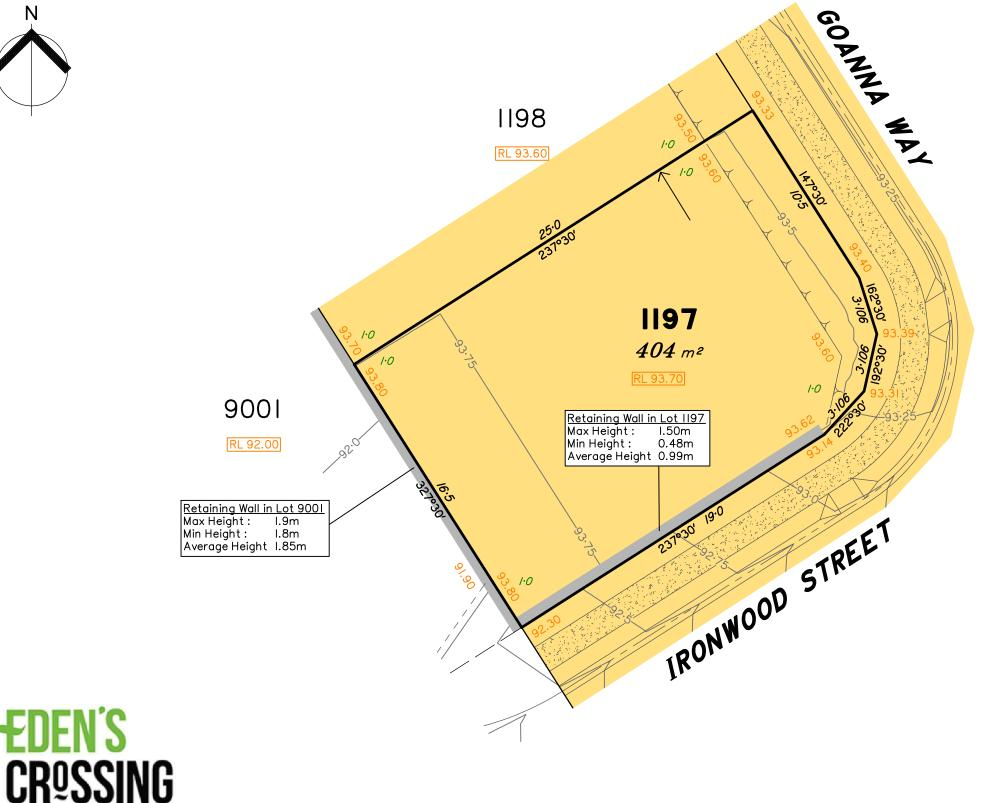
Locality of Redbank Plains (Ipswich City Council)

Level Datum: AHD der. Origin of Levels: PM203519 RL of Origin: 92.27m Contour Interval: 0.25m

Scale @A3 1: 200







LEGEND

Area of Cut

Area of Fill

Design Contours

Top of Batter

Depth of Fill

Toe of Batter

Preferred Pad Level

Retaining Wall Finished Surface Design Level

Optional Built to Boundary Wall Location 2.0m High Acoustic Fence

(Not all items in this legend may be relevant to the lot shown)

NOTES

This plan has been prepared from preliminary survey plan (SP330386) and engineering plans provided on the 07/12/2021 by KN Group Pty Ltd.

Development approval was granted for this subdivision by the Ipswich City Council on 18.12.2020 (Application No: 6898/2019/CA)

At the time of publication of the original issue of this plan, development approval for Operational Works for this lot, has not yet been approved.

A minimum of 1.0m of fill and capping is present on all Stage 25B lots. All fill shall be placed and compacted in a controlled manner under level 1 supervision and certification in accordance with A3798-2007.



	No.	by	Date	Chkd	Description
S	Α	TG	16/12/21	CU	Original Issue
enss					
<u>8</u>					



STAGE 25B

Saunders Havill Group Pty Ltd ABN 24 144 972 949 Brisbane Springfield Rockhampton head office 9 Thompson St Bowen Hills Q 4006

phone 1300 123 SHG web www.saundershavill.com ø surveying ø town planning ø urban design ø environmental management ø landscape architecture

This Disclosure Plan is prepared for the sole purpose of satisfying the Disclosure requirements of the Land Sales Act and SHOULD NOT be used for any other purpose, particularly As-constructed purposes. This information is compiled from Design plans only, unless otherwise stated, and therefore is subject to final survey and construction of operational works.

لسيلسيا

SCALE @ A3 1:200 - LENGTHS ARE IN METRES

18

16

20

Disclosure Plan for Proposed Lot 1197 on SP330386

Described as part of Lot 9001 (Restricted) on SP324834 Existing Title Reference: 51267771

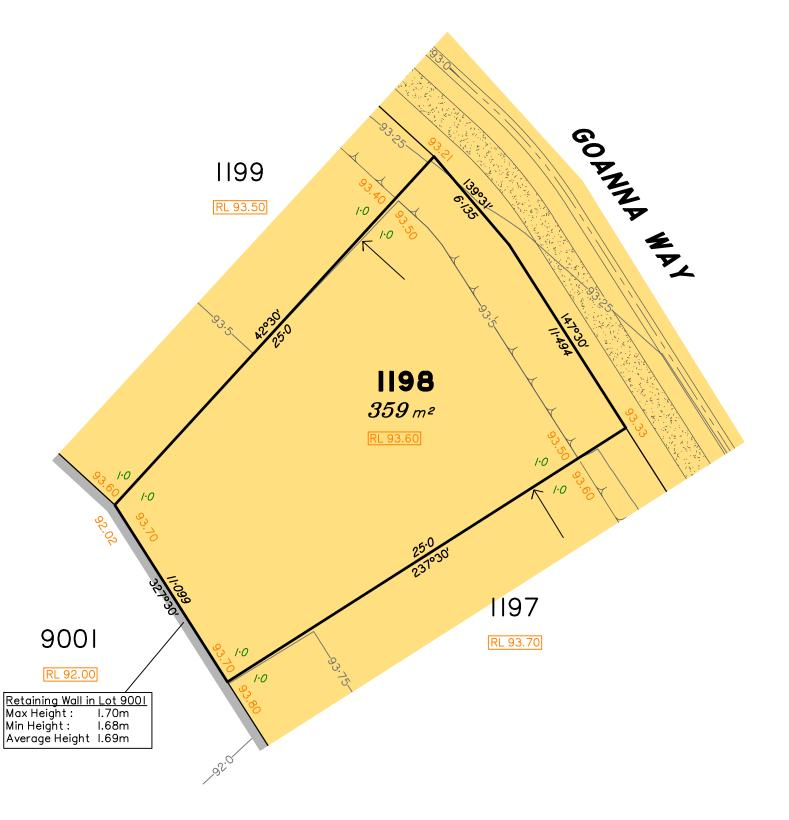
Locality of Redbank Plains (Ipswich City Council)

Level Datum: AHD der. Origin of Levels: PM203519 RL of Origin: 92.27m Contour Interval: 0.25m

Scale @A3 1: 200







LEGEND Area of Cut Area of Fill Design Contours /-2 Depth of Fill Top of Batter Toe of Batter RL XX.XX Preferred Pad Level

Retaining Wall

(Not all items in this legend may be relevant to the lot shown)

2.0m High Acoustic Fence

Finished Surface Design Level

Optional Built to Boundary Wall Location

NOTES

This plan has been prepared from preliminary survey plan (SP330386) and engineering plans provided on the 07/12/2021 by KN Group Pty Ltd.

Development approval was granted for this subdivision by the Ipswich City Council on 18.12.2020 (Application No: 6898/2019/CA)

At the time of publication of the original issue of this plan, development approval for Operational Works for this lot, has not yet been approved.

A minimum of 1.0m of fill and capping is present on all Stage 25B lots. All fill shall be placed and compacted in a controlled manner under level 1 supervision and certification in accordance with A3798-2007.

PEET

	No.	by	Date	Chkd	Description
S	Α	TG	16/12/21	CU	Original Issue
enss					
<u>s</u>					





Saunders Havill Group Pty Ltd ABN 24 144 972 949
Brisbane Springfield Rockhampton
head office 9 Thompson St Bowen Hills Q 4006
phone I300 I23 SHG web www.saundershavill.com

■ surveying ■ town planning ■ urban design ■ environmental management ■ landscape architecture

This Disclosure Plan is prepared for the sole purpose of satisfying the Disclosure requirements of the Land Sales Act and SHOULD NOT be used for any other purpose, particularly As-constructed purposes. This information is compiled from Design plans only, unless otherwise stated, and therefore is subject to final survey and construction of operational works.

Disclosure Plan for Proposed Lot 1198 on SP330386


Described as part of Lot 9001 (Restricted) on SP324834 Existing Title Reference: 51267771

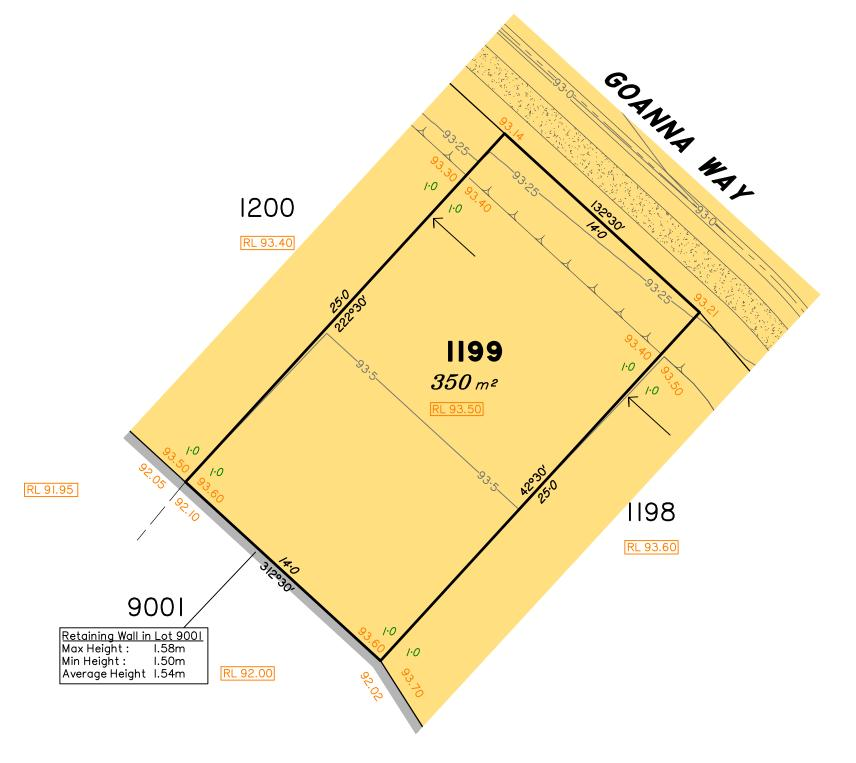
Locality of Redbank Plains (Ipswich City Council)

Level Datum: AHD der.
Origin of Levels: PM203519
RL of Origin: 92.27m
Contour Interval: 0.25m

Scale @A3 1: 200









SCALE @ A3 1:200 - LENGTHS ARE IN METRES 18 20 16



Saunders Havill Group Pty Ltd ABN 24 144 972 949 Brisbane Springfield Rockhampton head office 9 Thompson St Bowen Hills Q 4006 phone 1300 123 SHG web www.saundershavill.com

ø surveying ø town planning ø urban design ø environmental management ø landscape architecture

This Disclosure Plan is prepared for the sole purpose of satisfying the Disclosure requirements of the Land Sales Act and SHOULD NOT be used for any other purpose, particularly As-constructed purposes. This information is compiled from Design plans only, unless otherwise stated, and therefore is subject to final survey and construction of operational works.

Disclosure Plan for Proposed Lot 1199 on SP330386

Described as part of Lot 9001 (Restricted) on SP324834 Existing Title Reference: 51267771

Locality of Redbank Plains (Ipswich City Council)

LEGEND			
	Area of Cut		
	Area of Fill		
	Design Contours		
I·2	Depth of Fill		
	Top of Batter		
	Toe of Batter		
RL XX.XX	Preferred Pad Level		
	Retaining Wall		
XX.XX	Finished Surface Design Level		
\leftarrow	Optional Built to Boundary Wall Location		
<i></i> //	2.0m High Acoustic Fence		
(Not all items in this legend may be relevant to the lot shown)			

NOTES

This plan has been prepared from preliminary survey plan (SP330386) and engineering plans provided on the 07/12/2021 by KN Group Pty Ltd.

Development approval was granted for this subdivision by the Ipswich City Council on 18.12.2020 (Application No: 6898/2019/CA)

At the time of publication of the original issue of this plan, development approval for Operational Works for this lot, has not yet been approved.

A minimum of 1.0m of fill and capping is present on all Stage 25B lots. All fill shall be placed and compacted in a controlled manner under level 1 supervision and certification in accordance with A3798-2007.

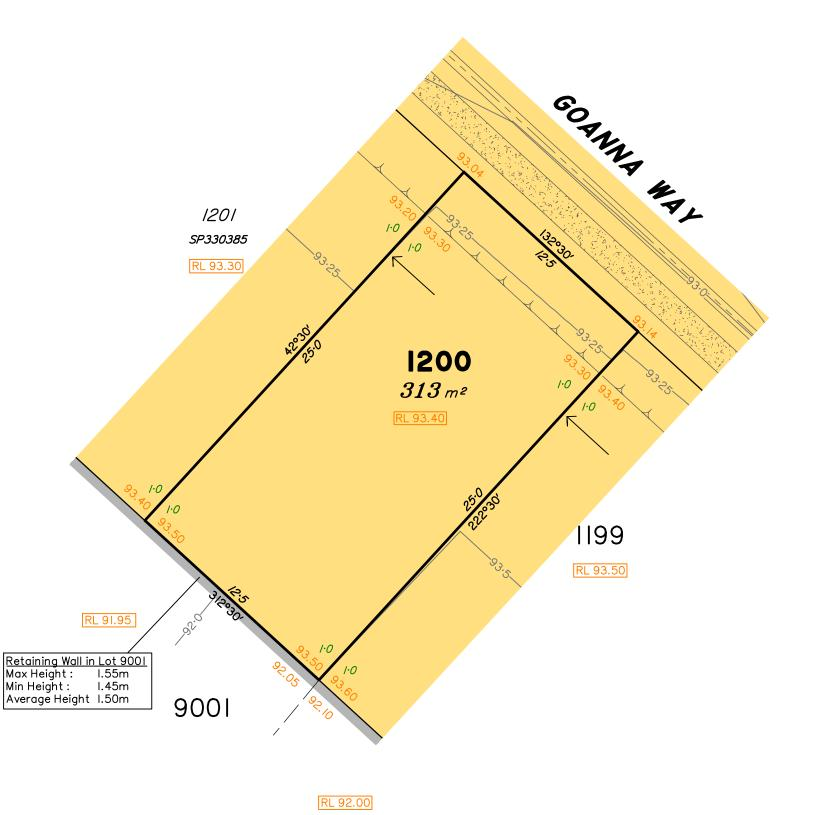


Selles		No.	by	Date	Chkd	Description
	S	Α	TG	16/12/21	CU	Original Issue
	sue					
	8					

Level Datum: AHD der. Origin of Levels: PM203519 RL of Origin: 92.27m Contour Interval: 0.25m Scale @A3 1: 200

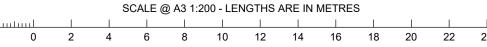








SCALE @ A3 1:200 - LENGTHS ARE IN METRES





Saunders Havill Group Pty Ltd ABN 24 144 972 949 Brisbane Springfield Rockhampton head office 9 Thompson St Bowen Hills Q 4006 phone 1300 123 SHG web www.saundershavill.com

ø surveying ø town planning ø urban design ø environmental management ø landscape architecture

This Disclosure Plan is prepared for the sole purpose of satisfying the Disclosure requirements of the Land Sales Act and SHOULD NOT be used for any other purpose, particularly As-constructed purposes. This information is compiled from Design plans only, unless otherwise stated, and therefore is subject to final survey and construction of operational works.

Disclosure Plan for Proposed Lot 1200 on SP330386

Described as part of Lot 9001 (Restricted) on SP324834 Existing Title Reference: 51267771

Locality of Redbank Plains (Ipswich City Council)

	LEGEND				
		Area of Cut			
		Area of Fill			
		Design Contours			
	1.2	Depth of Fill			
		Top of Batter			
		Toe of Batter			
	RL XX.XX	Preferred Pad Level			
		Retaining Wall			
	XX.XX	Finished Surface Design Level			
	\leftarrow	Optional Built to Boundary Wall Location			
		2.0m High Acoustic Fence			
((Not all items in this legend may be relevant to the lot shown)				

NOTES

This plan has been prepared from preliminary survey plan (SP330386) and engineering plans provided on the 07/12/2021 by KN Group Pty Ltd.

Development approval was granted for this subdivision by the Ipswich City Council on 18.12.2020 (Application No: 6898/2019/CA)

At the time of publication of the original issue of this plan, development approval for Operational Works for this lot, has not yet been approved.

A minimum of 1.0m of fill and capping is present on all Stage 25B lots. All fill shall be placed and compacted in a controlled manner under level 1 supervision and certification in accordance with A3798-2007.



		No.	by	Date	Chkd	Description
	Se	Α	TG	16/12/21	CU	Original Issue
	ssue					
	<u>s</u>					

Level Datum: AHD der. Origin of Levels: PM203519 RL of Origin: 92.27m Contour Interval: 0.25m

Scale @A3 1: 200