

**LEGEND** 

Area of Cut

Area of Fill

**Design Contours** Depth of Fill

Top of Batter Toe of Batter

Preferred Pad Level

Retaining Wall Finished Surface Design Level

(Not all items in this legend may be relevant to the lot shown hereon)

#### **NOTES**

This plan has been prepared from preliminary survey plan (SP330382) and engineering plans provided on the 21/10/2021 by KN Group Pty Ltd.

Optional Built to Boundary Wall Location

Lot 1056 is restricted to the depth of 15.24 metres below the surface, as defined on the plan M3172.

Development approval was granted for this subdivision by the Ipswich City Council on 12.09.2019 (Application No: 7046/2018/CA)

Development approval for operational works for this lot was approved by Ipswich City Council on 11/10/2021 (Application No: 9620/2021/OW)

All fill shall be placed and compacted in a controlled manner so that Level 1 level of responsibility may be achieved and certified as per AS3798-2007.



	No.	by	Date	Chkd	Description
S	Α	TG	25/10/21	CU	Original Issue
enss					
<u>~</u>					



SCALE @ A3 1:200 - LENGTHS ARE IN METRES 18 20

saunders havill group

Saunders Havill Group Pty Ltd ABN 24 144 972 949 Brisbane Springfield Rockhampton head office 9 Thompson St Bowen Hills Q 4006 phone 1300 123 SHG web www.saundershavill.com

🏿 surveying 🎜 town planning 🗗 urban design 🗗 environmental management 🗗 landscape architecture

This Disclosure Plan is prepared for the sole purpose of satisfying the Disclosure requirements of the Land Sales Act and SHOULD NOT be used for any other purpose, particularly As-constructed purposes. This information is compiled from Design plans only, unless otherwise stated, and therefore is subject to final survey and construction of operational works.

# Disclosure Plan for Proposed Lot 1056 (Restricted) on SP330382

Described as part of Lot 9001 (Restricted) on SP317662 Existing Title Reference: 51250851

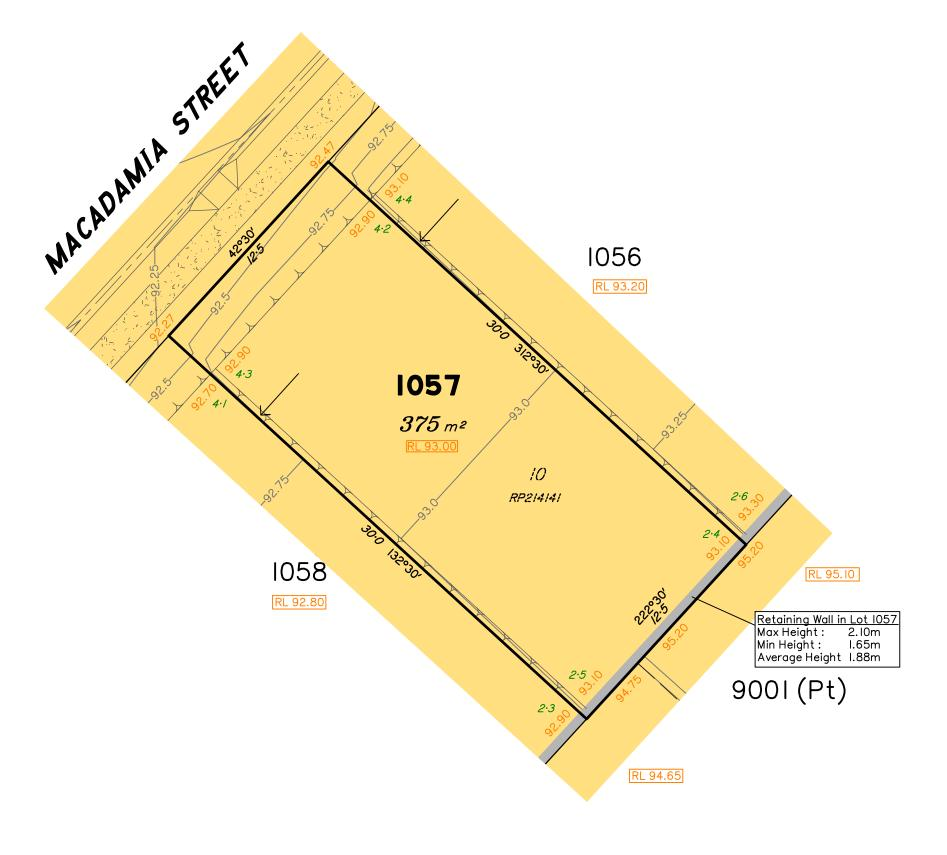
Locality of Redbank Plains (Ipswich City Council)

Level Datum: AHD der. Origin of Levels: PM203515 RL of Origin: 86.32m Contour Interval: 0.25m

Scale @A3 1: 200









Area of Cut

Area of Fill

Design Contours

I-2

Depth of Fill

Top of Batter

RL XX.XX Preferred Pad Level

Retaining Wall

XX.XX

Finished Surface Design Level

Optional Built to Boundary Wall Location

Toe of Batter

(Not all items in this legend may be relevant to the lot shown hereon)

#### **NOTES**

This plan has been prepared from preliminary survey plan (SP330382) and engineering plans provided on the 21/10/2021 by KN Group Pty Ltd.

Lot 1057 is restricted to the depth of 15.24 metres below the surface, as defined on the plan M3172.

Development approval was granted for this subdivision by the Ipswich City Council on 12.09.2019 (Application No: 7046/2018/CA)

Development approval for operational works for this lot was approved by Ipswich City Council on 11/10/2021 (Application No: 9620/2021/OW)

All fill shall be placed and compacted in a controlled manner so that Level 1 level of responsibility may be achieved and certified as per AS3798-2007.



		No.	by	Date	Chkd	Description
	nes	Α	TG	25/10/21	CU	Original Issue
	ssue					
	s					



SCALE @ A3 1:200 - LENGTHS ARE IN METRES

2 0 2 4 6 8 10 12 14 16 18 20 22 24

saunders havill group

Saunders Havill Group Pty Ltd ABN 24 144 972 949
Brisbane Springfield Rockhampton
head office 9 Thompson St Bowen Hills Q 4006
phone I300 I23 SHG web www.saundershavill.com

This Disclosure Plan is prepared for the sole purpose of satisfying the Disclosure requirements of the Land Sales Act and SHOULD NOT be used for any other purpose, particularly As-constructed purposes. This information is compiled from Design plans only, unless otherwise stated, and therefore is subject to final survey and construction of operational works.

# Disclosure Plan for Proposed Lot 1057 (Restricted) on SP330382


Described as part of Lot 9001 (Restricted) on SP317662
Existing Title Reference: 51250851

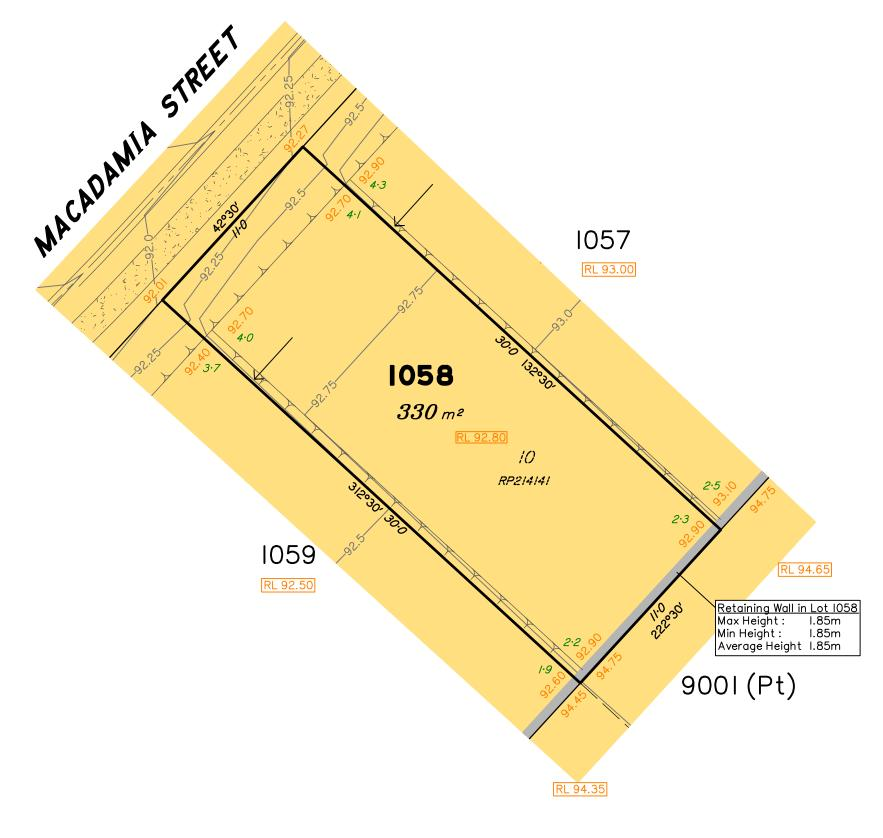
Locality of Redbank Plains (Ipswich City Council)

Level Datum: AHD der.
Origin of Levels: PM203515
RL of Origin: 86.32m
Contour Interval: 0.25m

Scale @A3 1: 200









Area of Cut

Area of Fill

Design Contours

I:2 Depth of Fill

Top of Batter

Toe of Batter

Preferred Pad Level

Retaining Wall

XX.XX Finished Surface Design Level

(Not all items in this legend may be relevant to the lot shown hereon)

#### **NOTES**

This plan has been prepared from preliminary survey plan (SP330382) and engineering plans provided on the 21/10/2021 by KN Group Pty Ltd.

Optional Built to Boundary Wall Location

Lot 1058 is restricted to the depth of 15.24 metres below the surface, as defined on the plan M3172.

Development approval was granted for this subdivision by the Ipswich City Council on 12.09.2019 (Application No: 7046/2018/CA)

Development approval for operational works for this lot was approved by Ipswich City Council on 11/10/2021 (Application No: 9620/2021/OW)

All fill shall be placed and compacted in a controlled manner so that Level 1 level of responsibility may be achieved and certified as per AS3798-2007.



		No.	by	Date	Chkd	Description
	S	Α	TG	25/10/21	CU	Original Issue
	enssi					
	<u>s</u>					



saunders havill group

Saunders Havill Group Pty Ltd ABN 24 144 972 949
Brisbane Springfield Rockhampton
head office 9 Thompson St Bowen Hills 0 4006
phone I300 I23 SHG web www.saundershavill.com

surveying ø town planning ø urban design ø environmental management ø landscape architecture

This Disclosure Plan is prepared for the sole purpose of satisfying the Disclosure requirements of the Land Sales Act and SHOULD NOT be used for any other purpose, particularly As-constructed purposes. This information is compiled from Design plans only, unless otherwise stated, and therefore is subject to final survey and construction of operational works.

# Disclosure Plan for Proposed Lot 1058 (Restricted) on SP330382

Described as part of Lot 9001 (Restricted) on SP317662
Existing Title Reference: 51250851

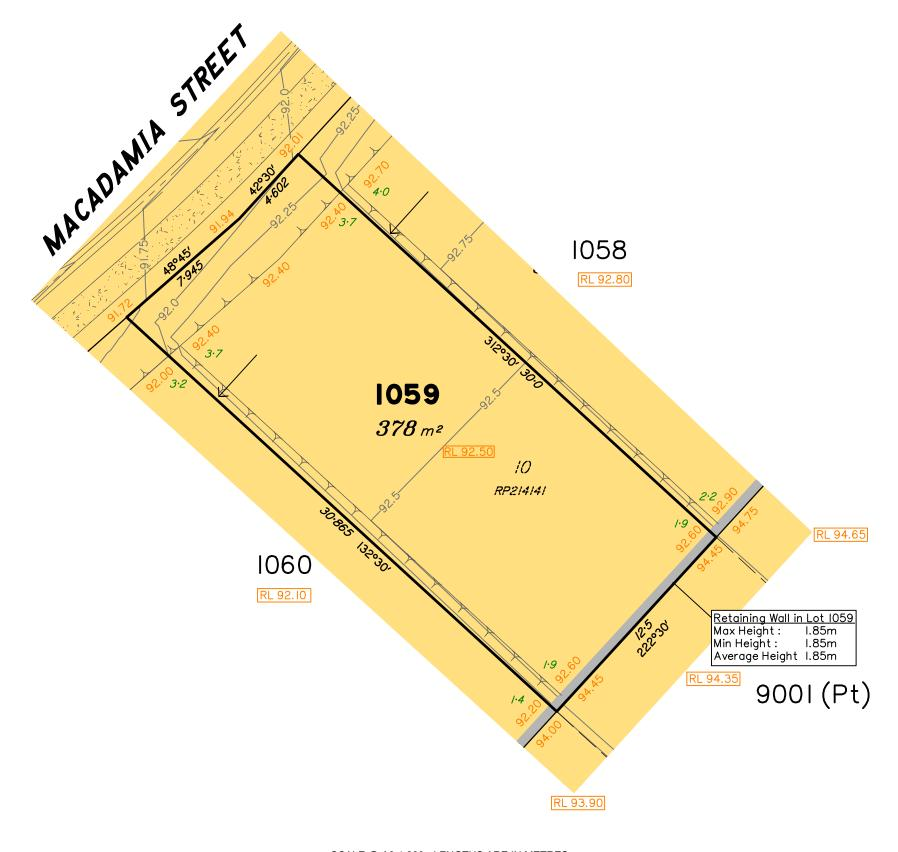
Locality of Redbank Plains (Ipswich City Council)

Level Datum: AHD der.
Origin of Levels: PM203515
RL of Origin: 86.32m
Contour Interval: 0.25m

Scale @A3 1: 200









Area of Cut

Area of Fill

Design Contours

I:2 Depth of Fill

Top of Batter

Toe of Batter

Preferred Pad Level

(Not all items in this legend may be relevant to the lot shown hereon)

Retaining Wall

Finished Surface Design Level

Optional Built to Boundary Wall Location

#### **NOTES**

This plan has been prepared from preliminary survey plan (SP330382) and engineering plans provided on the 21/10/2021 by KN Group Pty Ltd.

Lot 1059 is restricted to the depth of 15.24 metres below the surface, as defined on the plan M3172.

Development approval was granted for this subdivision by the Ipswich City Council on 12.09.2019 (Application No: 7046/2018/CA)

Development approval for operational works for this lot was approved by Ipswich City Council on 11/10/2021 (Application No: 9620/2021/OW)

All fill shall be placed and compacted in a controlled manner so that Level 1 level of responsibility may be achieved and certified as per AS3798-2007.



	No.	by	Date	Chkd	Description
S	Α	TG	25/10/21	CU	Original Issue
enss					
<u>~</u>					



saunders havill group Saunders Havill Group Pty Ltd ABN 24 144 972 949
Brisbane Springfield Rockhampton
head office 9 Thompson St Bowen Hills 0 4006
phone I300 I23 SHG web www.saundershavill.com

phone I300 I23 SHG web www.saundershavill.com

This Disclosure Plan is prepared for the sole purpose of satisfying the Disclosure requirements of the Land Sales Act and SHOULD NOT be used for any other purpose, particularly As-constructed purposes. This information is compiled from Design plans only, unless otherwise stated, and therefore is subject to final survey and construction of operational works.

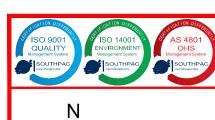
# Disclosure Plan for Proposed Lot 1059 (Restricted) on SP330382

Described as part of Lot 9001 (Restricted) on SP317662
Existing Title Reference: 51250851

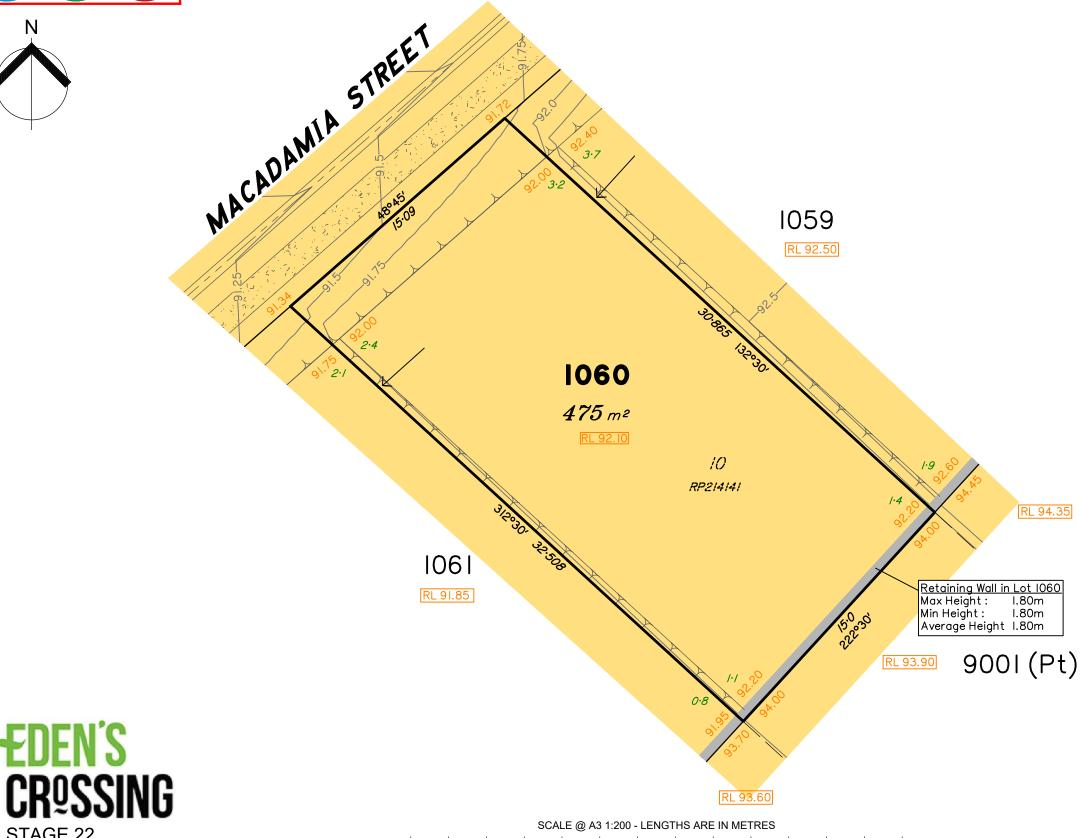
Locality of Redbank Plains (Ipswich City Council)

Level Datum: AHD der.
Origin of Levels: PM203515
RL of Origin: 86.32m
Contour Interval: 0.25m

Scale @A3 1: 200







#### **LEGEND**

Area of Cut Area of Fill **Design Contours** Depth of Fill Top of Batter Toe of Batter Preferred Pad Level Retaining Wall

(Not all items in this legend may be relevant to the lot shown hereon)

#### **NOTES**

This plan has been prepared from preliminary survey plan (SP330382) and engineering plans provided on the 21/10/2021 by KN Group Pty Ltd.

Finished Surface Design Level

Optional Built to Boundary Wall Location

Lot 1060 is restricted to the depth of 15.24 metres below the surface, as defined on the plan M3172.

Development approval was granted for this subdivision by the Ipswich City Council on 12.09.2019 (Application No: 7046/2018/CA)

Development approval for operational works for this lot was approved by Ipswich City Council on 11/10/2021 (Application No: 9620/2021/OW)

All fill shall be placed and compacted in a controlled manner so that Level 1 level of responsibility may be achieved and certified as per AS3798-2007.



	No.	by	Date	Chkd	Description
S	Α	TG	25/10/21	CU	Original Issue
enss					
<u> </u>					



STAGE 22

Saunders Havill Group Pty Ltd ABN 24 144 972 949 Brisbane Springfield Rockhampton head office 9 Thompson St Bowen Hills Q 4006 phone 1300 123 SHG web www.saundershavill.com

🏿 surveying 🎜 town planning 🗗 urban design 🗗 environmental management 🗗 landscape architecture

This Disclosure Plan is prepared for the sole purpose of satisfying the Disclosure requirements of the Land Sales Act and SHOULD NOT be used for any other purpose, particularly As-constructed purposes. This information is compiled from Design plans only, unless otherwise stated, and therefore is subject to final survey and construction of operational works.

# Disclosure Plan for Proposed Lot 1060 (Restricted) on SP330382

18

20

22

Described as part of Lot 9001 (Restricted) on SP317662 Existing Title Reference: 51250851

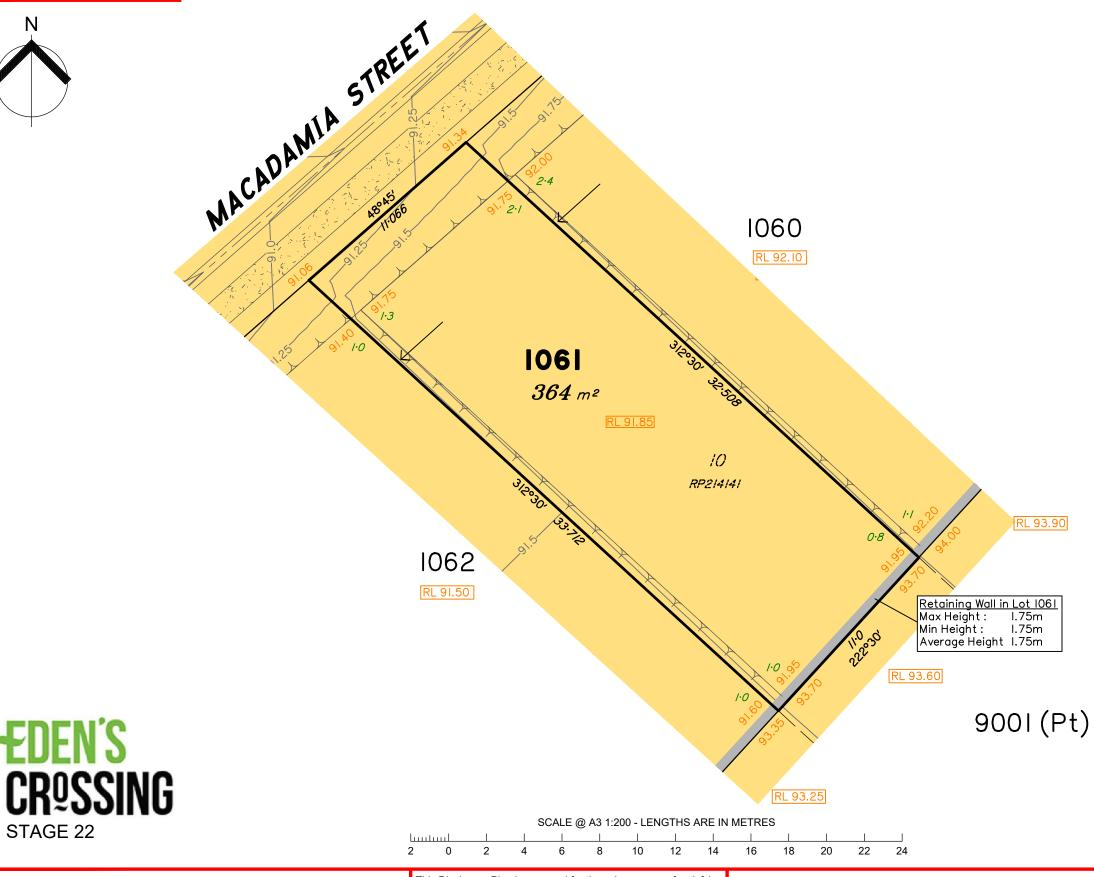
Locality of Redbank Plains (Ipswich City Council)

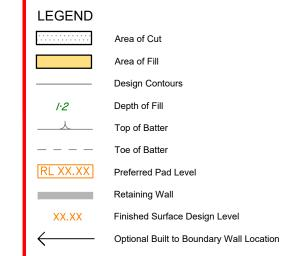
Level Datum: AHD der. Origin of Levels: PM203515 RL of Origin: 86.32m Contour Interval: 0.25m

Scale @A3 1: 200









(Not all items in this legend may be relevant to the lot shown hereon)

#### **NOTES**

This plan has been prepared from preliminary survey plan (SP330382) and engineering plans provided on the 21/10/2021 by KN Group Pty Ltd.

Lot 1061 is restricted to the depth of 15.24 metres below the surface, as defined on the plan M3172.

Development approval was granted for this subdivision by the Ipswich City Council on 12.09.2019 (Application No: 7046/2018/CA)

Development approval for operational works for this lot was approved by Ipswich City Council on 11/10/2021 (Application No: 9620/2021/OW)

A minimum of 1.0m of fill and capping is present on all stage 22 lots. All Fill shall be placed and compacted in a controlled manner under level 1 supervision and certification in accordance with A3798-2007.



	No.	by	Date	Chkd	Description
S	Α	TG	25/10/21	CU	Original Issue
ssue	В	TG	25/11/21	CU	Fill levels update
<u>8</u>					



STAGE 22

Saunders Havill Group Pty Ltd ABN 24 144 972 949 head office 9 Thompson St Bowen Hills Q 4006 phone 1300 123 SHG web www.saundershavill.com

Brisbane Springfield Rockhampton 🏿 surveying 🎜 town planning 🗗 urban design 🗗 environmental management 🗗 landscape architecture

This Disclosure Plan is prepared for the sole purpose of satisfying the Disclosure requirements of the Land Sales Act and SHOULD NOT be used for any other purpose, particularly As-constructed purposes. This information is compiled from Design plans only, unless otherwise stated, and therefore is subject to final survey and construction of operational works.

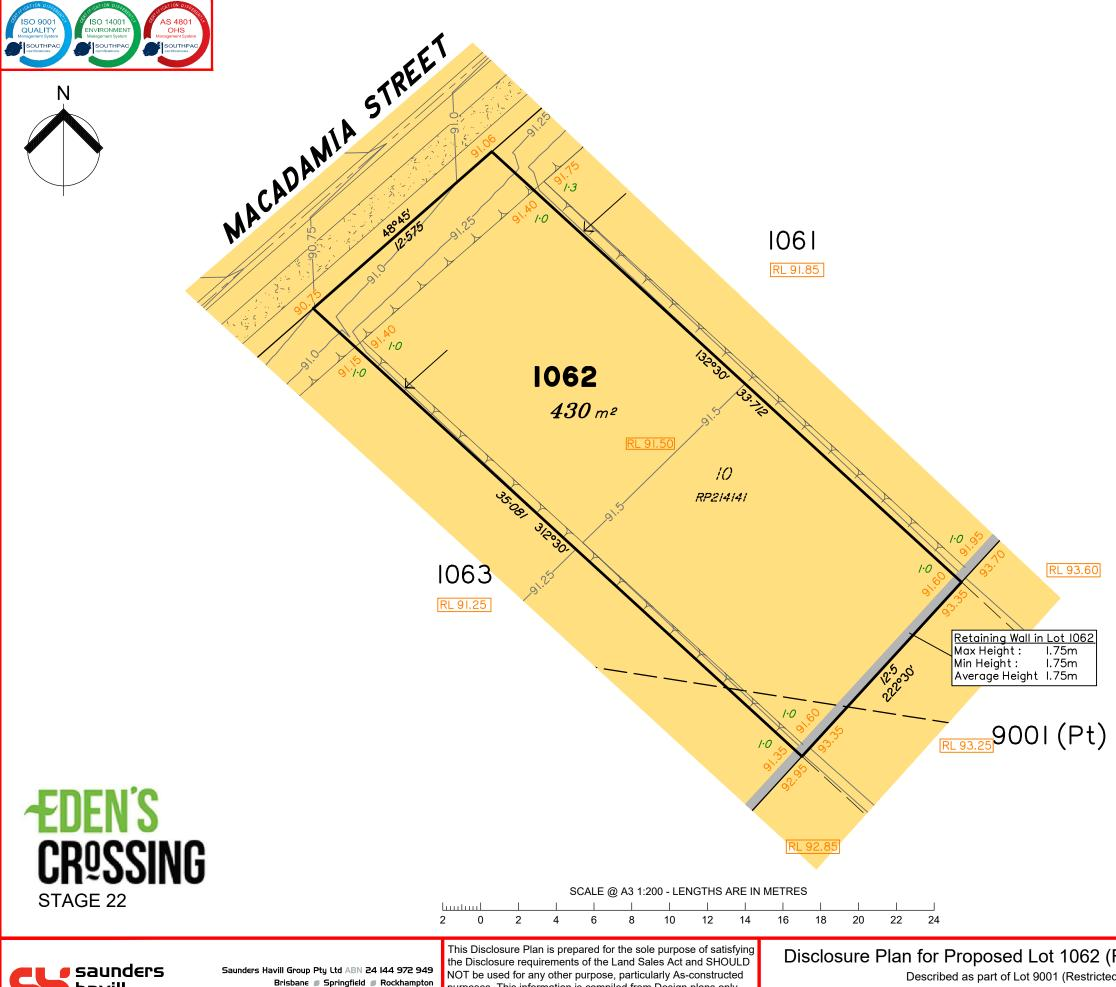
# Disclosure Plan for Proposed Lot 1061 (Restricted) on SP330382

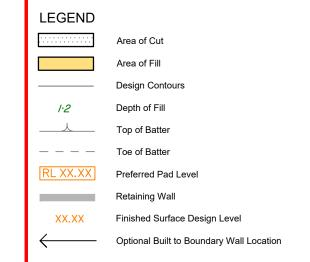
Described as part of Lot 9001 (Restricted) on SP317662 Existing Title Reference: 51250851

Locality of Redbank Plains (Ipswich City Council)

Level Datum: AHD der. Origin of Levels: PM203515 RL of Origin: 86.32m Contour Interval: 0.25m

Scale @A3 1: 200





(Not all items in this legend may be relevant to the lot shown hereon)

#### **NOTES**

This plan has been prepared from preliminary survey plan (SP330382) and engineering plans provided on the 21/10/2021 by KN Group Pty Ltd.

Part of Lot 1062 is restricted to the depth of 15.24 metres below the surface, as defined on the plan M3172.

Development approval was granted for this subdivision by the Ipswich City Council on 12.09.2019 (Application No: 7046/2018/CA)

Development approval for operational works for this lot was approved by Ipswich City Council on 11/10/2021 (Application No: 9620/2021/OW)

A minimum of 1.0m of fill and capping is present on all stage 22 lots. All Fill shall be placed and compacted in a controlled manner under level 1 supervision and certification in accordance with A3798-2007.



	No.	by	Date	Chkd	Description
S	Α	TG	25/10/21	CU	Original Issue
senss	В	TG	25/11/21	CU	Fill levels update
<u>8</u>					



head office 9 Thompson St Bowen Hills Q 4006

phone 1300 123 SHG web www.saundershavill.com

purposes. This information is compiled from Design plans only, unless otherwise stated, and therefore is subject to final survey and construction of operational works.

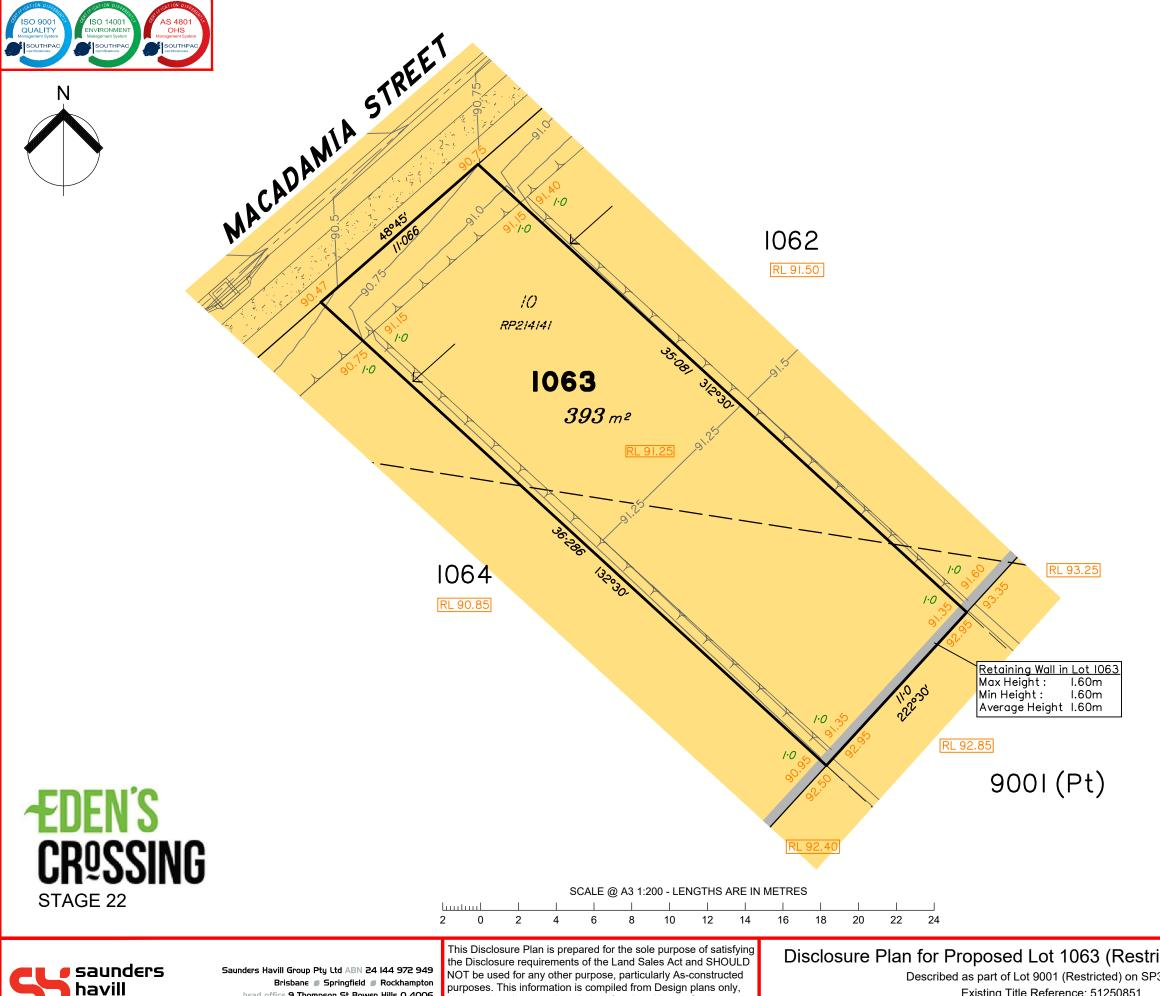
# Disclosure Plan for Proposed Lot 1062 (Restricted) on SP330382

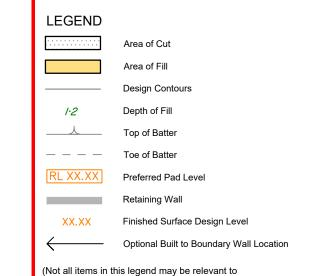
Described as part of Lot 9001 (Restricted) on SP317662 Existing Title Reference: 51250851

Locality of Redbank Plains (Ipswich City Council)

Level Datum: AHD der. Origin of Levels: PM203515 RL of Origin: 86.32m Contour Interval: 0.25m

Scale @A3 1: 200





the lot shown hereon)

This plan has been prepared from preliminary survey plan (SP330382) and engineering plans provided on the 21/10/2021 by KN Group Pty Ltd.

Part of Lot 1063 is restricted to the depth of 15.24 metres below the surface, as defined on the plan M3172.

Development approval was granted for this subdivision by the Ipswich City Council on 12.09.2019 (Application No: 7046/2018/CA)

Development approval for operational works for this lot was approved by Ipswich City Council on 11/10/2021 (Application No: 9620/2021/OW)

A minimum of 1.0m of fill and capping is present on all stage 22 lots. All Fill shall be placed and compacted in a controlled manner under level 1 supervision and certification in accordance with A3798-2007.



	No.	by	Date	Chkd	Description
S	Α	TG	25/10/21	CU	Original Issue
senss	В	TG	25/11/21	CU	Fill levels update
8					



head office 9 Thompson St Bowen Hills Q 4006 phone 1300 123 SHG web www.saundershavill.com

🏿 surveying 🎜 town planning 🗗 urban design 🗗 environmental management 🗗 landscape architecture

unless otherwise stated, and therefore is subject to final survey and construction of operational works.

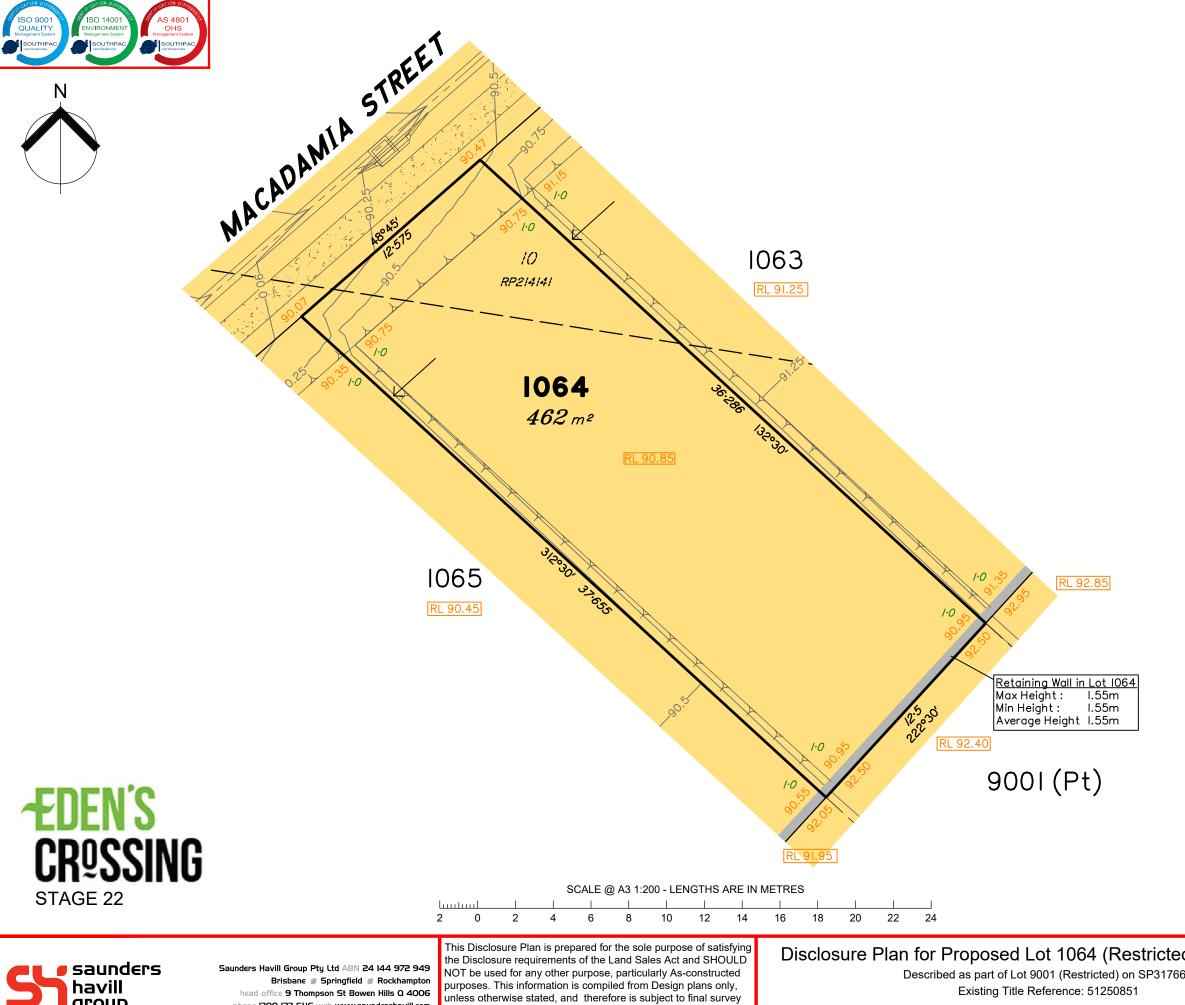
# Disclosure Plan for Proposed Lot 1063 (Restricted) on SP330382

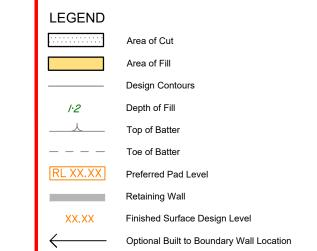
Described as part of Lot 9001 (Restricted) on SP317662 Existing Title Reference: 51250851

Locality of Redbank Plains (Ipswich City Council)

Level Datum: AHD der. Origin of Levels: PM203515 RL of Origin: 86.32m Contour Interval: 0.25m

Scale @A3 1: 200





(Not all items in this legend may be relevant to

#### **NOTES**

the lot shown hereon)

This plan has been prepared from preliminary survey plan (SP330382) and engineering plans provided on the 21/10/2021 by KN Group Pty Ltd.

Part of Lot 1064 is restricted to the depth of 15.24 metres below the surface, as defined on the plan M3172.

Development approval was granted for this subdivision by the Ipswich City Council on 12.09.2019 (Application No: 7046/2018/CA)

Development approval for operational works for this lot was approved by Ipswich City Council on 11/10/2021 (Application No: 9620/2021/OW)

A minimum of 1.0m of fill and capping is present on all stage 22 lots. All Fill shall be placed and compacted in a controlled manner under level 1 supervision and certification in accordance with A3798-2007.



		No.	by	Date	Chkd	Description
ı	S	Α	TG	25/10/21	CU	Original Issue
	senss	В	TG	25/11/21	CU	Fill levels update
	8					



phone 1300 123 SHG web www.saundershavill.com

🏿 surveying 🎜 town planning 🗗 urban design 🗗 environmental management 🗗 landscape architecture

and construction of operational works.

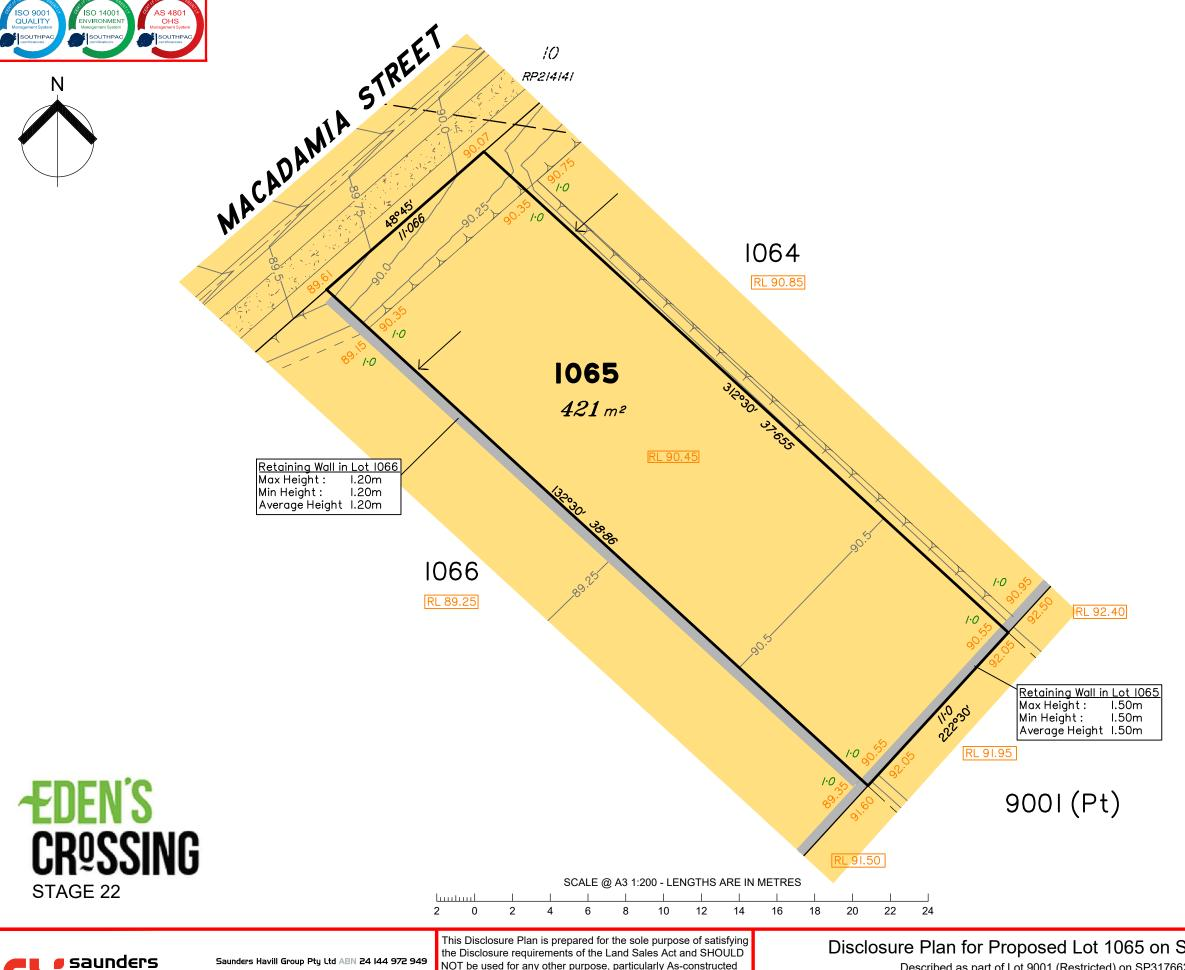
# Disclosure Plan for Proposed Lot 1064 (Restricted) on SP330382

Described as part of Lot 9001 (Restricted) on SP317662

Locality of Redbank Plains (Ipswich City Council)

Level Datum: AHD der. Origin of Levels: PM203515 RL of Origin: 86.32m Contour Interval: 0.25m

Scale @A3 1: 200





Area of Cut Area of Fill **Design Contours** Depth of Fill

Top of Batter

Preferred Pad Level

Retaining Wall

Finished Surface Design Level Optional Built to Boundary Wall Location

Toe of Batter

(Not all items in this legend may be relevant to the lot shown hereon)

#### **NOTES**

This plan has been prepared from preliminary survey plan (SP330382) and engineering plans provided on the 01/11/2021 by KN Group Pty Ltd.

Development approval was granted for this subdivision by the Ipswich City Council on 12.09.2019 (Application No: 7046/2018/CA)

Development approval for operational works for this lot was approved by Ipswich City Council on 11/10/2021 (Application No: 9620/2021/OW)

All fill shall be placed and compacted in a A minimum of 1.0m of fill and capping is present on all stage 22 lots. All Fill shall be placed and compacted in a controlled manner under level 1 supervision and certification in accordance with A3798-2007.

# PEET

	No.	by	Date	Chkd	Description
s	Α	TG	25/10/21	CU	Original Issue
senss	В	TG	01/11/21	TG	Ret wall updated
<u>8</u>	С	TG	25/11/21	CU	Fill levels update



phone 1300 123 SHG web www.saundershavill.com

Brisbane Springfield Rockhampton head office 9 Thompson St Bowen Hills Q 4006 NOT be used for any other purpose, particularly As-constructed purposes. This information is compiled from Design plans only, unless otherwise stated, and therefore is subject to final survey and construction of operational works.

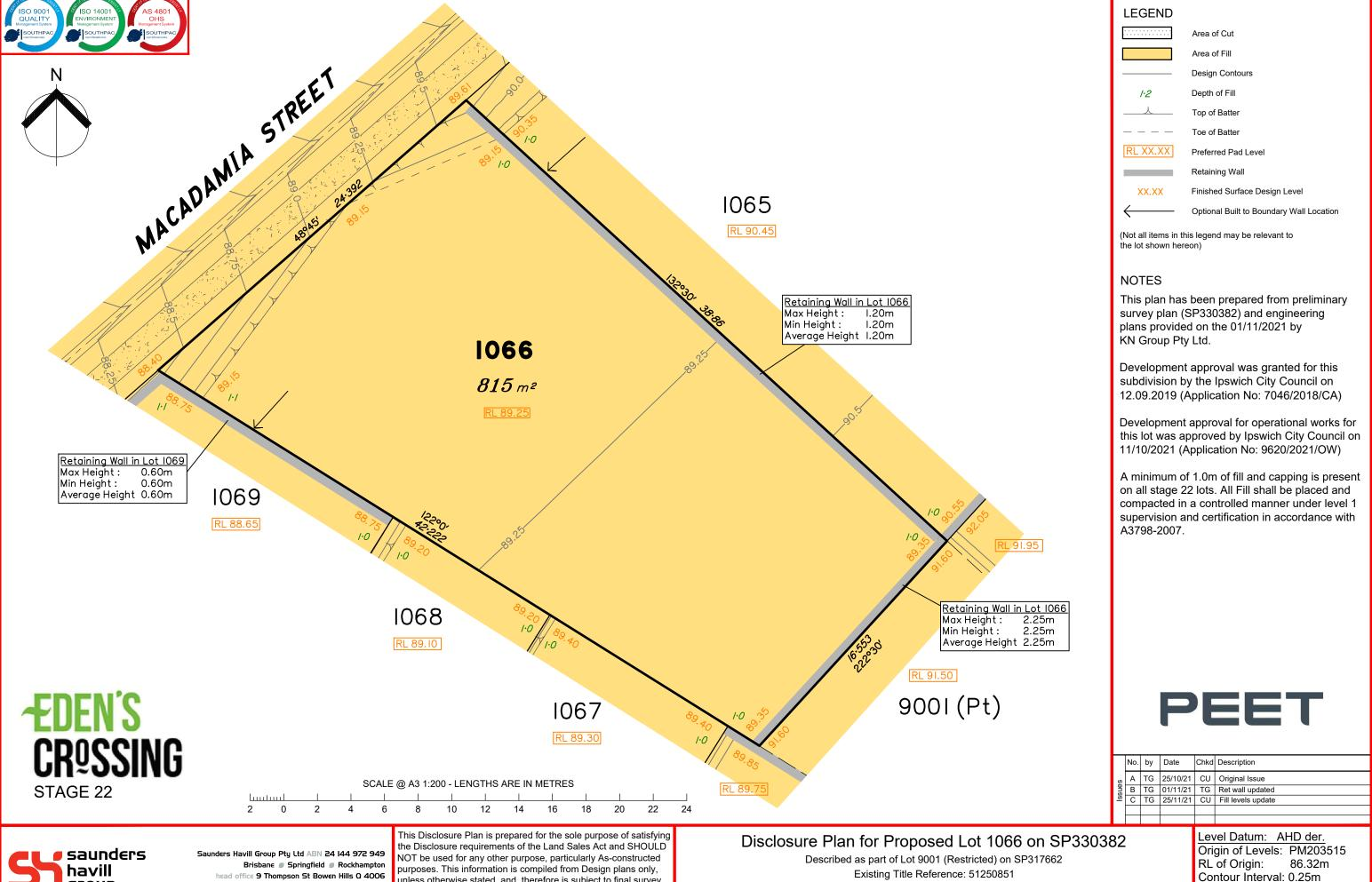
# Disclosure Plan for Proposed Lot 1065 on SP330382

Described as part of Lot 9001 (Restricted) on SP317662 Existing Title Reference: 51250851

Locality of Redbank Plains (Ipswich City Council)

Level Datum: AHD der. Origin of Levels: PM203515 RL of Origin: 86.32m Contour Interval: 0.25m

Scale @A3 1: 200



group

head office 9 Thompson St Bowen Hills Q 4006 phone 1300 123 SHG web www.saundershavill.com

ø surveying ø town planning ø urban design ø environmental management ø landscape architecture

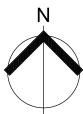
unless otherwise stated, and therefore is subject to final survey and construction of operational works.

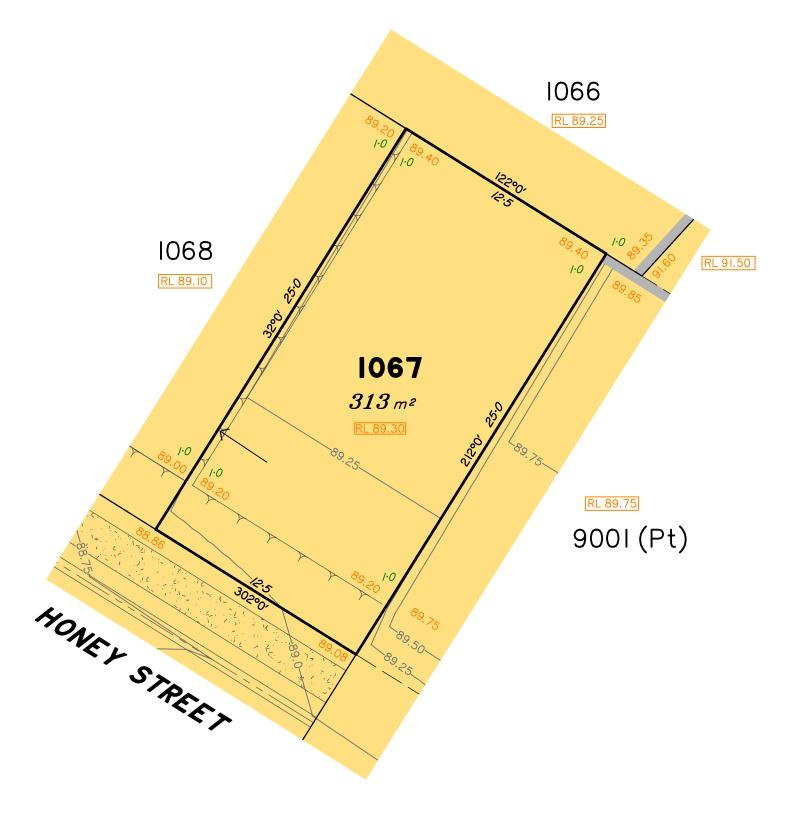
Existing Title Reference: 51250851

Locality of Redbank Plains (Ipswich City Council)

Scale @A3 1: 200









Area of Cut

Area of Fill

Design Contours

/-2

Depth of Fill

Top of Batter

Toe of Batter

Preferred Pad Level

Retaining Wall

XX.XX

Finished Surface Design Level

Optional Built to Boundary Wall Location

(Not all items in this legend may be relevant to the lot shown hereon)

#### **NOTES**

This plan has been prepared from preliminary survey plan (SP330382) and engineering plans provided on the 21/10/2021 by KN Group Pty Ltd.

Development approval was granted for this subdivision by the Ipswich City Council on 12.09.2019 (Application No: 7046/2018/CA)

Development approval for operational works for this lot was approved by Ipswich City Council on 11/10/2021 (Application No: 9620/2021/OW)

A minimum of 1.0m of fill and capping is present on all stage 22 lots. All Fill shall be placed and compacted in a controlled manner under level 1 supervision and certification in accordance with A3798-2007.



	No.	by	Date	Chkd	Description
S	Α	TG	25/10/21	CU	Original Issue
ssne	В	TG	25/11/21	CU	Fill levels update
<u>s</u>					



SCALE @ A3 1:200 - LENGTHS ARE IN METRES

2 0 2 4 6 8 10 12 14 16 18 20 22 24

saunders havill group

Saunders Havill Group Pty Ltd ABN 24 144 972 949
Brisbane Springfield Rockhampton
head office 9 Thompson St Bowen Hills Q 4006
phone I300 I23 SHG web www.saundershavill.com

surveying town planning urban design environmental management landscape architecture

This Disclosure Plan is prepared for the sole purpose of satisfying the Disclosure requirements of the Land Sales Act and SHOULD NOT be used for any other purpose, particularly As-constructed purposes. This information is compiled from Design plans only, unless otherwise stated, and therefore is subject to final survey and construction of operational works.

# Disclosure Plan for Proposed Lot 1067 on SP330382


Described as part of Lot 9001 (Restricted) on SP317662 Existing Title Reference: 51250851

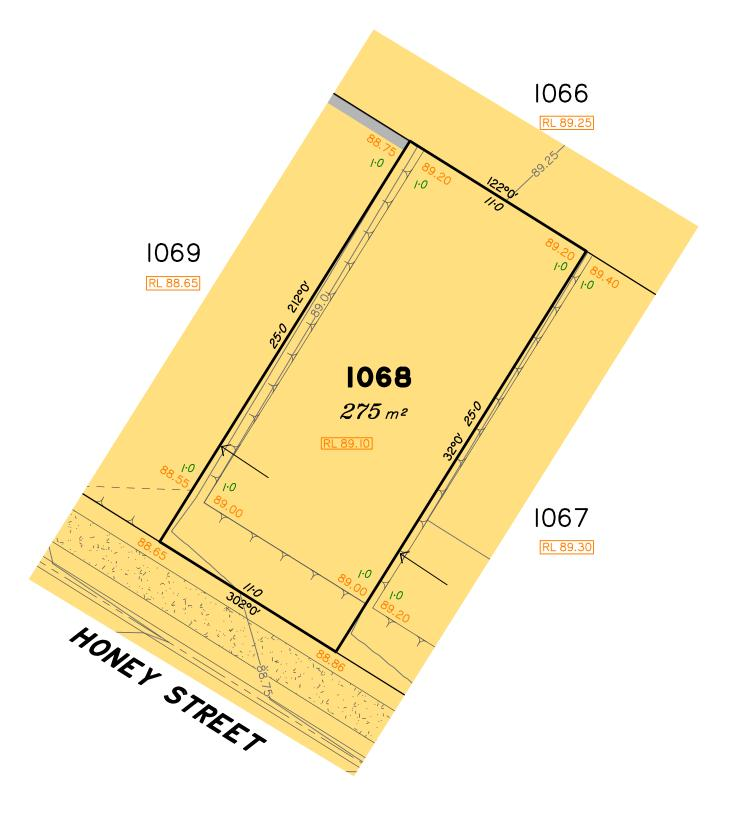
Locality of Redbank Plains (Ipswich City Council)

Level Datum: AHD der.
Origin of Levels: PM203515
RL of Origin: 86.32m
Contour Interval: 0.25m

Scale @A3 1: 200









Area of Cut

Area of Fill

Design Contours

Depth of Fill

- - - Toe of Batter

L XX.XX Preferred Pad Level

Retaining Wall

XX.XX Finished Surface Design Level
Optional Built to Boundary Wall Location

Top of Batter

(Not all items in this legend may be relevant to the lot shown hereon)

#### **NOTES**

This plan has been prepared from preliminary survey plan (SP330382) and engineering plans provided on the 21/10/2021 by KN Group Pty Ltd.

Development approval was granted for this subdivision by the Ipswich City Council on 12.09.2019 (Application No: 7046/2018/CA)

Development approval for operational works for this lot was approved by Ipswich City Council on 11/10/2021 (Application No: 9620/2021/OW)

A minimum of 1.0m of fill and capping is present on all stage 22 lots. All Fill shall be placed and compacted in a controlled manner under level 1 supervision and certification in accordance with A3798-2007.



	No.	by	Date	Chkd	Description
S	Α	TG	25/10/21	CU	Original Issue
ssne	В	TG	25/11/21	CU	Fill levels update
<u>s</u>					



			S	SCALE @	D A3 1:2	200 - LEI	NGTHS .	ARE IN	METRE	S			
ليبينا	uul												
2	0	2	4	6	8	10	12	14	16	18	20	22	24

saunders havill group

Saunders Havill Group Pty Ltd ABN 24 144 972 949
Brisbane Springfield Rockhampton
head office 9 Thompson St Bowen Hills 0 4006
phone I300 I23 SHG web www.saundershavill.com

surveying town planning urban design environmental management landscape architecture

This Disclosure Plan is prepared for the sole purpose of satisfying the Disclosure requirements of the Land Sales Act and SHOULD NOT be used for any other purpose, particularly As-constructed purposes. This information is compiled from Design plans only, unless otherwise stated, and therefore is subject to final survey and construction of operational works.

### Disclosure Plan for Proposed Lot 1068 on SP330382

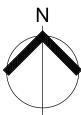
Described as part of Lot 9001 (Restricted) on SP317662 Existing Title Reference: 51250851

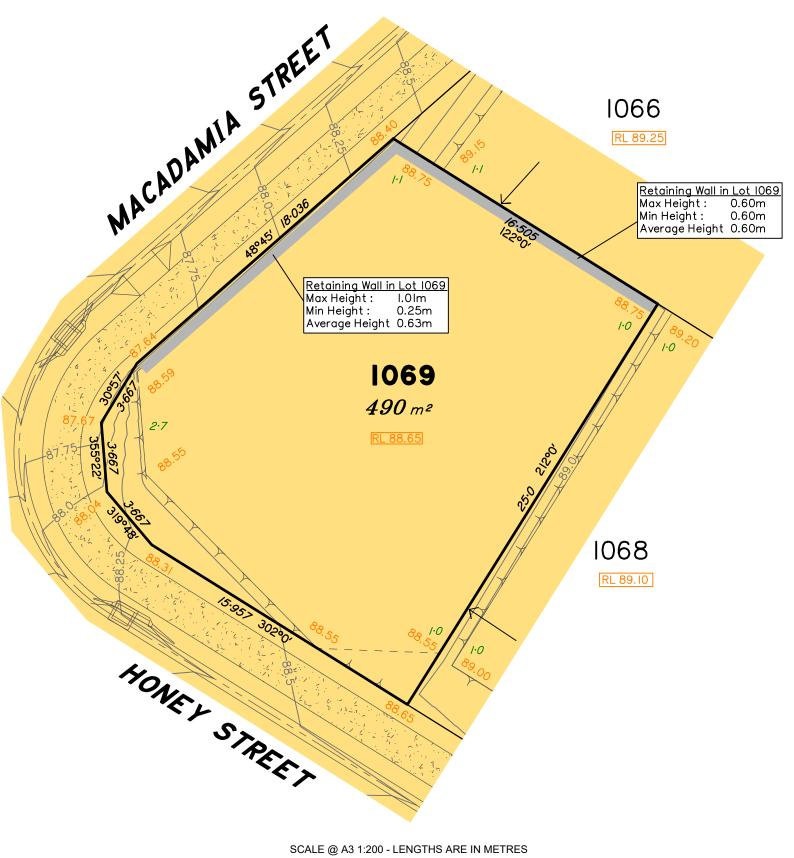
Locality of Redbank Plains (Ipswich City Council)

Level Datum: AHD der.
Origin of Levels: PM203515
RL of Origin: 86.32m
Contour Interval: 0.25m

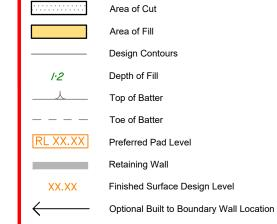
Scale @A3 1: 200











(Not all items in this legend may be relevant to the lot shown hereon)

#### **NOTES**

This plan has been prepared from preliminary survey plan (SP330382) and engineering plans provided on the 01/11/2021 by KN Group Pty Ltd.

Development approval was granted for this subdivision by the Ipswich City Council on 12.09.2019 (Application No: 7046/2018/CA)

Development approval for operational works for this lot was approved by Ipswich City Council on 11/10/2021 (Application No: 9620/2021/OW)

A minimum of 1.0m of fill and capping is present on all stage 22 lots. All Fill shall be placed and compacted in a controlled manner under level 1 supervision and certification in accordance with A3798-2007.



	No.	by	Date	Chkd	Description
S	Α	TG	25/10/21	CU	Original Issue
senss	В	TG	01/11/21	TG	Ret wall updated
š	С	TG	25/11/21	CU	Fill levels update





Saunders Havill Group Pty Ltd ABN 24 144 972 949
Brisbane Springfield Rockhampton
head office 9 Thompson St Bowen Hills Q 4006
phone I300 I23 SHG web www.saundershavill.com

\_\_\_\_\_\_ ■ surveying ■ town planning ■ urban design ■ environmental management ■ landscape architecture

This Disclosure Plan is prepared for the sole purpose of satisfying the Disclosure requirements of the Land Sales Act and SHOULD NOT be used for any other purpose, particularly As-constructed purposes. This information is compiled from Design plans only, unless otherwise stated, and therefore is subject to final survey and construction of operational works.

### Disclosure Plan for Proposed Lot 1069 on SP330382

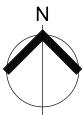
Described as part of Lot 9001 (Restricted) on SP317662
Existing Title Reference: 51250851

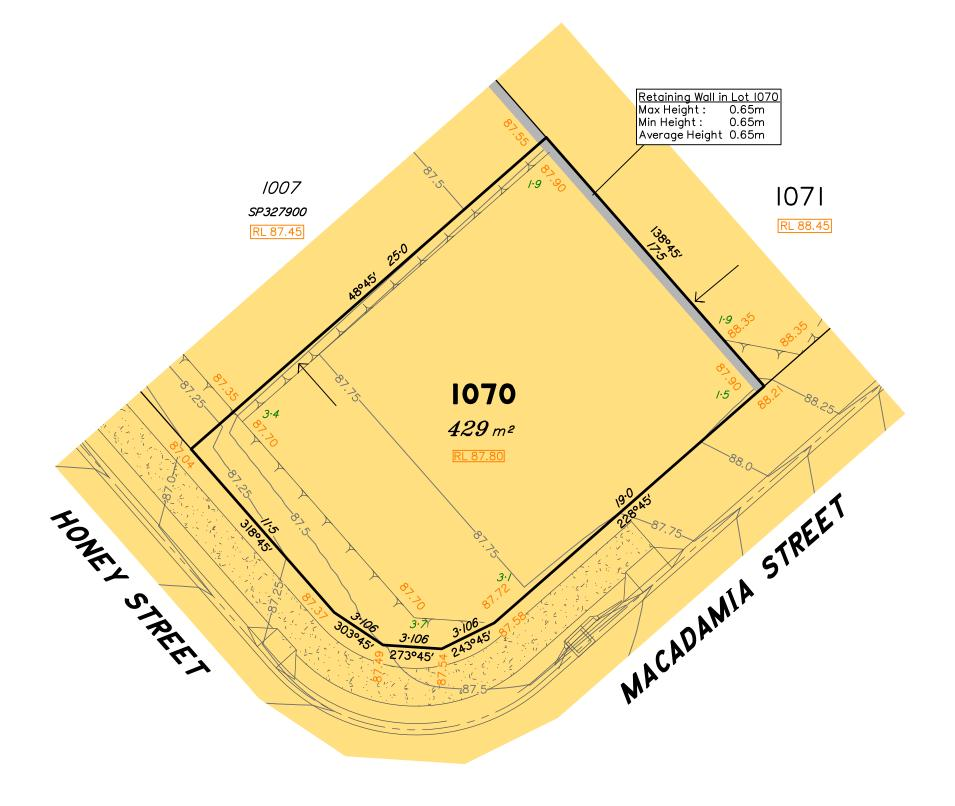
Locality of Redbank Plains (Ipswich City Council)

Level Datum: AHD der.
Origin of Levels: PM203515
RL of Origin: 86.32m
Contour Interval: 0.25m

Scale @A3 1: 200









Area of Cut Area of Fill **Design Contours** Depth of Fill Top of Batter

Toe of Batter Preferred Pad Level

Retaining Wall

Finished Surface Design Level Optional Built to Boundary Wall Location

(Not all items in this legend may be relevant to the lot shown hereon)

#### **NOTES**

This plan has been prepared from preliminary survey plan (SP330382) and engineering plans provided on the 21/10/2021 by KN Group Pty Ltd.

Development approval was granted for this subdivision by the Ipswich City Council on 12.09.2019 (Application No: 7046/2018/CA)

Development approval for operational works for this lot was approved by Ipswich City Council on 11/10/2021 (Application No: 9620/2021/OW)

All fill shall be placed and compacted in a controlled manner so that Level 1 level of responsibility may be achieved and certified as per AS3798-2007.



	No.	by	Date	Chkd	Description
S	Α	TG	25/10/21	CU	Original Issue
senss					
_					



SCALE @ A3 1:200 - LENGTHS ARE IN METRES 18 20

saunders havill group

Saunders Havill Group Pty Ltd ABN 24 144 972 949 Brisbane Springfield Rockhampton head office 9 Thompson St Bowen Hills Q 4006 phone 1300 123 SHG web www.saundershavill.com

ø surveying ø town planning ø urban design ø environmental management ø landscape architecture

This Disclosure Plan is prepared for the sole purpose of satisfying the Disclosure requirements of the Land Sales Act and SHOULD NOT be used for any other purpose, particularly As-constructed purposes. This information is compiled from Design plans only, unless otherwise stated, and therefore is subject to final survey and construction of operational works.

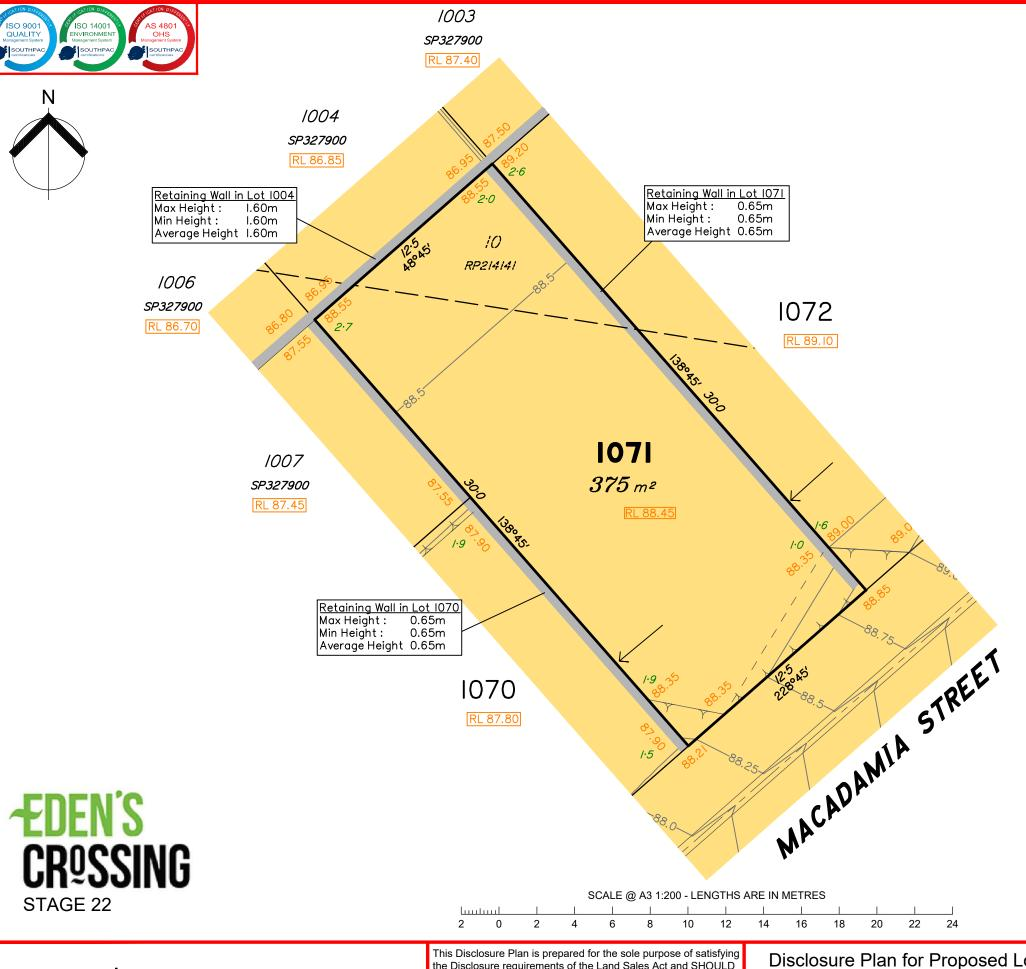
### Disclosure Plan for Proposed Lot 1070 on SP330382


Described as part of Lot 9001 (Restricted) on SP317662 Existing Title Reference: 51250851

Locality of Redbank Plains (Ipswich City Council)

Level Datum: AHD der. Origin of Levels: PM203515 RL of Origin: 86.32m Contour Interval: 0.25m

Scale @A3 1: 200





the lot shown hereon)

This plan has been prepared from preliminary survey plan (SP330382) and engineering plans provided on the 21/10/2021 by KN Group Pty Ltd.

Part of Lot 1071 is restricted to the depth of 15.24 metres below the surface, as defined on the plan M3172.

Development approval was granted for this subdivision by the Ipswich City Council on 12.09.2019 (Application No: 7046/2018/CA)

Development approval for operational works for this lot was approved by Ipswich City Council on 11/10/2021 (Application No: 9620/2021/OW)

All fill shall be placed and compacted in a controlled manner so that Level 1 level of responsibility may be achieved and certified as per AS3798-2007.



	No.	by	Date	Chkd	Description
S	Α	TG	25/10/21	CU	Original Issue
enss					
<u> </u>					



Saunders Havill Group Pty Ltd ABN 24 144 972 949 Brisbane Springfield Rockhampton head office 9 Thompson St Bowen Hills Q 4006 phone 1300 123 SHG web www.saundershavill.com

🏿 surveying 🎜 town planning 🗗 urban design 🗗 environmental management 🗗 landscape architecture

the Disclosure requirements of the Land Sales Act and SHOULD NOT be used for any other purpose, particularly As-constructed purposes. This information is compiled from Design plans only, unless otherwise stated, and therefore is subject to final survey and construction of operational works.

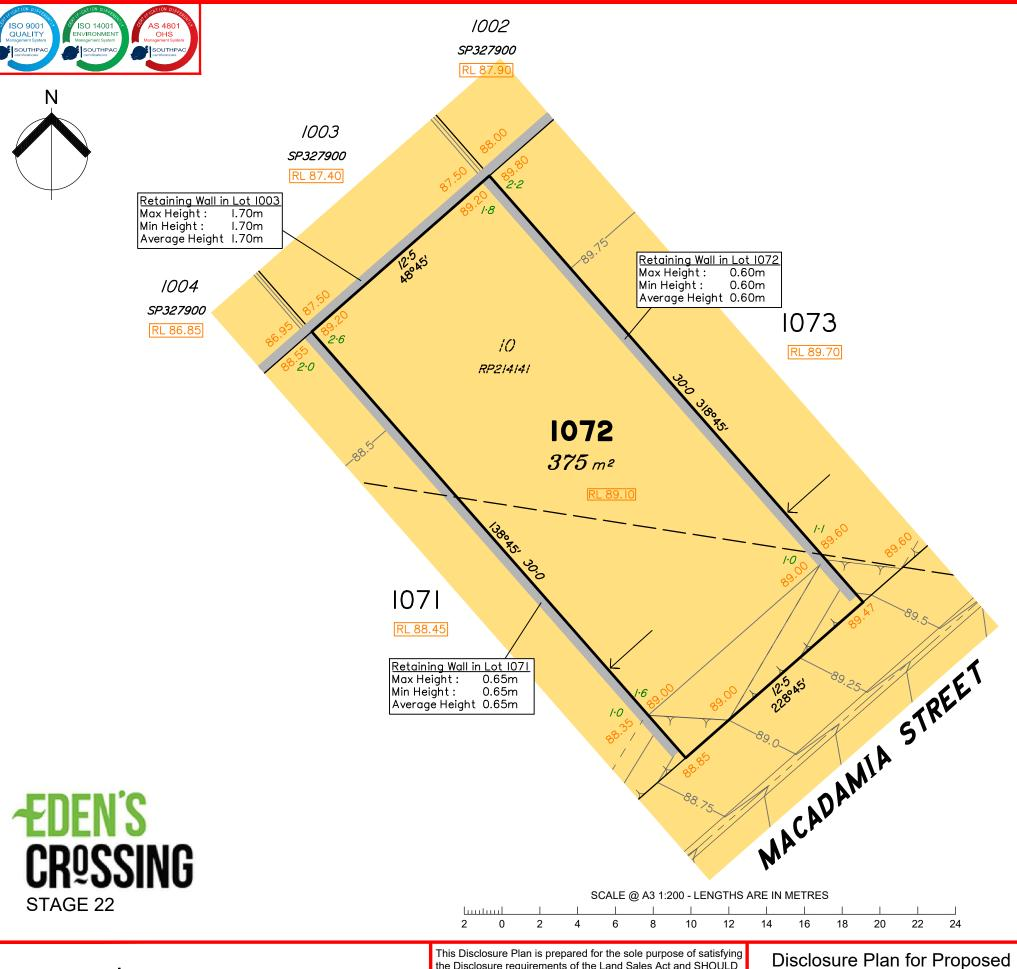
# Disclosure Plan for Proposed Lot 1071 (Restricted) on SP330382

Described as part of Lot 9001 (Restricted) on SP317662 Existing Title Reference: 51250851

Locality of Redbank Plains (Ipswich City Council)

Level Datum: AHD der. Origin of Levels: PM203515 RL of Origin: 86.32m Contour Interval: 0.25m

Scale @A3 1: 200





the lot shown hereon)

This plan has been prepared from preliminary survey plan (SP330382) and engineering plans provided on the 21/10/2021 by KN Group Pty Ltd.

Part of Lot 1072 is restricted to the depth of 15.24 metres below the surface, as defined on the plan M3172.

Development approval was granted for this subdivision by the Ipswich City Council on 12.09.2019 (Application No: 7046/2018/CA)

Development approval for operational works for this lot was approved by Ipswich City Council on 11/10/2021 (Application No: 9620/2021/OW)

A minimum of 1.0m of fill and capping is present on all stage 22 lots. All Fill shall be placed and compacted in a controlled manner under level 1 supervision and certification in accordance with A3798-2007.



	No.	by	Date	Chkd	Description
S	Α	TG	25/10/21	CU	Original Issue
senss	В	TG	25/11/21	CU	Fill levels update
<u> </u>					



Saunders Havill Group Pty Ltd ABN 24 144 972 949 Brisbane Springfield Rockhampton head office 9 Thompson St Bowen Hills Q 4006 phone 1300 123 SHG web www.saundershavill.com

🏿 surveying 🎜 town planning 🗗 urban design 🗗 environmental management 🗗 landscape architecture

the Disclosure requirements of the Land Sales Act and SHOULD NOT be used for any other purpose, particularly As-constructed purposes. This information is compiled from Design plans only, unless otherwise stated, and therefore is subject to final survey and construction of operational works.

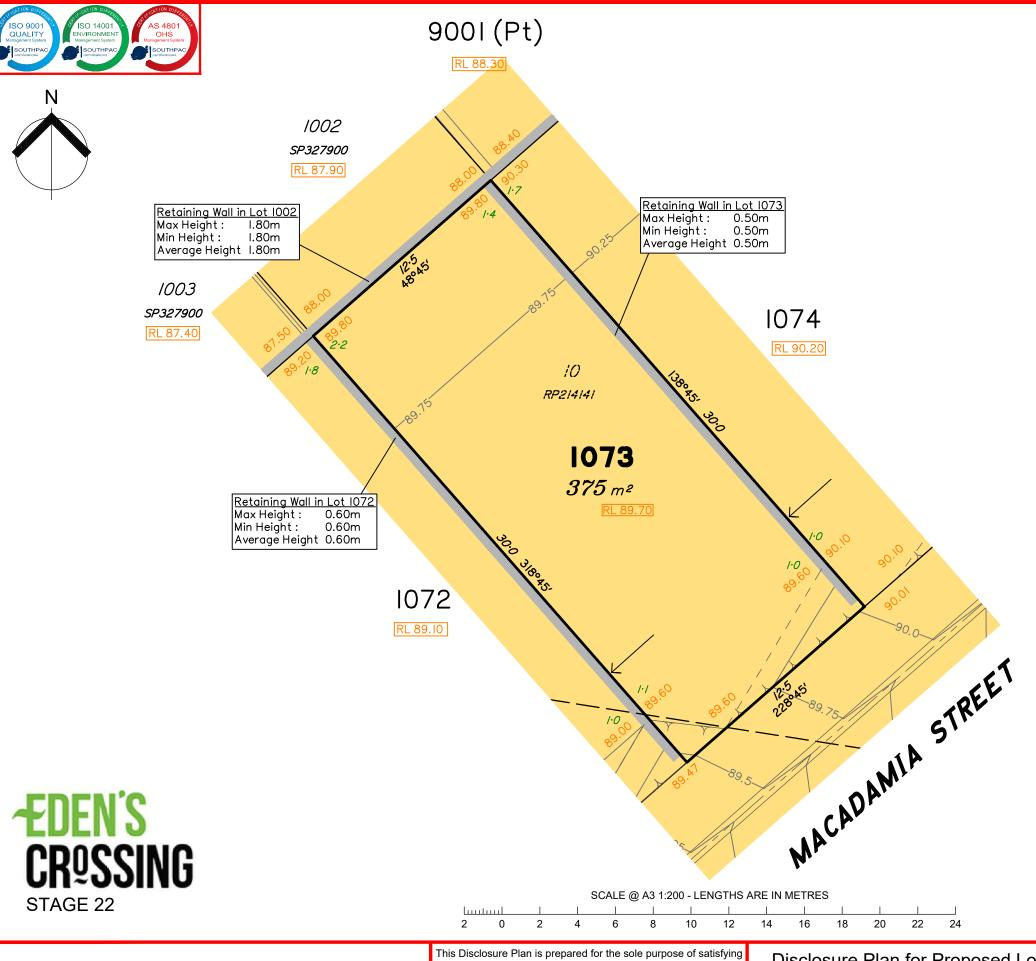
# Disclosure Plan for Proposed Lot 1072 (Restricted) on SP330382

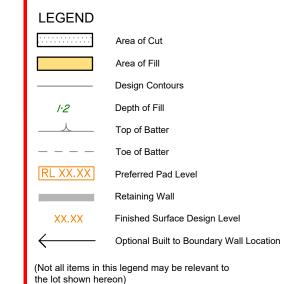
Described as part of Lot 9001 (Restricted) on SP317662 Existing Title Reference: 51250851

Locality of Redbank Plains (Ipswich City Council)

Level Datum: AHD der. Origin of Levels: PM203515 RL of Origin: 86.32m Contour Interval: 0.25m

Scale @A3 1: 200





This plan has been prepared from preliminary survey plan (SP330382) and engineering plans provided on the 21/10/2021 by KN Group Pty Ltd.

Part of Lot 1073 is restricted to the depth of 15.24 metres below the surface, as defined on the plan M3172.

Development approval was granted for this subdivision by the Ipswich City Council on 12.09.2019 (Application No: 7046/2018/CA)

Development approval for operational works for this lot was approved by Ipswich City Council on 11/10/2021 (Application No: 9620/2021/OW)

A minimum of 1.0m of fill and capping is present on all stage 22 lots. All Fill shall be placed and compacted in a controlled manner under level 1 supervision and certification in accordance with A3798-2007.



	No.	by	Date	Chkd	Description
S	Α	TG	25/10/21	CU	Original Issue
senss	В	TG	25/11/21	CU	Fill levels update
<u>8</u>					



Saunders Havill Group Pty Ltd ABN 24 144 972 949 Brisbane Springfield Rockhampton head office 9 Thompson St Bowen Hills Q 4006 phone 1300 123 SHG web www.saundershavill.com

the Disclosure requirements of the Land Sales Act and SHOULD NOT be used for any other purpose, particularly As-constructed purposes. This information is compiled from Design plans only, unless otherwise stated, and therefore is subject to final survey and construction of operational works.

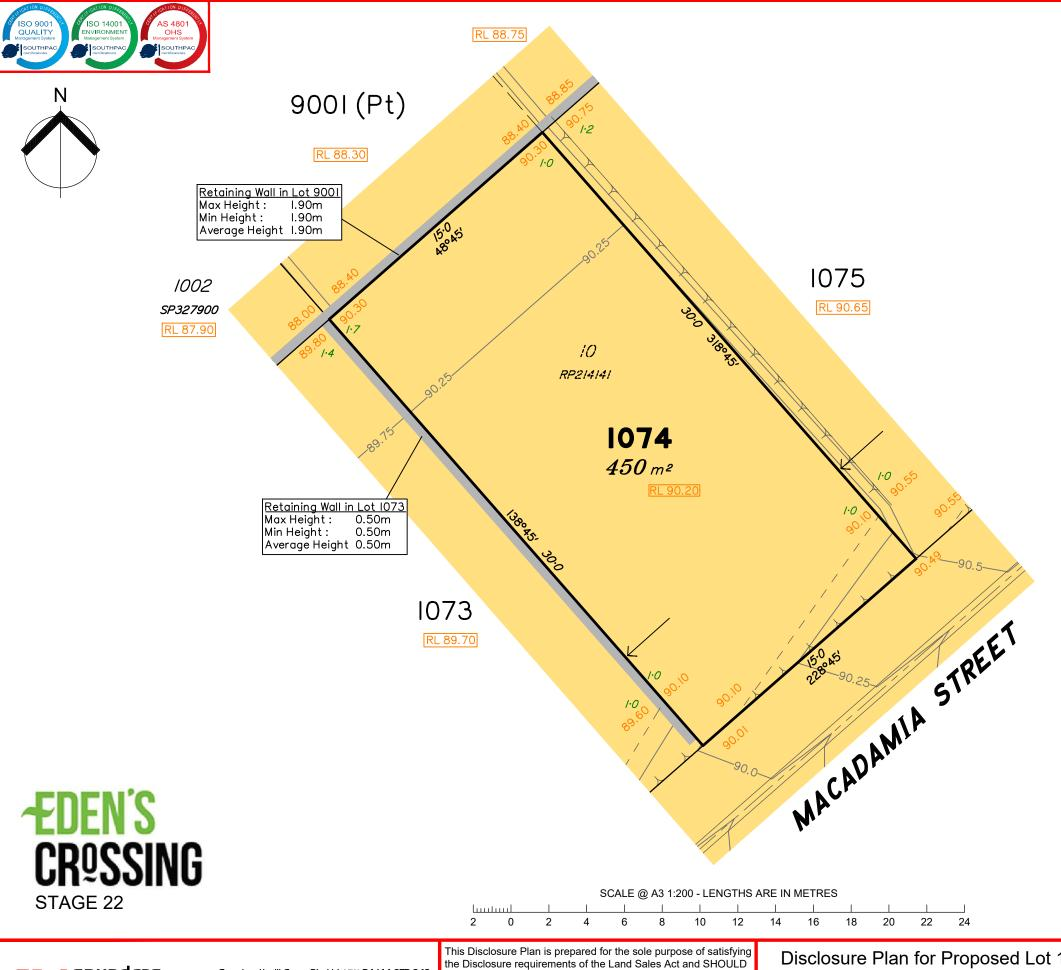
# Disclosure Plan for Proposed Lot 1073 (Restricted) on SP330382


Described as part of Lot 9001 (Restricted) on SP317662 Existing Title Reference: 51250851

Locality of Redbank Plains (Ipswich City Council)

Level Datum: AHD der. Origin of Levels: PM203515 RL of Origin: 86.32m Contour Interval: 0.25m

Scale @A3 1: 200





This plan has been prepared from preliminary survey plan (SP330382) and engineering plans provided on the 21/10/2021 by KN Group Pty Ltd.

Lot 1074 is restricted to the depth of 15.24 metres below the surface, as defined on the plan M3172.

Development approval was granted for this subdivision by the Ipswich City Council on 12.09.2019 (Application No: 7046/2018/CA)

Development approval for operational works for this lot was approved by Ipswich City Council on 11/10/2021 (Application No: 9620/2021/OW)

A minimum of 1.0m of fill and capping is present on all stage 22 lots. All Fill shall be placed and compacted in a controlled manner under level 1 supervision and certification in accordance with A3798-2007.



	No.	by	Date	Chkd	Description
S	Α	TG	25/10/21	CU	Original Issue
senss	В	TG	25/11/21	CU	Fill levels update
<u>8</u>					



head office 9 Thompson St Bowen Hills Q 4006 phone 1300 123 SHG web www.saundershavill.com

🏿 surveying 🎜 town planning 🗗 urban design 🗗 environmental management 🗗 landscape architecture

Saunders Havill Group Pty Ltd ABN 24 144 972 949 Brisbane Springfield Rockhampton

the Disclosure requirements of the Land Sales Act and SHOULD NOT be used for any other purpose, particularly As-constructed purposes. This information is compiled from Design plans only, unless otherwise stated, and therefore is subject to final survey and construction of operational works.

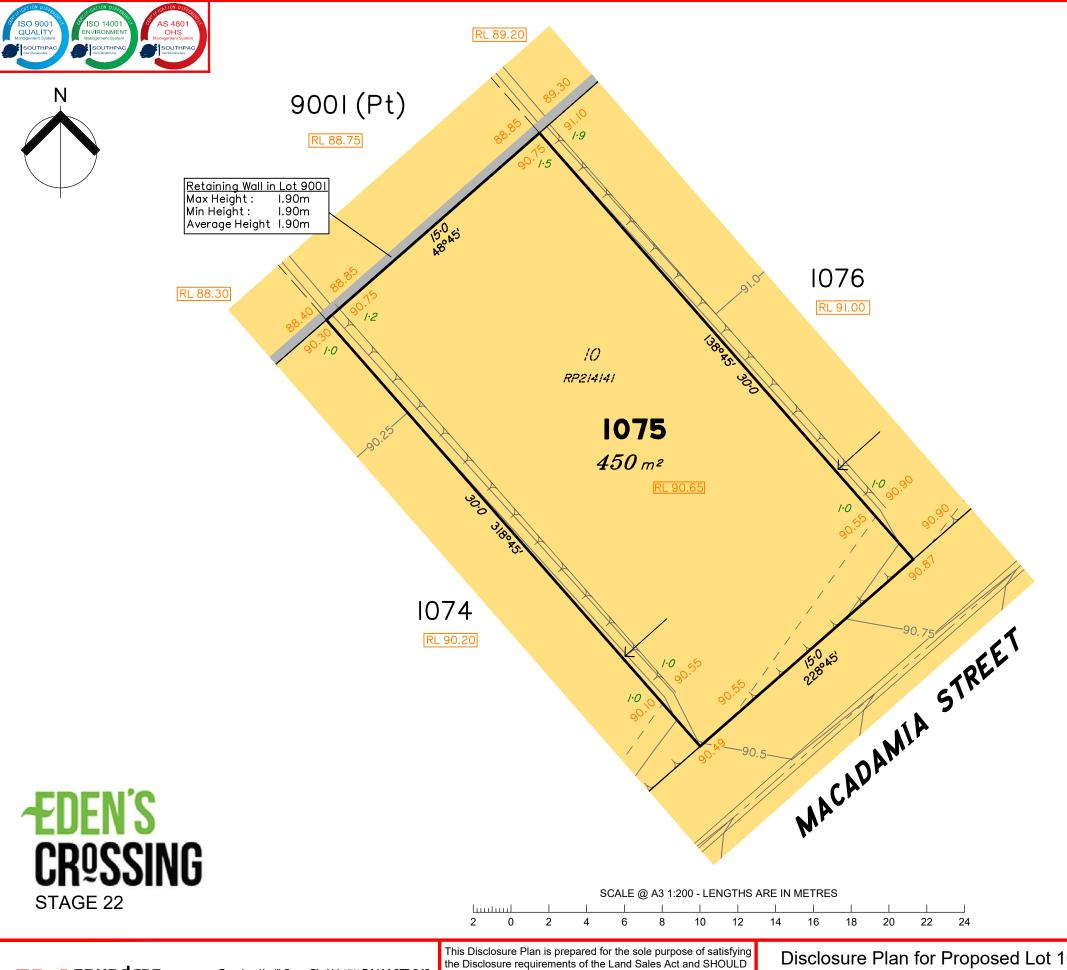
# Disclosure Plan for Proposed Lot 1074 (Restricted) on SP330382


Described as part of Lot 9001 (Restricted) on SP317662 Existing Title Reference: 51250851

Locality of Redbank Plains (Ipswich City Council)

Level Datum: AHD der. Origin of Levels: PM203515 RL of Origin: 86.32m Contour Interval: 0.25m

Scale @A3 1: 200





This plan has been prepared from preliminary survey plan (SP330382) and engineering plans provided on the 21/10/2021 by KN Group Pty Ltd.

Lot 1075 is restricted to the depth of 15.24 metres below the surface, as defined on the plan M3172.

Development approval was granted for this subdivision by the Ipswich City Council on 12.09.2019 (Application No: 7046/2018/CA)

Development approval for operational works for this lot was approved by Ipswich City Council on 11/10/2021 (Application No: 9620/2021/OW)

A minimum of 1.0m of fill and capping is present on all stage 22 lots. All Fill shall be placed and compacted in a controlled manner under level 1 supervision and certification in accordance with A3798-2007.



	No.	by	Date	Chkd	Description
S	Α	TG	25/10/21	CU	Original Issue
senss	В	TG	25/11/21	CU	Fill levels update
<u> </u>					



Saunders Havill Group Pty Ltd ABN 24 144 972 949 Brisbane Springfield Rockhampton head office 9 Thompson St Bowen Hills Q 4006 phone 1300 123 SHG web www.saundershavill.com

ø surveying ø town planning ø urban design ø environmental management ø landscape architecture

the Disclosure requirements of the Land Sales Act and SHOULD NOT be used for any other purpose, particularly As-constructed purposes. This information is compiled from Design plans only, unless otherwise stated, and therefore is subject to final survey and construction of operational works.

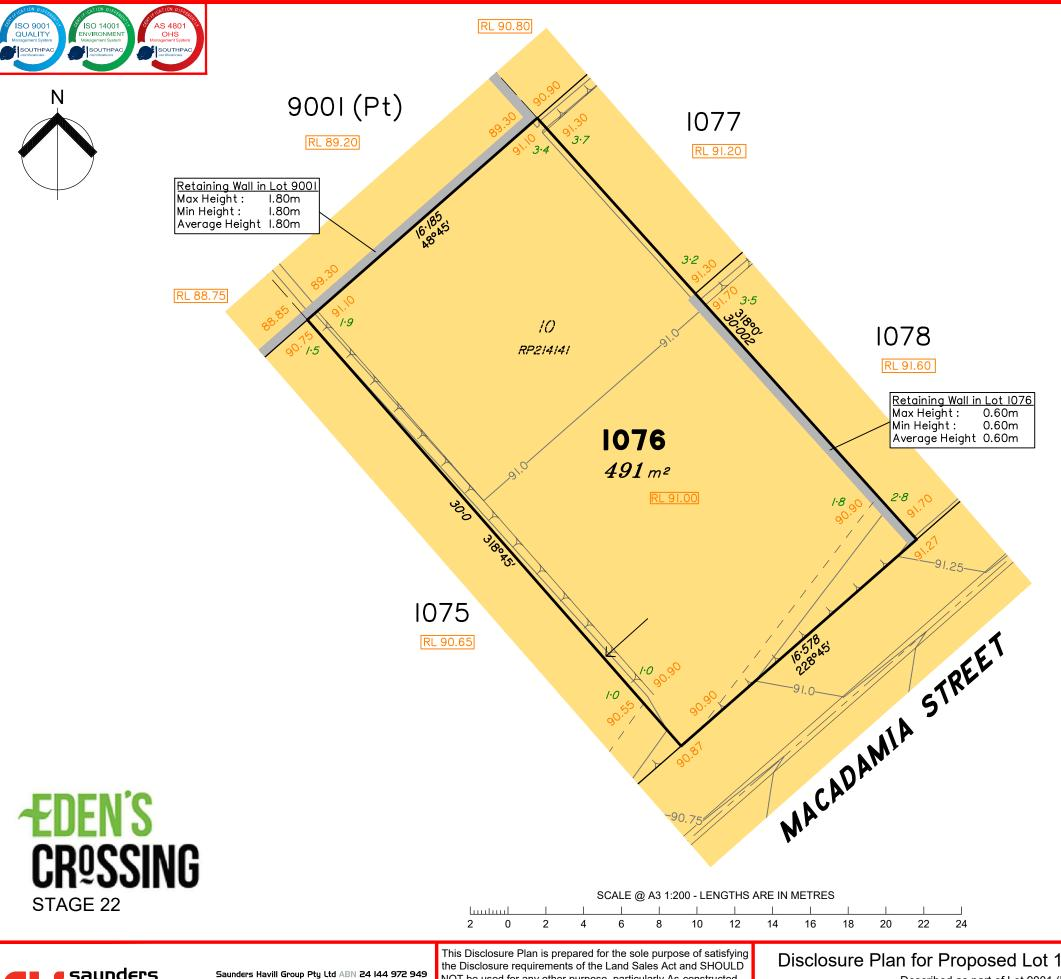
# Disclosure Plan for Proposed Lot 1075 (Restricted) on SP330382

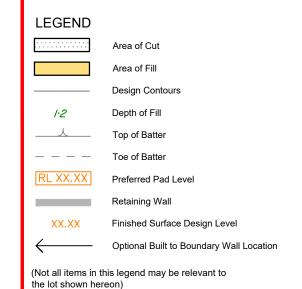
Described as part of Lot 9001 (Restricted) on SP317662 Existing Title Reference: 51250851

Locality of Redbank Plains (Ipswich City Council)

Level Datum: AHD der. Origin of Levels: PM203515 RL of Origin: 86.32m Contour Interval: 0.25m

Scale @A3 1: 200





This plan has been prepared from preliminary survey plan (SP330382) and engineering plans provided on the 21/10/2021 by KN Group Pty Ltd.

Lot 1076 is restricted to the depth of 15.24 metres below the surface, as defined on the plan M3172.

Development approval was granted for this subdivision by the Ipswich City Council on 12.09.2019 (Application No: 7046/2018/CA)

Development approval for operational works for this lot was approved by Ipswich City Council on 11/10/2021 (Application No: 9620/2021/OW)

A minimum of 1.0m of fill and capping is present on all stage 22 lots. All Fill shall be placed and compacted in a controlled manner under level 1 supervision and certification in accordance with A3798-2007.



	No.	by	Date	Chkd	Description
S	Α	TG	25/10/21	CU	Original Issue
senss	В	TG	25/11/21	CU	Fill levels update
<u>8</u>					



Brisbane Springfield Rockhampton head office 9 Thompson St Bowen Hills Q 4006 phone 1300 123 SHG web www.saundershavill.com

ø surveying ø town planning ø urban design ø environmental management ø landscape architecture

NOT be used for any other purpose, particularly As-constructed purposes. This information is compiled from Design plans only, unless otherwise stated, and therefore is subject to final survey and construction of operational works.

# Disclosure Plan for Proposed Lot 1076 (Restricted) on SP330382

Described as part of Lot 9001 (Restricted) on SP317662 Existing Title Reference: 51250851

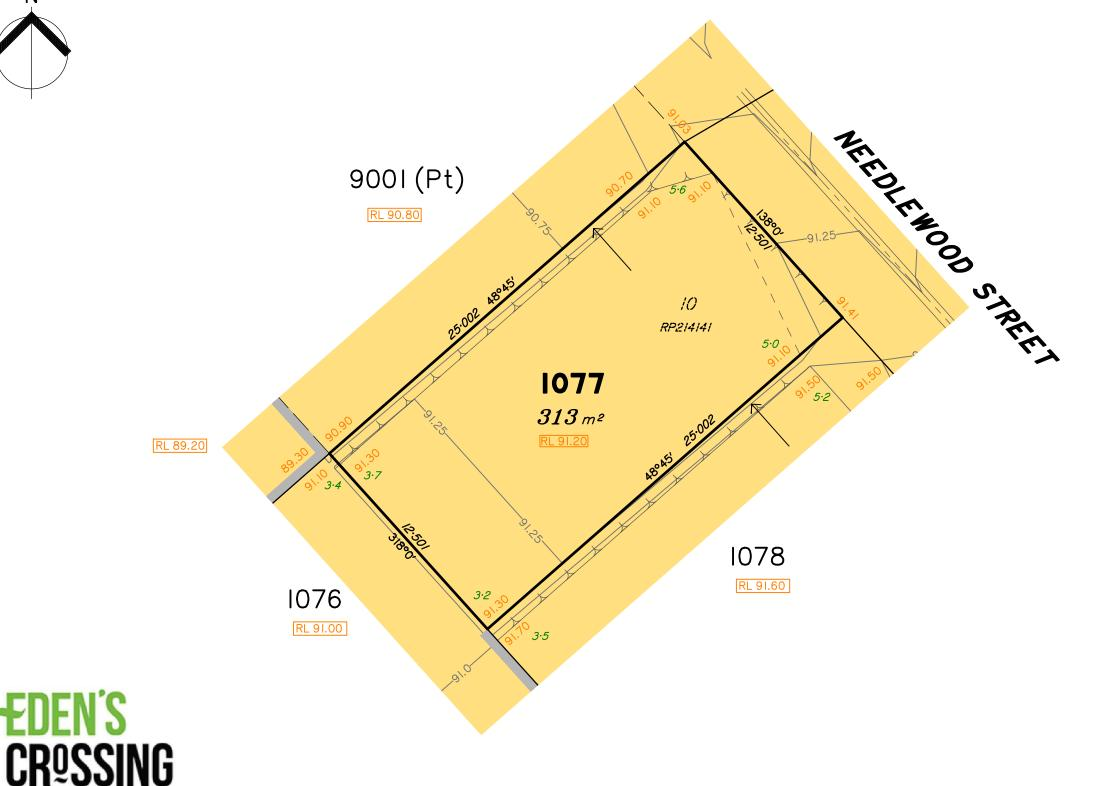
Locality of Redbank Plains (Ipswich City Council)

Level Datum: AHD der. Origin of Levels: PM203515 RL of Origin: 86.32m Contour Interval: 0.25m

Scale @A3 1: 200









Area of Cut Area of Fill **Design Contours** Depth of Fill Top of Batter Toe of Batter

Preferred Pad Level Retaining Wall

Finished Surface Design Level Optional Built to Boundary Wall Location

(Not all items in this legend may be relevant to the lot shown hereon)

#### **NOTES**

This plan has been prepared from preliminary survey plan (SP330382) and engineering plans provided on the 21/10/2021 by KN Group Pty Ltd.

Lot 1077 is restricted to the depth of 15.24 metres below the surface, as defined on the plan M3172.

Development approval was granted for this subdivision by the Ipswich City Council on 12.09.2019 (Application No: 7046/2018/CA)

Development approval for operational works for this lot was approved by Ipswich City Council on 11/10/2021 (Application No: 9620/2021/OW)

All fill shall be placed and compacted in a controlled manner so that Level 1 level of responsibility may be achieved and certified as per AS3798-2007.



	No.	by	Date	Chkd	Description
S	Α	TG	25/10/21	CU	Original Issue
ssne					
<u>s</u>					



STAGE 22

Saunders Havill Group Pty Ltd ABN 24 144 972 949 Brisbane Springfield Rockhampton head office 9 Thompson St Bowen Hills Q 4006 phone 1300 123 SHG web www.saundershavill.com

ø surveying ø town planning ø urban design ø environmental management ø landscape architecture

This Disclosure Plan is prepared for the sole purpose of satisfying the Disclosure requirements of the Land Sales Act and SHOULD NOT be used for any other purpose, particularly As-constructed purposes. This information is compiled from Design plans only, unless otherwise stated, and therefore is subject to final survey and construction of operational works.

SCALE @ A3 1:200 - LENGTHS ARE IN METRES

18

20

# Disclosure Plan for Proposed Lot 1077 (Restricted) on SP330382

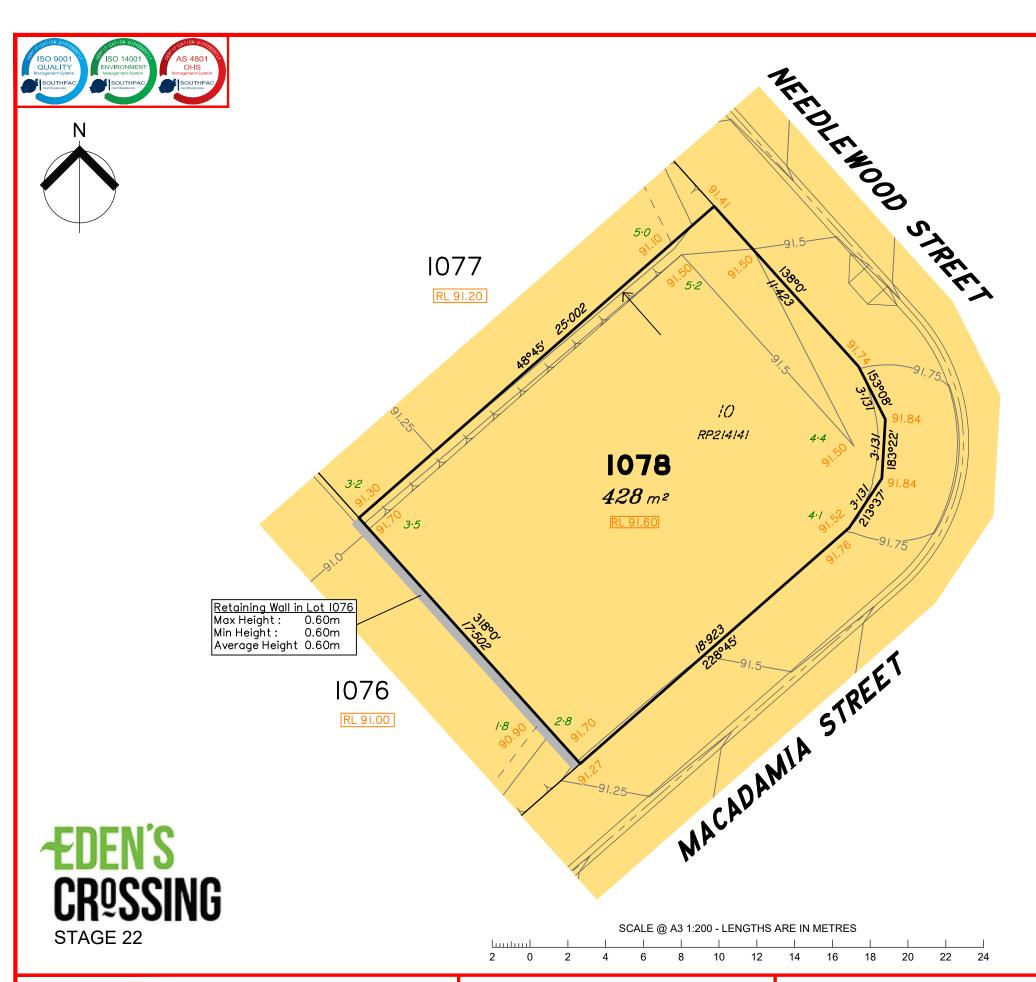
Described as part of Lot 9001 (Restricted) on SP317662 Existing Title Reference: 51250851

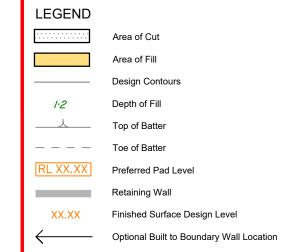
Locality of Redbank Plains (Ipswich City Council)

Level Datum: AHD der. Origin of Levels: PM203515 RL of Origin: 86.32m

Contour Interval: 0.25m

Scale @A3 1: 200





(Not all items in this legend may be relevant to the lot shown hereon)

#### **NOTES**

This plan has been prepared from preliminary survey plan (SP330382) and engineering plans provided on the 21/10/2021 by KN Group Pty Ltd.

Lot 1078 is restricted to the depth of 15.24 metres below the surface, as defined on the plan M3172.

Development approval was granted for this subdivision by the Ipswich City Council on 12.09.2019 (Application No: 7046/2018/CA)

Development approval for operational works for this lot was approved by Ipswich City Council on 11/10/2021 (Application No: 9620/2021/OW)

All fill shall be placed and compacted in a controlled manner so that Level 1 level of responsibility may be achieved and certified as per AS3798-2007.



	No.	by	Date	Chkd	Description
S	Α	TG	25/10/21	CU	Original Issue
enss					
<u></u>					



Saunders Havill Group Pty Ltd ABN 24 144 972 949 Brisbane Springfield Rockhampton head office 9 Thompson St Bowen Hills Q 4006 phone 1300 123 SHG web www.saundershavill.com

🏿 surveying 🎜 town planning 🗗 urban design 🗗 environmental management 🗗 landscape architecture

This Disclosure Plan is prepared for the sole purpose of satisfying the Disclosure requirements of the Land Sales Act and SHOULD NOT be used for any other purpose, particularly As-constructed purposes. This information is compiled from Design plans only, unless otherwise stated, and therefore is subject to final survey and construction of operational works.

# Disclosure Plan for Proposed Lot 1078 (Restricted) on SP330382

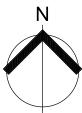
Described as part of Lot 9001 (Restricted) on SP317662 Existing Title Reference: 51250851

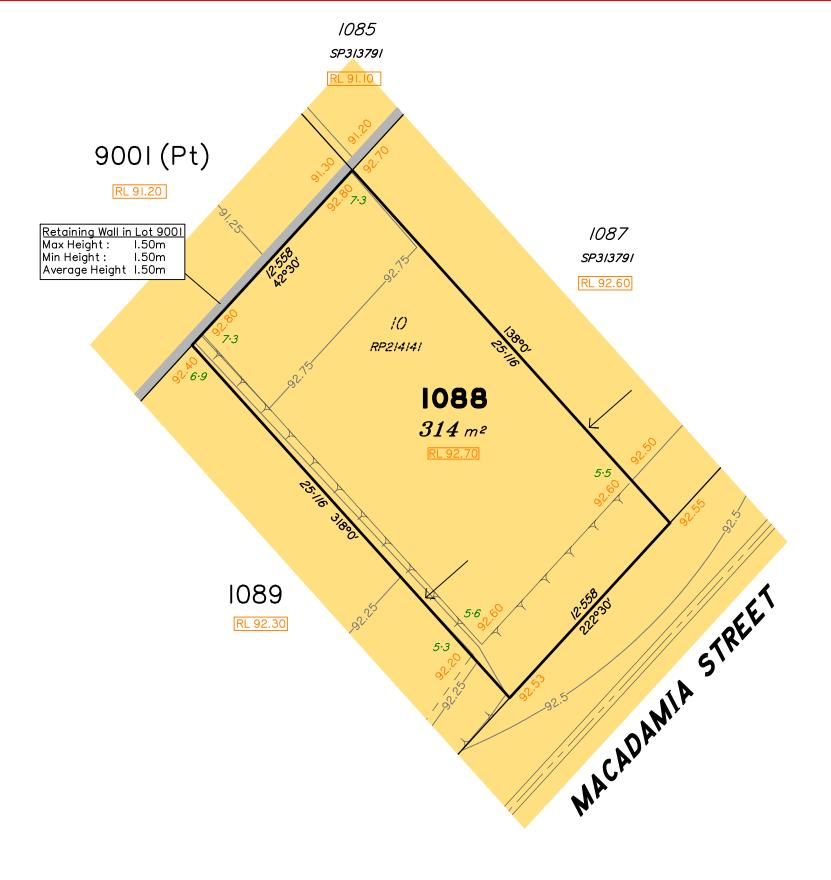
Locality of Redbank Plains (Ipswich City Council)

Level Datum: AHD der. Origin of Levels: PM203515 RL of Origin: 86.32m Contour Interval: 0.25m

Scale @A3 1: 200









Area of Cut

Area of Fill

Design Contours

/-2

Depth of Fill

Top of Batter

Toe of Batter

RL XX.XX

Preferred Pad Level

Retaining Wall

XX.XX

Finished Surface Design Level

(Not all items in this legend may be relevant to the lot shown hereon)

#### **NOTES**

This plan has been prepared from preliminary survey plan (SP330382) and engineering plans provided on the 21/10/2021 by KN Group Pty Ltd.

Optional Built to Boundary Wall Location

Lot 1088 is restricted to the depth of 15.24 metres below the surface, as defined on the plan M3172.

Development approval was granted for this subdivision by the Ipswich City Council on 12.09.2019 (Application No: 7046/2018/CA)

Development approval for operational works for this lot was approved by Ipswich City Council on 11/10/2021 (Application No: 9620/2021/OW)

All fill shall be placed and compacted in a controlled manner so that Level 1 level of responsibility may be achieved and certified as per AS3798-2007.



	No.	by	Date	Chkd	Description
S	Α	TG	25/10/21	CU	Original Issue
enssi					
<u>~</u>					



saunders Saunders I havill head phone I

🏿 surveying 🎜 town planning 🗗 urban design 🗗 environmental management 🗗 landscape architecture

Saunders Havill Group Pty Ltd ABN 24 I44 972 949

Brisbane Springfield Rockhampton
head office 9 Thompson St Bowen Hills Q 4006
phone I300 I23 SHG web www.saundershavill.com

This Disclosure Plan is prepared for the sole purpose of satisfying the Disclosure requirements of the Land Sales Act and SHOULD NOT be used for any other purpose, particularly As-constructed purposes. This information is compiled from Design plans only, unless otherwise stated, and therefore is subject to final survey and construction of operational works.

# Disclosure Plan for Proposed Lot 1088 (Restricted) on SP330382

Described as part of Lot 9001 (Restricted) on SP317662
Existing Title Reference: 51250851

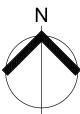
Locality of Redbank Plains (Ipswich City Council)

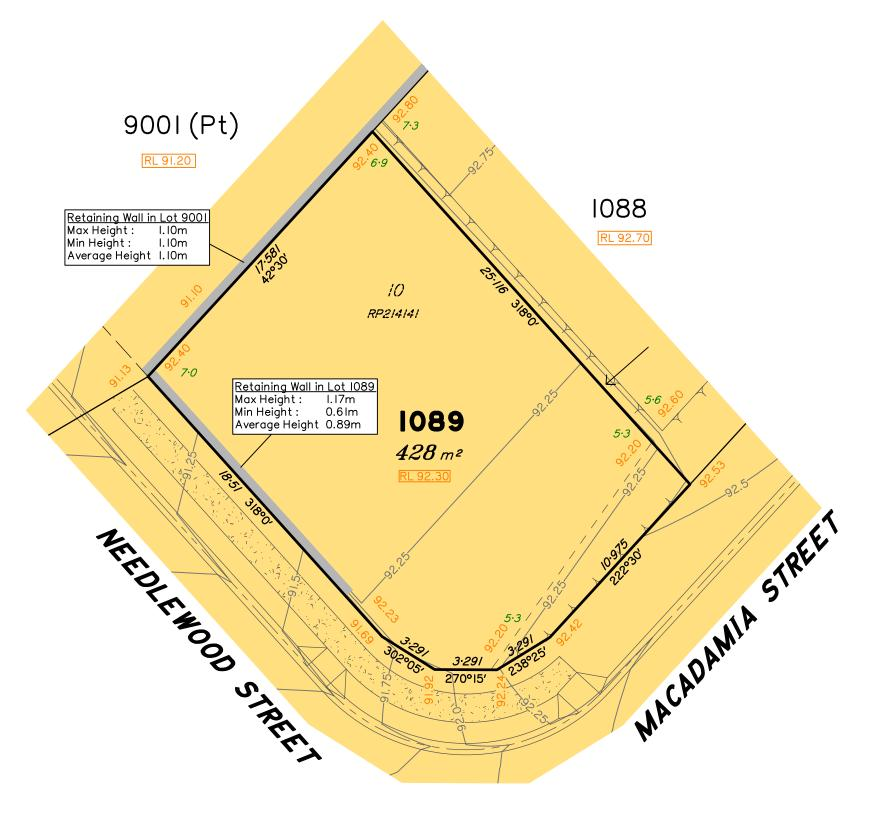
Level Datum: AHD der. Origin of Levels: PM203515 RL of Origin: 86.32m

Contour Interval: 0.25m

Scale @A3 1: 200







#### LEGEND

Area of Cut

Area of Fill

Design Contours

/-2

Depth of Fill

Top of Batter

Toe of Batter

Preferred Pad Level

Retaining Wall

(Not all items in this legend may be relevant to the lot shown hereon)

#### **NOTES**

This plan has been prepared from preliminary survey plan (SP330382) and engineering plans provided on the 21/10/2021 by KN Group Pty Ltd.

Finished Surface Design Level

Optional Built to Boundary Wall Location

Lot 1089 is restricted to the depth of 15.24 metres below the surface, as defined on the plan M3172.

Development approval was granted for this subdivision by the Ipswich City Council on 12.09.2019 (Application No: 7046/2018/CA)

Development approval for operational works for this lot was approved by Ipswich City Council on 11/10/2021 (Application No: 9620/2021/OW)

All fill shall be placed and compacted in a controlled manner so that Level 1 level of responsibility may be achieved and certified as per AS3798-2007.



Issues	No.	by	Date	Chkd	Description
	Α	TG	25/10/21	CU	Original Issue



saunders havill group

Saunders Havill Group Pty Ltd ABN 24 144 972 949
Brisbane Springfield Rockhampton
head office 9 Thompson St Bowen Hills Q 4006
phone I300 I23 SHG web www.saundershavill.com

surveying town planning urban design environmental management landscape architecture

This Disclosure Plan is prepared for the sole purpose of satisfying the Disclosure requirements of the Land Sales Act and SHOULD NOT be used for any other purpose, particularly As-constructed purposes. This information is compiled from Design plans only, unless otherwise stated, and therefore is subject to final survey and construction of operational works.

# Disclosure Plan for Proposed Lot 1089 (Restricted) on SP330382

Described as part of Lot 9001 (Restricted) on SP317662
Existing Title Reference: 51250851

Locality of Redbank Plains (Ipswich City Council)

Level Datum: AHD der.
Origin of Levels: PM203515
RL of Origin: 86.32m
Contour Interval: 0.25m

Scale @A3 1: 200