1097 SP290391 1098 SP290391 98°52′55″ Retaining Wall in Lot 623 Max Height: 0.7m Min Height : 0.7m Average Height: 0.7m 863 (Pt) 623 525 m² 624 RP214141 0.95 RL 74.95 0.25 RL 75.65

LEGEND Area of Fill Area of Cut **Design Contours** Zero Lot Boundary Retaining Wall 38.78 Finished Surface Design Level RL 38.78 Finished Pad Design Level Depth of Fill (Not all items in this legend may be relevant to the lot

NOTES

This plan has been prepared from preliminary survey plan (SP302891) and engineering plans and mark-ups provided on the 08/08/18 & 10/08/18 by Premise Engineering.

Lot 623 is restricted to the depth of 15.24 metres below the surface, as defined on the plan M3172.

Development Approval for reconfiguration of a lot and material change of use (Application 1489/2017/CA) have been approved by Ipswich City Council (25/09/2017).

Development Approval has not been granted for Operational Works for the proposed lot.

All fill shall be placed and compacted in a controlled manner so that Level 1 level of responsibility may be achieved and certified as per AS3798-2007.

No.	by	Date	Description
Α	TBG	08/06/18	Original Issue
В	TBG	24/08/18	Earthworks Update over Stage 11
	Α	A TBG	A TBG 08/06/18



Saunders Havill Group Pty Ltd ABN 24 144 972 949 Brisbane Emerald Rockhampton head office 9 Thompson St Bowen Hills Q 4006 phone 1300 123 SHG web www.saundershavill.com

Scale 1:200 - Lengths are in Metres.

This Disclosure Plan is prepared for the sole purpose of satisfying the Disclosure requirements of the Land Sales Act and SHOULD NOT be used for any other purpose, particularly As-constructed purposes. This information is compiled from Design plans only, unless otherwise stated, and therefore is subject to final survey and construction of operational works.

NECTAR

CIRCUIT

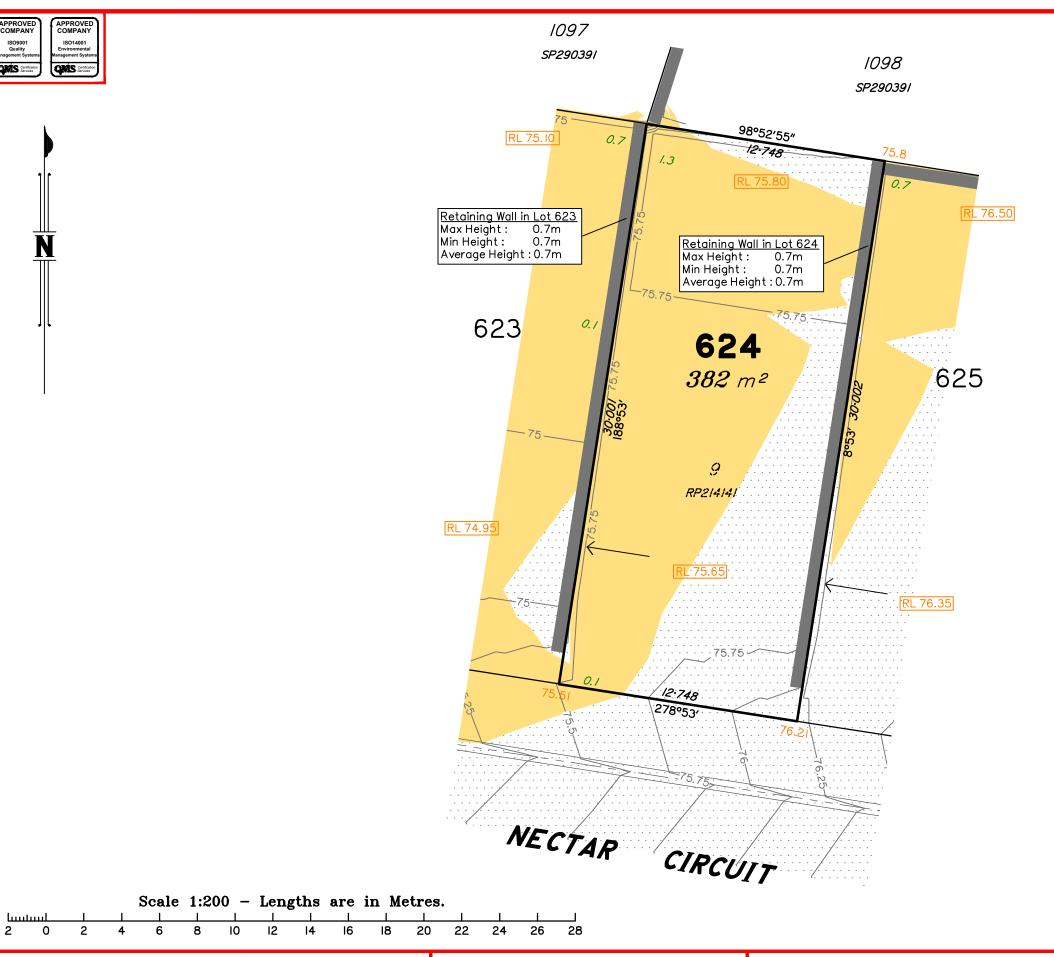
Disclosure Plan for Proposed Lot 623 (Restricted) on SP302891

Described as part of Lot 859 (Restricted) on SP292397 Existing Title Reference: 51146952

Locality of Redbank Plains (Ipswich City Council)

Level Datum: AHD der. Origin of Levels: PM203226 RL of Origin: 75.312 Contour Interval: 0.25m

Scale @A3 1: 200



NOTES

shown hereon)

This plan has been prepared from preliminary survey plan (SP302891) and engineering plans and mark-ups provided on the 08/08/18 & 10/08/18 by Premise Engineering.

Lot 624 is restricted to the depth of 15.24 metres below the surface, as defined on the plan M3172.

Development Approval for reconfiguration of a lot and material change of use (Application 1489/2017/CA) have been approved by Ipswich City Council (25/09/2017).

Development Approval has not been granted for Operational Works for the proposed lot.

All fill shall be placed and compacted in a controlled manner so that Level 1 level of responsibility may be achieved and certified as per AS3798-2007.

	No.	by	Date	Description
senss				Original Issue Earthworks Update over Stage 11



Saunders Havill Group Pty Ltd ABN 24 144 972 949 Brisbane Emerald Rockhampton head office 9 Thompson St Bowen Hills Q 4006 phone 1300 123 SHG web www.saundershavill.com

This Disclosure Plan is prepared for the sole purpose of satisfying the Disclosure requirements of the Land Sales Act and SHOULD NOT be used for any other purpose, particularly As-constructed purposes. This information is compiled from Design plans only, unless otherwise stated, and therefore is subject to final survey and construction of operational works.

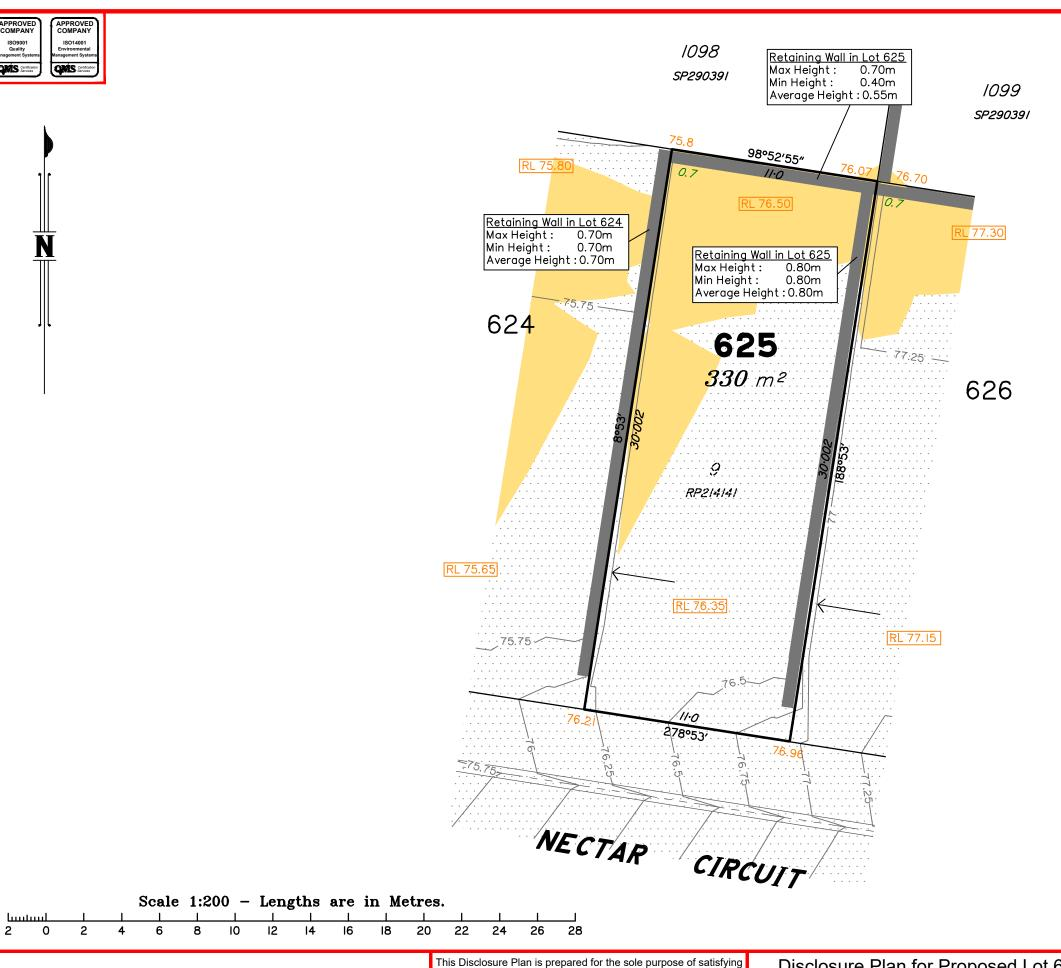
Disclosure Plan for Proposed Lot 624 (Restricted) on SP302891

Described as part of Lot 859 (Restricted) on SP292397 Existing Title Reference: 51146952

Locality of Redbank Plains (Ipswich City Council)

Level Datum: AHD der. Origin of Levels: PM203226 RL of Origin: 75.312 Contour Interval: 0.25m

Scale @A3 1: 200



NOTES

This plan has been prepared from preliminary survey plan (SP302891) and engineering plans and mark-ups provided on the 08/08/18 & 10/08/18 by Premise Engineering.

Lot 625 is restricted to the depth of 15.24 metres below the surface, as defined on the plan M3172.

Development Approval for reconfiguration of a lot and material change of use (Application 1489/2017/CA) have been approved by Ipswich City Council (25/09/2017).

Development Approval has not been granted for Operational Works for the proposed lot.

All fill shall be placed and compacted in a controlled manner so that Level 1 level of responsibility may be achieved and certified as per AS3798-2007.

	No.	by	Date	Description
sanss				Original Issue Earthworks Update over Stage 11
_				



Saunders Havill Group Pty Ltd ABN 24 144 972 949 Brisbane Emerald Rockhampton head office 9 Thompson St Bowen Hills Q 4006 phone 1300 123 SHG web www.saundershavill.com

the Disclosure requirements of the Land Sales Act and SHOULD NOT be used for any other purpose, particularly As-constructed purposes. This information is compiled from Design plans only, unless otherwise stated, and therefore is subject to final survey and construction of operational works.

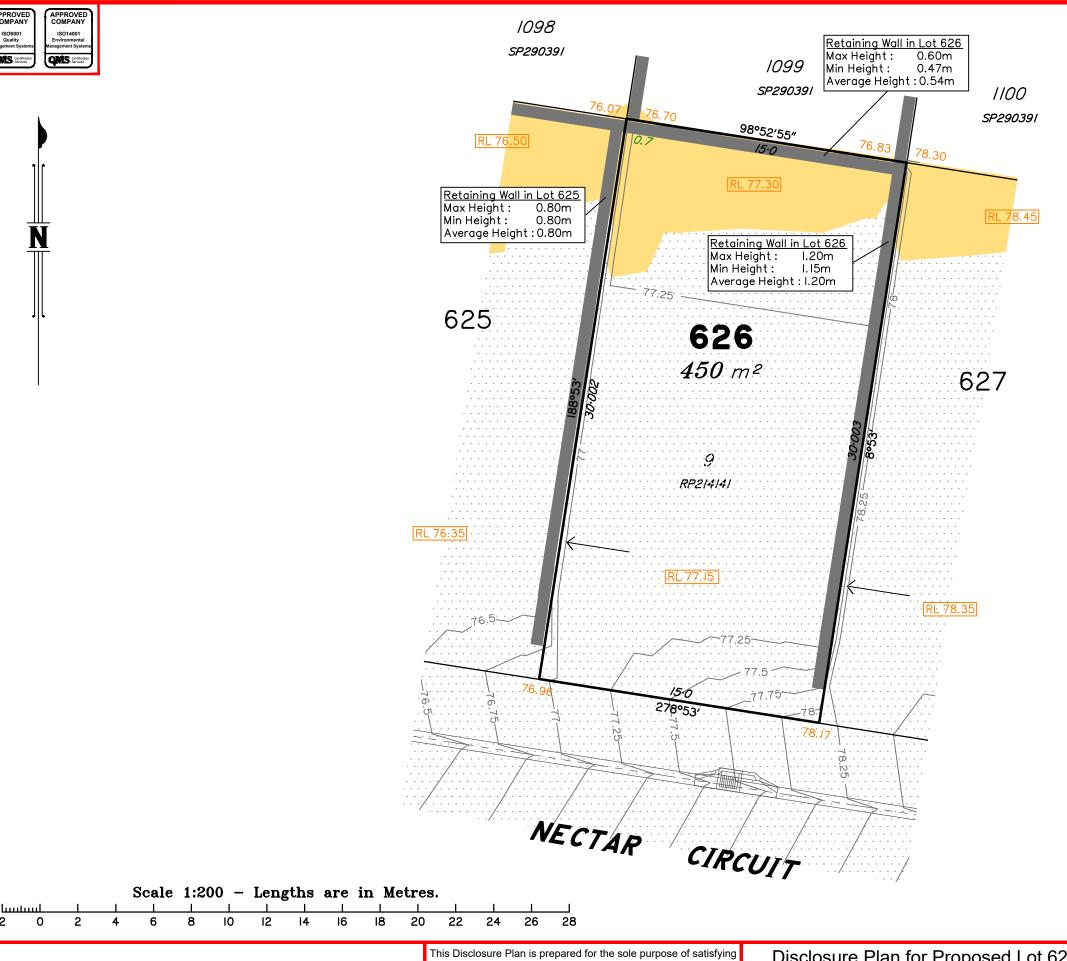
Disclosure Plan for Proposed Lot 625 (Restricted) on SP302891

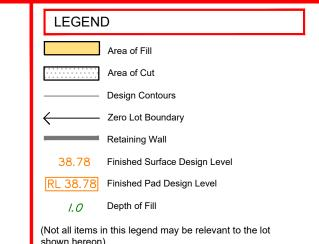
Described as part of Lot 859 (Restricted) on SP292397 Existing Title Reference: 51146952

Locality of Redbank Plains (Ipswich City Council)

Level Datum: AHD der. Origin of Levels: PM203226 RL of Origin: 75.312 Contour Interval: 0.25m

Scale @A3 1: 200





This plan has been prepared from preliminary survey plan (SP302891) and engineering plans and mark-ups provided on the 08/08/18 & 10/08/18 by Premise Engineering.

Lot 626 is restricted to the depth of 15.24 metres below the surface, as defined on the plan M3172.

Development Approval for reconfiguration of a lot and material change of use (Application 1489/2017/CA) have been approved by Ipswich City Council (25/09/2017).

Development Approval has not been granted for Operational Works for the proposed lot.

All fill shall be placed and compacted in a controlled manner so that Level 1 level of responsibility may be achieved and certified as per AS3798-2007.

Γ	No).	by	Date	Description
ď	A				Original Issue
201120	B	+	TBG	24/08/18	Earthworks Update over Stage 11
		-			



Saunders Havill Group Pty Ltd ABN 24 144 972 949 Brisbane Emerald Rockhampton head office 9 Thompson St Bowen Hills Q 4006 phone 1300 123 SHG web www.saundershavill.com

the Disclosure requirements of the Land Sales Act and SHOULD NOT be used for any other purpose, particularly As-constructed purposes. This information is compiled from Design plans only, unless otherwise stated, and therefore is subject to final survey and construction of operational works.

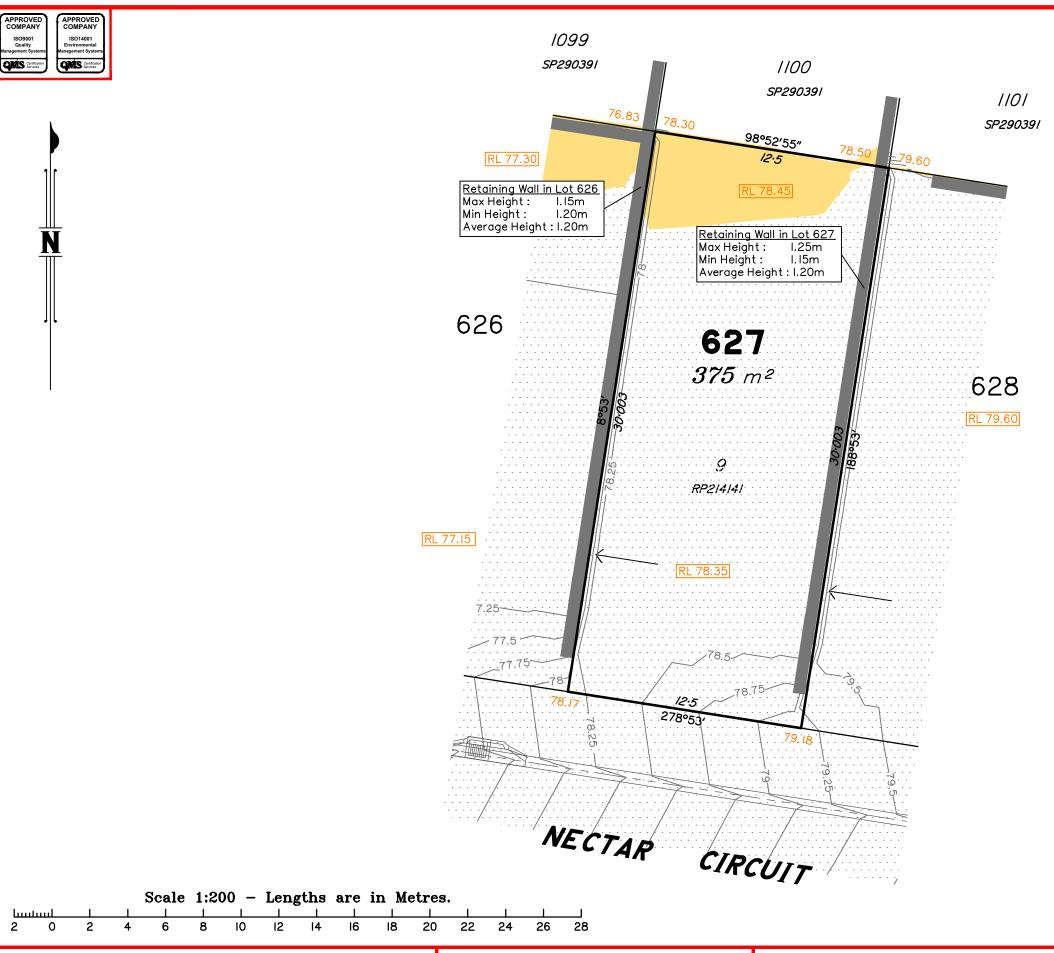
Disclosure Plan for Proposed Lot 626 (Restricted) on SP302891

Described as part of Lot 859 (Restricted) on SP292397 Existing Title Reference: 51146952

Locality of Redbank Plains (Ipswich City Council)

Level Datum: AHD der. Origin of Levels: PM203226 RL of Origin: 75.312 Contour Interval: 0.25m

Scale @A3 1: 200



NOTES

This plan has been prepared from preliminary survey plan (SP302891) and engineering plans and mark-ups provided on the 08/08/18 & 10/08/18 by Premise Engineering.

Lot 627 is restricted to the depth of 15.24 metres below the surface, as defined on the plan M3172.

Development Approval for reconfiguration of a lot and material change of use (Application 1489/2017/CA) have been approved by Ipswich City Council (25/09/2017).

Development Approval has not been granted for Operational Works for the proposed lot.

All fill shall be placed and compacted in a controlled manner so that Level 1 level of responsibility may be achieved and certified as per AS3798-2007.

Parts of Lot 627 are subject to fill less than 0.25m

	No.	by	Date	Description
sans				Original Issue Earthworks Update over Stage 11
lss				-1 3



Saunders Havill Group Pty Ltd ABN 24 144 972 949 Brisbane Emerald Rockhampton head office 9 Thompson St Bowen Hills Q 4006 phone 1300 123 SHG web www.saundershavill.com

This Disclosure Plan is prepared for the sole purpose of satisfying the Disclosure requirements of the Land Sales Act and SHOULD NOT be used for any other purpose, particularly As-constructed purposes. This information is compiled from Design plans only, unless otherwise stated, and therefore is subject to final survey and construction of operational works.

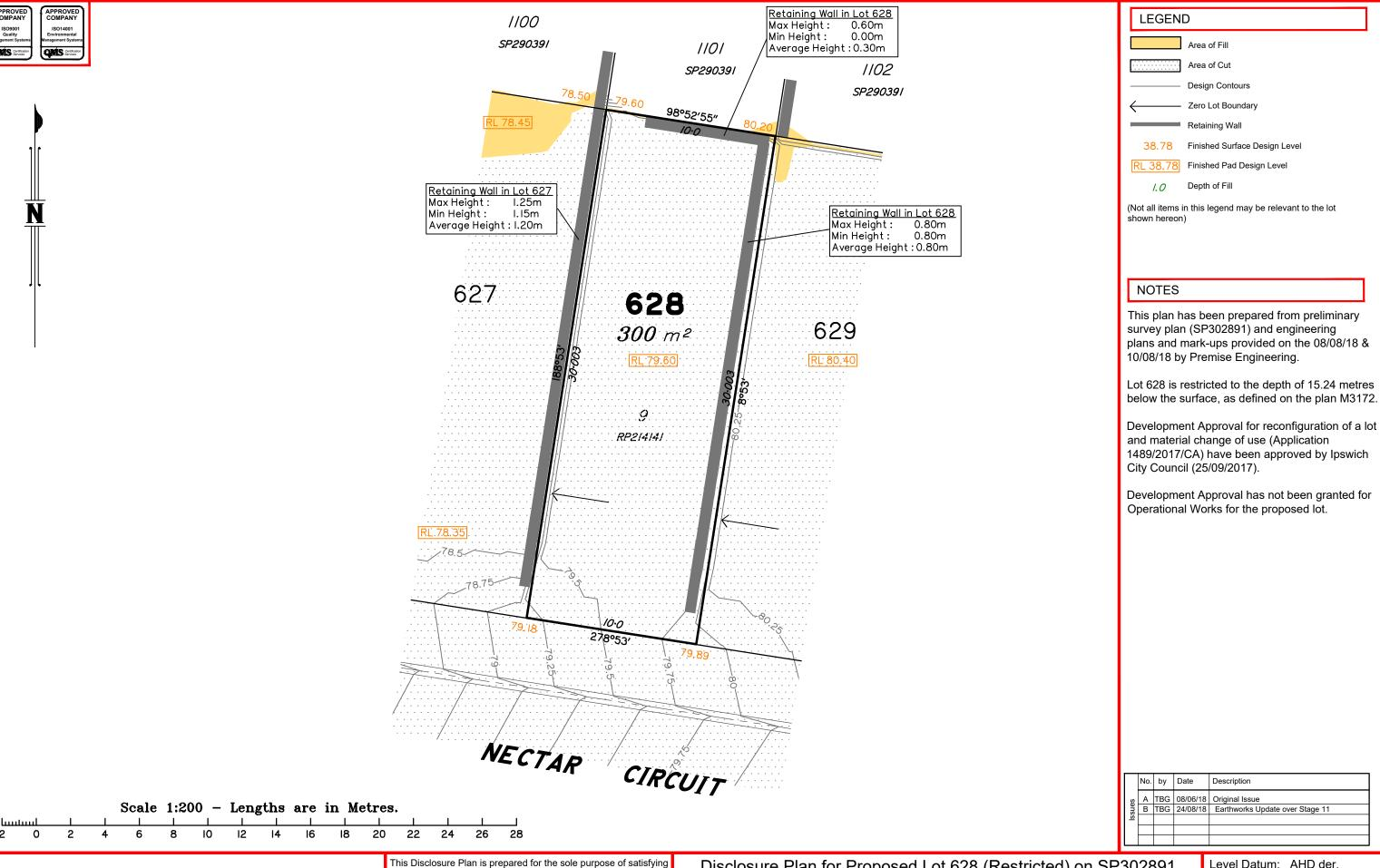
Disclosure Plan for Proposed Lot 627 (Restricted) on SP302891

Described as part of Lot 859 (Restricted) on SP292397 Existing Title Reference: 51146952

Locality of Redbank Plains (Ipswich City Council)

Level Datum: AHD der. Origin of Levels: PM203226 RL of Origin: 75.312 Contour Interval: 0.25m

Scale @A3 1: 200





Saunders Havill Group Pty Ltd ABN 24 144 972 949

Brisbane Emerald Rockhampton head office 9 Thompson St Bowen Hills Q 4006 phone 1300 123 SHG web www.saundershavill.com

the Disclosure requirements of the Land Sales Act and SHOULD NOT be used for any other purpose, particularly As-constructed purposes. This information is compiled from Design plans only, unless otherwise stated, and therefore is subject to final survey and construction of operational works.

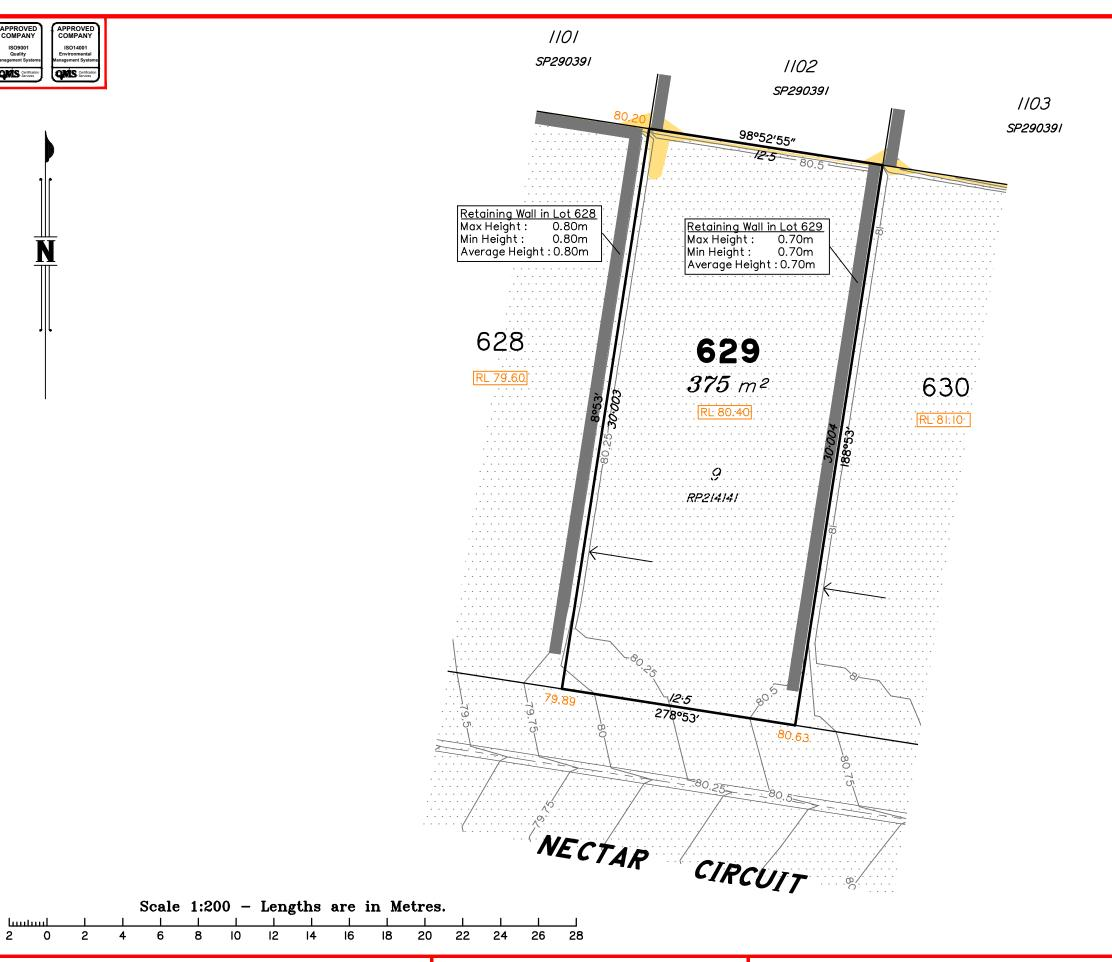
Disclosure Plan for Proposed Lot 628 (Restricted) on SP302891

Described as part of Lot 859 (Restricted) on SP292397 Existing Title Reference: 51146952

Locality of Redbank Plains (Ipswich City Council)

Level Datum: AHD der. Origin of Levels: PM203226 RL of Origin: 75.312 Contour Interval: 0.25m

Scale @A3 1: 200



NOTES

This plan has been prepared from preliminary survey plan (SP302891) and engineering plans and mark-ups provided on the 08/08/18 & 10/08/18 by Premise Engineering.

Lot 629 is restricted to the depth of 15.24 metres below the surface, as defined on the plan M3172.

Development Approval for reconfiguration of a lot and material change of use (Application 1489/2017/CA) have been approved by Ipswich City Council (25/09/2017).

Development Approval has not been granted for Operational Works for the proposed lot.

All fill shall be placed and compacted in a controlled manner so that Level 1 level of responsibility may be achieved and certified as per AS3798-2007.

Parts of Lot 629 are subject to fill less than 0.25m

ı		No.	by	Date	Description
ı	es	Α	TBG	08/06/18	Original Issue
ı	Issue	В	TBG	24/08/18	Earthworks Update over Stage 11
ı	8				
ı					
l					



Saunders Havill Group Pty Ltd ABN 24 144 972 949 Brisbane Emerald Rockhampton head office 9 Thompson St Bowen Hills Q 4006 phone 1300 123 SHG web www.saundershavill.com

This Disclosure Plan is prepared for the sole purpose of satisfying the Disclosure requirements of the Land Sales Act and SHOULD NOT be used for any other purpose, particularly As-constructed purposes. This information is compiled from Design plans only, unless otherwise stated, and therefore is subject to final survey and construction of operational works.

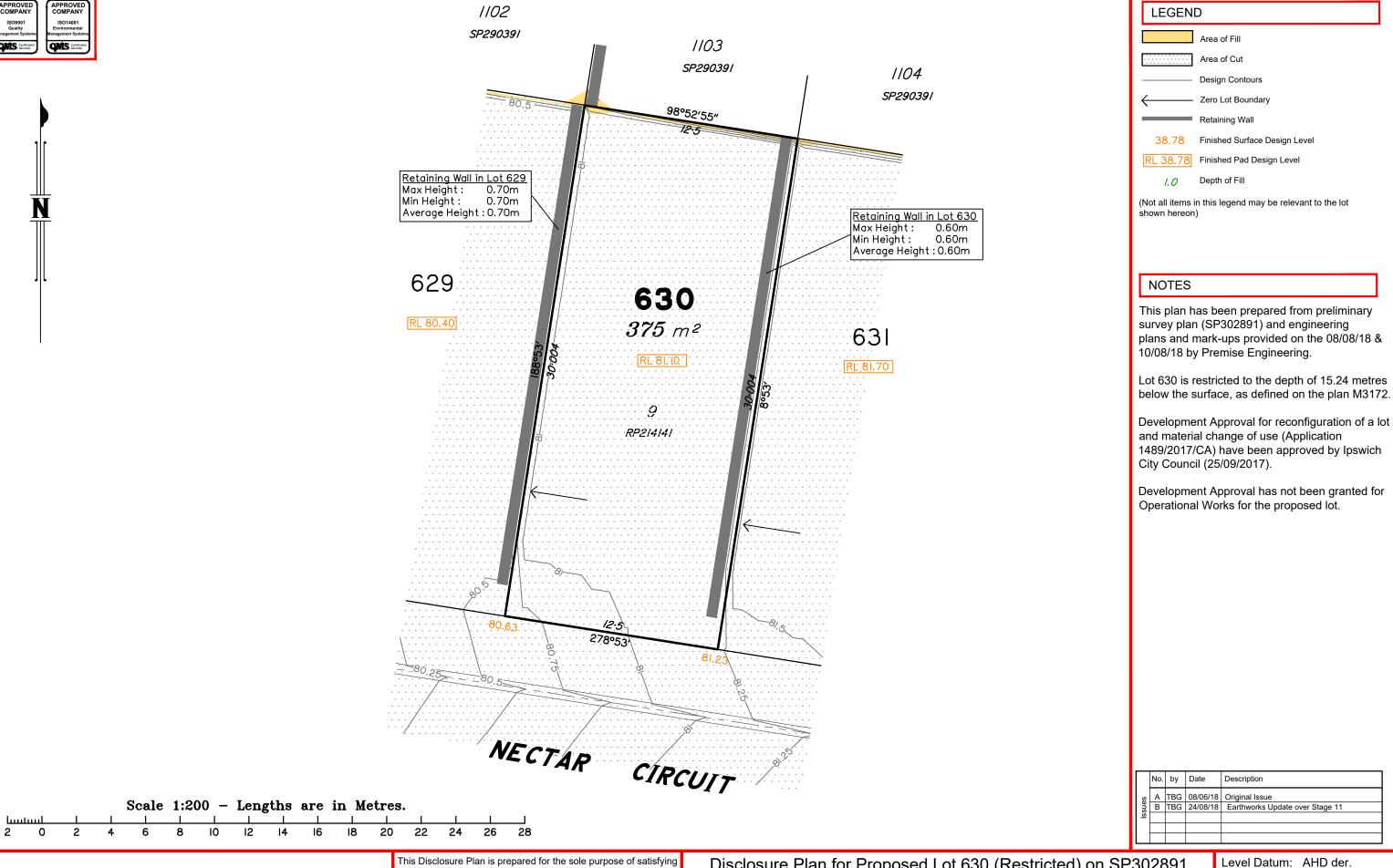
Disclosure Plan for Proposed Lot 629 (Restricted) on SP302891

Described as part of Lot 859 (Restricted) on SP292397 Existing Title Reference: 51146952

Locality of Redbank Plains (Ipswich City Council)

Level Datum: AHD der. Origin of Levels: PM203226 RL of Origin: 75.312 Contour Interval: 0.25m

Scale @A3 1: 200





Saunders Havill Group Pty Ltd ABN 24 144 972 949 Brisbane Emerald Rockhampton head office 9 Thompson St Bowen Hills Q 4006 phone 1300 123 SHG web www.saundershavill.com

■ surveying ■ town planning ■ urban design ■ environmental management ■ landscape architecture

the Disclosure requirements of the Land Sales Act and SHOULD NOT be used for any other purpose, particularly As-constructed purposes. This information is compiled from Design plans only, unless otherwise stated, and therefore is subject to final survey and construction of operational works.

Disclosure Plan for Proposed Lot 630 (Restricted) on SP302891

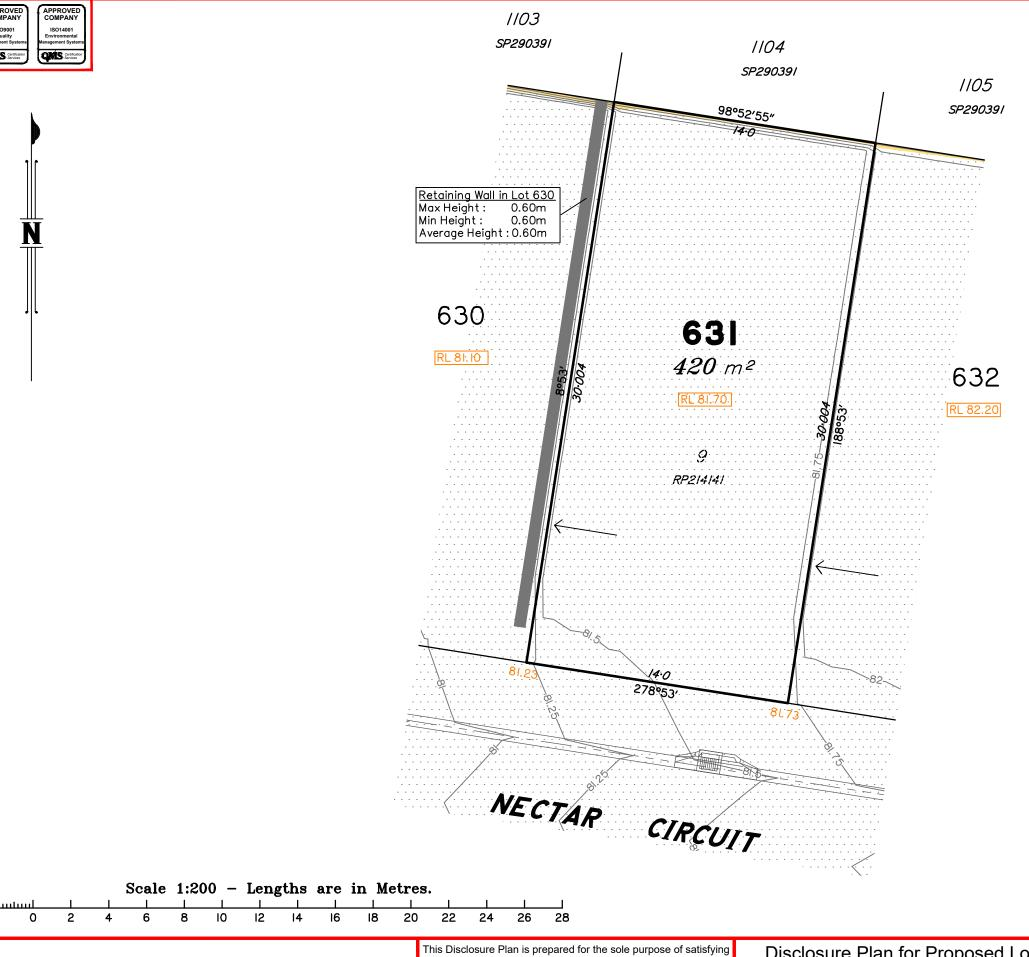
Described as part of Lot 859 (Restricted) on SP292397 Existing Title Reference: 51146952

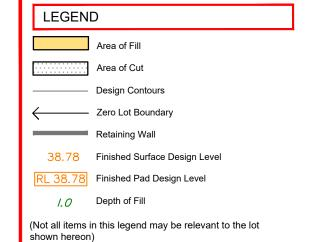
Locality of Redbank Plains (Ipswich City Council)

No.	by	Date	Description
_	TDC	00/00/40	Onininal India

Level Datum: AHD der. Origin of Levels: PM203226 RL of Origin: 75.312 Contour Interval: 0.25m

Scale @A3 1: 200





This plan has been prepared from preliminary survey plan (SP302891) and engineering plans and mark-ups provided on the 08/08/18 & 10/08/18 by Premise Engineering.

Lot 631 is restricted to the depth of 15.24 metres below the surface, as defined on the plan M3172.

Development Approval for reconfiguration of a lot and material change of use (Application 1489/2017/CA) have been approved by Ipswich City Council (25/09/2017).

Development Approval has not been granted for Operational Works for the proposed lot.

	No.	by	Date	Description
ssnes	A B			Original Issue Earthworks Update over Stage 11
<u> </u>				



Saunders Havill Group Pty Ltd ABN 24 144 972 949 Brisbane Emerald Rockhampton

head office 9 Thompson St Bowen Hills Q 4006 phone 1300 123 SHG web www.saundershavill.com ■ surveying ■ town planning ■ urban design ■ environmental management ■ landscape architecture

the Disclosure requirements of the Land Sales Act and SHOULD NOT be used for any other purpose, particularly As-constructed purposes. This information is compiled from Design plans only, unless otherwise stated, and therefore is subject to final survey and construction of operational works.

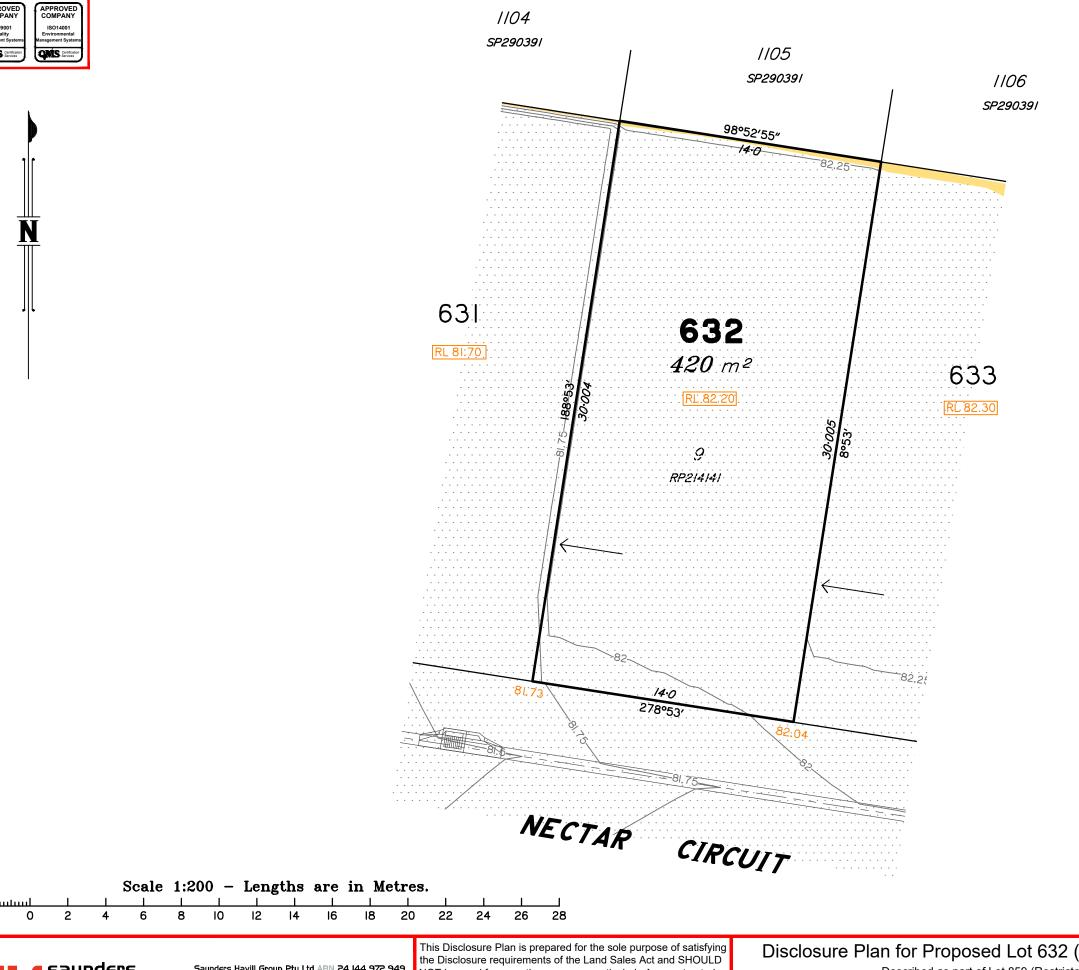
Disclosure Plan for Proposed Lot 631 (Restricted) on SP302891

Described as part of Lot 859 (Restricted) on SP292397 Existing Title Reference: 51146952

Locality of Redbank Plains (Ipswich City Council)

Level Datum: AHD der. Origin of Levels: PM203226 RL of Origin: 75.312 Contour Interval: 0.25m

Scale @A3 1: 200



	Area of Fill
	Area of Cut
	Design Contours
\leftarrow	Zero Lot Boundary
	Retaining Wall
38.78	Finished Surface Design Level
RL 38.78	Finished Pad Design Level
1.0	Depth of Fill
(Not all items i shown hereon	n this legend may be relevant to the lot)

LEGEND

This plan has been prepared from preliminary survey plan (SP302891) and engineering plans and mark-ups provided on the 08/08/18 & 10/08/18 by Premise Engineering.

Lot 632 is restricted to the depth of 15.24 metres below the surface, as defined on the plan M3172.

Development Approval for reconfiguration of a lot and material change of use (Application 1489/2017/CA) have been approved by Ipswich City Council (25/09/2017).

Development Approval has not been granted for Operational Works for the proposed lot.

	No.	by	Date	Description
es				Original Issue
Issues	В	TBG	24/08/18	Earthworks Update over Stage 11



Saunders Havill Group Pty Ltd ABN 24 144 972 949 Brisbane Emerald Rockhampton head office 9 Thompson St Bowen Hills Q 4006 phone 1300 123 SHG web www.saundershavill.com NOT be used for any other purpose, particularly As-constructed purposes. This information is compiled from Design plans only, unless otherwise stated, and therefore is subject to final survey and construction of operational works.

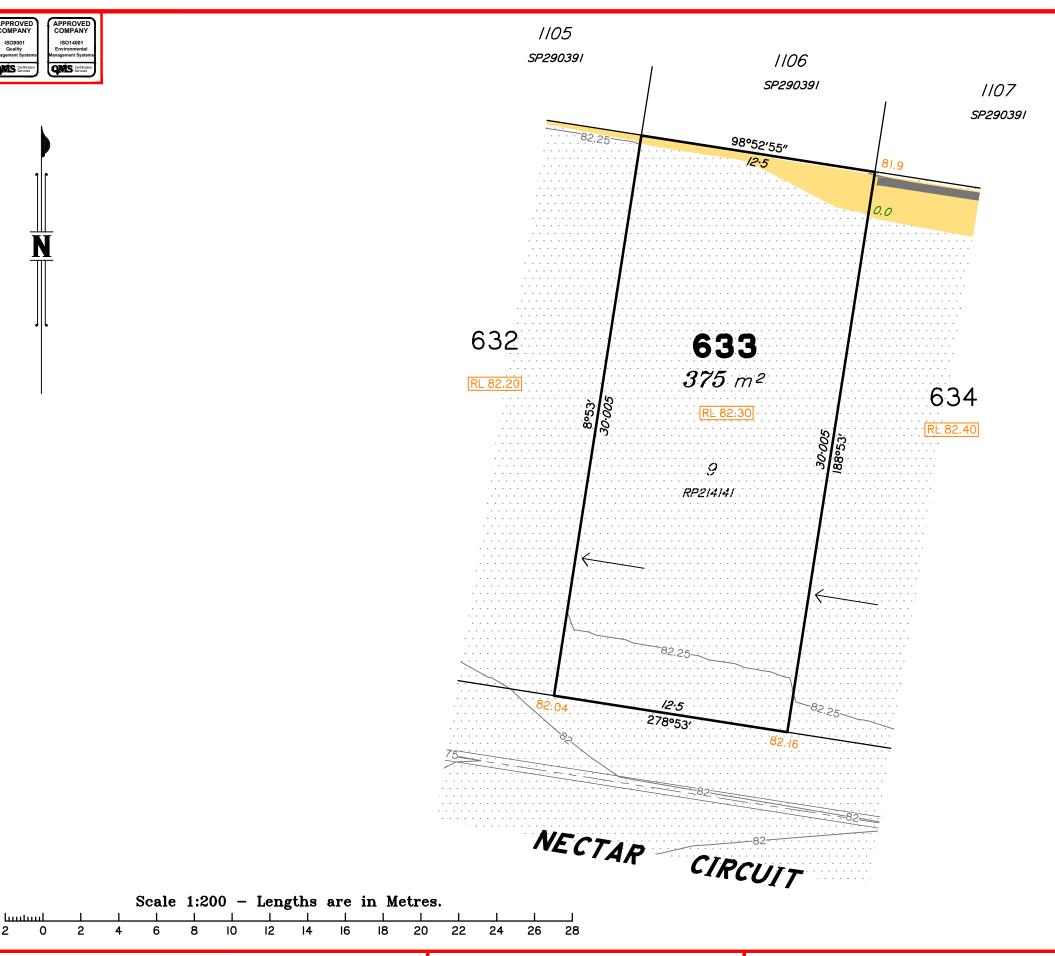
Disclosure Plan for Proposed Lot 632 (Restricted) on SP302891

Described as part of Lot 859 (Restricted) on SP292397 Existing Title Reference: 51146952

Locality of Redbank Plains (Ipswich City Council)

Level Datum: AHD der. Origin of Levels: PM203226 RL of Origin: 75.312 Contour Interval: 0.25m

Scale @A3 1: 200



NOTES

This plan has been prepared from preliminary survey plan (SP302891) and engineering plans and mark-ups provided on the 08/08/18 & 10/08/18 by Premise Engineering.

Lot 633 is restricted to the depth of 15.24 metres below the surface, as defined on the plan M3172.

Development Approval for reconfiguration of a lot and material change of use (Application 1489/2017/CA) have been approved by Ipswich City Council (25/09/2017).

Development Approval has not been granted for Operational Works for the proposed lot.

All fill shall be placed and compacted in a controlled manner so that Level 1 level of responsibility may be achieved and certified as per AS3798-2007.

Parts of Lot 633 are subject to fill less than 0.25m

je 11



Saunders Havill Group Pty Ltd ABN 24 144 972 949 Brisbane Emerald Rockhampton head office 9 Thompson St Bowen Hills Q 4006 phone 1300 123 SHG web www.saundershavill.com

This Disclosure Plan is prepared for the sole purpose of satisfying the Disclosure requirements of the Land Sales Act and SHOULD NOT be used for any other purpose, particularly As-constructed purposes. This information is compiled from Design plans only, unless otherwise stated, and therefore is subject to final survey and construction of operational works.

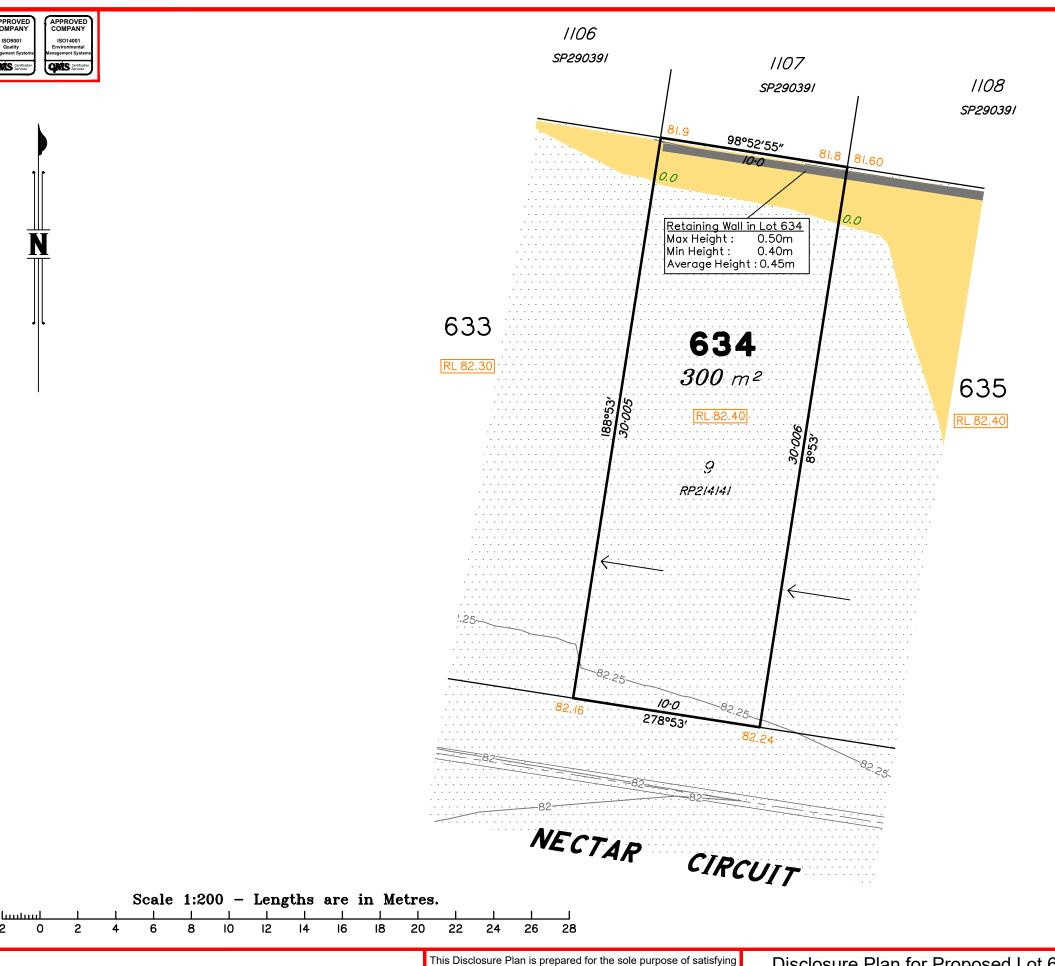
Disclosure Plan for Proposed Lot 633 (Restricted) on SP302891

Described as part of Lot 859 (Restricted) on SP292397 Existing Title Reference: 51146952

Locality of Redbank Plains (Ipswich City Council)

Level Datum: AHD der. Origin of Levels: PM203226 RL of Origin: 75.312 Contour Interval: 0.25m

Scale @A3 1: 200



NOTES

shown hereon)

This plan has been prepared from preliminary survey plan (SP302891) and engineering plans and mark-ups provided on the 08/08/18 & 10/08/18 by Premise Engineering.

Lot 634 is restricted to the depth of 15.24 metres below the surface, as defined on the plan M3172.

Development Approval for reconfiguration of a lot and material change of use (Application 1489/2017/CA) have been approved by Ipswich City Council (25/09/2017).

Development Approval has not been granted for Operational Works for the proposed lot.

All fill shall be placed and compacted in a controlled manner so that Level 1 level of responsibility may be achieved and certified as per AS3798-2007.

Parts of Lot 634 are subject to fill less than 0.25m

	No.	by	Date	Description
sans				Original Issue Earthworks Update over Stage 11
lss				-1



Saunders Havill Group Pty Ltd ABN 24 144 972 949 Brisbane Emerald Rockhampton head office 9 Thompson St Bowen Hills Q 4006 phone 1300 123 SHG web www.saundershavill.com

the Disclosure requirements of the Land Sales Act and SHOULD NOT be used for any other purpose, particularly As-constructed purposes. This information is compiled from Design plans only, unless otherwise stated, and therefore is subject to final survey and construction of operational works.

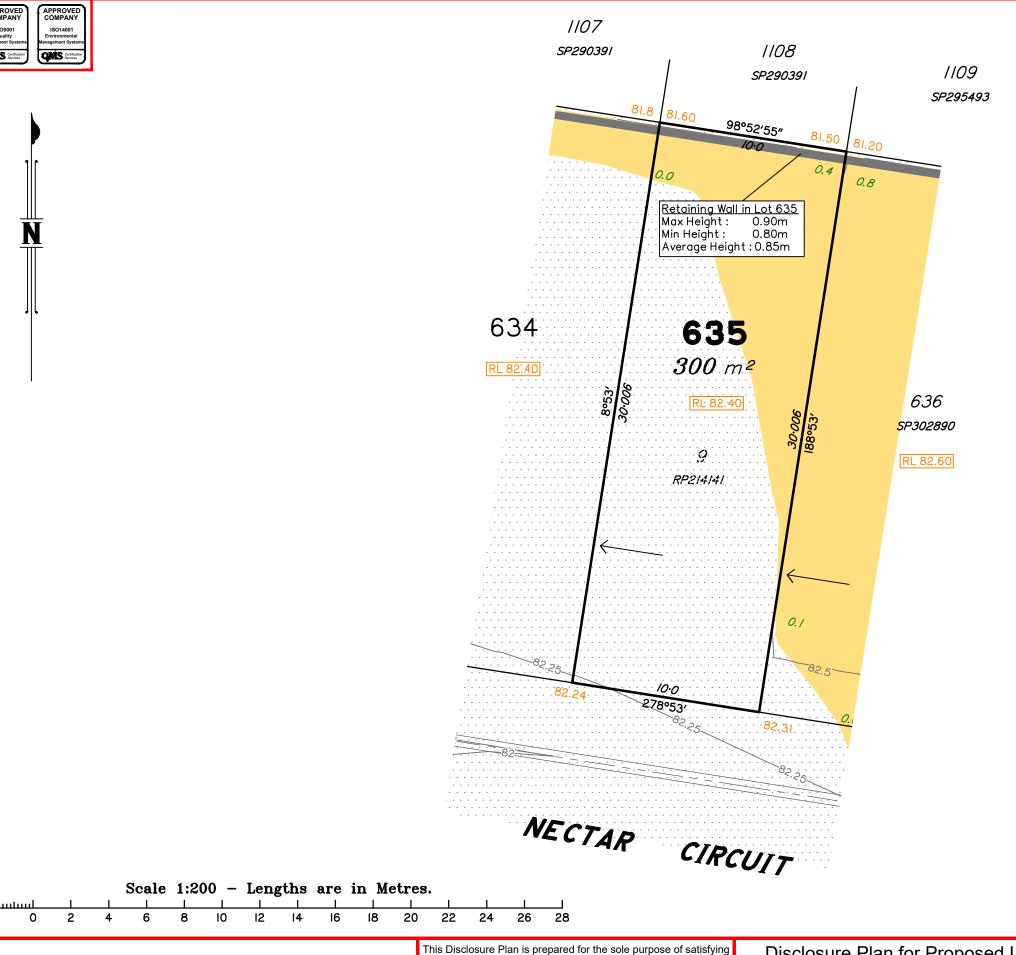
Disclosure Plan for Proposed Lot 634 (Restricted) on SP302891

Described as part of Lot 859 (Restricted) on SP292397 Existing Title Reference: 51146952

Locality of Redbank Plains (Ipswich City Council)

Level Datum: AHD der. Origin of Levels: PM203226 RL of Origin: 75.312 Contour Interval: 0.25m

Scale @A3 1: 200



NOTES

shown hereon)

This plan has been prepared from preliminary survey plan (SP302891) and engineering plans and mark-ups provided on the 08/08/18 & 10/08/18 by Premise Engineering.

Lot 635 is restricted to the depth of 15.24 metres below the surface, as defined on the plan M3172.

Development Approval for reconfiguration of a lot and material change of use (Application 1489/2017/CA) have been approved by Ipswich City Council (25/09/2017).

Development Approval has not been granted for Operational Works for the proposed lot.

All fill shall be placed and compacted in a controlled manner so that Level 1 level of responsibility may be achieved and certified as per AS3798-2007.

	No.	by	Date	Description
sans				Original Issue Earthworks Update over Stage 11
8				



Saunders Havill Group Pty Ltd ABN 24 144 972 949 Brisbane Emerald Rockhampton head office 9 Thompson St Bowen Hills Q 4006 phone 1300 123 SHG web www.saundershavill.com

the Disclosure requirements of the Land Sales Act and SHOULD NOT be used for any other purpose, particularly As-constructed purposes. This information is compiled from Design plans only, unless otherwise stated, and therefore is subject to final survey and construction of operational works.

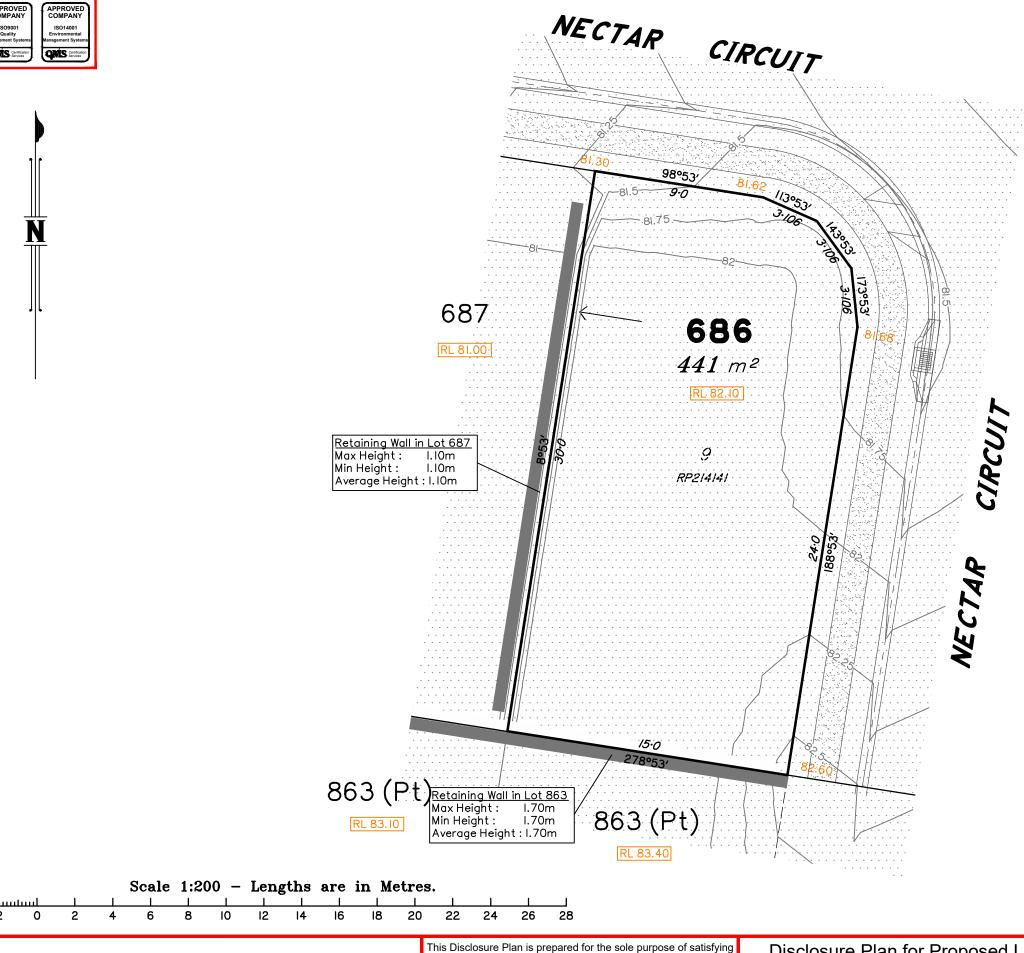
Disclosure Plan for Proposed Lot 635 (Restricted) on SP302891

Described as part of Lot 859 (Restricted) on SP292397 Existing Title Reference: 51146952

Locality of Redbank Plains (Ipswich City Council)

Level Datum: AHD der. Origin of Levels: PM203226 RL of Origin: 75.312 Contour Interval: 0.25m

Scale @A3 1: 200



NOTES

This plan has been prepared from preliminary survey plan (SP302891) and engineering plans and mark-ups provided on the 08/08/18 & 10/08/18 by Premise Engineering.

Lot 686 is restricted to the depth of 15.24 metres below the surface, as defined on the plan M3172.

Development Approval for reconfiguration of a lot and material change of use (Application 1489/2017/CA) have been approved by Ipswich City Council (25/09/2017).

Development Approval has not been granted for Operational Works for the proposed lot.

	No.	by	Date	Description
ျှ	Α	TBG	08/06/18	Original Issue
senss	В	TBG	24/08/18	Earthworks Update over Stage 11
8				



Saunders Havill Group Pty Ltd ABN 24 144 972 949 Brisbane Emerald Rockhampton head office 9 Thompson St Bowen Hills Q 4006 phone 1300 123 SHG web www.saundershavill.com

the Disclosure requirements of the Land Sales Act and SHOULD NOT be used for any other purpose, particularly As-constructed purposes. This information is compiled from Design plans only, unless otherwise stated, and therefore is subject to final survey and construction of operational works.

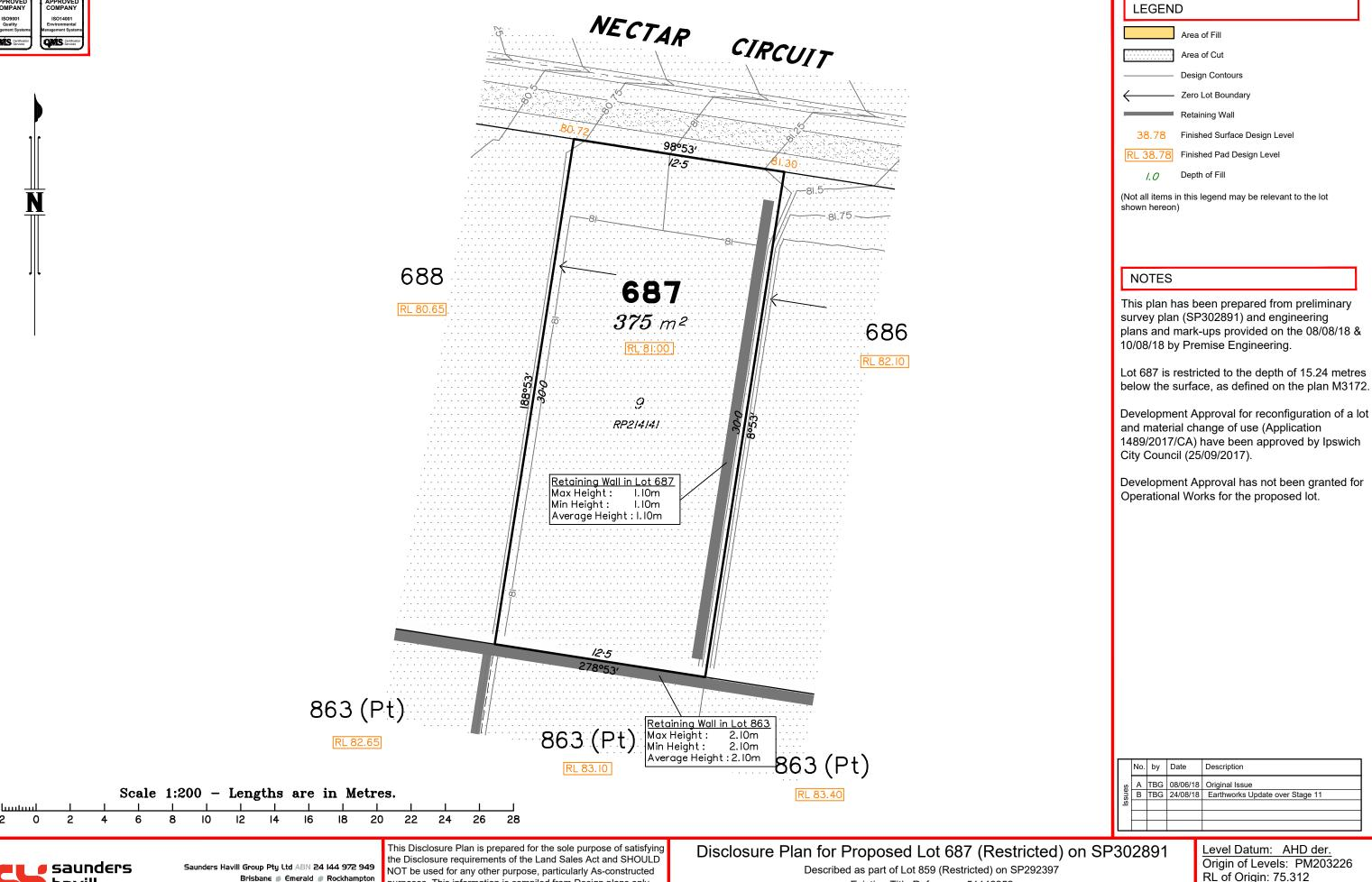
Disclosure Plan for Proposed Lot 686 (Restricted) on SP302891

Described as part of Lot 859 (Restricted) on SP292397 Existing Title Reference: 51146952

Locality of Redbank Plains (Ipswich City Council)

Level Datum: AHD der. Origin of Levels: PM203226 RL of Origin: 75.312 Contour Interval: 0.25m

Scale @A3 1: 200



havill group

head office 9 Thompson St Bowen Hills Q 4006 phone 1300 123 SHG web www.saundershavill.com

🏿 surveying 🎜 town planning 🗗 urban design 🗗 environmental management 🗗 landscape architecture

purposes. This information is compiled from Design plans only, unless otherwise stated, and therefore is subject to final survey and construction of operational works.

Existing Title Reference: 51146952

Locality of Redbank Plains (Ipswich City Council)

No. by Date Description

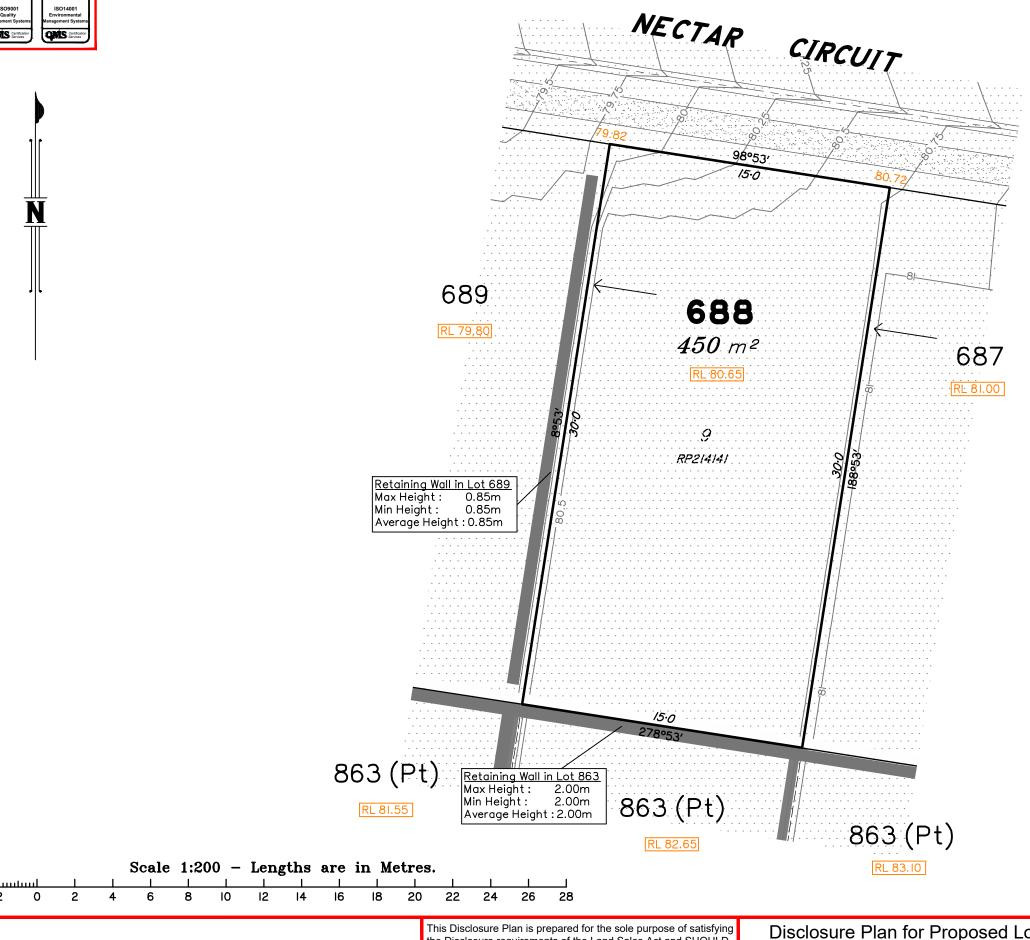
Area of Fill Area of Cut **Design Contours**

Retaining Wall

Depth of Fill

Level Datum: AHD der. Origin of Levels: PM203226 RL of Origin: 75.312 Contour Interval: 0.25m

Scale @A3 1: 200



LEGEND Area of Fill Area of Cut **Design Contours** Zero Lot Boundary Retaining Wall 38.78 Finished Surface Design Level RL 38.78 Finished Pad Design Level Depth of Fill

(Not all items in this legend may be relevant to the lot

NOTES

shown hereon)

This plan has been prepared from preliminary survey plan (SP302891) and engineering plans and mark-ups provided on the 08/08/18 & 10/08/18 by Premise Engineering.

Lot 688 is restricted to the depth of 15.24 metres below the surface, as defined on the plan M3172.

Development Approval for reconfiguration of a lot and material change of use (Application 1489/2017/CA) have been approved by Ipswich City Council (25/09/2017).

Development Approval has not been granted for Operational Works for the proposed lot.

ı	senss	No.	by	Date	Description
ı	ser				Original Issue Earthworks Update over Stage 11
ı	Issi		IDG	24/00/10	Lattiworks opuate over Stage 11
ı					



Saunders Havill Group Pty Ltd ABN 24 144 972 949 Brisbane Emerald Rockhampton head office 9 Thompson St Bowen Hills Q 4006 phone 1300 123 SHG web www.saundershavill.com

the Disclosure requirements of the Land Sales Act and SHOULD NOT be used for any other purpose, particularly As-constructed purposes. This information is compiled from Design plans only, unless otherwise stated, and therefore is subject to final survey and construction of operational works.

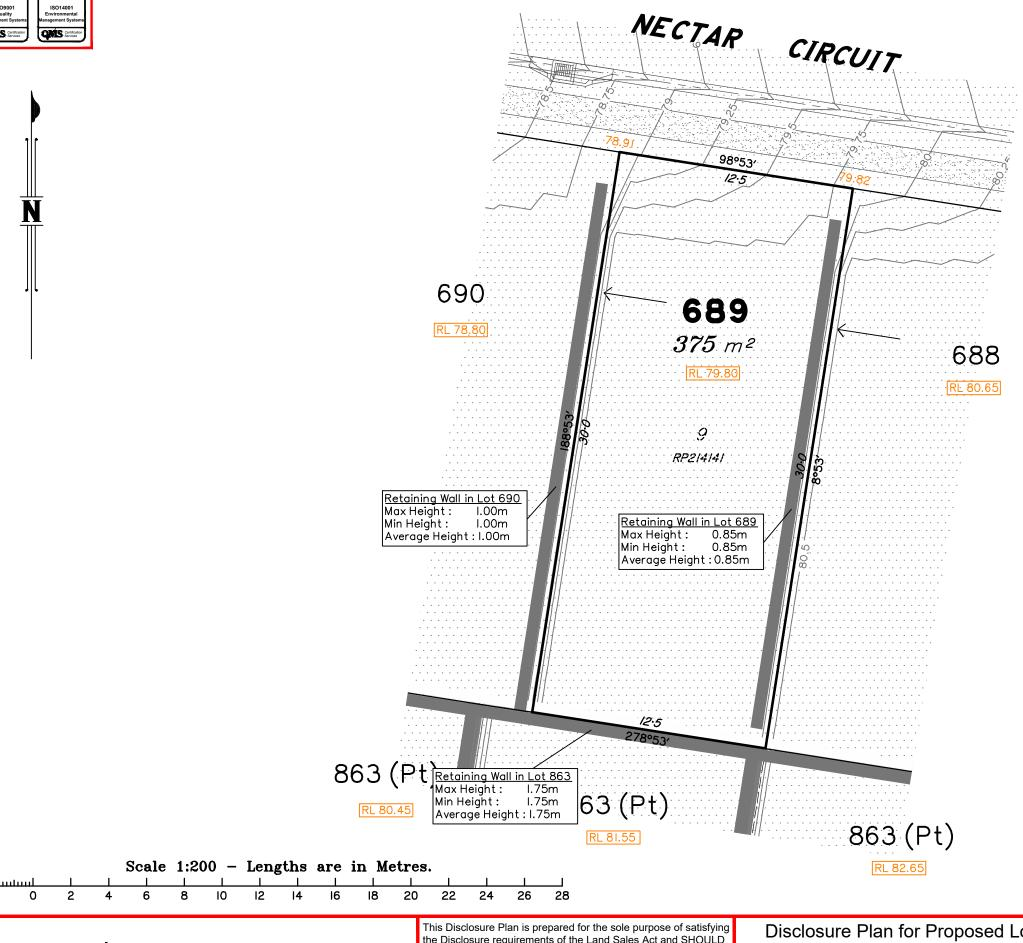
Disclosure Plan for Proposed Lot 688 (Restricted) on SP302891


Described as part of Lot 859 (Restricted) on SP292397 Existing Title Reference: 51146952

Locality of Redbank Plains (Ipswich City Council)

Level Datum: AHD der. Origin of Levels: PM203226 RL of Origin: 75.312 Contour Interval: 0.25m

Scale @A3 1: 200





This plan has been prepared from preliminary survey plan (SP302891) and engineering plans and mark-ups provided on the 08/08/18 & 10/08/18 by Premise Engineering.

Lot 689 is restricted to the depth of 15.24 metres below the surface, as defined on the plan M3172.

Development Approval for reconfiguration of a lot and material change of use (Application 1489/2017/CA) have been approved by Ipswich City Council (25/09/2017).

Development Approval has not been granted for Operational Works for the proposed lot.

ı	s	No.	by	Date	Description
١	sans				Original Issue Earthworks Update over Stage 11
ı	Issi		150	24/00/10	Lantimonic opadio ovoi otago 11
ı					



Saunders Havill Group Pty Ltd ABN 24 144 972 949
Brisbane © Emerald © Rockhampton
head office 9 Thompson St Bowen Hills Q 4006
phone I300 I23 SHG web www.saundershavill.com

🏿 surveying 🎜 town planning 🗗 urban design 🗗 environmental management 🗗 landscape architecture

the Disclosure requirements of the Land Sales Act and SHOULD NOT be used for any other purpose, particularly As-constructed purposes. This information is compiled from Design plans only, unless otherwise stated, and therefore is subject to final survey and construction of operational works.

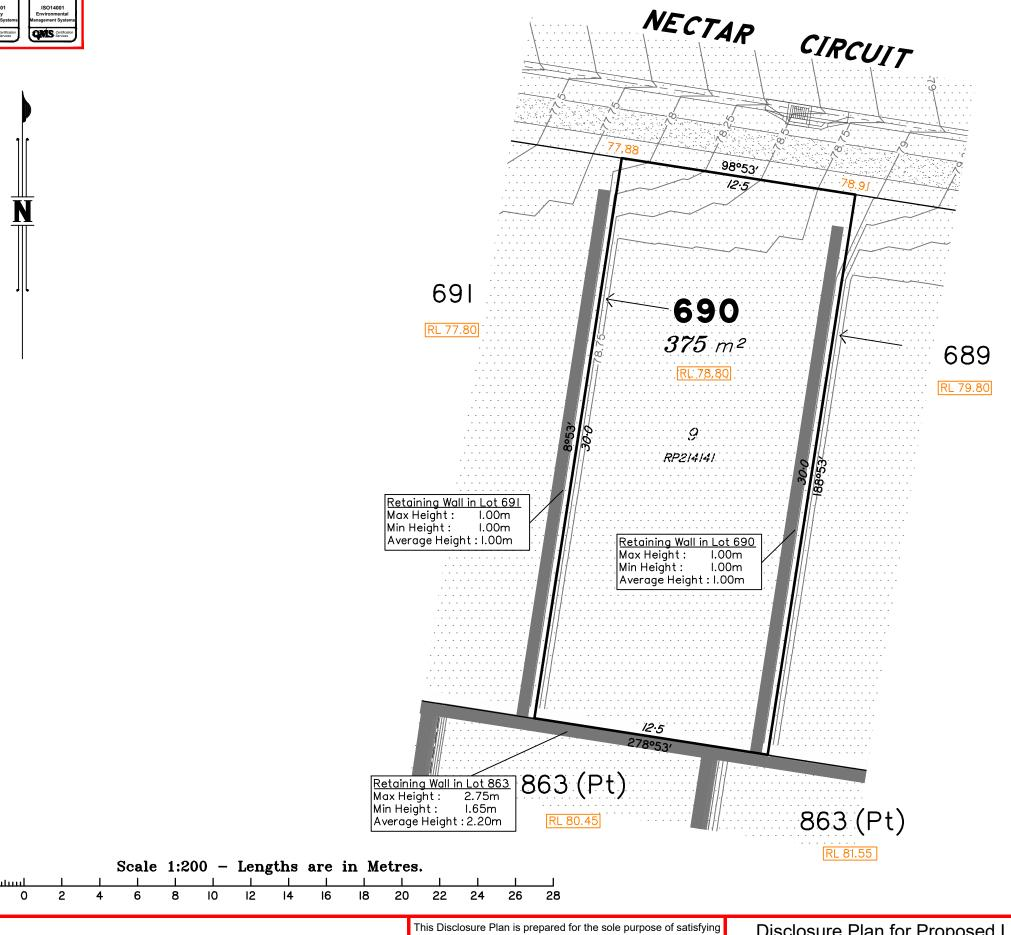
Disclosure Plan for Proposed Lot 689 (Restricted) on SP302891

Described as part of Lot 859 (Restricted) on SP292397 Existing Title Reference: 51146952

Locality of Redbank Plains (Ipswich City Council)

Level Datum: AHD der.
Origin of Levels: PM203226
RL of Origin: 75.312
Contour Interval: 0.25m

Scale @A3 1: 200



NOTES

This plan has been prepared from preliminary survey plan (SP302891) and engineering plans and mark-ups provided on the 08/08/18 & 10/08/18 by Premise Engineering.

Lot 690 is restricted to the depth of 15.24 metres below the surface, as defined on the plan M3172.

Development Approval for reconfiguration of a lot and material change of use (Application 1489/2017/CA) have been approved by Ipswich City Council (25/09/2017).

Development Approval has not been granted for Operational Works for the proposed lot.

	No.	by	Date	Description
Se				<u> </u>
sue	В	TBG	24/08/18	Earthworks Update over Stage 11
<u>s</u>				
	lssues	l 🖵	A TRC	A TBC 09/06/19



Saunders Havill Group Pty Ltd ABN 24 144 972 949 Brisbane Emerald Rockhampton head office 9 Thompson St Bowen Hills Q 4006 phone 1300 123 SHG web www.saundershavill.com

the Disclosure requirements of the Land Sales Act and SHOULD NOT be used for any other purpose, particularly As-constructed purposes. This information is compiled from Design plans only, unless otherwise stated, and therefore is subject to final survey and construction of operational works.

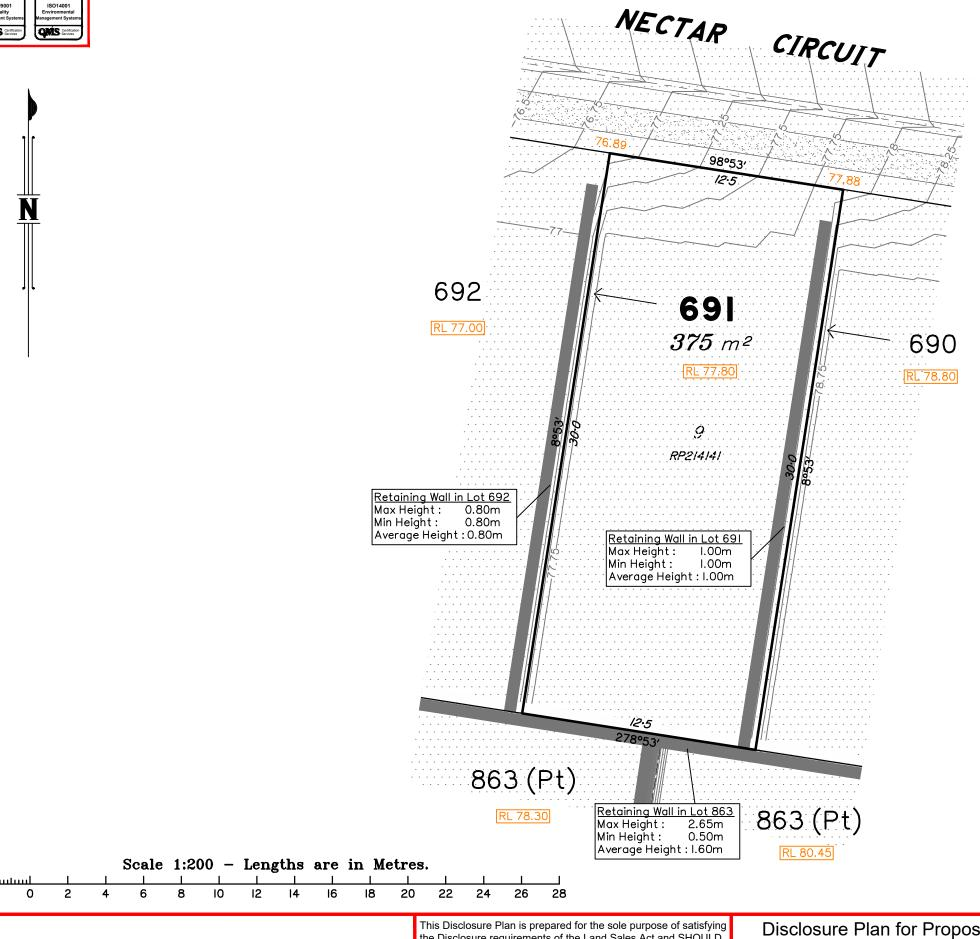
Disclosure Plan for Proposed Lot 690 (Restricted) on SP302891

Described as part of Lot 859 (Restricted) on SP292397 Existing Title Reference: 51146952

Locality of Redbank Plains (Ipswich City Council)

Level Datum: AHD der. Origin of Levels: PM203226 RL of Origin: 75.312 Contour Interval: 0.25m

Scale @A3 1: 200



NOTES

LEGEND

This plan has been prepared from preliminary survey plan (SP302891) and engineering plans and mark-ups provided on the 08/08/18 & 10/08/18 by Premise Engineering.

Lot 691 is restricted to the depth of 15.24 metres below the surface, as defined on the plan M3172.

Development Approval for reconfiguration of a lot and material change of use (Application 1489/2017/CA) have been approved by Ipswich City Council (25/09/2017).

Development Approval has not been granted for Operational Works for the proposed lot.

ı	es	No.	by	Date	Description
ı	senss				Original Issue Earthworks Update over Stage 11
	lss			2 17 007 10	Zaramente opaate ever etage 11
ı					



Saunders Havill Group Pty Ltd ABN 24 144 972 949

Brisbane Emerald Rockhampton head office 9 Thompson St Bowen Hills Q 4006 phone 1300 123 SHG web www.saundershavill.com 🏿 surveying 🎜 town planning 🗗 urban design 🗗 environmental management 🗗 landscape architecture

the Disclosure requirements of the Land Sales Act and SHOULD NOT be used for any other purpose, particularly As-constructed purposes. This information is compiled from Design plans only, unless otherwise stated, and therefore is subject to final survey and construction of operational works.

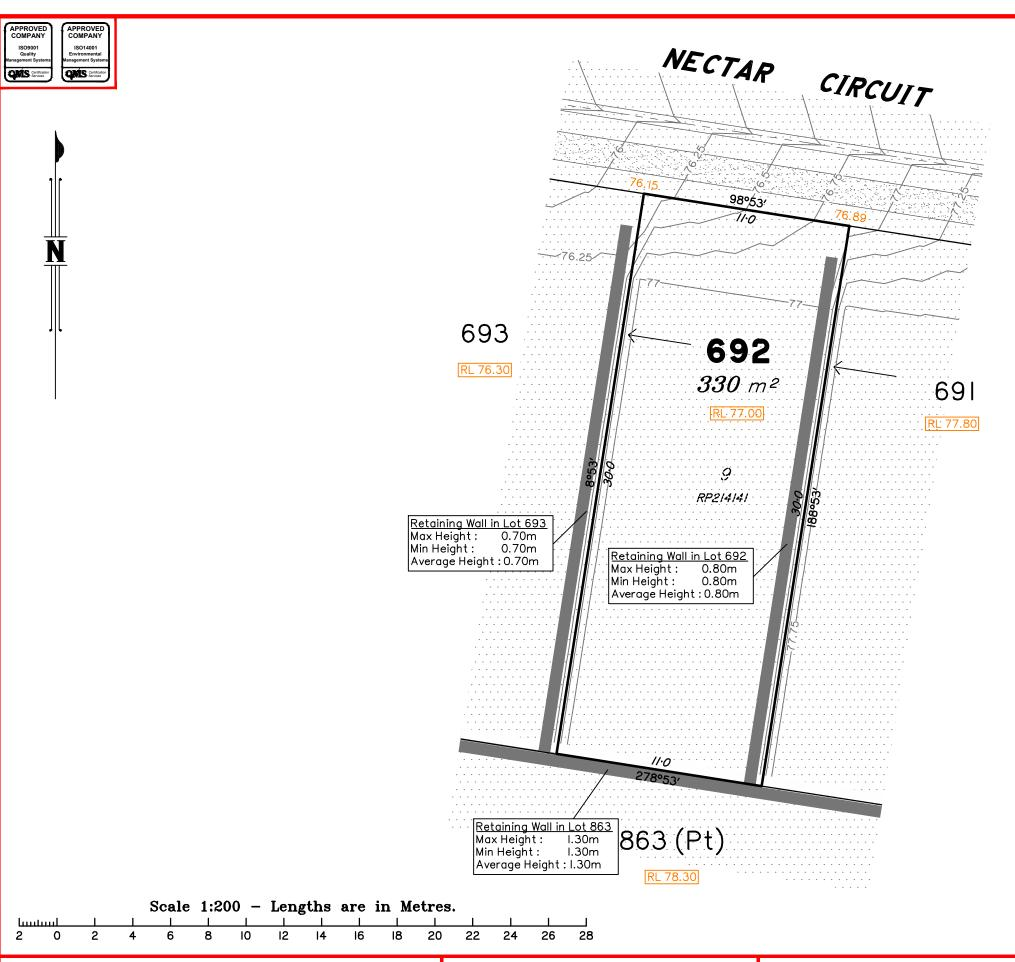
Disclosure Plan for Proposed Lot 691 (Restricted) on SP302891

Described as part of Lot 859 (Restricted) on SP292397 Existing Title Reference: 51146952

Locality of Redbank Plains (Ipswich City Council)

Level Datum: AHD der. Origin of Levels: PM203226 RL of Origin: 75.312 Contour Interval: 0.25m

Scale @A3 1: 200



NOTES

This plan has been prepared from preliminary survey plan (SP302891) and engineering plans and mark-ups provided on the 08/08/18 & 10/08/18 by Premise Engineering.

Lot 692 is restricted to the depth of 15.24 metres below the surface, as defined on the plan M3172.

Development Approval for reconfiguration of a lot and material change of use (Application 1489/2017/CA) have been approved by Ipswich City Council (25/09/2017).

Development Approval has not been granted for Operational Works for the proposed lot.

ı	s	No.	by	Date	Description
١	sans				Original Issue Earthworks Update over Stage 11
ı	Issi		150	24/00/10	Lantimonic opadio ovoi otago 11
ı					



Saunders Havill Group Pty Ltd ABN 24 144 972 949 head office 9 Thompson St Bowen Hills Q 4006 phone 1300 123 SHG web www.saundershavill.com

Brisbane Emerald Rockhampton

This Disclosure Plan is prepared for the sole purpose of satisfying the Disclosure requirements of the Land Sales Act and SHOULD NOT be used for any other purpose, particularly As-constructed purposes. This information is compiled from Design plans only, unless otherwise stated, and therefore is subject to final survey and construction of operational works.

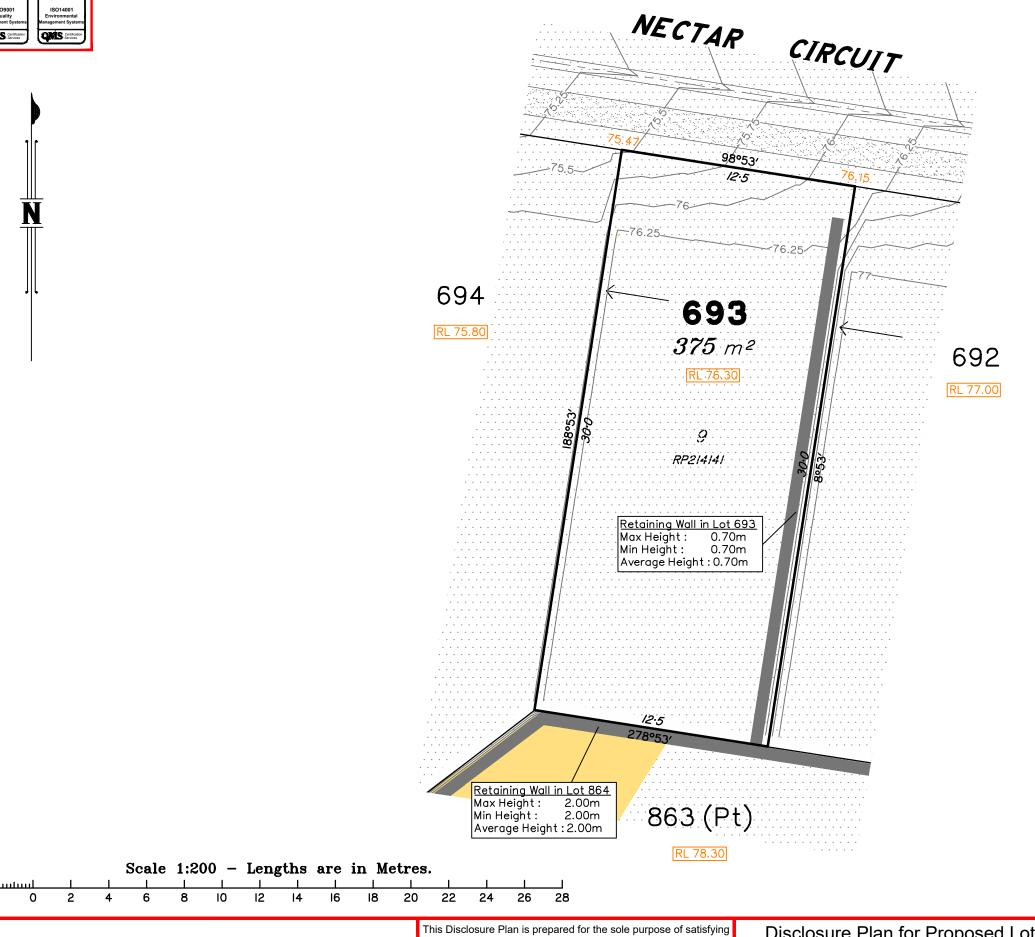
Disclosure Plan for Proposed Lot 692 (Restricted) on SP302891

Described as part of Lot 859 (Restricted) on SP292397 Existing Title Reference: 51146952

Locality of Redbank Plains (Ipswich City Council)

Level Datum: AHD der. Origin of Levels: PM203226 RL of Origin: 75.312 Contour Interval: 0.25m

Scale @A3 1: 200



NOTES

This plan has been prepared from preliminary survey plan (SP302891) and engineering plans and mark-ups provided on the 08/08/18 & 10/08/18 by Premise Engineering.

Lot 693 is restricted to the depth of 15.24 metres below the surface, as defined on the plan M3172.

Development Approval for reconfiguration of a lot and material change of use (Application 1489/2017/CA) have been approved by Ipswich City Council (25/09/2017).

Development Approval has not been granted for Operational Works for the proposed lot.

	No.	by	Date	Description
SSILES				Original Issue Earthworks Update over Stage 11
Iss				



Saunders Havill Group Pty Ltd ABN 24 144 972 949 Brisbane Emerald Rockhampton head office 9 Thompson St Bowen Hills Q 4006 phone 1300 123 SHG web www.saundershavill.com

the Disclosure requirements of the Land Sales Act and SHOULD NOT be used for any other purpose, particularly As-constructed purposes. This information is compiled from Design plans only, unless otherwise stated, and therefore is subject to final survey and construction of operational works.

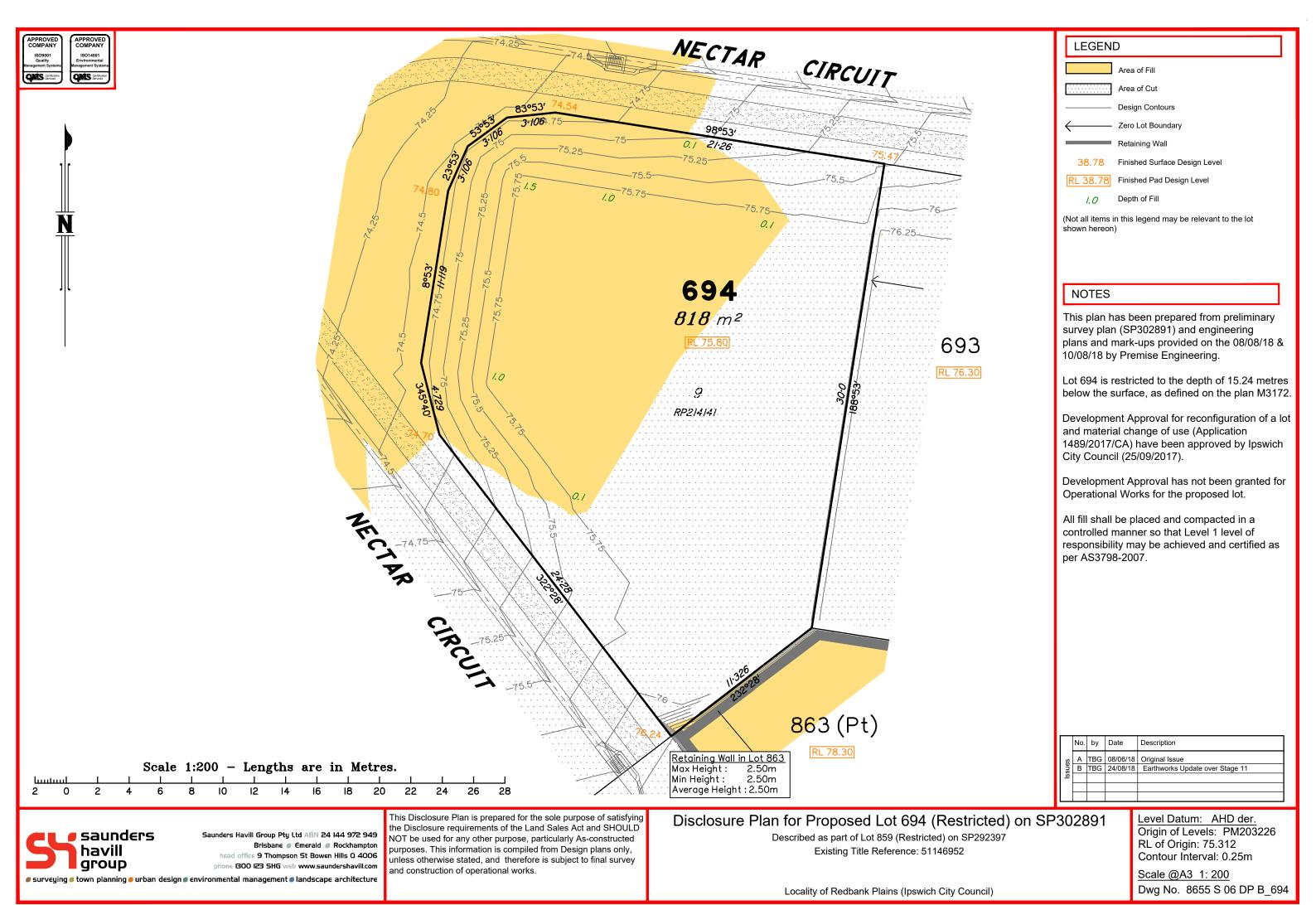
Disclosure Plan for Proposed Lot 693 (Restricted) on SP302891

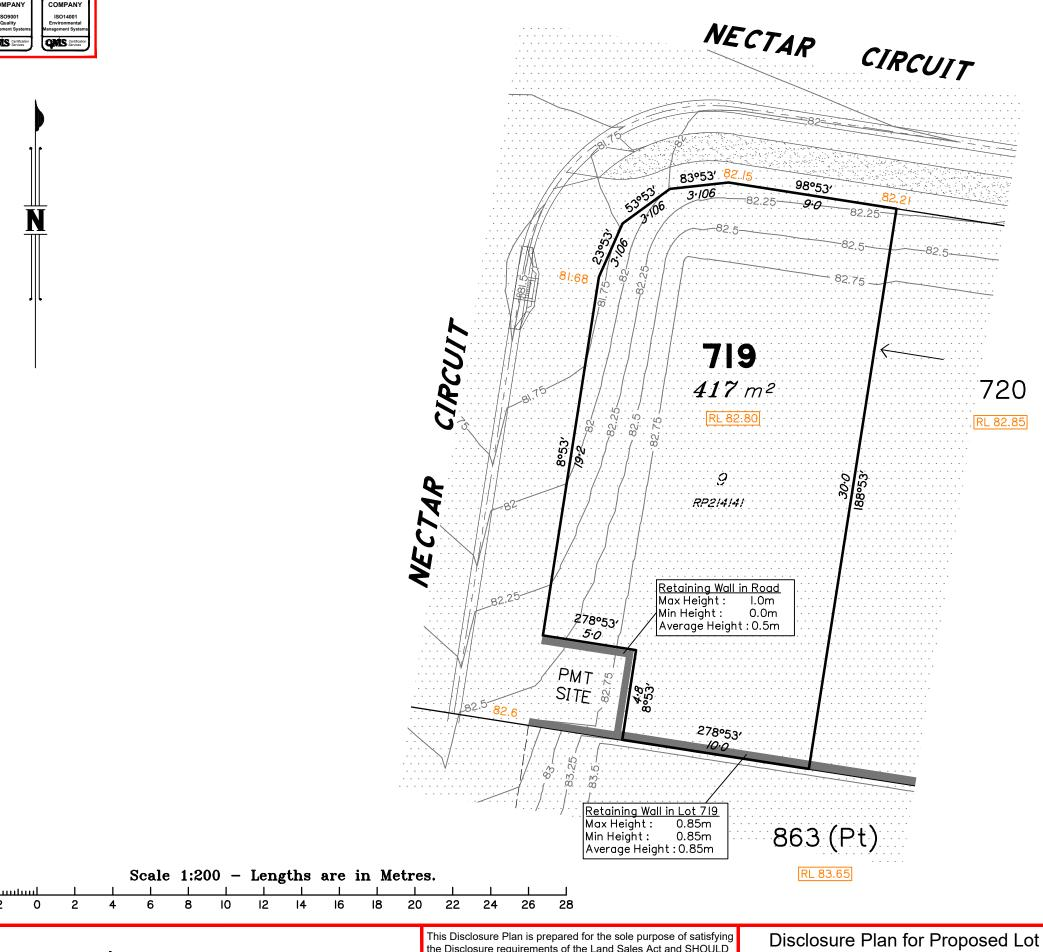
Described as part of Lot 859 (Restricted) on SP292397 Existing Title Reference: 51146952


Locality of Redbank Plains (Ipswich City Council)

Level Datum: AHD der. Origin of Levels: PM203226 RL of Origin: 75.312 Contour Interval: 0.25m

Scale @A3 1: 200







This plan has been prepared from preliminary survey plan (SP302891) and engineering plans and mark-ups provided on the 08/08/18 & 10/08/18 by Premise Engineering.

Lot 719 is restricted to the depth of 15.24 metres below the surface, as defined on the plan M3172.

Development Approval for reconfiguration of a lot and material change of use (Application 1489/2017/CA) have been approved by Ipswich City Council (25/09/2017).

Development Approval has not been granted for Operational Works for the proposed lot.

	No.	by	Date	Description
န္မ				Original Issue
senss	В	TBG	24/08/18	PMT Area Excised from Lot. Ewks update.
9				



Saunders Havill Group Pty Ltd ABN 24 144 972 949 head office 9 Thompson St Bowen Hills Q 4006 phone 1300 123 SHG web www.saundershavill.com

Brisbane Emerald Rockhampton 🏿 surveying 🎜 town planning 🗗 urban design 🗗 environmental management 🗗 landscape architecture

the Disclosure requirements of the Land Sales Act and SHOULD NOT be used for any other purpose, particularly As-constructed purposes. This information is compiled from Design plans only, unless otherwise stated, and therefore is subject to final survey and construction of operational works.

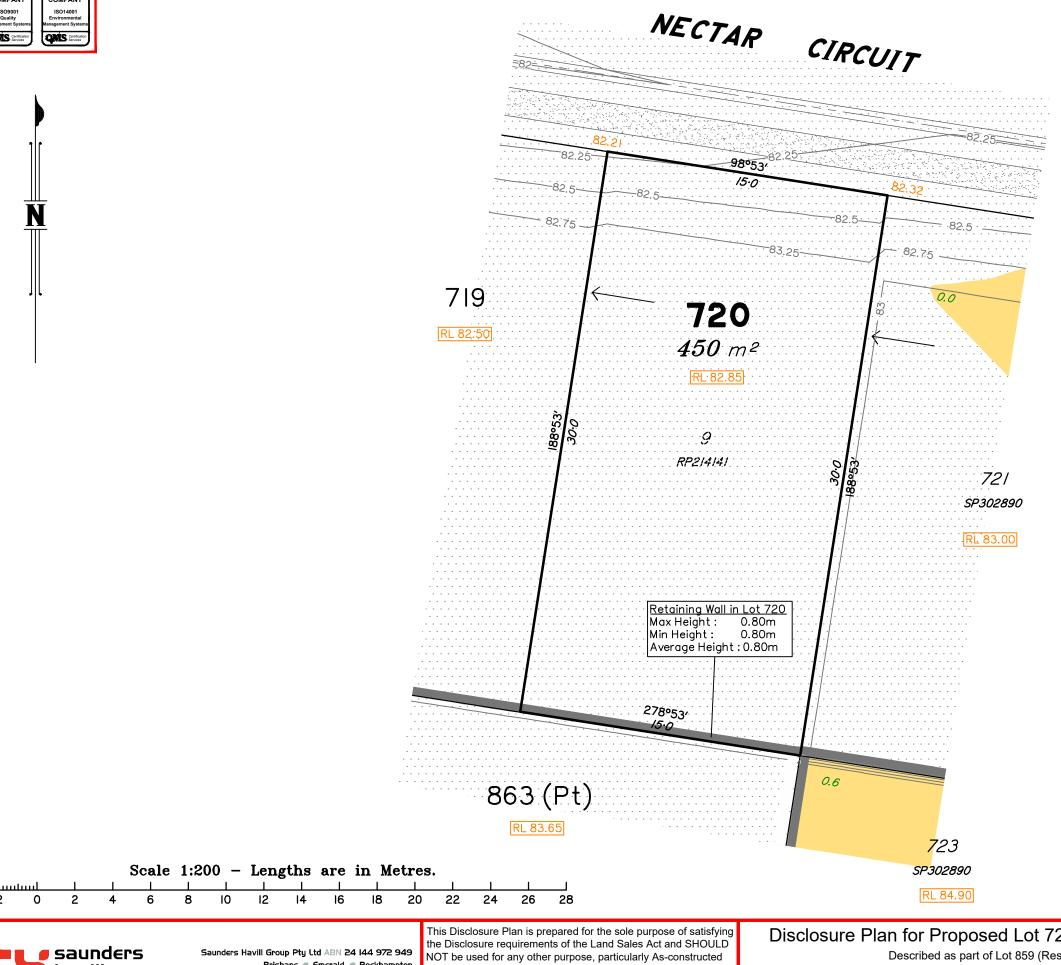
Disclosure Plan for Proposed Lot 719 (Restricted) on SP302891

Described as part of Lot 859 (Restricted) on SP292397 Existing Title Reference: 51146952

Locality of Redbank Plains (Ipswich City Council)

Level Datum: AHD der. Origin of Levels: PM203226 RL of Origin: 75.312 Contour Interval: 0.25m

Scale @A3 1: 200



NOTES

This plan has been prepared from preliminary survey plan (SP302891) and engineering plans and mark-ups provided on the 08/08/18 & 10/08/18 by Premise Engineering.

Lot 720 is restricted to the depth of 15.24 metres below the surface, as defined on the plan M3172.

Development Approval for reconfiguration of a lot and material change of use (Application 1489/2017/CA) have been approved by Ipswich City Council (25/09/2017).

Development Approval has not been granted for Operational Works for the proposed lot.

Г	No.	by	Date	Description
sanes				Original Issue Earthworks Update over Stage 11
8				



Brisbane Emerald Rockhampton head office 9 Thompson St Bowen Hills Q 4006 phone 1300 123 SHG web www.saundershavill.com ø surveying ø town planning ø urban design ø environmental management ø landscape architecture

purposes. This information is compiled from Design plans only, unless otherwise stated, and therefore is subject to final survey and construction of operational works.

Disclosure Plan for Proposed Lot 720 (Restricted) on SP302891

Described as part of Lot 859 (Restricted) on SP292397 Existing Title Reference: 51146952

Locality of Redbank Plains (Ipswich City Council)

Level Datum: AHD der. Origin of Levels: PM203226 RL of Origin: 75.312 Contour Interval: 0.25m

Scale @A3 1: 200