



- - Proposed Building Pad (Indicative)

38.78 Finished Surface Design Level

RL 38.78 Finished Pad Design Level

NOTES

This plan has been prepared from preliminary survey plan (SP292396) and engineering plans provided on the 16/01, 13/02 & 15/02/2017 by ETS Engineering.

Lot 451 is restricted to the depth of 15.24 metres below the surface, as defined on the plan M3172.

Development Approval has been granted for Reconfiguration of a Lot for the proposed lot (Application 733/2016/CA)

Development Approval has not been granted for Operational Works for the proposed lot.

	No.	by	Date	Description
es	Α	TBG	02/03/17	Original Issue
Issue				



Saunders Havill Group Pty Ltd ABN 24 144 972 949
Brisbane Emerald Rockhampton
head office 9 Thompson St Bowen Hills Q 4006
phone 1300 123 SHG web www.saundershavill.com

🏉 surveying 🏮 town planning 🗗 urban design 🗗 environmental management 🗗 landscape architecture

0

2

4

10

12

14

This Disclosure Plan is prepared for the sole purpose of satisfying the Disclosure requirements of the Land Sales Act and SHOULD NOT be used for any other purpose, particularly As-constructed purposes. This information is compiled from Design plans only, unless otherwise stated, and therefore is subject to final survey and construction of operational works.

16

Scale 1:250 - Lengths are in Metres.

18 20 22 24 26 28 30 32 34 36 38

Disclosure Plan for Proposed Lot 451 (Restricted) on SP292396

Described as part of Lot 855 (Restricted) on SP279417
Existing Title Reference: 51016185

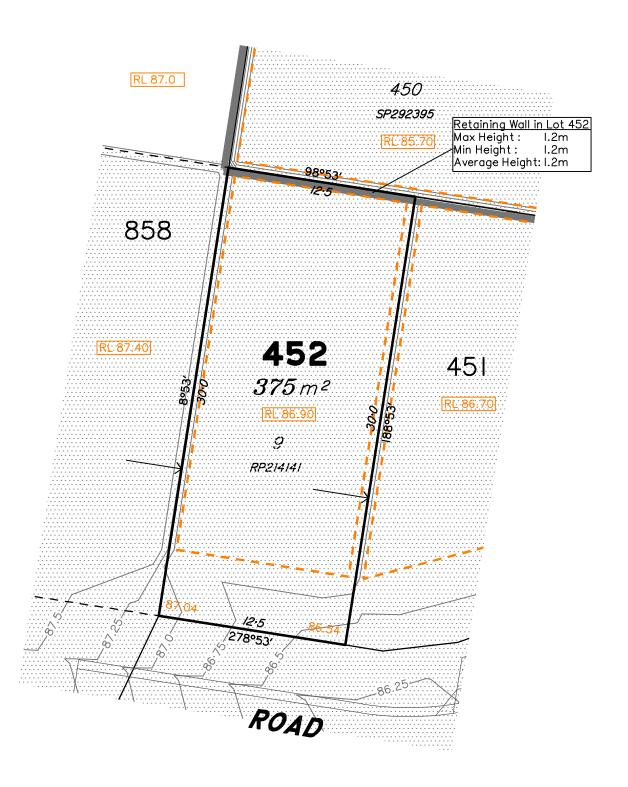
Locality of Redbank Plains

Level Datum: AHD der. Origin of Levels: PM161439 RL of Origin: 78.888 Contour Interval: 0.25m

Scale @A3 1: 250









Area of Cut

Design Contours

Zero Lot Boundary

Proposed Retaining Wall Proposed Building Pad (Indicative)

38.78 Finished Surface Design Level

RL 38.78 Finished Pad Design Level

NOTES

This plan has been prepared from preliminary survey plan (SP292396) and engineering plans provided on the 16/01, 15/02/2017 & 02/03/17 by ETS Engineering.

Lot 452 is restricted to the depth of 15.24 metres below the surface, as defined on the plan M3172.

Development Approval has been granted for Reconfiguration of a Lot for the proposed lot (Application 733/2016/CA)

Development Approval has not been granted for Operational Works for the proposed lot.

	No.	by	Date	Description
Se	Α	TBG	02/03/17	Original Issue
Issue				



Saunders Havill Group Pty Ltd ABN 24 144 972 949 Brisbane Fmerald Rockhampton head office 9 Thompson St Bowen Hills Q 4006 phone 1300 123 SHG web www.saundershavill.com

🏉 surveying 🏮 town planning 🗗 urban design 🗗 environmental management 🗗 landscape architecture

2

4

10

12

14

0

This Disclosure Plan is prepared for the sole purpose of satisfying the Disclosure requirements of the Land Sales Act and SHOULD NOT be used for any other purpose, particularly As-constructed purposes. This information is compiled from Design plans only, unless otherwise stated, and therefore is subject to final survey and construction of operational works.

16

Scale 1:250 - Lengths are in Metres.

18 20 22 24 26 28 30 32 34 36 38

Disclosure Plan for Proposed Lot 452 (Restricted) on SP292396

Described as part of Lot 855 (Restricted) on SP279417 Existing Title Reference: 51016185

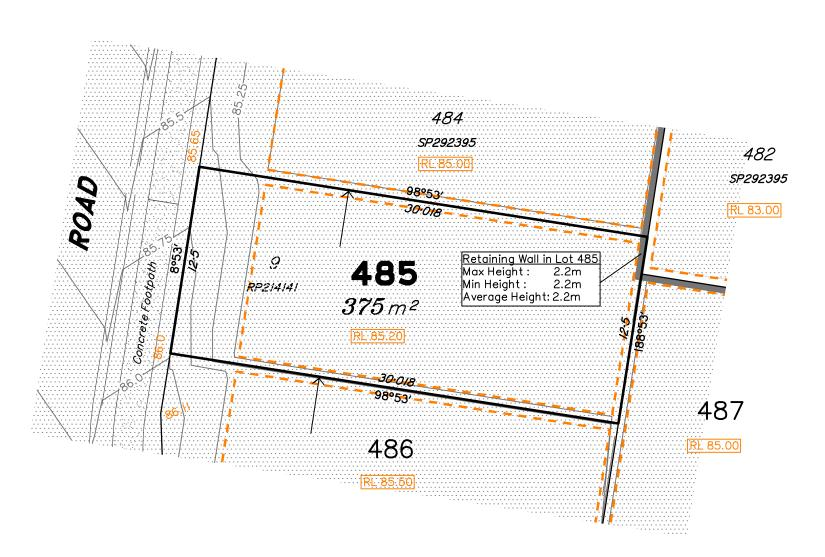
Locality of Redbank Plains

Level Datum: AHD der. Origin of Levels: PM161439 RL of Origin: 78.888 Contour Interval: 0.25m

Scale @A3 1: 250









NOTES

This plan has been prepared from preliminary survey plan (SP292396) and engineering plans provided on the 16/01 & 15/02/2017 by ETS Engineering.

Lot 485 is restricted to the depth of 15.24 metres below the surface, as defined on the plan M3172.

Development Approval has been granted for Reconfiguration of a Lot for the proposed lot (Application 733/2016/CA)

Development Approval has not been granted for Operational Works for the proposed lot.

ı		No.	by	Date	Description
	sans	Α	TBG	02/03/17	Original Issue
L	Issi				



Saunders Havill Group Pty Ltd ABN 24 144 972 949 Brisbane Fmerald Rockhampton head office 9 Thompson St Bowen Hills Q 4006 phone 1300 123 SHG web www.saundershavill.com

2

4

10

12

14

0

This Disclosure Plan is prepared for the sole purpose of satisfying the Disclosure requirements of the Land Sales Act and SHOULD NOT be used for any other purpose, particularly As-constructed purposes. This information is compiled from Design plans only, unless otherwise stated, and therefore is subject to final survey and construction of operational works.

16

Scale 1:250 - Lengths are in Metres.

18 20 22 24 26 28 30 32 34 36 38

Disclosure Plan for Proposed Lot 485 (Restricted) on SP292396

Described as part of Lot 855 (Restricted) on SP279417 Existing Title Reference: 51016185

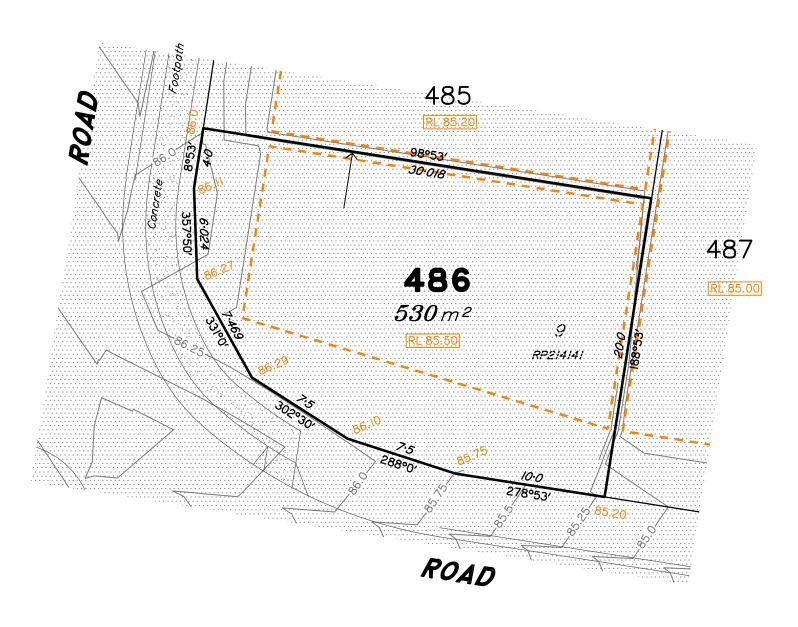
Locality of Redbank Plains

Level Datum: AHD der. Origin of Levels: PM161439 RL of Origin: 78.888 Contour Interval: 0.25m

Scale @A3 1: 250







LEGEND Area of Cut Design Contours Zero Lot Boundary Proposed Retaining Wall Proposed Building Pad (Indicative) 38.78 Finished Surface Design Level

RL 38.78 Finished Pad Design Level

NOTES

This plan has been prepared from preliminary survey plan (SP292396) and engineering plans provided on the 16/01 & 15/02/2017 by ETS Engineering.

Lot 486 is restricted to the depth of 15.24 metres below the surface, as defined on the plan M3172.

Development Approval has been granted for Reconfiguration of a Lot for the proposed lot (Application 733/2016/CA)

Development Approval has not been granted for Operational Works for the proposed lot.

	No.	by	Date	Description
es	Α	TBG	02/03/17	Original Issue
Issue				



Saunders Havill Group Pty Ltd ABN 24 144 972 949
Brisbane Emerald Rockhampton
head office 9 Thompson St Bowen Hills Q 4006
phone 1300 123 SHG web www.saundershavill.com

🏉 surveying 🏮 town planning 🗗 urban design 🗗 environmental management 🗗 landscape architecture

2

4

10

12

14

0

This Disclosure Plan is prepared for the sole purpose of satisfying the Disclosure requirements of the Land Sales Act and SHOULD NOT be used for any other purpose, particularly As-constructed purposes. This information is compiled from Design plans only, unless otherwise stated, and therefore is subject to final survey and construction of operational works.

16

Scale 1:250 - Lengths are in Metres.

18

20 22 24 26 28 30 32 34 36 38

Disclosure Plan for Proposed Lot 486 (Restricted) on SP292396

Described as part of Lot 855 (Restricted) on SP279417
Existing Title Reference: 51016185

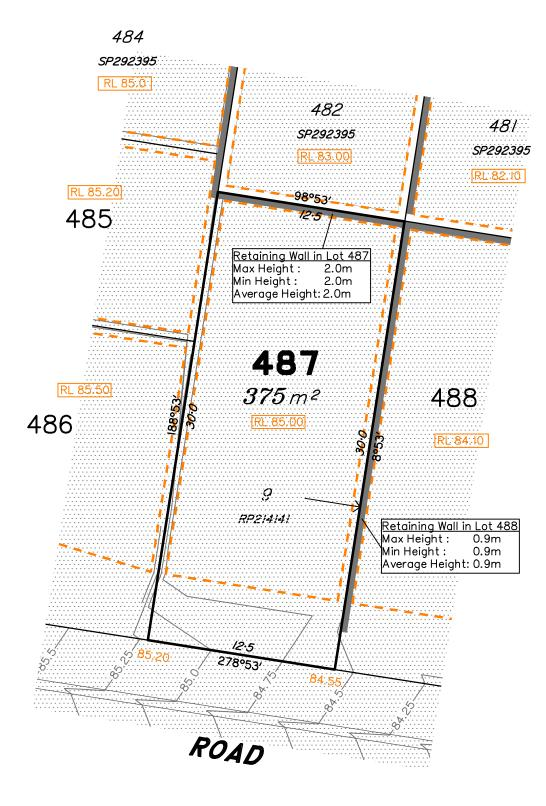
Locality of Redbank Plains

Level Datum: AHD der. Origin of Levels: PM161439 RL of Origin: 78.888 Contour Interval: 0.25m

Scale @A3 1: 250









Area of Cut

Design Contours

Zero Lot Boundary

Proposed Retaining Wall

38.78 Finished Surface Design Level

Proposed Building Pad (Indicative)

RL 38.78 Finished Pad Design Level

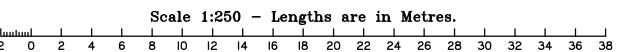
NOTES

This plan has been prepared from preliminary survey plan (SP292396) and engineering plans provided on the 16/01 & 15/02/2017 by ETS Engineering.

Lot 487 is restricted to the depth of 15.24 metres below the surface, as defined on the plan M3172.

Development Approval has been granted for Reconfiguration of a Lot for the proposed lot (Application 733/2016/CA)

Development Approval has not been granted for Operational Works for the proposed lot.



No. by Date Description A TBG 02/03/17 Original Issue



Saunders Havill Group Pty Ltd ABN 24 144 972 949 Brisbane - Emerald - Rockhampton head office 9 Thompson St Bowen Hills Q 4006 phone 1300 123 SHG web www.saundershavill.com This Disclosure Plan is prepared for the sole purpose of satisfying the Disclosure requirements of the Land Sales Act and SHOULD NOT be used for any other purpose, particularly As-constructed purposes. This information is compiled from Design plans only, unless otherwise stated, and therefore is subject to final survey and construction of operational works.

Disclosure Plan for Proposed Lot 487 (Restricted) on SP292396

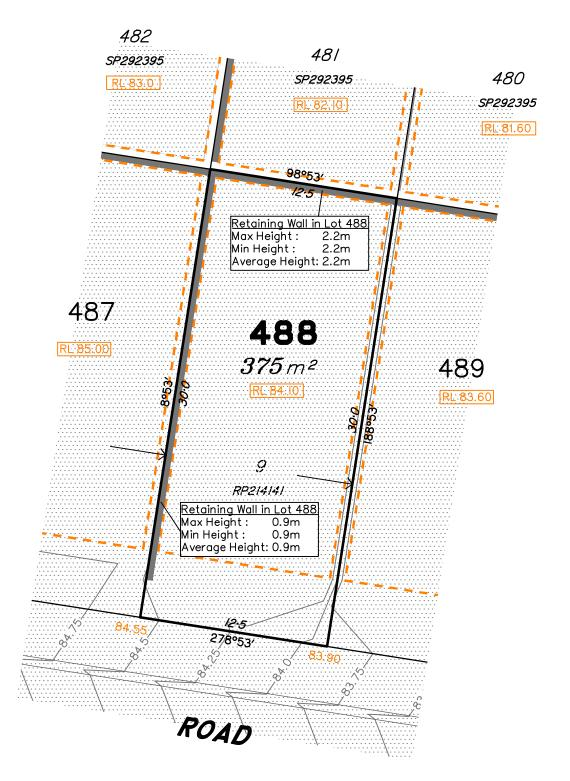
Described as part of Lot 855 (Restricted) on SP279417 Existing Title Reference: 51016185

Locality of Redbank Plains

Level Datum: AHD der. Origin of Levels: PM161439 RL of Origin: 78.888 Contour Interval: 0.25m

Scale @A3 1: 250





LEGEND Area of Cut Design Contours Zero Lot Boundary Proposed Retaining Wall Proposed Building Pad (Indicative) 38.78 Finished Surface Design Level RL 38.78 Finished Pad Design Level

NOTES

This plan has been prepared from preliminary survey plan (SP292396) and engineering plans provided on the 16/01 & 15/02/2017 by ETS Engineering.

Lot 488 is restricted to the depth of 15.24 metres below the surface, as defined on the plan M3172.

Development Approval has been granted for Reconfiguration of a Lot for the proposed lot (Application 733/2016/CA)

Development Approval has not been granted for Operational Works for the proposed lot.

No. by Date Description A TBG 02/03/17 Original Issue



havill

Saunders Havill Group Pty Ltd ABN 24 144 972 949 Brisbane - Emerald - Rockhampton head office 9 Thompson St Bowen Hills Q 4006 phone 1300 123 SHG web www.saundershavill.com

0

2

4

🏉 surveying 🏮 town planning 🗗 urban design 🗗 environmental management 🗗 landscape architecture

10

12

14

This Disclosure Plan is prepared for the sole purpose of satisfying the Disclosure requirements of the Land Sales Act and SHOULD NOT be used for any other purpose, particularly As-constructed purposes. This information is compiled from Design plans only, unless otherwise stated, and therefore is subject to final survey and construction of operational works.

16

Scale 1:250 - Lengths are in Metres.

18

20 22 24 26 28 30 32 34 36 38

Disclosure Plan for Proposed Lot 488 (Restricted) on SP292396

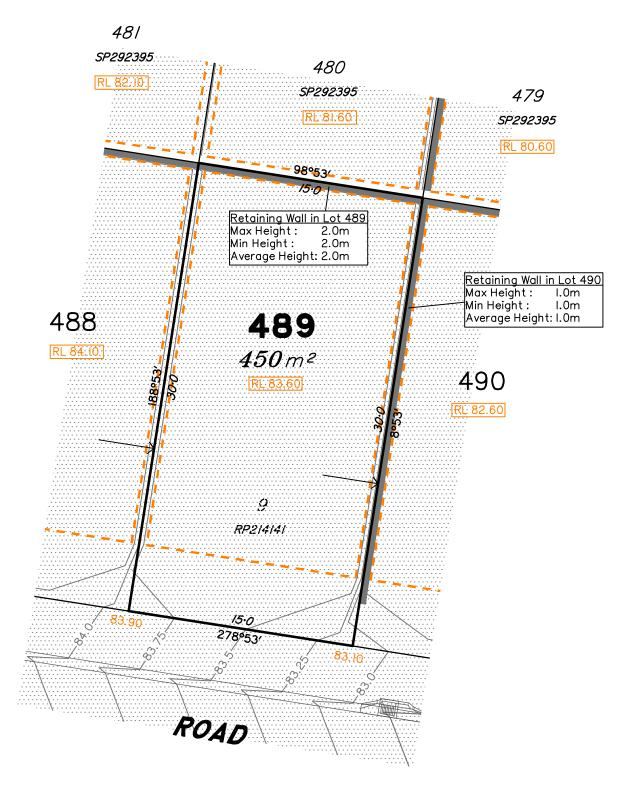
Described as part of Lot 855 (Restricted) on SP279417 Existing Title Reference: 51016185

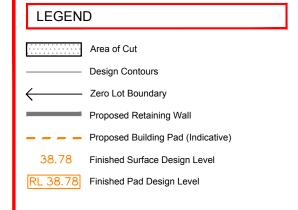
Locality of Redbank Plains

Level Datum: AHD der. Origin of Levels: PM161439 RL of Origin: 78.888 Contour Interval: 0.25m

Scale @A3 1: 250







NOTES

This plan has been prepared from preliminary survey plan (SP292396) and engineering plans provided on the 16/01 & 15/02/2017 by ETS Engineering.

Lot 489 is restricted to the depth of 15.24 metres below the surface, as defined on the plan M3172.

Development Approval has been granted for Reconfiguration of a Lot for the proposed lot (Application 733/2016/CA)

Development Approval has not been granted for Operational Works for the proposed lot.

		No.	by	Date	Description
	Se	Α	TBG	02/03/17	Original Issue
	esue				
	<u></u>				



Saunders Havill Group Pty Ltd ABN 24 144 972 949 Brisbane - Emerald - Rockhampton head office 9 Thompson St Bowen Hills Q 4006 phone 1300 123 SHG web www.saundershavill.com

2

4

10

12 14

0

This Disclosure Plan is prepared for the sole purpose of satisfying the Disclosure requirements of the Land Sales Act and SHOULD NOT be used for any other purpose, particularly As-constructed purposes. This information is compiled from Design plans only, unless otherwise stated, and therefore is subject to final survey and construction of operational works.

16

Scale 1:250 - Lengths are in Metres.

18 20 22 24 26 28 30 32 34 36 38

Disclosure Plan for Proposed Lot 489 (Restricted) on SP292396

Described as part of Lot 855 (Restricted) on SP279417 Existing Title Reference: 51016185

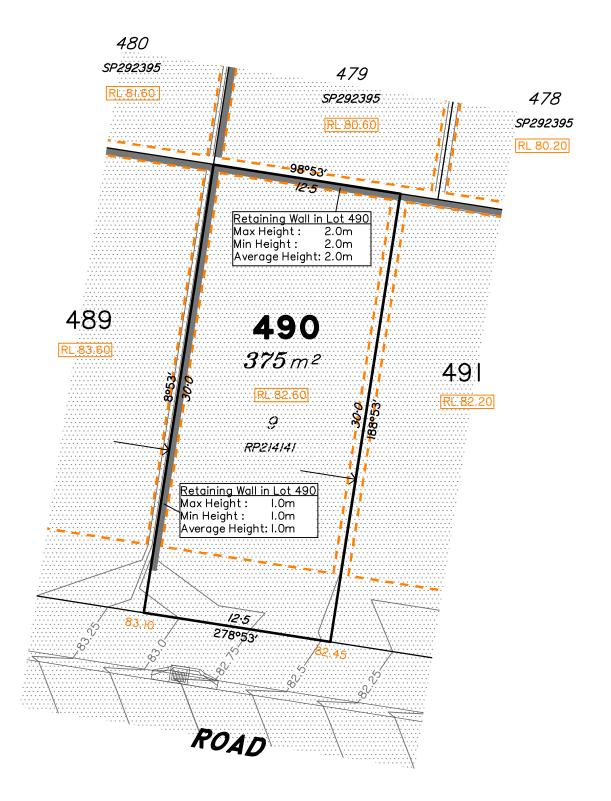
Locality of Redbank Plains

Level Datum: AHD der.
Origin of Levels: PM161439
RL of Origin: 78.888
Contour Interval: 0.25m

Scale @A3 1: 250









38.78 Finished Surface Design Level

RL 38.78 Finished Pad Design Level

NOTES

This plan has been prepared from preliminary survey plan (SP292396) and engineering plans provided on the 16/01 & 15/02/2017 by ETS Engineering.

Lot 490 is restricted to the depth of 15.24 metres below the surface, as defined on the plan M3172.

Development Approval has been granted for Reconfiguration of a Lot for the proposed lot (Application 733/2016/CA)

Development Approval has not been granted for Operational Works for the proposed lot.

					Sc	ale	1:2	50 -	- Le	ngt	hs a	ıre	in M	l etro	es.					
Ш	hud	1	1	1		1		1	1		1	1		1	1	1		1		
2	0	2	4	6	8	10	12	14	16	18	20	22	24	26	28	30	32	34	36	3/

	No.	by	Date	Description
Se	Α	TBG	02/03/17	Original Issue
sne				
8				



Saunders Havill Group Pty Ltd ABN 24 144 972 949 Brisbane Fmerald Rockhampton head office 9 Thompson St Bowen Hills Q 4006 phone 1300 123 SHG web www.saundershavill.com

This Disclosure Plan is prepared for the sole purpose of satisfying the Disclosure requirements of the Land Sales Act and SHOULD NOT be used for any other purpose, particularly As-constructed purposes. This information is compiled from Design plans only, unless otherwise stated, and therefore is subject to final survey and construction of operational works.

Disclosure Plan for Proposed Lot 490 (Restricted) on SP292396

Described as part of Lot 855 (Restricted) on SP279417 Existing Title Reference: 51016185

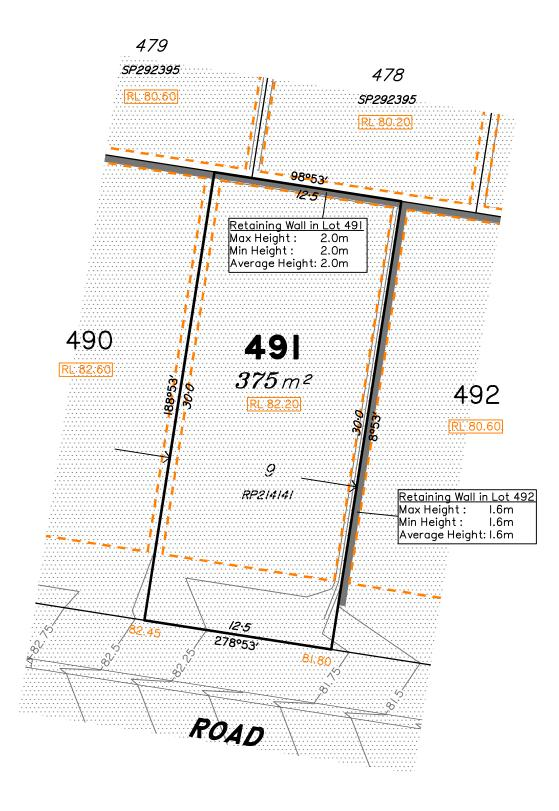
Locality of Redbank Plains

Level Datum: AHD der. Origin of Levels: PM161439 RL of Origin: 78.888 Contour Interval: 0.25m

Scale @A3 1: 250









Area of Cut Design Contours

Zero Lot Boundary

Proposed Retaining Wall

 Proposed Building Pad (Indicative) 38.78 Finished Surface Design Level

RL 38.78 Finished Pad Design Level

NOTES

This plan has been prepared from preliminary survey plan (SP292396) and engineering plans provided on the 16/01 & 15/02/2017 by ETS Engineering.

Lot 491 is restricted to the depth of 15.24 metres below the surface, as defined on the plan M3172.

Development Approval has been granted for Reconfiguration of a Lot for the proposed lot (Application 733/2016/CA)

Development Approval has not been granted for Operational Works for the proposed lot.

Scale 1:250 - Lengths are in Metres. 18 20 22 24 26 28 30 32 34 36 38 0 2 4 10 12 14 16

No. by Date Description A TBG 02/03/17 Original Issue



Saunders Havill Group Pty Ltd ABN 24 144 972 949 Brisbane - Emerald - Rockhampton head office 9 Thompson St Bowen Hills Q 4006 phone 1300 123 SHG web www.saundershavill.com

This Disclosure Plan is prepared for the sole purpose of satisfying the Disclosure requirements of the Land Sales Act and SHOULD NOT be used for any other purpose, particularly As-constructed purposes. This information is compiled from Design plans only, unless otherwise stated, and therefore is subject to final survey and construction of operational works.


Disclosure Plan for Proposed Lot 491 (Restricted) on SP292396

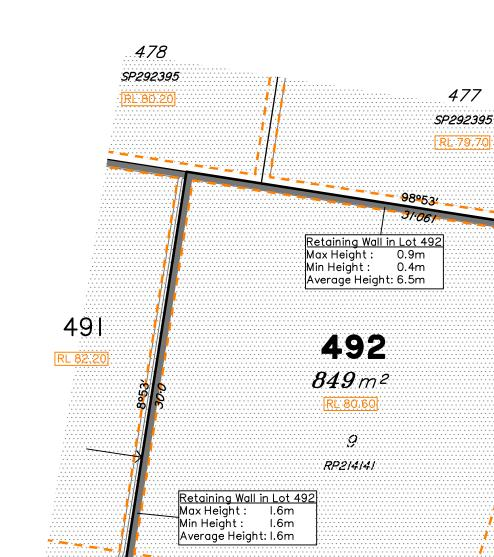
Described as part of Lot 855 (Restricted) on SP279417 Existing Title Reference: 51016185

Locality of Redbank Plains

Level Datum: AHD der. Origin of Levels: PM161439 RL of Origin: 78.888 Contour Interval: 0.25m

Scale @A3 1: 250







38.78 Finished Surface Design Level RL 38.78 Finished Pad Design Level

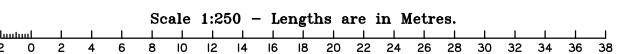
NOTES

This plan has been prepared from preliminary survey plan (SP292396) and engineering plans provided on the 16/01 & 15/02/2017 by ETS Engineering.

Lot 492 is restricted to the depth of 15.24 metres below the surface, as defined on the plan M3172.

Development Approval has been granted for Reconfiguration of a Lot for the proposed lot (Application 733/2016/CA)

Development Approval has not been granted for Operational Works for the proposed lot.



No. by Date Description A TBG 02/03/17 Original Issue



Saunders Havill Group Pty Ltd ABN 24 144 972 949 Brisbane Fmerald Rockhampton head office 9 Thompson St Bowen Hills Q 4006 phone 1300 123 SHG web www.saundershavill.com

This Disclosure Plan is prepared for the sole purpose of satisfying the Disclosure requirements of the Land Sales Act and SHOULD NOT be used for any other purpose, particularly As-constructed purposes. This information is compiled from Design plans only, unless otherwise stated, and therefore is subject to final survey and construction of operational works.

Disclosure Plan for Proposed Lot 492 (Restricted) on SP292396

Described as part of Lot 855 (Restricted) on SP279417 Existing Title Reference: 51016185

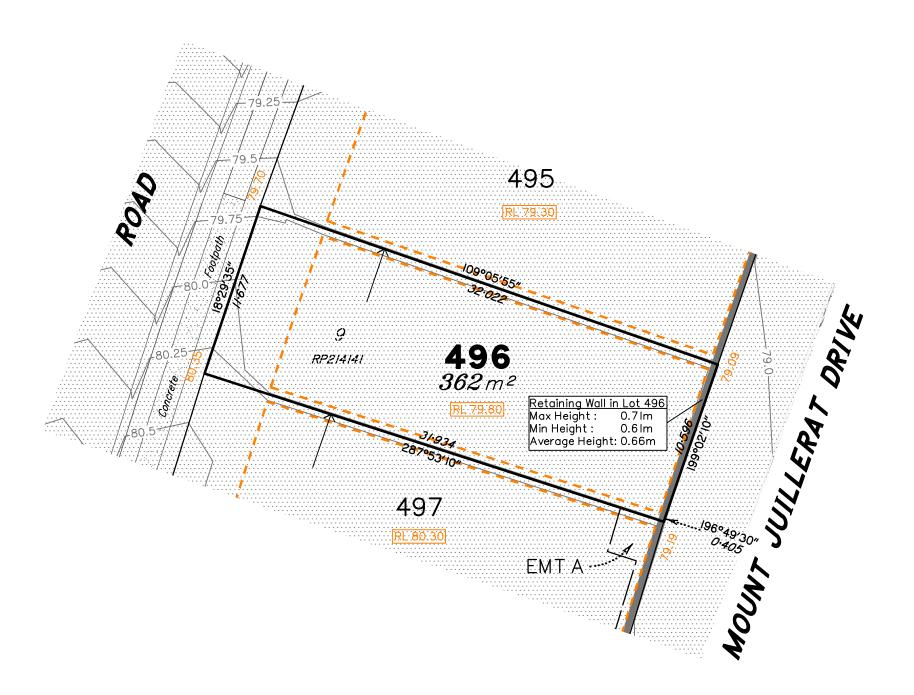
Locality of Redbank Plains


Level Datum: AHD der. Origin of Levels: PM161439 RL of Origin: 78.888 Contour Interval: 0.25m

Scale @A3 1: 250









NOTES

This plan has been prepared from preliminary survey plan (SP292396) and engineering plans provided on the 16/01 & 15/02/2017 by ETS Engineering.

Lot 496 is restricted to the depth of 15.24 metres below the surface, as defined on the plan M3172.

Development Approval has been granted for Reconfiguration of a Lot for the proposed lot (Application 733/2016/CA)

Development Approval has not been granted for Operational Works for the proposed lot.

	No.	by	Date	Description
Se	Α	TBG	02/03/17	Original Issue
Issue				



Saunders Havill Group Pty Ltd ABN 24 144 972 949 Brisbane Fmerald Rockhampton head office 9 Thompson St Bowen Hills Q 4006 phone 1300 123 SHG web www.saundershavill.com

2

4

10

12

14

0

This Disclosure Plan is prepared for the sole purpose of satisfying the Disclosure requirements of the Land Sales Act and SHOULD NOT be used for any other purpose, particularly As-constructed purposes. This information is compiled from Design plans only, unless otherwise stated, and therefore is subject to final survey and construction of operational works.

16

Scale 1:250 - Lengths are in Metres.

18

20 22 24 26 28 30 32 34 36 38

Disclosure Plan for Proposed Lot 496 (Restricted) on SP292396

Described as part of Lot 855 (Restricted) on SP279417 Existing Title Reference: 51016185

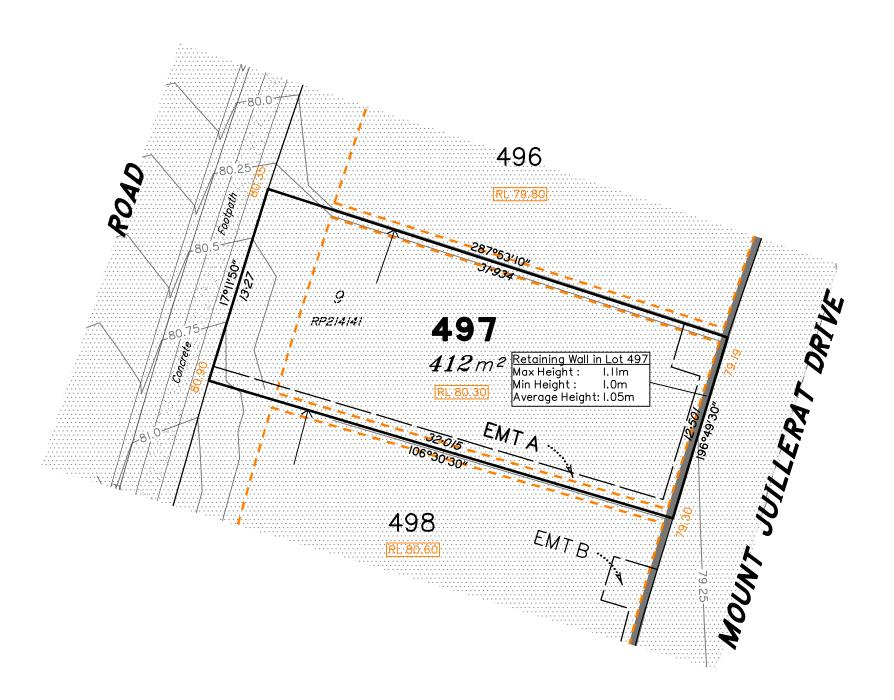
Locality of Redbank Plains

Level Datum: AHD der. Origin of Levels: PM161439 RL of Origin: 78.888 Contour Interval: 0.25m

Scale @A3 1: 250







LEGEND Area of Cut **Design Contours** Zero Lot Boundary Proposed Retaining Wall Proposed Building Pad (Indicative)

38.78 Finished Surface Design Level RL 38.78 Finished Pad Design Level

NOTES

This plan has been prepared from preliminary survey plan (SP292396) and engineering plans provided on the 16/01 & 15/02/2017 by ETS Engineering.

Lot 497 is restricted to the depth of 15.24 metres below the surface, as defined on the plan M3172.

Development Approval has been granted for Reconfiguration of a Lot for the proposed lot (Application 733/2016/CA)

Development Approval has not been granted for Operational Works for the proposed lot.

Lot 497 contains Easement A on SP292396 for services benefiting Queensland Urban Utilities.

	No.	by	Date	Description
Se	Α	TBG	02/03/17	Original Issue
Issue				



Saunders Havill Group Pty Ltd ABN 24 144 972 949 Brisbane Fmerald Rockhampton head office 9 Thompson St Bowen Hills Q 4006 phone 1300 123 SHG web www.saundershavill.com

2

4

10

12

14

0

This Disclosure Plan is prepared for the sole purpose of satisfying the Disclosure requirements of the Land Sales Act and SHOULD NOT be used for any other purpose, particularly As-constructed purposes. This information is compiled from Design plans only, unless otherwise stated, and therefore is subject to final survey and construction of operational works.

16

Scale 1:250 - Lengths are in Metres.

18

20 22 24 26 28 30 32 34 36 38

Disclosure Plan for Proposed Lot 497 (Restricted) on SP292396

Described as part of Lot 855 (Restricted) on SP279417 Existing Title Reference: 51016185

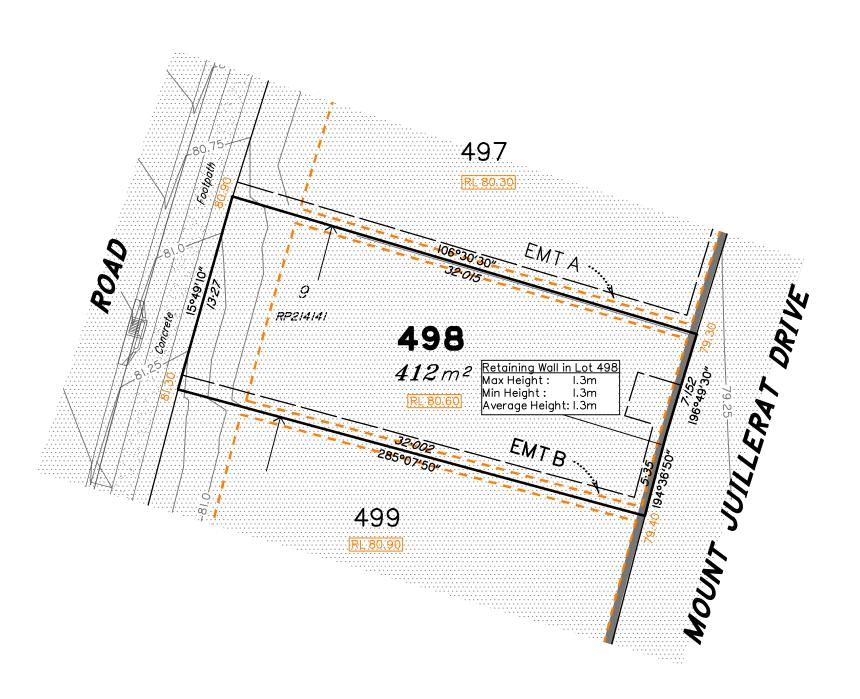
Locality of Redbank Plains

Level Datum: AHD der. Origin of Levels: PM161439 RL of Origin: 78.888 Contour Interval: 0.25m

Scale @A3 1: 250







LEGEND Area of Cut **Design Contours** Zero Lot Boundary Proposed Retaining Wall Proposed Building Pad (Indicative) 38.78 Finished Surface Design Level RL 38.78 Finished Pad Design Level

NOTES

This plan has been prepared from preliminary survey plan (SP292396) and engineering plans provided on the 16/01 & 15/02/2017 by ETS Engineering.

Lot 498 is restricted to the depth of 15.24 metres below the surface, as defined on the plan M3172.

Development Approval has been granted for Reconfiguration of a Lot for the proposed lot (Application 733/2016/CA)

Development Approval has not been granted for Operational Works for the proposed lot.

Lot 498 contains Easement B on SP292396 for services benefiting Queensland Urban Utilities.

	No.	by	Date	Description
l se	Α	TBG	02/03/17	Original Issue
Issue				



Saunders Havill Group Pty Ltd ABN 24 144 972 949 Brisbane - Emerald - Rockhampton head office 9 Thompson St Bowen Hills Q 4006 phone 1300 123 SHG web www.saundershavill.com

2

4

10

12

14

0

This Disclosure Plan is prepared for the sole purpose of satisfying the Disclosure requirements of the Land Sales Act and SHOULD NOT be used for any other purpose, particularly As-constructed purposes. This information is compiled from Design plans only, unless otherwise stated, and therefore is subject to final survey and construction of operational works.

16

Scale 1:250 - Lengths are in Metres.

18

20 22 24 26 28 30 32 34 36 38

Disclosure Plan for Proposed Lot 498 (Restricted) on SP292396

Described as part of Lot 855 (Restricted) on SP279417 Existing Title Reference: 51016185

Locality of Redbank Plains

Level Datum: AHD der. Origin of Levels: PM161439 RL of Origin: 78.888 Contour Interval: 0.25m

Scale @A3 1: 250







LEGEND Area of Cut Design Contours Zero Lot Boundary Proposed Retaining Wall Proposed Building Pad (Indicative) 38.78 Finished Surface Design Level RL 38.78 Finished Pad Design Level

NOTES

This plan has been prepared from preliminary survey plan (SP292396) and engineering plans provided on the 16/01 & 15/02/2017 by ETS Engineering.

Lot 499 is restricted to the depth of 15.24 metres below the surface, as defined on the plan M3172.

Development Approval has been granted for Reconfiguration of a Lot for the proposed lot (Application 733/2016/CA)

Development Approval has not been granted for Operational Works for the proposed lot.

١		No.	by	Date	Description
	sər	Α	TBG	02/03/17	Original Issue
Į	Issr				



Saunders Havill Group Pty Ltd ABN 24 144 972 949 Brisbane Fmerald Rockhampton head office 9 Thompson St Bowen Hills Q 4006 phone 1300 123 SHG web www.saundershavill.com

2

4

10

12

14

0

This Disclosure Plan is prepared for the sole purpose of satisfying the Disclosure requirements of the Land Sales Act and SHOULD NOT be used for any other purpose, particularly As-constructed purposes. This information is compiled from Design plans only, unless otherwise stated, and therefore is subject to final survey and construction of operational works.

16

Scale 1:250 - Lengths are in Metres.

18

20 22 24 26 28 30 32 34 36 38

Disclosure Plan for Proposed Lot 499 (Restricted) on SP292396

Described as part of Lot 855 (Restricted) on SP279417 Existing Title Reference: 51016185

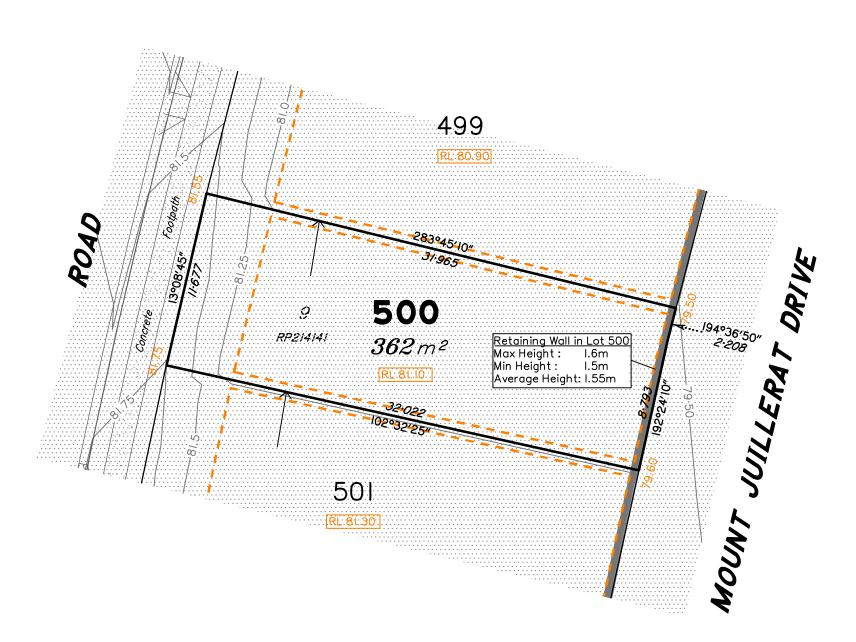
Locality of Redbank Plains

Level Datum: AHD der. Origin of Levels: PM161439 RL of Origin: 78.888 Contour Interval: 0.25m

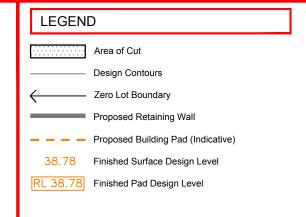
Scale @A3 1: 250







20 22 24 26 28 30 32 34 36 38



NOTES

This plan has been prepared from preliminary survey plan (SP292396) and engineering plans provided on the 16/01 & 15/02/2017 by ETS Engineering.

Lot 500 is restricted to the depth of 15.24 metres below the surface, as defined on the plan M3172.

Development Approval has been granted for Reconfiguration of a Lot for the proposed lot (Application 733/2016/CA)

Development Approval has not been granted for Operational Works for the proposed lot.

П		No.	by	Date	Description
	sens	Α	TBG	02/03/17	Original Issue
П	Issı				



Saunders Havill Group Pty Ltd ABN 24 144 972 949 Brisbane Fmerald Rockhampton head office 9 Thompson St Bowen Hills Q 4006 phone 1300 123 SHG web www.saundershavill.com

2

4

10

12

14

0

This Disclosure Plan is prepared for the sole purpose of satisfying the Disclosure requirements of the Land Sales Act and SHOULD NOT be used for any other purpose, particularly As-constructed purposes. This information is compiled from Design plans only, unless otherwise stated, and therefore is subject to final survey and construction of operational works.

16

Scale 1:250 - Lengths are in Metres.

18

Disclosure Plan for Proposed Lot 500 (Restricted) on SP292396

Described as part of Lot 855 (Restricted) on SP279417 Existing Title Reference: 51016185

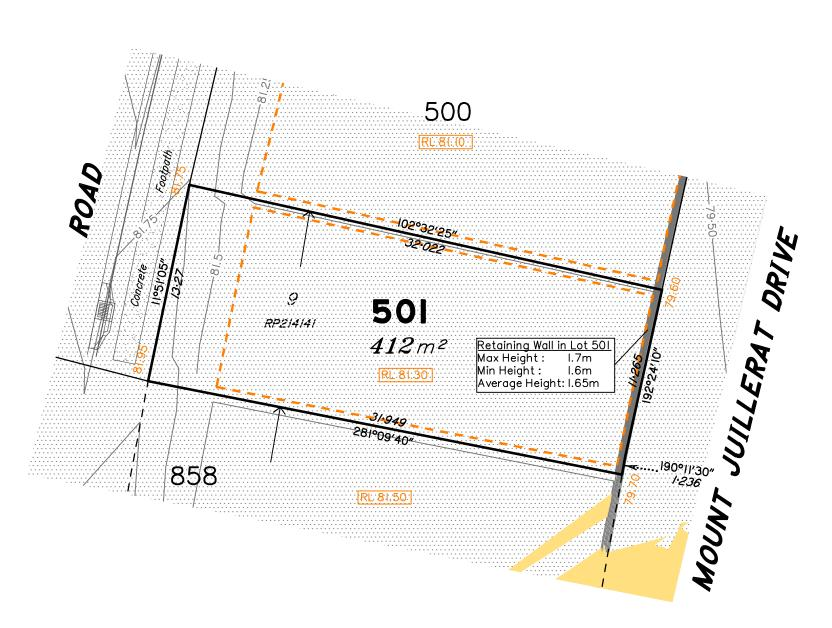
Locality of Redbank Plains

Level Datum: AHD der. Origin of Levels: PM161439 RL of Origin: 78.888 Contour Interval: 0.25m


Scale @A3 1: 250







20 22 24 26 28 30 32 34 36 38



NOTES

This plan has been prepared from preliminary survey plan (SP292396) and engineering plans provided on the 16/01 & 15/02/2017 by ETS Engineering.

Lot 501 is restricted to the depth of 15.24 metres below the surface, as defined on the plan M3172.

Development Approval has been granted for Reconfiguration of a Lot for the proposed lot (Application 733/2016/CA)

Development Approval has not been granted for Operational Works for the proposed lot.

	No.	by	Date	Description
es	Α	TBG	02/03/17	Original Issue
Issu				



Saunders Havill Group Pty Ltd ABN 24 144 972 949 Brisbane Fmerald Rockhampton head office 9 Thompson St Bowen Hills Q 4006 phone 1300 123 SHG web www.saundershavill.com

2

4

10

12

14

0

This Disclosure Plan is prepared for the sole purpose of satisfying the Disclosure requirements of the Land Sales Act and SHOULD NOT be used for any other purpose, particularly As-constructed purposes. This information is compiled from Design plans only, unless otherwise stated, and therefore is subject to final survey and construction of operational works.

16

Scale 1:250 - Lengths are in Metres.

18

Disclosure Plan for Proposed Lot 501 (Restricted) on SP292396

Described as part of Lot 855 (Restricted) on SP279417 Existing Title Reference: 51016185

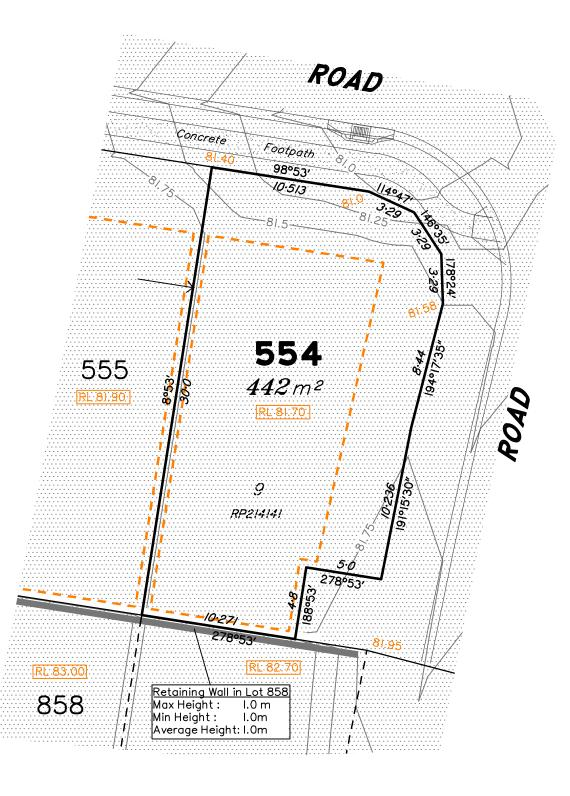
Locality of Redbank Plains

Level Datum: AHD der. Origin of Levels: PM161439 RL of Origin: 78.888 Contour Interval: 0.25m

Scale @A3 1: 250









Area of Cut

Design Contours Zero Lot Boundary

Proposed Retaining Wall

Proposed Building Pad (Indicative)

38.78 Finished Surface Design Level

RL 38.78 Finished Pad Design Level

NOTES

This plan has been prepared from preliminary survey plan (SP292396) and engineering plans provided on the 16/01 & 15/02/2017 by ETS Engineering.

Lot 554 is restricted to the depth of 15.24 metres below the surface, as defined on the plan M3172.

Development Approval has been granted for Reconfiguration of a Lot for the proposed lot (Application 733/2016/CA)

Development Approval has not been granted for Operational Works for the proposed lot.

Description A TBG 02/03/17 Original Issue



🏉 surveying 🏮 town planning 🗗 urban design 🗗 environmental management 🗗 landscape architecture

saunders

havill

Saunders Havill Group Pty Ltd ABN 24 144 972 949 Brisbane Fmerald Rockhampton head office 9 Thompson St Bowen Hills Q 4006 phone 1300 123 SHG web www.saundershavill.com

0

2

4

10

12

14

This Disclosure Plan is prepared for the sole purpose of satisfying the Disclosure requirements of the Land Sales Act and SHOULD NOT be used for any other purpose, particularly As-constructed purposes. This information is compiled from Design plans only, unless otherwise stated, and therefore is subject to final survey and construction of operational works.

16

Scale 1:250 - Lengths are in Metres.

18

20 22 24 26 28 30 32 34 36 38

Disclosure Plan for Proposed Lot 554 (Restricted) on SP292396

Described as part of Lot 855 (Restricted) on SP279417 Existing Title Reference: 51016185

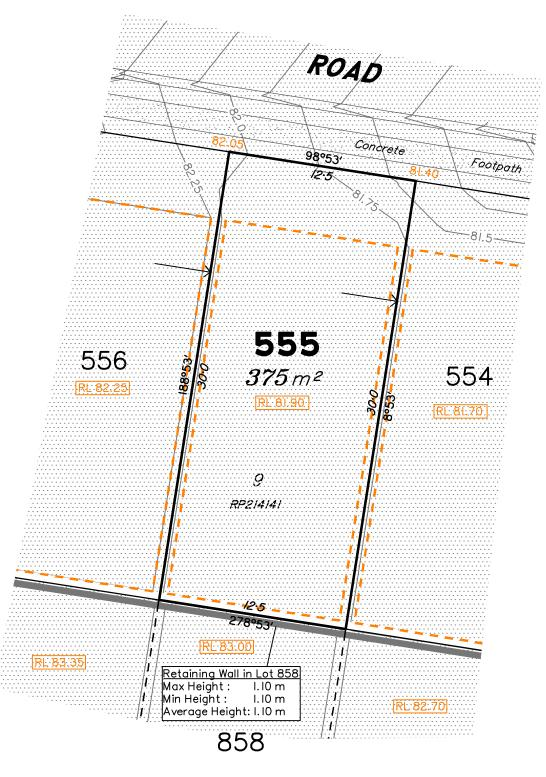
Locality of Redbank Plains

Level Datum: AHD der. Origin of Levels: PM161439 RL of Origin: 78.888 Contour Interval: 0.25m

Scale @A3 1: 250







Scale 1:250 - Lengths are in Metres. 18 20 22 24 26 28 30 32 34 36 38 10 12 14 16

LEGEND Area of Cut Design Contours Zero Lot Boundary Proposed Retaining Wall Proposed Building Pad (Indicative) 38.78 Finished Surface Design Level RL 38.78 Finished Pad Design Level

NOTES

This plan has been prepared from preliminary survey plan (SP292396) and engineering plans provided on the 16/01 & 15/02/2017 by ETS Engineering.

Lot 555 is restricted to the depth of 15.24 metres below the surface, as defined on the plan M3172.

Development Approval has been granted for Reconfiguration of a Lot for the proposed lot (Application 733/2016/CA)

Development Approval has not been granted for Operational Works for the proposed lot.

	No.	by	Date	Description
es	Α	TBG	02/03/17	Original Issue
Issu				



Saunders Havill Group Pty Ltd ABN 24 144 972 949 Brisbane - Emerald - Rockhampton head office 9 Thompson St Bowen Hills Q 4006 phone 1300 123 SHG web www.saundershavill.com

0

2

4

This Disclosure Plan is prepared for the sole purpose of satisfying the Disclosure requirements of the Land Sales Act and SHOULD NOT be used for any other purpose, particularly As-constructed purposes. This information is compiled from Design plans only, unless otherwise stated, and therefore is subject to final survey and construction of operational works.

Disclosure Plan for Proposed Lot 555 (Restricted) on SP292396

Described as part of Lot 855 (Restricted) on SP279417 Existing Title Reference: 51016185

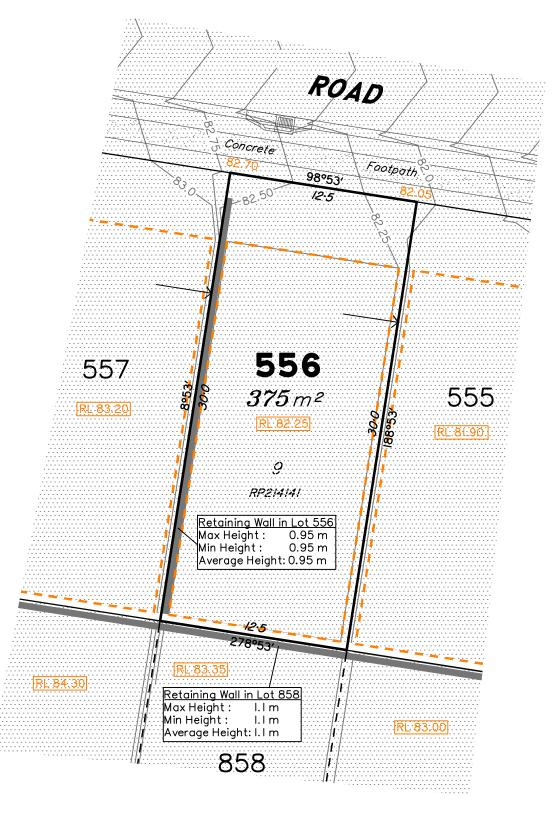
Locality of Redbank Plains

Level Datum: AHD der. Origin of Levels: PM161439 RL of Origin: 78.888 Contour Interval: 0.25m

Scale @A3 1: 250







Scale 1:250 - Lengths are in Metres.

2 4 6 8 10 12 14 16 18 20 22 24 26 28 30 32 34 36 38

LEGEND

Area of Cut

——— Design Contours

Zero Lot Boundary

Proposed Retaining Wall

Proposed Building Pad (Indicative)

38.78 Finished Surface Design Level

RL 38.78 Finished Pad Design Level

NOTES

This plan has been prepared from preliminary survey plan (SP292396) and engineering plans provided on the 16/01 & 15/02/2017 by ETS Engineering.

Lot 556 is restricted to the depth of 15.24 metres below the surface, as defined on the plan M3172.

Development Approval has been granted for Reconfiguration of a Lot for the proposed lot (Application 733/2016/CA)

Development Approval has not been granted for Operational Works for the proposed lot.

No. by Date Description

A TBG 02/03/17 Original Issue



Saunders Havill Group Pty Ltd ABN 24 144 972 949
Brisbane Emerald Rockhampton
head office 9 Thompson St Bowen Hills Q 4006
phone I300 I23 SHG web www.saundershavill.com

🏉 surveying 🏮 town planning 🗗 urban design 🗗 environmental management 🗗 landscape architecture

0

This Disclosure Plan is prepared for the sole purpose of satisfying the Disclosure requirements of the Land Sales Act and SHOULD NOT be used for any other purpose, particularly As-constructed purposes. This information is compiled from Design plans only, unless otherwise stated, and therefore is subject to final survey and construction of operational works.

Disclosure Plan for Proposed Lot 556 (Restricted) on SP292396

Described as part of Lot 855 (Restricted) on SP279417
Existing Title Reference: 51016185

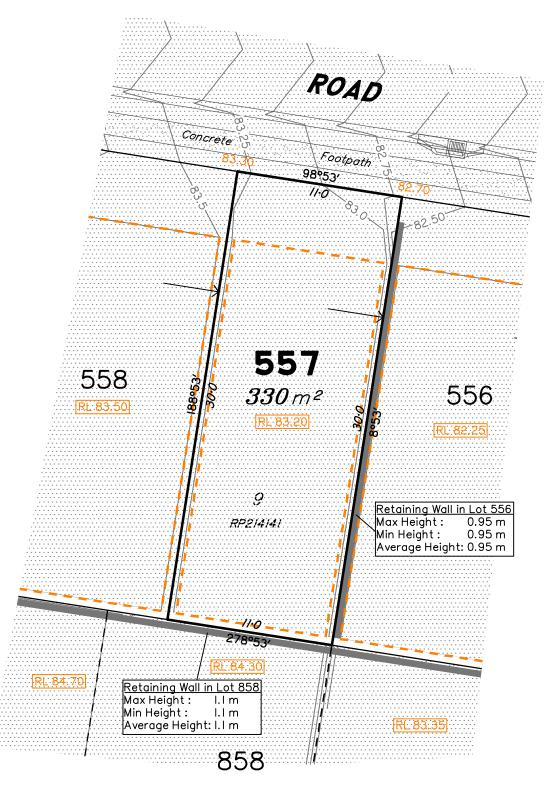
Locality of Redbank Plains

Level Datum: AHD der.
Origin of Levels: PM161439
RL of Origin: 78.888
Contour Interval: 0.25m

Scale @A3 1: 250







Scale 1:250 - Lengths are in Metres. 18 20 22 24 26 28 30 32 34 36 38 4 10 12 14 16

LEGEND

Area of Cut

Design Contours

Zero Lot Boundary

Proposed Retaining Wall Proposed Building Pad (Indicative)

38.78 Finished Surface Design Level

RL 38.78 Finished Pad Design Level

NOTES

This plan has been prepared from preliminary survey plan (SP292396) and engineering plans provided on the 16/01 & 15/02/2017 by ETS Engineering.

Lot 557 is restricted to the depth of 15.24 metres below the surface, as defined on the plan M3172.

Development Approval has been granted for Reconfiguration of a Lot for the proposed lot (Application 733/2016/CA)

Development Approval has not been granted for Operational Works for the proposed lot.

	No.	by	Date	Description
sens	Α	TBG	02/03/17	Original Issue
Iss				



Saunders Havill Group Pty Ltd ABN 24 144 972 949 Brisbane - Emerald - Rockhampton head office 9 Thompson St Bowen Hills Q 4006 phone 1300 123 SHG web www.saundershavill.com

0

2

This Disclosure Plan is prepared for the sole purpose of satisfying the Disclosure requirements of the Land Sales Act and SHOULD NOT be used for any other purpose, particularly As-constructed purposes. This information is compiled from Design plans only, unless otherwise stated, and therefore is subject to final survey and construction of operational works.

Disclosure Plan for Proposed Lot 557 (Restricted) on SP292396

Described as part of Lot 855 (Restricted) on SP279417 Existing Title Reference: 51016185

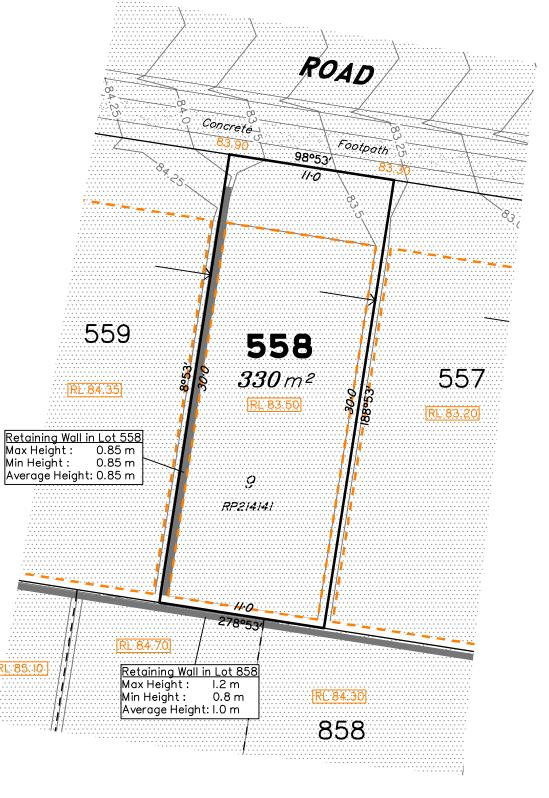
Locality of Redbank Plains

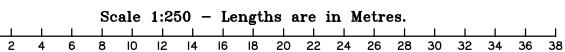
Level Datum: AHD der. Origin of Levels: PM161439 RL of Origin: 78.888 Contour Interval: 0.25m

Scale @A3 1: 250









LEGEND

Area of Cut

——— Design Contours

Zero Lot Boundary

Proposed Retaining Wall

- - Proposed Building Pad (Indicative)

38.78 Finished Surface Design Level

RL 38.78 Finished Pad Design Level

NOTES

This plan has been prepared from preliminary survey plan (SP292396) and engineering plans provided on the 16/01 & 15/02/2017 by ETS Engineering.

Lot 558 is restricted to the depth of 15.24 metres below the surface, as defined on the plan M3172.

Development Approval has been granted for Reconfiguration of a Lot for the proposed lot (Application 733/2016/CA)

Development Approval has not been granted for Operational Works for the proposed lot.

	No.	by	Date	Description
es	Α	TBG	02/03/17	Original Issue
Issu				



Saunders Havill Group Pty Ltd ABN 24 144 972 949
Brisbane Emerald Rockhampton
head office 9 Thompson St Bowen Hills Q 4006
phone 1300 123 SHG web www.saundershavill.com

🏉 surveying 🏮 town planning 🗗 urban design 🗗 environmental management 🗗 landscape architecture

0

This Disclosure Plan is prepared for the sole purpose of satisfying the Disclosure requirements of the Land Sales Act and SHOULD NOT be used for any other purpose, particularly As-constructed purposes. This information is compiled from Design plans only, unless otherwise stated, and therefore is subject to final survey and construction of operational works.

Disclosure Plan for Proposed Lot 558 (Restricted) on SP292396

Described as part of Lot 855 (Restricted) on SP279417
Existing Title Reference: 51016185

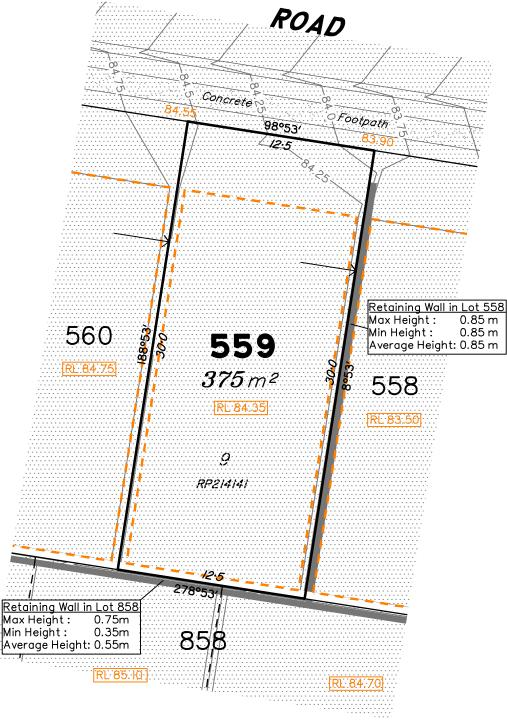
Locality of Redbank Plains

Level Datum: AHD der.
Origin of Levels: PM161439
RL of Origin: 78.888
Contour Interval: 0.25m

Scale @A3 1: 250







Retaining Wall in Lot 558 Max Height: 0.85 m

Scale 1:250 - Lengths are in Metres. 20 22 24 26 28 30 32 34 36 38 0 2 4 10 12 18 14 16

LEGEND Area of Cut Design Contours Zero Lot Boundary Proposed Retaining Wall Proposed Building Pad (Indicative)

> 38.78 Finished Surface Design Level RL 38.78 Finished Pad Design Level

NOTES

This plan has been prepared from preliminary survey plan (SP292396) and engineering plans provided on the 16/01 & 15/02/2017 by ETS Engineering.

Lot 559 is restricted to the depth of 15.24 metres below the surface, as defined on the plan M3172.

Development Approval has been granted for Reconfiguration of a Lot for the proposed lot (Application 733/2016/CA)

Development Approval has not been granted for Operational Works for the proposed lot.

	No.	by	Date	Description
es	Α	TBG	02/03/17	Original Issue
Issue				



Saunders Havill Group Pty Ltd ABN 24 144 972 949 Brisbane - Emerald - Rockhampton head office 9 Thompson St Bowen Hills Q 4006 phone 1300 123 SHG web www.saundershavill.com

This Disclosure Plan is prepared for the sole purpose of satisfying the Disclosure requirements of the Land Sales Act and SHOULD NOT be used for any other purpose, particularly As-constructed purposes. This information is compiled from Design plans only, unless otherwise stated, and therefore is subject to final survey and construction of operational works.

Disclosure Plan for Proposed Lot 559 (Restricted) on SP292396

Described as part of Lot 855 (Restricted) on SP279417 Existing Title Reference: 51016185

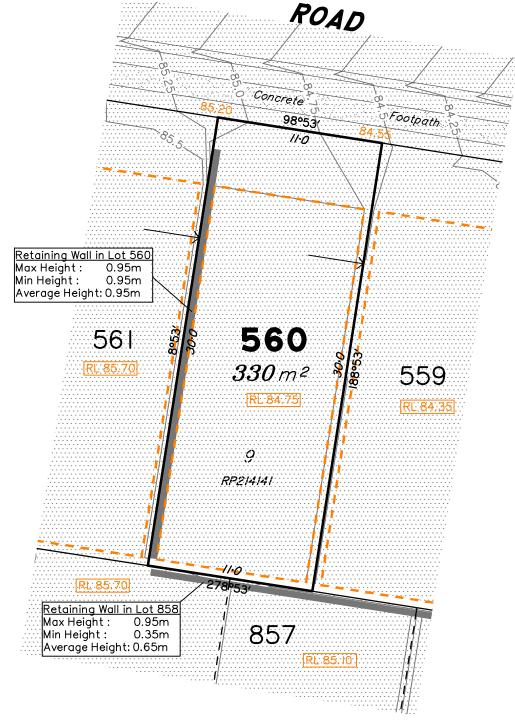
Locality of Redbank Plains

Level Datum: AHD der. Origin of Levels: PM161439 RL of Origin: 78.888 Contour Interval: 0.25m

Scale @A3 1: 250







Scale 1:250 - Lengths are in Metres. 20 22 24 26 28 30 32 34 36 38 0 2 4 10 12 18 14 16

LEGEND Area of Cut Design Contours Zero Lot Boundary Proposed Retaining Wall Proposed Building Pad (Indicative) 38.78 Finished Surface Design Level

RL 38.78 Finished Pad Design Level

NOTES

This plan has been prepared from preliminary survey plan (SP292396) and engineering plans provided on the 16/01 & 15/02/2017 by ETS Engineering.

Lot 560 is restricted to the depth of 15.24 metres below the surface, as defined on the plan M3172.

Development Approval has been granted for Reconfiguration of a Lot for the proposed lot (Application 733/2016/CA)

Development Approval has not been granted for Operational Works for the proposed lot.

	No.	. by Date		Description					
Se	Α	TBG	02/03/17	Original Issue					
ssue									



Saunders Havill Group Pty Ltd ABN 24 144 972 949 Brisbane Fmerald Rockhampton head office 9 Thompson St Bowen Hills Q 4006 phone 1300 123 SHG web www.saundershavill.com

This Disclosure Plan is prepared for the sole purpose of satisfying the Disclosure requirements of the Land Sales Act and SHOULD NOT be used for any other purpose, particularly As-constructed purposes. This information is compiled from Design plans only, unless otherwise stated, and therefore is subject to final survey and construction of operational works.

Disclosure Plan for Proposed Lot 560 (Restricted) on SP292396

Described as part of Lot 855 (Restricted) on SP279417 Existing Title Reference: 51016185

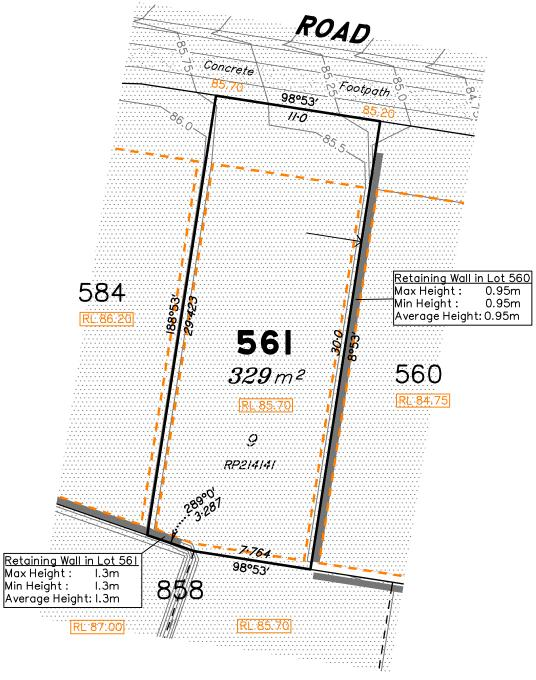
Locality of Redbank Plains

Level Datum: AHD der. Origin of Levels: PM161439 RL of Origin: 78.888 Contour Interval: 0.25m

Scale @A3 1: 250







No. by Date Description o A TBG 02/03/17 Original Issue

LEGEND

NOTES

ETS Engineering.

(Application 733/2016/CA)

Area of Cut

Design Contours

Zero Lot Boundary

Proposed Retaining Wall

Proposed Building Pad (Indicative)

This plan has been prepared from preliminary survey plan (SP292396) and engineering plans provided on the 16/01 & 15/02/2017 by

Lot 561 is restricted to the depth of 15.24 metres

below the surface, as defined on the plan M3172.

Development Approval has not been granted for

Development Approval has been granted for

Reconfiguration of a Lot for the proposed lot

Operational Works for the proposed lot.

38.78 Finished Surface Design Level

RL 38.78 Finished Pad Design Level



Saunders Havill Group Pty Ltd ABN 24 I44 972 949
Brisbane Emerald Rockhampton
head office 9 Thompson St Bowen Hills 0 4006
phone I300 I23 SHG web www.saundershavill.com

🏉 surveying 🏮 town planning 🗗 urban design 🗗 environmental management 🗗 landscape architecture

0

2

4

10

12

14

This Disclosure Plan is prepared for the sole purpose of satisfying the Disclosure requirements of the Land Sales Act and SHOULD NOT be used for any other purpose, particularly As-constructed purposes. This information is compiled from Design plans only, unless otherwise stated, and therefore is subject to final survey and construction of operational works.

16

Scale 1:250 - Lengths are in Metres.

18

20 22 24 26 28 30 32 34 36 38

Disclosure Plan for Proposed Lot 561 (Restricted) on SP292396

Described as part of Lot 855 (Restricted) on SP279417 Existing Title Reference: 51016185

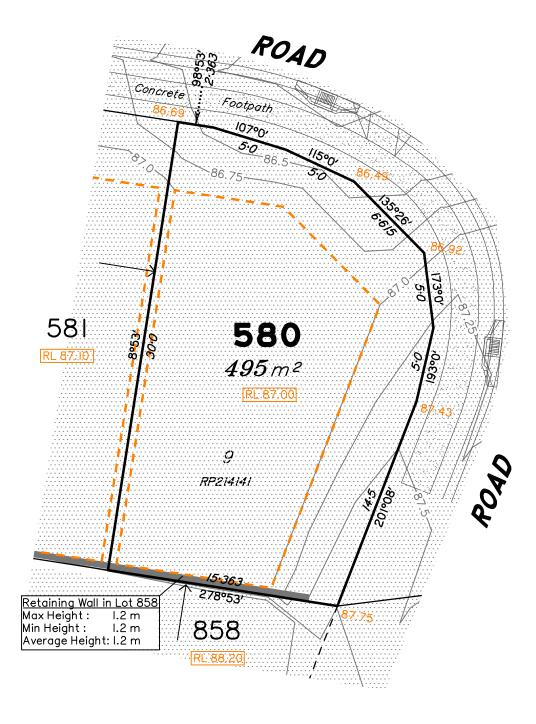
Locality of Redbank Plains

Level Datum: AHD der.
Origin of Levels: PM161439
RL of Origin: 78.888
Contour Interval: 0.25m

Scale @A3 1: 250







Area of Cut Design Contours Zero Lot Boundary Proposed Retaining Wall Proposed Building Pad (Indicative) 38.78 Finished Surface Design Level RL 38.78 Finished Pad Design Level

NOTES

This plan has been prepared from preliminary survey plan (SP292396) and engineering plans provided on the 16/01, 5/02/2017 & 02/03/2017 by ETS Engineering.

Lot 580 is restricted to the depth of 15.24 metres below the surface, as defined on the plan M3172.

Development Approval has been granted for Reconfiguration of a Lot for the proposed lot (Application 733/2016/CA)

Development Approval has not been granted for Operational Works for the proposed lot.

l		No.	by	Date	Description
Ŀ	es	Α	TBG	02/03/17	Original Issue
L	ssue				
ഥ	_				

Scale 1:250 - Lengths are in Metres.

0 2 4 6 8 10 12 14 16 18 20 22 24 26 28 30 32 34 36 38

saunders havill group

Saunders Havill Group Pty Ltd ABN 24 144 972 949
Brisbane Emerald Rockhampton
head office 9 Thompson St Bowen Hills Q 4006
phone 1300 123 SHG web www.saundershavill.com

🏉 surveying 🏮 town planning 🗗 urban design 🗗 environmental management 🗗 landscape architecture

This Disclosure Plan is prepared for the sole purpose of satisfying the Disclosure requirements of the Land Sales Act and SHOULD NOT be used for any other purpose, particularly As-constructed purposes. This information is compiled from Design plans only, unless otherwise stated, and therefore is subject to final survey and construction of operational works.

Disclosure Plan for Proposed Lot 580 (Restricted) on SP292396

Described as part of Lot 855 (Restricted) on SP279417
Existing Title Reference: 51016185

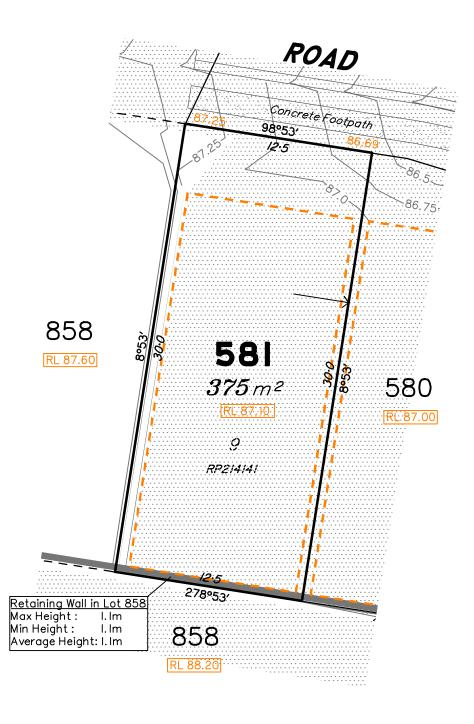
Locality of Redbank Plains

Level Datum: AHD der.
Origin of Levels: PM161439
RL of Origin: 78.888
Contour Interval: 0.25m

Scale @A3 1: 250







LEGEND

Area of Cut

——— Design Contours

Zero Lot Boundary

Proposed Retaining Wall

-- - Proposed Building Pad (Indicative)

38.78 Finished Surface Design Level

RL 38.78 Finished Pad Design Level


NOTES

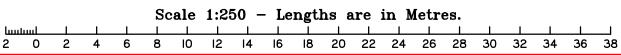
This plan has been prepared from preliminary survey plan (SP292396) and engineering plans provided on the 16/01 & 15/02/2017 by ETS Engineering.

Lot 581 is restricted to the depth of 15.24 metres below the surface, as defined on the plan M3172.

Development Approval has been granted for Reconfiguration of a Lot for the proposed lot (Application 733/2016/CA)

Development Approval has not been granted for Operational Works for the proposed lot.







Saunders Havill Group Pty Ltd ABN 24 144 972 949
Brisbane Emerald Rockhampton
head office 9 Thompson St Bowen Hills Q 4006
phone 1300 123 SHG web www.saundershavill.com

🏉 surveying 🏮 town planning 🗗 urban design 🗗 environmental management 🗗 landscape architecture

This Disclosure Plan is prepared for the sole purpose of satisfying the Disclosure requirements of the Land Sales Act and SHOULD NOT be used for any other purpose, particularly As-constructed purposes. This information is compiled from Design plans only, unless otherwise stated, and therefore is subject to final survey and construction of operational works.

Disclosure Plan for Proposed Lot 581 (Restricted) on SP292396

Described as part of Lot 855 (Restricted) on SP279417
Existing Title Reference: 51016185

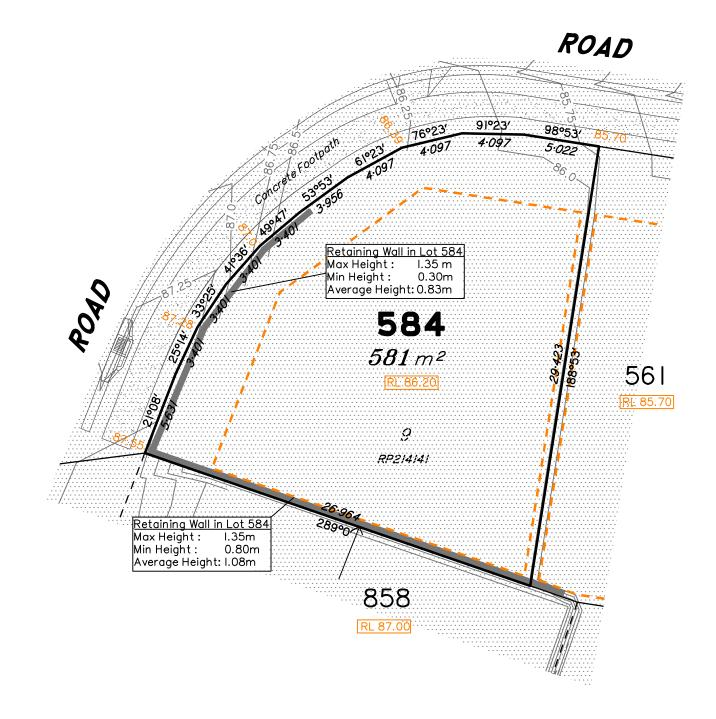
Locality of Redbank Plains

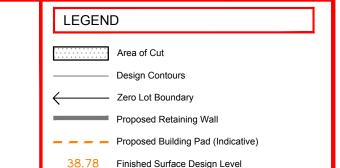
Level Datum: AHD der. Origin of Levels: PM161439 RL of Origin: 78.888 Contour Interval: 0.25m

Scale @A3 1: 250









RL 38.78 Finished Pad Design Level

NOTES

This plan has been prepared from preliminary survey plan (SP292396) and engineering plans provided on the 16/01 & 15/02/2017 by ETS Engineering.

Lot 584 is restricted to the depth of 15.24 metres below the surface, as defined on the plan M3172.

Development Approval has been granted for Reconfiguration of a Lot for the proposed lot (Application 733/2016/CA)

Development Approval has not been granted for Operational Works for the proposed lot.

					Sc	ale	1:25	50 -	- Le	ngt	hs a	re :	in M	[etr	es.					
لسيا	hil	1		1	1		1		1			1		1		1	1			
2	0	2	4	6	8	10	12	14	16	18	20	22	24	26	28	30	32	34	36	

	No.	by	Date	Description
S	Α	TBG	02/03/17	Original Issue
sne				
8				



Saunders Havill Group Pty Ltd ABN 24 144 972 949 Brisbane Fmerald Rockhampton head office 9 Thompson St Bowen Hills Q 4006 phone 1300 123 SHG web www.saundershavill.com

This Disclosure Plan is prepared for the sole purpose of satisfying the Disclosure requirements of the Land Sales Act and SHOULD NOT be used for any other purpose, particularly As-constructed purposes. This information is compiled from Design plans only, unless otherwise stated, and therefore is subject to final survey and construction of operational works.

Disclosure Plan for Proposed Lot 584 (Restricted) on SP292396

Described as part of Lot 855 (Restricted) on SP279417 Existing Title Reference: 51016185

Locality of Redbank Plains

Level Datum: AHD der. Origin of Levels: PM161439 RL of Origin: 78.888 Contour Interval: 0.25m

Scale @A3 1: 250