

www.morrisongeo.com.au

Brisbane Office Job Number: DL20/414A

Ref No: 17668 Author: R. Mitchell

7th May 2021

Shadforths Civil Pty Ltd 99 Sandalwood Lane Forest Glen 4556

ATTENTION: MR MICHAEL PRITCHARD

Email: Michael.Pritchard@shadcivil.com.au

Dear Sir,

RE: LOT 828

LEVEL ONE COMPLIANCE REPORT FOR EARTHWORKS FILL CONSTRUCTION EDENS CROSSING STAGE 15B

Earthworks filling operations were carried out on Lot 828 at the above Development to form a working platform to support a future residential building.

Early Earthworks were constructed by Shadforths (The Client) with Stage 15A works between November 2018 and July 2019.

Earthworks were constructed by Shadforths Civil (The Client) between January 2021 and April 2021.

This report should be read in conjunction with Morrison Geotechnic Report "17415 – DL20/414A Shadforths – Level One Compliance Report – Eden's Crossing Stage 15A Dated 5th February 2021 & with Morrison Geotechnic Report "17663 – DL20/414A Shadforths – Level One Compliance Report – Eden's Crossing Stage 15B Dated 5th May 2021.

The Brief from the Client for was limited to:

- Level One Inspection of the placement and compaction of fill materials in accordance with AS3798 2007 – "Guidelines on Earthworks for Commercial and Residential Developments"
- Relative Density Control Testing in accordance with AS1289 Testing of Soils for Engineering Purposes and at frequencies required in AS3798 Table 8.
- Ipswich City Council Specifications.
- Notes on KN Group Pty Ltd Civil Drawings.

Level One Inspections and Testing was carried out on the stripped ground surfaces and during the placement and compaction of fill materials. Field and laboratory testing included proof roll testing of the stripped surface and compaction testing.



A marked-up site plan shown the location of compaction testing is attached.

Fill constructed on Lot 828 has been observed to be placed and compacted in accordance with the Brief. The fill on Lot 828 can be termed as "Controlled Fill" in accordance with AS 2870-2011 "Residential Slabs and Footings".

This statement does not include any topsoil, which may have been placed for use as Lot dressing or any other subsequent earthworks after April 2021.

If there are any queries concerning the above please do not hesitate to contact this office, or alternatively send to my email at rmitchell@mgeo.com.au

Yours faithfully,

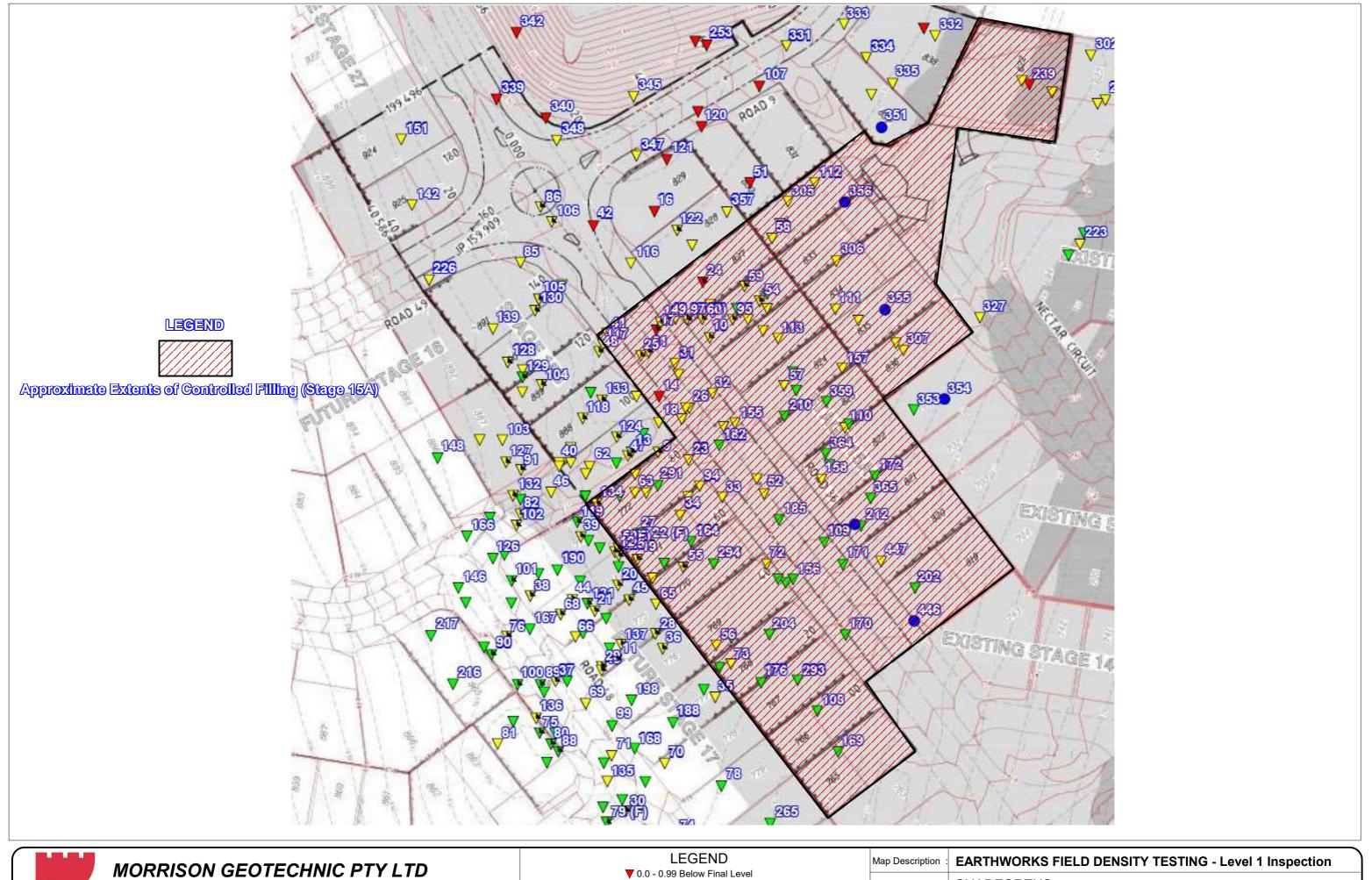
RHYS MITCHELL

For and on Behalf of

MORRISON GEOTECHNIC PTY LIMITED

Encl: Marked Up Site Pan

Ref: 17668 Shadforths





Unit 1/35 Limestone St, Darra 4076 Email: brisbanelab@morrisongeo.com.au

Ph: 3279 0900

Engineers: M.Ballard D.Dragun Geologists: R.Howchin Laboratory: M.Morrison & N.O'Haire ▼ 0.0 - 0.99 Below Final Level ▼ 1.0 - 1.99 Below Final Level

Map Description:	EARTHWORKS FIELD DENSITY TESTING - Level 1 Inspection					
Client :	SHADFORTH	S				
Project :	EDENS CROSSING STAGE 15A					
Project No :	DL20/414A	Drawing No :	DL20/414A-01	Scale :	Not to Scale	



www.morrisongeo.com.au

Brisbane Office Job Number: DL20/414A

Ref No: 17669 Author: R. Mitchell

7th May 2021

Shadforths Civil Pty Ltd 99 Sandalwood Lane Forest Glen 4556

ATTENTION: MR MICHAEL PRITCHARD

Email: Michael.Pritchard@shadcivil.com.au

Dear Sir,

RE: LOT 829

LEVEL ONE COMPLIANCE REPORT FOR EARTHWORKS FILL CONSTRUCTION EDENS CROSSING STAGE 15B

Earthworks filling operations were carried out on Lot 829 at the above Development to form a working platform to support a future residential building.

Early Earthworks were constructed by Shadforths (The Client) with Stage 15A works between November 2018 and July 2019.

Earthworks were constructed by Shadforths Civil (The Client) between January 2021 and April 2021.

This report should be read in conjunction with Morrison Geotechnic Report "17415 – DL20/414A Shadforths – Level One Compliance Report – Eden's Crossing Stage 15A Dated 5th February 2021 & with Morrison Geotechnic Report "17663 – DL20/414A Shadforths – Level One Compliance Report – Eden's Crossing Stage 15B Dated 5th May 2021.

The Brief from the Client for was limited to:

- Level One Inspection of the placement and compaction of fill materials in accordance with AS3798 2007 – "Guidelines on Earthworks for Commercial and Residential Developments"
- Relative Density Control Testing in accordance with AS1289 Testing of Soils for Engineering Purposes and at frequencies required in AS3798 Table 8.
- Ipswich City Council Specifications.
- Notes on KN Group Pty Ltd Civil Drawings.

Level One Inspections and Testing was carried out on the stripped ground surfaces and during the placement and compaction of fill materials. Field and laboratory testing included proof roll testing of the stripped surface and compaction testing.



A marked-up site plan shown the location of compaction testing is attached.

Fill constructed on Lot 829 has been observed to be placed and compacted in accordance with the Brief. The fill on Lot 829 can be termed as "Controlled Fill" in accordance with AS 2870-2011 "Residential Slabs and Footings".

This statement does not include any topsoil, which may have been placed for use as Lot dressing or any other subsequent earthworks after April 2021.

If there are any queries concerning the above please do not hesitate to contact this office, or alternatively send to my email at rmitchell@mgeo.com.au

Yours faithfully,


RHYS MITCHELL

For and on Behalf of

MORRISON GEOTECHNIC PTY LIMITED

Encl: Marked Up Site Plan

Ref: 17669 Shadforths





Unit 1/35 Limestone St, Darra 4076 Email: brisbanelab@morrisongeo.com.au

Ph: 3279 0900

Engineers: M.Ballard D.Dragun Geologists: R.Howchin Laboratory: M.Morrison & N.O'Haire ▼ 0.0 - 0.99 Below Final Level ▼ 1.0 - 1.99 Below Final Level

Map Description:	EARTHWORKS FIELD DENSITY TESTING - Level 1 Inspection					
Client :	SHADFORTH	S				
Project :	EDENS CROSSING STAGE 15A					
Project No :	DL20/414A	Drawing No :	DL20/414A-01	Scale :	Not to Scale	



www.morrisongeo.com.au

Brisbane Office Job Number: DL20/414A

Ref No: 17670 Author: R. Mitchell

7th May 2021

Shadforths Civil Pty Ltd 99 Sandalwood Lane Forest Glen 4556

ATTENTION: MR MICHAEL PRITCHARD

Email: Michael.Pritchard@shadcivil.com.au

Dear Sir,

RE: LOT 830

LEVEL ONE COMPLIANCE REPORT FOR EARTHWORKS FILL CONSTRUCTION EDENS CROSSING STAGE 15B

Earthworks filling operations were carried out on Lot 830 at the above Development to form a working platform to support a future residential building.

Early Earthworks were constructed by Shadforths (The Client) with Stage 15A works between November 2018 and July 2019.

Earthworks were constructed by Shadforths Civil (The Client) between January 2021 and April 2021.

This report should be read in conjunction with Morrison Geotechnic Report "17415 – DL20/414A Shadforths – Level One Compliance Report – Eden's Crossing Stage 15A Dated 5th February 2021 & with Morrison Geotechnic Report "17663 – DL20/414A Shadforths – Level One Compliance Report – Eden's Crossing Stage 15B Dated 5th May 2021.

The Brief from the Client for was limited to:

- Level One Inspection of the placement and compaction of fill materials in accordance with AS3798 2007 – "Guidelines on Earthworks for Commercial and Residential Developments"
- Relative Density Control Testing in accordance with AS1289 Testing of Soils for Engineering Purposes and at frequencies required in AS3798 Table 8.
- Ipswich City Council Specifications.
- Notes on KN Group Pty Ltd Civil Drawings.

Level One Inspections and Testing was carried out on the stripped ground surfaces and during the placement and compaction of fill materials. Field and laboratory testing included proof roll testing of the stripped surface and compaction testing.



A marked-up site plan shown the location of compaction testing is attached.

Fill constructed on Lot 830 has been observed to be placed and compacted in accordance with the Brief. The fill on Lot 830 can be termed as "Controlled Fill" in accordance with AS 2870-2011 "Residential Slabs and Footings".

This statement does not include any topsoil, which may have been placed for use as Lot dressing or any other subsequent earthworks after April 2021.

If there are any queries concerning the above please do not hesitate to contact this office, or alternatively send to my email at rmitchell@mgeo.com.au

Yours faithfully,


RHYS MITCHELL

For and on Behalf of

MORRISON GEOTECHNIC PTY LIMITED

Encl: Marked Up Site Plan

Ref: 17670 Shadforths Civil





Unit 1/35 Limestone St, Darra 4076 Email: brisbanelab@morrisongeo.com.au

Ph: 3279 0900

Engineers: M.Ballard D.Dragun Geologists: R.Howchin Laboratory: M.Morrison & N.O'Haire ▼ 0.0 - 0.99 Below Final Level ▼ 1.0 - 1.99 Below Final Level

Map Description:	EARTHWORKS FIELD DENSITY TESTING - Level 1 Inspection					
Client :	SHADFORTH	S				
Project :	EDENS CROSSING STAGE 15A					
Project No :	DL20/414A	Drawing No :	DL20/414A-01	Scale :	Not to Scale	



www.morrisongeo.com.au

Brisbane Office Job Number: DL20/414A

Ref No: 17671 Author: R. Mitchell

7th May 2021

Shadforths Civil Pty Ltd 99 Sandalwood Lane Forest Glen 4556

ATTENTION: MR MICHAEL PRITCHARD

Email: Michael.Pritchard@shadcivil.com.au

Dear Sir,

RE: LOT 831

LEVEL ONE COMPLIANCE REPORT FOR EARTHWORKS FILL CONSTRUCTION EDENS CROSSING STAGE 15B

Earthworks filling operations were carried out on Lot 831 at the above Development to form a working platform to support a future residential building.

Early Earthworks were constructed by Shadforths (The Client) with Stage 15A works between November 2018 and July 2019.

Earthworks were constructed by Shadforths Civil (The Client) between January 2021 and April 2021.

This report should be read in conjunction with Morrison Geotechnic Report "17415 – DL20/414A Shadforths – Level One Compliance Report – Eden's Crossing Stage 15A Dated 5th February 2021 & with Morrison Geotechnic Report "17663 – DL20/414A Shadforths – Level One Compliance Report – Eden's Crossing Stage 15B Dated 5th May 2021.

The Brief from the Client for was limited to:

- Level One Inspection of the placement and compaction of fill materials in accordance with AS3798 2007 – "Guidelines on Earthworks for Commercial and Residential Developments"
- Relative Density Control Testing in accordance with AS1289 Testing of Soils for Engineering Purposes and at frequencies required in AS3798 Table 8.
- Ipswich City Council Specifications.
- Notes on KN Group Pty Ltd Civil Drawings.

Level One Inspections and Testing was carried out on the stripped ground surfaces and during the placement and compaction of fill materials. Field and laboratory testing included proof roll testing of the stripped surface and compaction testing.





A marked-up site plan shown the location of compaction testing is attached.

Fill constructed on Lot 831 has been observed to be placed and compacted in accordance with the Brief. The fill on Lot 831 can be termed as "Controlled Fill" in accordance with AS 2870-2011 "Residential Slabs and Footings".

This statement does not include any topsoil, which may have been placed for use as Lot dressing or any other subsequent earthworks after April 2021.

If there are any queries concerning the above please do not hesitate to contact this office, or alternatively send to my email at rmitchell@mgeo.com.au

Yours faithfully,


RHYS MITCHELL

For and on Behalf of

MORRISON GEOTECHNIC PTY LIMITED

Encl: Marked Up Site Plan

Ref: 17671 Shadforths Civil **MORRISON GEOTECHNIC**





Unit 1/35 Limestone St, Darra 4076 Email: brisbanelab@morrisongeo.com.au

Ph: 3279 0900

Engineers: M.Ballard D.Dragun Geologists: R.Howchin Laboratory: M.Morrison & N.O'Haire ▼ 0.0 - 0.99 Below Final Level ▼ 1.0 - 1.99 Below Final Level

Map Description:	EARTHWORKS FIELD DENSITY TESTING - Level 1 Inspection					
Client :	SHADFORTH	S				
Project :	EDENS CROSSING STAGE 15A					
Project No :	DL20/414A	Drawing No :	DL20/414A-01	Scale :	Not to Scale	



www.morrisongeo.com.au

Brisbane Office Job Number: DL20/414A

Ref No: 17672 Author: R. Mitchell

7th May 2021

Shadforths Civil Pty Ltd 99 Sandalwood Lane Forest Glen 4556

ATTENTION: MR MICHAEL PRITCHARD

Email: Michael.Pritchard@shadcivil.com.au

Dear Sir,

RE: LOT 837

LEVEL ONE COMPLIANCE REPORT FOR EARTHWORKS FILL CONSTRUCTION EDENS CROSSING STAGE 15B

Earthworks filling operations were carried out on Lot 837 at the above Development to form a working platform to support a future residential building.

Early Earthworks were constructed by Shadforths (The Client) with Stage 15A works between November 2018 and July 2019.

Earthworks were constructed by Shadforths Civil (The Client) between January 2021 and April 2021.

This report should be read in conjunction with Morrison Geotechnic Report "17415 – DL20/414A Shadforths – Level One Compliance Report – Eden's Crossing Stage 15A Dated 5th February 2021 & with Morrison Geotechnic Report "17663 – DL20/414A Shadforths – Level One Compliance Report – Eden's Crossing Stage 15B Dated 5th May 2021.

The Brief from the Client for was limited to:

- Level One Inspection of the placement and compaction of fill materials in accordance with AS3798 2007 – "Guidelines on Earthworks for Commercial and Residential Developments"
- Relative Density Control Testing in accordance with AS1289 Testing of Soils for Engineering Purposes and at frequencies required in AS3798 Table 8.
- Ipswich City Council Specifications.
- Notes on KN Group Pty Ltd Civil Drawings.

Level One Inspections and Testing was carried out on the stripped ground surfaces and during the placement and compaction of fill materials. Field and laboratory testing included proof roll testing of the stripped surface and compaction testing.



A marked-up site plan shown the location of compaction testing is attached.

Fill constructed on Lot 837 has been observed to be placed and compacted in accordance with the Brief. The fill on Lot 837 can be termed as "Controlled Fill" in accordance with AS 2870-2011 "Residential Slabs and Footings".

This statement does not include any topsoil, which may have been placed for use as Lot dressing or any other subsequent earthworks after April 2021.

If there are any queries concerning the above please do not hesitate to contact this office, or alternatively send to my email at rmitchell@mgeo.com.au

Yours faithfully,


RHYS MITCHELL

For and on Behalf of

MORRISON GEOTECHNIC PTY LIMITED

Encl: Marked Up Site Plan

Ref: 17672 MOI Shadforths Civil





Unit 1/35 Limestone St, Darra 4076 Email: brisbanelab@morrisongeo.com.au

Ph: 3279 0900

Engineers: M.Ballard D.Dragun Geologists: R.Howchin Laboratory: M.Morrison & N.O'Haire ▼ 0.0 - 0.99 Below Final Level ▼ 1.0 - 1.99 Below Final Level

Map Description:	EARTHWORKS FIELD DENSITY TESTING - Level 1 Inspection					
Client :	SHADFORTH	S				
Project :	EDENS CROSSING STAGE 15A					
Project No :	DL20/414A	Drawing No :	DL20/414A-01	Scale :	Not to Scale	



www.morrisongeo.com.au

Brisbane Office Job Number: DL20/414A

Ref No: 17673 Author: R. Mitchell

7th May 2021

Shadforths Civil Pty Ltd 99 Sandalwood Lane Forest Glen 4556

ATTENTION: MR MICHAEL PRITCHARD

Email: Michael.Pritchard@shadcivil.com.au

Dear Sir,

RE: LOT 838

LEVEL ONE COMPLIANCE REPORT FOR EARTHWORKS FILL CONSTRUCTION EDENS CROSSING STAGE 15B

Earthworks filling operations were carried out on Lot 838 at the above Development to form a working platform to support a future residential building.

Early Earthworks were constructed by Shadforths (The Client) with Stage 15A works between November 2018 and July 2019.

Earthworks were constructed by Shadforths Civil (The Client) between January 2021 and April 2021.

This report should be read in conjunction with Morrison Geotechnic Report "17415 – DL20/414A Shadforths – Level One Compliance Report – Eden's Crossing Stage 15A Dated 5th February 2021 & with Morrison Geotechnic Report "17663 – DL20/414A Shadforths – Level One Compliance Report – Eden's Crossing Stage 15B Dated 5th May 2021.

The Brief from the Client for was limited to:

- Level One Inspection of the placement and compaction of fill materials in accordance with AS3798 2007 – "Guidelines on Earthworks for Commercial and Residential Developments"
- Relative Density Control Testing in accordance with AS1289 Testing of Soils for Engineering Purposes and at frequencies required in AS3798 Table 8.
- Ipswich City Council Specifications.
- Notes on KN Group Pty Ltd Civil Drawings.

Level One Inspections and Testing was carried out on the stripped ground surfaces and during the placement and compaction of fill materials. Field and laboratory testing included proof roll testing of the stripped surface and compaction testing.



A marked-up site plan shown the location of compaction testing is attached.

Fill constructed on Lot 838 has been observed to be placed and compacted in accordance with the Brief. The fill on Lot 838 can be termed as "Controlled Fill" in accordance with AS 2870-2011 "Residential Slabs and Footings".

This statement does not include any topsoil, which may have been placed for use as Lot dressing or any other subsequent earthworks after April 2021.

If there are any queries concerning the above please do not hesitate to contact this office, or alternatively send to my email at rmitchell@mgeo.com.au

Yours faithfully,


RHYS MITCHELL

For and on Behalf of

MORRISON GEOTECHNIC PTY LIMITED

Encl: Marked Up Site Plan

Ref: 17673 Shadforths Civil





Unit 1/35 Limestone St, Darra 4076 Email: brisbanelab@morrisongeo.com.au

Ph: 3279 0900

Engineers: M.Ballard D.Dragun Geologists: R.Howchin Laboratory: M.Morrison & N.O'Haire ▼ 0.0 - 0.99 Below Final Level ▼ 1.0 - 1.99 Below Final Level

Map Description:	EARTHWORKS FIELD DENSITY TESTING - Level 1 Inspection					
Client :	SHADFORTH	S				
Project :	EDENS CROSSING STAGE 15A					
Project No :	DL20/414A	Drawing No :	DL20/414A-01	Scale :	Not to Scale	



www.morrisongeo.com.au

Brisbane Office Job Number: DL20/414A

Ref No: 17674 Author: R. Mitchell

7th May 2021

Shadforths Civil Pty Ltd 99 Sandalwood Lane Forest Glen 4556

ATTENTION: MR MICHAEL PRITCHARD

Email: Michael.Pritchard@shadcivil.com.au

Dear Sir,

RE: LOT 888

LEVEL ONE COMPLIANCE REPORT FOR EARTHWORKS FILL CONSTRUCTION EDENS CROSSING STAGE 15B

Earthworks filling operations were carried out on Lot 888 at the above Development to form a working platform to support a future residential building.

Early Earthworks were constructed by Shadforths (The Client) with Stage 15A works between November 2018 and July 2019.

Earthworks were constructed by Shadforths Civil (The Client) between January 2021 and April 2021.

This report should be read in conjunction with Morrison Geotechnic Report "17415 – DL20/414A Shadforths – Level One Compliance Report – Eden's Crossing Stage 15A Dated 5th February 2021 & with Morrison Geotechnic Report "17663 – DL20/414A Shadforths – Level One Compliance Report – Eden's Crossing Stage 15B Dated 5th May 2021.

The Brief from the Client for was limited to:

- Level One Inspection of the placement and compaction of fill materials in accordance with AS3798 2007 – "Guidelines on Earthworks for Commercial and Residential Developments"
- Relative Density Control Testing in accordance with AS1289 Testing of Soils for Engineering Purposes and at frequencies required in AS3798 Table 8.
- Ipswich City Council Specifications.
- Notes on KN Group Pty Ltd Civil Drawings.

Level One Inspections and Testing was carried out on the stripped ground surfaces and during the placement and compaction of fill materials. Field and laboratory testing included proof roll testing of the stripped surface and compaction testing.



A marked-up site plan shown the location of compaction testing is attached.

Fill constructed on Lot 888 has been observed to be placed and compacted in accordance with the Brief. The fill on Lot 888 can be termed as "Controlled Fill" in accordance with AS 2870-2011 "Residential Slabs and Footings".

This statement does not include any topsoil, which may have been placed for use as Lot dressing or any other subsequent earthworks after April 2021.

If there are any queries concerning the above please do not hesitate to contact this office, or alternatively send to my email at rmitchell@mgeo.com.au

Yours faithfully,


RHYS MITCHELL

For and on Behalf of

MORRISON GEOTECHNIC PTY LIMITED

Encl: Marked Up Site Plan

Ref: 17674 Shadforths Civil





Unit 1/35 Limestone St, Darra 4076 Email: brisbanelab@morrisongeo.com.au

Ph: 3279 0900

Engineers: M.Ballard D.Dragun Geologists: R.Howchin Laboratory: M.Morrison & N.O'Haire ▼ 0.0 - 0.99 Below Final Level ▼ 1.0 - 1.99 Below Final Level

Map Description:	EARTHWORKS FIELD DENSITY TESTING - Level 1 Inspection					
Client :	SHADFORTH	S				
Project :	EDENS CROSSING STAGE 15A					
Project No :	DL20/414A	Drawing No :	DL20/414A-01	Scale :	Not to Scale	



www.morrisongeo.com.au

Brisbane Office Job Number: DL20/414A

Ref No: 17675 Author: R. Mitchell

7th May 2021

Shadforths Civil Pty Ltd 99 Sandalwood Lane Forest Glen 4556

ATTENTION: MR MICHAEL PRITCHARD

Email: Michael.Pritchard@shadcivil.com.au

Dear Sir,

RE: LOT 890

LEVEL ONE COMPLIANCE REPORT FOR EARTHWORKS FILL CONSTRUCTION EDENS CROSSING STAGE 15B

Earthworks filling operations were carried out on Lot 890 at the above Development to form a working platform to support a future residential building.

Early Earthworks were constructed by Shadforths (The Client) with Stage 15A works between November 2018 and July 2019.

Earthworks were constructed by Shadforths Civil (The Client) between January 2021 and April 2021.

This report should be read in conjunction with Morrison Geotechnic Report "17415 – DL20/414A Shadforths – Level One Compliance Report – Eden's Crossing Stage 15A Dated 5th February 2021 & with Morrison Geotechnic Report "17663 – DL20/414A Shadforths – Level One Compliance Report – Eden's Crossing Stage 15B Dated 5th May 2021.

The Brief from the Client for was limited to:

- Level One Inspection of the placement and compaction of fill materials in accordance with AS3798 2007 – "Guidelines on Earthworks for Commercial and Residential Developments"
- Relative Density Control Testing in accordance with AS1289 Testing of Soils for Engineering Purposes and at frequencies required in AS3798 Table 8.
- Ipswich City Council Specifications.
- Notes on KN Group Pty Ltd Civil Drawings.

Level One Inspections and Testing was carried out on the stripped ground surfaces and during the placement and compaction of fill materials. Field and laboratory testing included proof roll testing of the stripped surface and compaction testing.



A marked-up site plan shown the location of compaction testing is attached.

Fill constructed on Lot 890 has been observed to be placed and compacted in accordance with the Brief. The fill on Lot 890 can be termed as "Controlled Fill" in accordance with AS 2870-2011 "Residential Slabs and Footings".

This statement does not include any topsoil, which may have been placed for use as Lot dressing or any other subsequent earthworks after April 2021.

If there are any queries concerning the above please do not hesitate to contact this office, or alternatively send to my email at rmitchell@mgeo.com.au

Yours faithfully,


RHYS MITCHELL

For and on Behalf of

MORRISON GEOTECHNIC PTY LIMITED

Encl: Marked Up Site Plan

Ref: 17675 Shadforths Civil





Unit 1/35 Limestone St, Darra 4076 Email: brisbanelab@morrisongeo.com.au

Ph: 3279 0900

Engineers: M.Ballard D.Dragun Geologists: R.Howchin Laboratory: M.Morrison & N.O'Haire ▼ 0.0 - 0.99 Below Final Level ▼ 1.0 - 1.99 Below Final Level

Map Description:	EARTHWORKS FIELD DENSITY TESTING - Level 1 Inspection					
Client :	SHADFORTH	S				
Project :	EDENS CROSSING STAGE 15A					
Project No :	DL20/414A	Drawing No :	DL20/414A-01	Scale :	Not to Scale	



www.morrisongeo.com.au

Brisbane Office Job Number: DL20/414A

Ref No: 17676 Author: R. Mitchell

7th May 2021

Shadforths Civil Pty Ltd 99 Sandalwood Lane Forest Glen 4556

ATTENTION: MR MICHAEL PRITCHARD

Email: Michael.Pritchard@shadcivil.com.au

Dear Sir,

RE: LOT 891

LEVEL ONE COMPLIANCE REPORT FOR EARTHWORKS FILL CONSTRUCTION EDENS CROSSING STAGE 15B

Earthworks filling operations were carried out on Lot 891 at the above Development to form a working platform to support a future residential building.

Early Earthworks were constructed by Shadforths (The Client) with Stage 15A works between November 2018 and July 2019.

Earthworks were constructed by Shadforths Civil (The Client) between January 2021 and April 2021.

This report should be read in conjunction with Morrison Geotechnic Report "17415 – DL20/414A Shadforths – Level One Compliance Report – Eden's Crossing Stage 15A Dated 5th February 2021 & with Morrison Geotechnic Report "17663 – DL20/414A Shadforths – Level One Compliance Report – Eden's Crossing Stage 15B Dated 5th May 2021.

The Brief from the Client for was limited to:

- Level One Inspection of the placement and compaction of fill materials in accordance with AS3798 2007 – "Guidelines on Earthworks for Commercial and Residential Developments"
- Relative Density Control Testing in accordance with AS1289 Testing of Soils for Engineering Purposes and at frequencies required in AS3798 Table 8.
- Ipswich City Council Specifications.
- Notes on KN Group Pty Ltd Civil Drawings.

Level One Inspections and Testing was carried out on the stripped ground surfaces and during the placement and compaction of fill materials. Field and laboratory testing included proof roll testing of the stripped surface and compaction testing.



A marked-up site plan shown the location of compaction testing is attached.

Fill constructed on Lot 891 has been observed to be placed and compacted in accordance with the Brief. The fill on Lot 891 can be termed as "Controlled Fill" in accordance with AS 2870-2011 "Residential Slabs and Footings".

This statement does not include any topsoil, which may have been placed for use as Lot dressing or any other subsequent earthworks after April 2021.

If there are any queries concerning the above please do not hesitate to contact this office, or alternatively send to my email at rmitchell@mgeo.com.au

Yours faithfully,


RHYS MITCHELL

For and on Behalf of

MORRISON GEOTECHNIC PTY LIMITED

Encl: Marked Up Site Plan

Ref: 17676 Shadforths Civil





Unit 1/35 Limestone St, Darra 4076 Email: brisbanelab@morrisongeo.com.au

Ph: 3279 0900

Engineers: M.Ballard D.Dragun Geologists: R.Howchin Laboratory: M.Morrison & N.O'Haire ▼ 0.0 - 0.99 Below Final Level ▼ 1.0 - 1.99 Below Final Level

Map Description:	EARTHWORKS FIELD DENSITY TESTING - Level 1 Inspection					
Client :	SHADFORTH	S				
Project :	EDENS CROSSING STAGE 15A					
Project No :	DL20/414A	Drawing No :	DL20/414A-01	Scale :	Not to Scale	



www.morrisongeo.com.au

Brisbane Office Job Number: DL20/414A

Ref No: 17677 Author: R. Mitchell

7th May 2021

Shadforths Civil Pty Ltd 99 Sandalwood Lane Forest Glen 4556

ATTENTION: MR MICHAEL PRITCHARD

Email: Michael.Pritchard@shadcivil.com.au

Dear Sir,

RE: LOT 924

LEVEL ONE COMPLIANCE REPORT FOR EARTHWORKS FILL CONSTRUCTION EDENS CROSSING STAGE 15B

Earthworks filling operations were carried out on Lot 924 at the above Development to form a working platform to support a future residential building.

Early Earthworks were constructed by Shadforths (The Client) with Stage 15A works between November 2018 and July 2019.

Earthworks were constructed by Shadforths Civil (The Client) between January 2021 and April 2021.

This report should be read in conjunction with Morrison Geotechnic Report "17415 – DL20/414A Shadforths – Level One Compliance Report – Eden's Crossing Stage 15A Dated 5th February 2021 & with Morrison Geotechnic Report "17663 – DL20/414A Shadforths – Level One Compliance Report – Eden's Crossing Stage 15B Dated 5th May 2021.

The Brief from the Client for was limited to:

- Level One Inspection of the placement and compaction of fill materials in accordance with AS3798 2007 – "Guidelines on Earthworks for Commercial and Residential Developments"
- Relative Density Control Testing in accordance with AS1289 Testing of Soils for Engineering Purposes and at frequencies required in AS3798 Table 8.
- Ipswich City Council Specifications.
- Notes on KN Group Pty Ltd Civil Drawings.

Level One Inspections and Testing was carried out on the stripped ground surfaces and during the placement and compaction of fill materials. Field and laboratory testing included proof roll testing of the stripped surface and compaction testing.



A marked-up site plan shown the location of compaction testing is attached.

Fill constructed on Lot 924 has been observed to be placed and compacted in accordance with the Brief. The fill on Lot 924 can be termed as "Controlled Fill" in accordance with AS 2870-2011 "Residential Slabs and Footings".

This statement does not include any topsoil, which may have been placed for use as Lot dressing or any other subsequent earthworks after April 2021.

If there are any queries concerning the above please do not hesitate to contact this office, or alternatively send to my email at rmitchell@mgeo.com.au

Yours faithfully,


RHYS MITCHELL

For and on Behalf of

MORRISON GEOTECHNIC PTY LIMITED

Encl: Marked Up Site Plan

Ref: 17677 MORRISON GEOTECHNIC
Shadforths Civil





Unit 1/35 Limestone St, Darra 4076 Email: brisbanelab@morrisongeo.com.au

Ph: 3279 0900

Engineers: M.Ballard D.Dragun Geologists: R.Howchin Laboratory: M.Morrison & N.O'Haire ▼ 0.0 - 0.99 Below Final Level ▼ 1.0 - 1.99 Below Final Level

Map Description:	EARTHWORKS FIELD DENSITY TESTING - Level 1 Inspection					
Client :	SHADFORTH	S				
Project :	EDENS CROSSING STAGE 15A					
Project No :	DL20/414A	Drawing No :	DL20/414A-01	Scale :	Not to Scale	



www.morrisongeo.com.au

Brisbane Office Job Number: DL20/414A

Ref No: 17678 Author: R. Mitchell

7th May 2021

Shadforths Civil Pty Ltd 99 Sandalwood Lane Forest Glen 4556

ATTENTION: MR MICHAEL PRITCHARD

Email: Michael.Pritchard@shadcivil.com.au

Dear Sir,

RE: LOT 925

LEVEL ONE COMPLIANCE REPORT FOR EARTHWORKS FILL CONSTRUCTION EDENS CROSSING STAGE 15B

Earthworks filling operations were carried out on Lot 925 at the above Development to form a working platform to support a future residential building.

Early Earthworks were constructed by Shadforths (The Client) with Stage 15A works between November 2018 and July 2019.

Earthworks were constructed by Shadforths Civil (The Client) between January 2021 and April 2021.

This report should be read in conjunction with Morrison Geotechnic Report "17415 – DL20/414A Shadforths – Level One Compliance Report – Eden's Crossing Stage 15A Dated 5th February 2021 & with Morrison Geotechnic Report "17663 – DL20/414A Shadforths – Level One Compliance Report – Eden's Crossing Stage 15B Dated 5th May 2021.

The Brief from the Client for was limited to:

- Level One Inspection of the placement and compaction of fill materials in accordance with AS3798 2007 – "Guidelines on Earthworks for Commercial and Residential Developments"
- Relative Density Control Testing in accordance with AS1289 Testing of Soils for Engineering Purposes and at frequencies required in AS3798 Table 8.
- Ipswich City Council Specifications.
- Notes on KN Group Pty Ltd Civil Drawings.

Level One Inspections and Testing was carried out on the stripped ground surfaces and during the placement and compaction of fill materials. Field and laboratory testing included proof roll testing of the stripped surface and compaction testing.



A marked-up site plan shown the location of compaction testing is attached.

Fill constructed on Lot 925 has been observed to be placed and compacted in accordance with the Brief. The fill on Lot 925 can be termed as "Controlled Fill" in accordance with AS 2870-2011 "Residential Slabs and Footings".

This statement does not include any topsoil, which may have been placed for use as Lot dressing or any other subsequent earthworks after April 2021.

If there are any queries concerning the above please do not hesitate to contact this office, or alternatively send to my email at rmitchell@mgeo.com.au

Yours faithfully,


RHYS MITCHELL

For and on Behalf of

MORRISON GEOTECHNIC PTY LIMITED

Encl: Marked Up Site Plan

Ref: 17678 Shadforths Civil





Unit 1/35 Limestone St, Darra 4076 Email: brisbanelab@morrisongeo.com.au

Ph: 3279 0900

Engineers: M.Ballard D.Dragun Geologists: R.Howchin Laboratory: M.Morrison & N.O'Haire ▼ 0.0 - 0.99 Below Final Level ▼ 1.0 - 1.99 Below Final Level

Map Description:	EARTHWORKS FIELD DENSITY TESTING - Level 1 Inspection					
Client :	SHADFORTH	S				
Project :	EDENS CROSSING STAGE 15A					
Project No :	DL20/414A	Drawing No :	DL20/414A-01	Scale :	Not to Scale	