

# Area of Cut Area of Fill Design Contours 1-2 Depth of Fill Top of Batter Toe of Batter Retaining Wall RL XX.XX Preferred Earthworks Pad Level XX.XX Finished Surface Design Level Optional Built to Boundary Wall Sewer Line / Manhole Drainage Line / Pit

(Not all items in this legend may be relevant to the lot shown on this plan)  $% \left( \frac{1}{2}\right) =\frac{1}{2}\left( \frac{1}{2}\right) +\frac{1}{2}\left( \frac{1}{2}\right)$ 

# NOTES

This plan has been prepared from preliminary survey plan (SP331517) and engineering data provided on the 24/02/2022 by KN Group Pty Ltd.

Development approval was granted for this subdivision by the Ipswich City Council on 08/09/2020.

(Application No: 2098/2015/MAMC/B).

For updates to this approval visit www.ipswich.qld.gov.au

At the time of publication of the original issue of this plan, approval for operational works for the proposed lot, has not yet been granted by the relevant authorities.

A minimum of 1.0m of fill and capping is present on all Stage 27 lots. All fill shall be placed and compacted in a controlled manner under level 1 supervision and certification in accordance with A3798-2007.

Lot 906 is restricted to the depth of 18.288 metres from the surface, as defined by plan M3172.



	No.	by	Date	Chkd	Description
S	Α	TBG	12/05/22	CU	Original Issue
ssue					
<u>8</u>					



SCALE @ A3 1:200 - LENGTHS ARE IN METRES

2 0 2 4 6 8 10 12 14 16 18 20 22 2

saunders havill group

Saunders Havill Group Pty Ltd ABN 24 144 972 949
Brisbane Springfield Rockhampton
head office 9 Thompson St Bowen Hills 0 4006
phone I300 I23 SHG web www.saundershavill.com

phone I300 I23 SHG web www.saundershavill.com
surveying town planning urban design environmental management landscape architecture

This Disclosure Plan is prepared for the sole purpose of satisfying the Disclosure requirements of the Land Sales Act and SHOULD NOT be used for any other purpose, particularly as-constructed purposes. This information is compiled from design plans only, unless otherwise stated, and therefore is subject to final survey and construction of operational works.

# Disclosure Plan for Proposed Lot 906 (Restricted) on SP331517

Described as part of Lot 7001 (Restricted) on SP323159
Existing Title Reference: 51263431

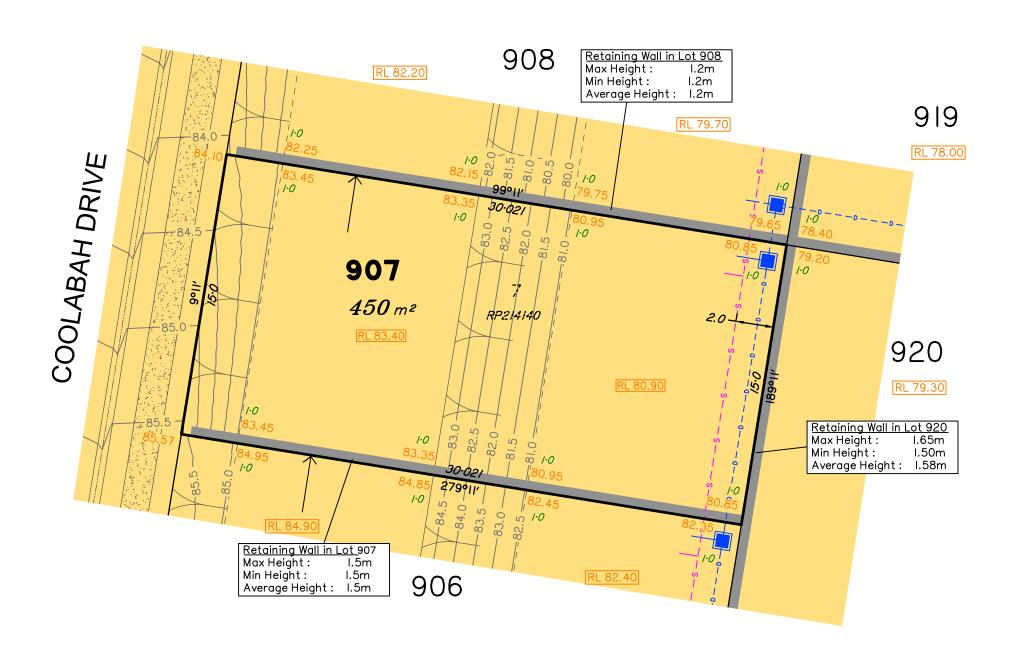
Locality of Redbank Plains (Ipswich City Council)

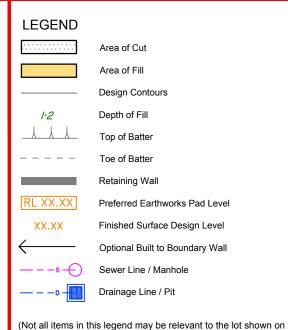
Level Datum: AHD der.
Origin of Levels: PM203676
RL of Origin: 74.071
Contour Interval: 0.5m

Scale @A3 1: 200









this plan)

This plan has been prepared from preliminary survey plan (SP331517) and engineering data provided on the 24/02/2022 by KN Group Pty Ltd.

Development approval was granted for this subdivision by the Ipswich City Council on 08/09/2020. (Application No: 2098/2015/MAMC/B).

For updates to this approval visit www.ipswich.qld.gov.au

At the time of publication of the original issue of this plan, approval for operational works for the proposed lot, has not yet been granted by the relevant authorities.

A minimum of 1.0m of fill and capping is present on all Stage 27 lots. All fill shall be placed and compacted in a controlled manner under level 1 supervision and certification in accordance with A3798-2007.

Lot 907 is restricted to the depth of 18.288 metres from the surface, as defined by plan M3172.



	No.	by	Date	Chkd	Description
္က	Α	TBG	12/05/22	CU	Original Issue
ssue					
<u></u>					
	Issues	_	A TDC	A TPC 12/05/22	A TPC 12/05/22 CU



SCALE @ A3 1:200 - LENGTHS ARE IN METRES 18



Saunders Havill Group Pty Ltd ABN 24 144 972 949 head office 9 Thompson St Bowen Hills Q 4006 phone 1300 123 SHG web www.saundershavill.com

Brisbane Springfield Rockhampton

This Disclosure Plan is prepared for the sole purpose of satisfying the Disclosure requirements of the Land Sales Act and SHOULD NOT be used for any other purpose, particularly as-constructed purposes. This information is compiled from design plans only, unless otherwise stated, and therefore is subject to final survey and construction of operational works.

# Disclosure Plan for Proposed Lot 907 (Restricted) on SP331517


Described as part of Lot 7001 (Restricted) on SP323159 Existing Title Reference: 51263431

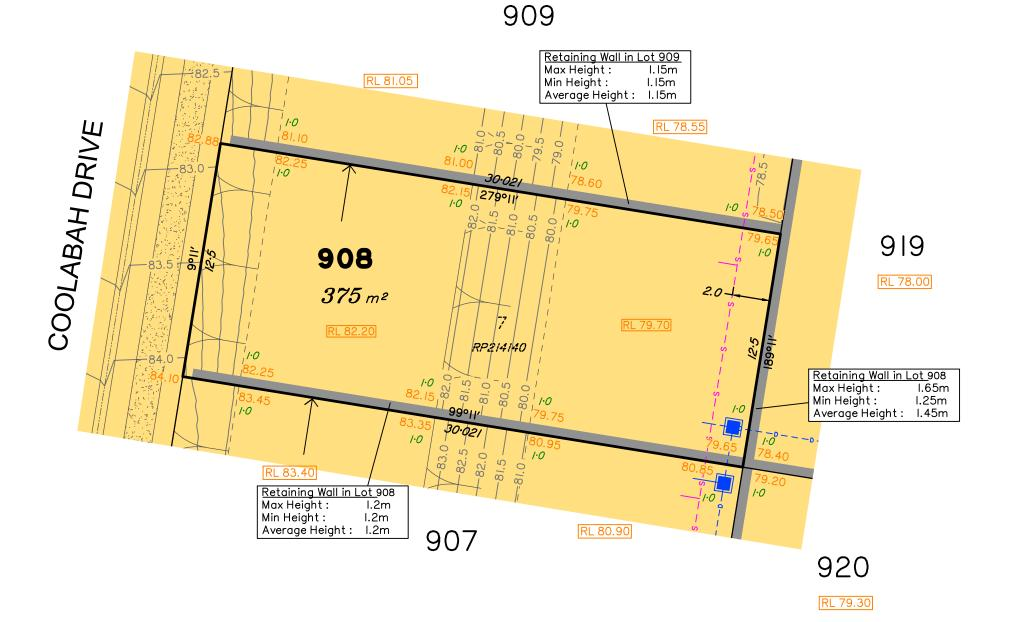
Locality of Redbank Plains (Ipswich City Council)

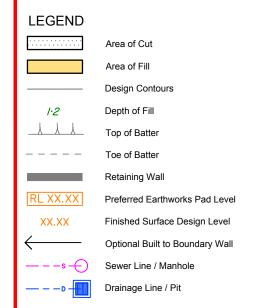
Level Datum: AHD der. Origin of Levels: PM203676 RL of Origin: 74.071 Contour Interval: 0.5m

Scale @A3 1: 200









(Not all items in this legend may be relevant to the lot shown on this  $\operatorname{plan})$ 

# NOTES

This plan has been prepared from preliminary survey plan (SP331517) and engineering data provided on the 24/02/2022 by KN Group Pty Ltd.

Development approval was granted for this subdivision by the Ipswich City Council on 08/09/2020. (Application No: 2098/2015/MAMC/B).

(Application No: 2098/2015/MAMC/B).
For updates to this approval visit www.ipswich.qld.gov.au

yet been granted by the relevant authorities.

At the time of publication of the original issue of this plan, approval for operational works for the proposed lot, has not

A minimum of 1.0m of fill and capping is present on all Stage 27 lots. All fill shall be placed and compacted in a controlled manner under level 1 supervision and certification in accordance with A3798-2007.

Lot 908 is restricted to the depth of 18.288 metres from the surface, as defined by plan M3172.



		No.	by	Date	Chkd	Description
ı	S	Α	TBG	12/05/22	CU	Original Issue
	sanss					
	<u>8</u>					



SCALE @ A3 1:200 - LENGTHS ARE IN METRES

saunders havill group

Saunders Havill Group Pty Ltd ABN 24 144 972 949
Brisbane Springfield Rockhampton
head office 9 Thompson St Bowen Hills Q 4006
phone I300 I23 SHG web www.saundershavill.com

surveying ø town planning ø urban design ø environmental management ø landscape architecture ø

This Disclosure Plan is prepared for the sole purpose of satisfying the Disclosure requirements of the Land Sales Act and SHOULD NOT be used for any other purpose, particularly as-constructed purposes. This information is compiled from design plans only, unless otherwise stated, and therefore is subject to final survey and construction of operational works.

# Disclosure Plan for Proposed Lot 908 (Restricted) on SP331517

Described as part of Lot 7001 (Restricted) on SP323159
Existing Title Reference: 51263431

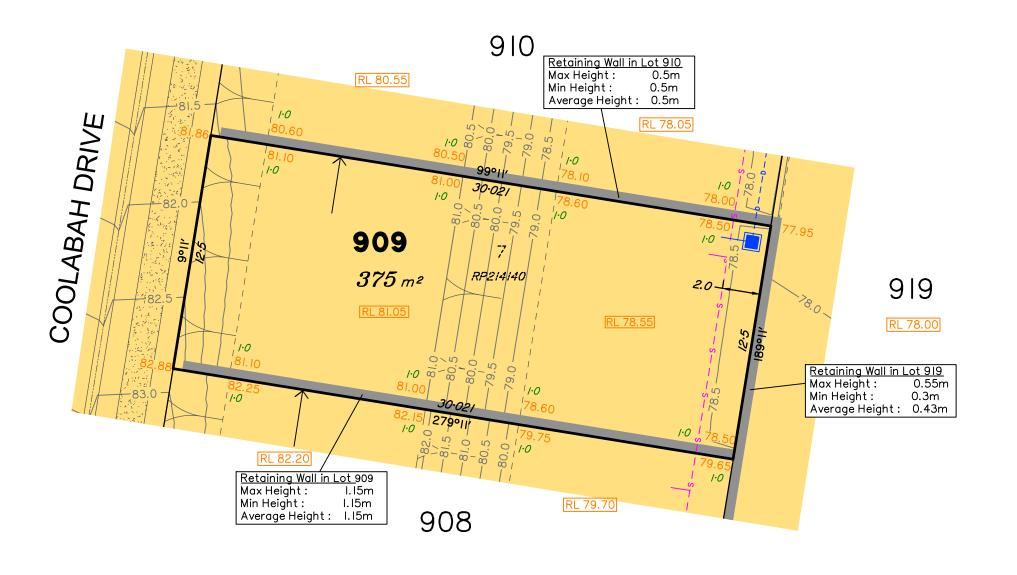
Locality of Redbank Plains (Ipswich City Council)

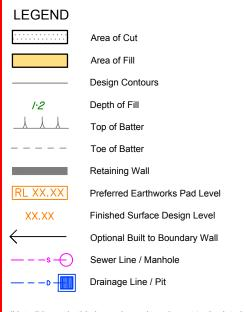
Level Datum: AHD der.
Origin of Levels: PM203676
RL of Origin: 74.071
Contour Interval: 0.5m

Scale @A3 1: 200









(Not all items in this legend may be relevant to the lot shown on this plan)

This plan has been prepared from preliminary survey plan (SP331517) and engineering data provided on the 24/02/2022 by KN Group Pty Ltd.

Development approval was granted for this subdivision by the Ipswich City Council on 08/09/2020. (Application No: 2098/2015/MAMC/B).

For updates to this approval visit www.ipswich.qld.gov.au

yet been granted by the relevant authorities.

At the time of publication of the original issue of this plan, approval for operational works for the proposed lot, has not

A minimum of 1.0m of fill and capping is present on all Stage 27 lots. All fill shall be placed and compacted in a controlled manner under level 1 supervision and certification in accordance with A3798-2007.

Lot 909 is restricted to the depth of 18.288 metres from the surface, as defined by plan M3172.



		No.	by	Date	Chkd	Description
	SS	Α	TBG	12/05/22	CU	Original Issue
	Issues					
ı						



SCALE @ A3 1:200 - LENGTHS ARE IN METRES 18

This Disclosure Plan is prepared for the sole purpose of satisfying

and construction of operational works.

🚺 🍠 saunders havill group

Saunders Havill Group Pty Ltd ABN 24 144 972 949 head office 9 Thompson St Bowen Hills Q 4006 phone 1300 123 SHG web www.saundershavill.com

🏿 surveying 🎜 town planning 🗗 urban design 🗗 environmental management 🗗 landscape architecture

the Disclosure requirements of the Land Sales Act and SHOULD NOT be used for any other purpose, particularly as-constructed Brisbane Springfield Rockhampton purposes. This information is compiled from design plans only, unless otherwise stated, and therefore is subject to final survey

Disclosure Plan for Proposed Lot 909 (Restricted) on SP331517

Described as part of Lot 7001 (Restricted) on SP323159 Existing Title Reference: 51263431

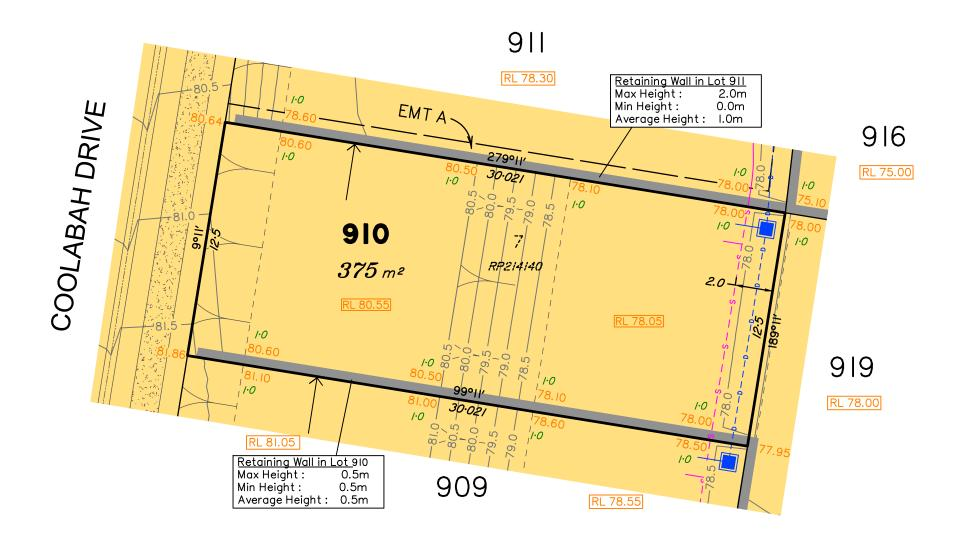
Locality of Redbank Plains (Ipswich City Council)

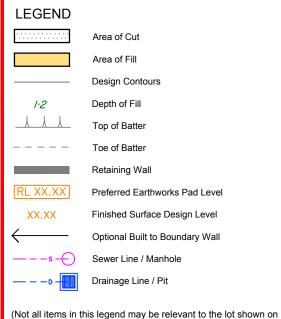
Level Datum: AHD der. Origin of Levels: PM203676 RL of Origin: 74.071 Contour Interval: 0.5m

Scale @A3 1: 200









this plan)

# **NOTES**

This plan has been prepared from preliminary survey plan (SP331517) and engineering data provided on the 24/02/2022 by KN Group Pty Ltd.

Development approval was granted for this subdivision by the Ipswich City Council on 08/09/2020. (Application No: 2098/2015/MAMC/B).

For updates to this approval visit www.ipswich.qld.gov.au

At the time of publication of the original issue of this plan, approval for operational works for the proposed lot, has not yet been granted by the relevant authorities.

A minimum of 1.0m of fill and capping is present on all Stage 27 lots. All fill shall be placed and compacted in a controlled manner under level 1 supervision and certification in accordance with A3798-2007.

Lot 910 is restricted to the depth of 18.288 metres from the surface, as defined by plan M3172.



	No.	by	Date	Chkd	Description
S	Α	TBG	12/05/22	CU	Original Issue
Issues					



SCALE @ A3 1:200 - LENGTHS ARE IN METRES 18

This Disclosure Plan is prepared for the sole purpose of satisfying

🏮 🍠 saunders havill group ■ surveying ■ town planning ■ urban design ■ environmental management ■ landscape architecture

Saunders Havill Group Pty Ltd ABN 24 144 972 949 Brisbane Springfield Rockhampton head office 9 Thompson St Bowen Hills Q 4006 phone 1300 123 SHG web www.saundershavill.com

the Disclosure requirements of the Land Sales Act and SHOULD NOT be used for any other purpose, particularly as-constructed purposes. This information is compiled from design plans only, unless otherwise stated, and therefore is subject to final survey and construction of operational works.

# Disclosure Plan for Proposed Lot 910 (Restricted) on SP331517

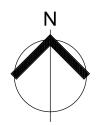
Described as part of Lot 7001 (Restricted) on SP323159 Existing Title Reference: 51263431

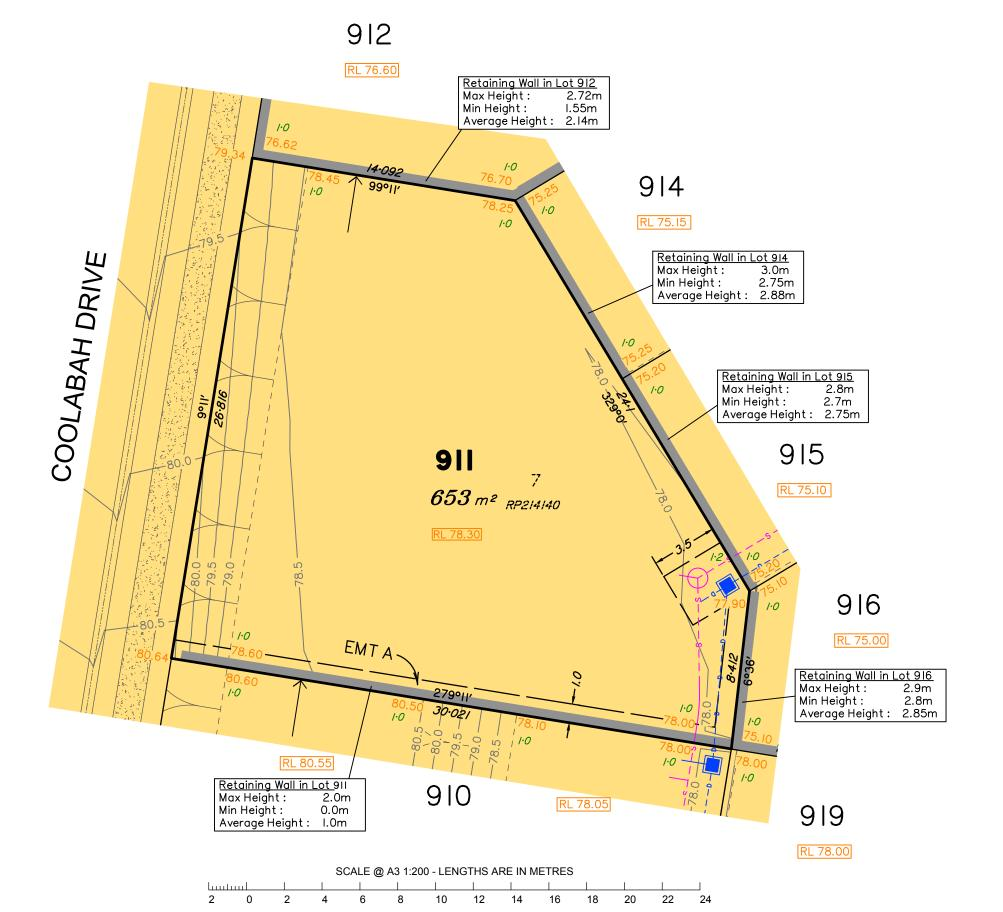
Locality of Redbank Plains (Ipswich City Council)


Level Datum: AHD der. Origin of Levels: PM203676 RL of Origin: 74.071 Contour Interval: 0.5m

Scale @A3 1: 200









Depth of Fill Top of Batter

Toe of Batter Retaining Wall

Preferred Earthworks Pad Level

Finished Surface Design Level Optional Built to Boundary Wall

Drainage Line / Pit

Sewer Line / Manhole

(Not all items in this legend may be relevant to the lot shown on this plan)

This plan has been prepared from preliminary survey plan (SP331517) and engineering data provided on the 24/02/2022 by KN Group Pty Ltd.

Development approval was granted for this subdivision by the Ipswich City Council on 08/09/2020. (Application No: 2098/2015/MAMC/B).

For updates to this approval visit www.ipswich.qld.gov.au

At the time of publication of the original issue of this plan, approval for operational works for the proposed lot, has not yet been granted by the relevant authorities.

A minimum of 1.0m of fill and capping is present on all Stage 27 lots. All fill shall be placed and compacted in a controlled manner under level 1 supervision and certification in accordance with A3798-2007.

Lot 911 is restricted to the depth of 18.288 metres from the surface, as defined by plan M3172.

Lot 911 contains Easement A on SP331517 for services benefiting Urban Utilities.



	No.	by	Date	Chkd	Description
S	Α	TBG	12/05/22	CU	Original Issue
ssne					



STAGE 27

**CROSSING** 

Saunders Havill Group Pty Ltd ABN 24 144 972 949 Brisbane Springfield Rockhampton head office 9 Thompson St Bowen Hills Q 4006 phone 1300 123 SHG web www.saundershavill.com

This Disclosure Plan is prepared for the sole purpose of satisfying the Disclosure requirements of the Land Sales Act and SHOULD NOT be used for any other purpose, particularly as-constructed purposes. This information is compiled from design plans only, unless otherwise stated, and therefore is subject to final survey and construction of operational works.

# Disclosure Plan for Proposed Lot 911 (Restricted) on SP331517


Described as part of Lot 7001 (Restricted) on SP323159 Existing Title Reference: 51263431

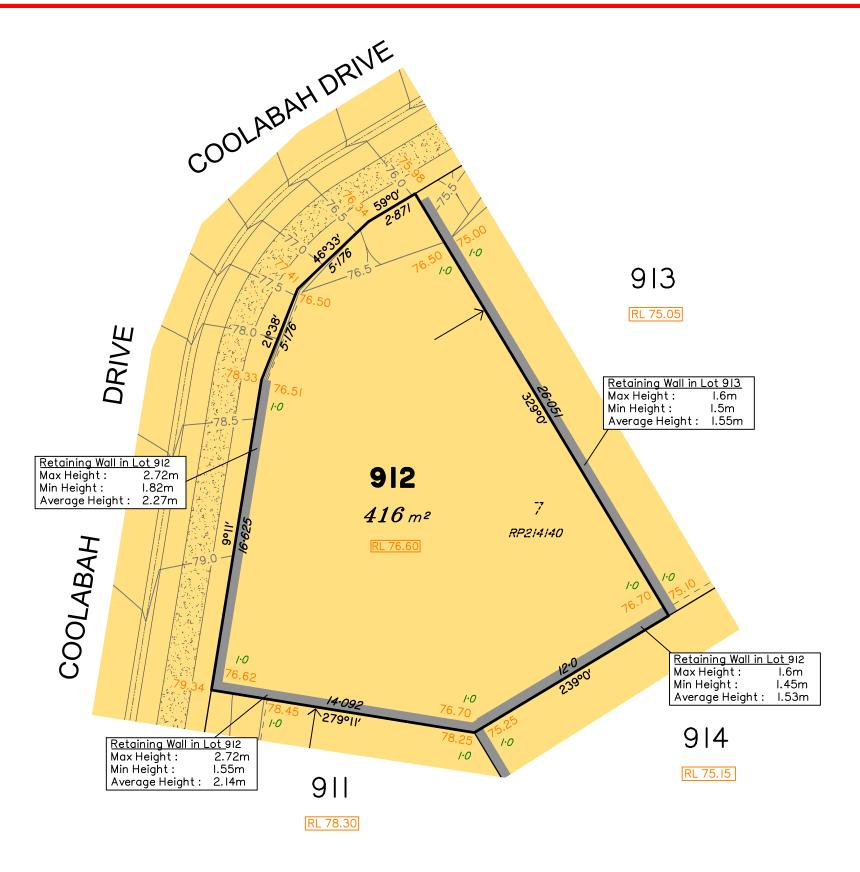
Locality of Redbank Plains (Ipswich City Council)

Level Datum: AHD der. Origin of Levels: PM203676 RL of Origin: 74.071 Contour Interval: 0.5m

Scale @A3 1: 200









SCALE @ A3 1:200 - LENGTHS ARE IN METRES 18

# Disclosure Plan for Proposed Lot 912 (Restricted) on SP331517

Described as part of Lot 7001 (Restricted) on SP323159 Existing Title Reference: 51263431

Locality of Redbank Plains (Ipswich City Council)

Level Datum: AHD der. Origin of Levels: PM203676 RL of Origin: 74.071

Contour Interval: 0.5m Scale @A3 1: 200

**LEGEND** 

Area of Cut Area of Fill **Design Contours** Depth of Fill Top of Batter Toe of Batter Retaining Wall

Preferred Earthworks Pad Level Finished Surface Design Level Optional Built to Boundary Wall

Sewer Line / Manhole Drainage Line / Pit

(Not all items in this legend may be relevant to the lot shown on

This plan has been prepared from preliminary survey plan

Development approval was granted for this subdivision by

For updates to this approval visit www.ipswich.qld.gov.au

At the time of publication of the original issue of this plan, approval for operational works for the proposed lot, has not

A minimum of 1.0m of fill and capping is present on all Stage 27 lots. All fill shall be placed and compacted in a controlled manner under level 1 supervision and certification

Lot 912 is restricted to the depth of 18.288 metres from the

PEET

(SP331517) and engineering data provided on the

24/02/2022 by KN Group Pty Ltd.

in accordance with A3798-2007.

surface, as defined by plan M3172.

No. by Date Chkd Description A TBG 12/05/22 CU Original Issue

the Ipswich City Council on 08/09/2020.

yet been granted by the relevant authorities.

(Application No: 2098/2015/MAMC/B).



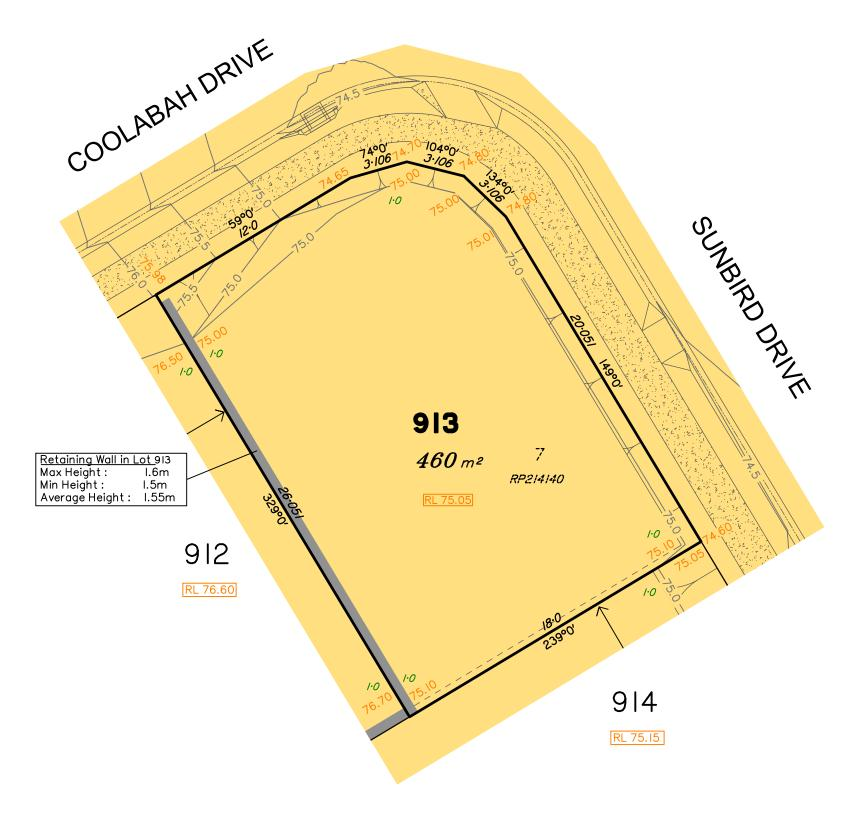
Saunders Havill Group Pty Ltd ABN 24 144 972 949 Brisbane Springfield Rockhampton head office 9 Thompson St Bowen Hills Q 4006 phone 1300 123 SHG web www.saundershavill.com

■ surveying ■ town planning ■ urban design ■ environmental management ■ landscape architecture

This Disclosure Plan is prepared for the sole purpose of satisfying the Disclosure requirements of the Land Sales Act and SHOULD NOT be used for any other purpose, particularly as-constructed purposes. This information is compiled from design plans only, unless otherwise stated, and therefore is subject to final survey and construction of operational works.









Area of Fill

Area of Cut

**Design Contours** 

Depth of Fill

Top of Batter Toe of Batter

Retaining Wall

Preferred Earthworks Pad Level Finished Surface Design Level



Optional Built to Boundary Wall



Sewer Line / Manhole Drainage Line / Pit



(Not all items in this legend may be relevant to the lot shown on

This plan has been prepared from preliminary survey plan (SP331517) and engineering data provided on the 24/02/2022 by KN Group Pty Ltd.

Development approval was granted for this subdivision by the Ipswich City Council on 08/09/2020. (Application No: 2098/2015/MAMC/B). For updates to this approval visit www.ipswich.qld.gov.au

At the time of publication of the original issue of this plan, approval for operational works for the proposed lot, has not

A minimum of 1.0m of fill and capping is present on all Stage 27 lots. All fill shall be placed and compacted in a controlled manner under level 1 supervision and certification in accordance with A3798-2007.

yet been granted by the relevant authorities.

Lot 913 is restricted to the depth of 18.288 metres from the surface, as defined by plan M3172.



	No.	by	Date	Chkd	Description
S	Α	TBG	12/05/22	CU	Original Issue
ssne					
<u>s</u>					



SCALE @ A3 1:200 - LENGTHS ARE IN METRES 18

🏮 🍠 saunders havill group

Saunders Havill Group Pty Ltd ABN 24 144 972 949 Brisbane Springfield Rockhampton head office 9 Thompson St Bowen Hills Q 4006 phone 1300 123 SHG web www.saundershavill.com

■ surveying ■ town planning ■ urban design ■ environmental management ■ landscape architecture

This Disclosure Plan is prepared for the sole purpose of satisfying the Disclosure requirements of the Land Sales Act and SHOULD NOT be used for any other purpose, particularly as-constructed purposes. This information is compiled from design plans only, unless otherwise stated, and therefore is subject to final survey and construction of operational works.

# Disclosure Plan for Proposed Lot 913 (Restricted) on SP331517


Described as part of Lot 7001 (Restricted) on SP323159 Existing Title Reference: 51263431

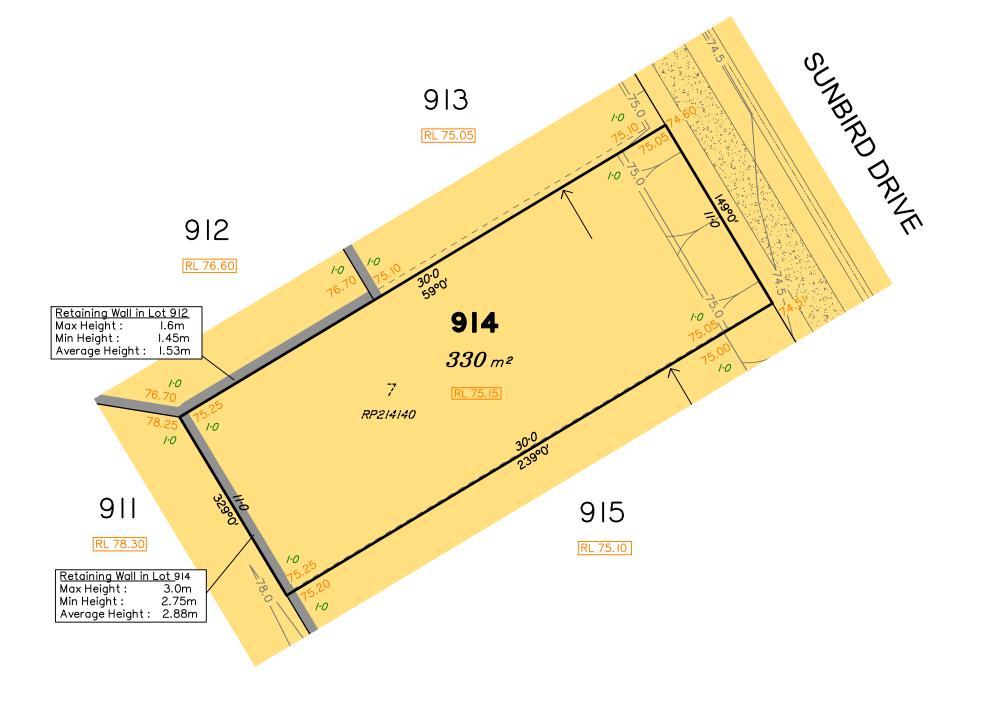
Locality of Redbank Plains (Ipswich City Council)

Level Datum: AHD der. Origin of Levels: PM203676 RL of Origin: 74.071 Contour Interval: 0.5m

Scale @A3 1: 200









Area of Cut

Area of Fill

**Design Contours** 

Top of Batter

Depth of Fill

Toe of Batter

Retaining Wall

Preferred Earthworks Pad Level

Finished Surface Design Level

Sewer Line / Manhole Drainage Line / Pit

(Not all items in this legend may be relevant to the lot shown on this plan)

Optional Built to Boundary Wall

# **NOTES**

This plan has been prepared from preliminary survey plan (SP331517) and engineering data provided on the 24/02/2022 by KN Group Pty Ltd.

Development approval was granted for this subdivision by the Ipswich City Council on 08/09/2020. (Application No: 2098/2015/MAMC/B).

For updates to this approval visit www.ipswich.qld.gov.au

At the time of publication of the original issue of this plan, approval for operational works for the proposed lot, has not yet been granted by the relevant authorities.

A minimum of 1.0m of fill and capping is present on all Stage 27 lots. All fill shall be placed and compacted in a controlled manner under level 1 supervision and certification in accordance with A3798-2007.

Lot 914 is restricted to the depth of 18.288 metres from the surface, as defined by plan M3172.

# PEET

ľ		No.	by	Date	Chkd	Description
	S	Α	TBG	12/05/22	CU	Original Issue
	Issues					
	-					



**CROSSING** 

Saunders Havill Group Pty Ltd ABN 24 144 972 949 Brisbane Springfield Rockhampton

head office 9 Thompson St Bowen Hills Q 4006 phone 1300 123 SHG web www.saundershavill.com ■ surveying ■ town planning ■ urban design ■ environmental management ■ landscape architecture

This Disclosure Plan is prepared for the sole purpose of satisfying the Disclosure requirements of the Land Sales Act and SHOULD NOT be used for any other purpose, particularly as-constructed purposes. This information is compiled from design plans only, unless otherwise stated, and therefore is subject to final survey and construction of operational works.

SCALE @ A3 1:200 - LENGTHS ARE IN METRES

18

# Disclosure Plan for Proposed Lot 914 (Restricted) on SP331517

Described as part of Lot 7001 (Restricted) on SP323159 Existing Title Reference: 51263431

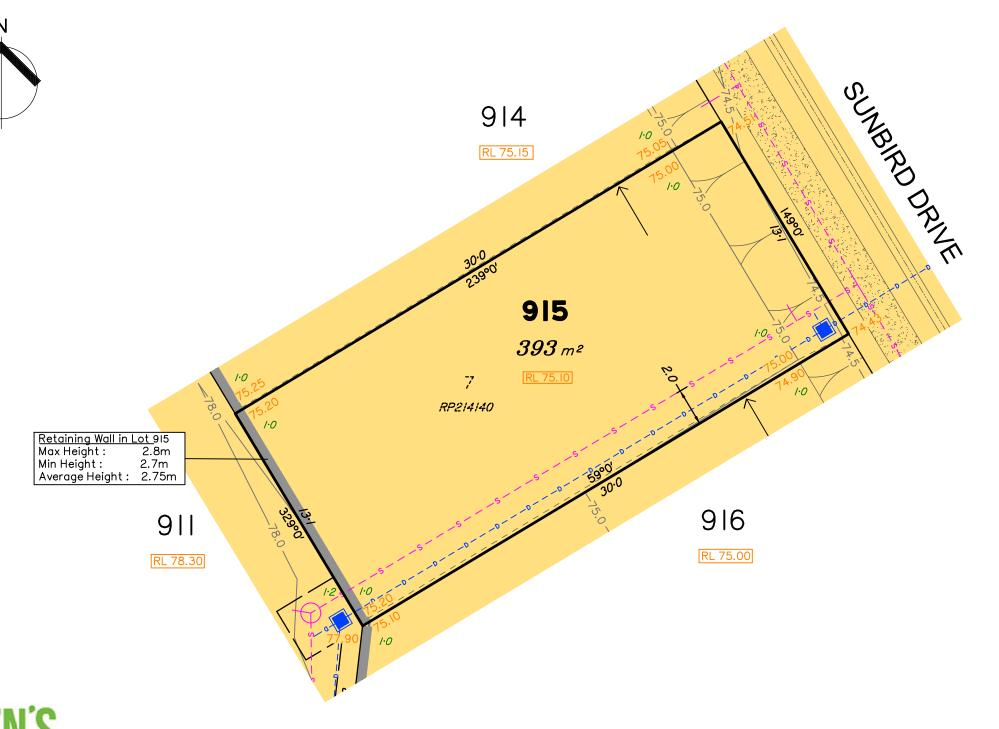
Locality of Redbank Plains (Ipswich City Council)

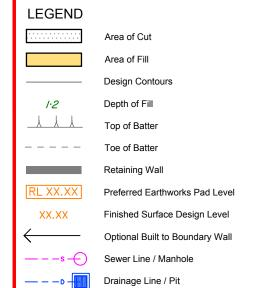
Level Datum: AHD der. Origin of Levels: PM203676 RL of Origin: 74.071 Contour Interval: 0.5m

Scale @A3 1: 200









(Not all items in this legend may be relevant to the lot shown on this plan)

# **NOTES**

This plan has been prepared from preliminary survey plan (SP331517) and engineering data provided on the 24/02/2022 by KN Group Pty Ltd.

Development approval was granted for this subdivision by the Ipswich City Council on 08/09/2020. (Application No: 2098/2015/MAMC/B).

For updates to this approval visit www.ipswich.qld.gov.au

At the time of publication of the original issue of this plan, approval for operational works for the proposed lot, has not yet been granted by the relevant authorities.

A minimum of 1.0m of fill and capping is present on all Stage 27 lots. All fill shall be placed and compacted in a controlled manner under level 1 supervision and certification in accordance with A3798-2007.

Lot 915 is restricted to the depth of 18.288 metres from the surface, as defined by plan M3172.



	No.	by	Date	Chkd	Description
S	Α	TBG	12/05/22	CU	Original Issue
ssue					
_					



STAGE 27

**CROSSING** 

Saunders Havill Group Pty Ltd ABN 24 144 972 949

Brisbane Springfield Rockhampton
head office 9 Thompson St Bowen Hills Q 4006
phone 1300 123 SHG web www.saundershavill.com

surveying town planning urban design environmental management landscape architecture

This Disclosure Plan is prepared for the sole purpose of satisfying the Disclosure requirements of the Land Sales Act and SHOULD NOT be used for any other purpose, particularly as-constructed purposes. This information is compiled from design plans only, unless otherwise stated, and therefore is subject to final survey and construction of operational works.

SCALE @ A3 1:200 - LENGTHS ARE IN METRES

# Disclosure Plan for Proposed Lot 915 (Restricted) on SP331517


Described as part of Lot 7001 (Restricted) on SP323159
Existing Title Reference: 51263431

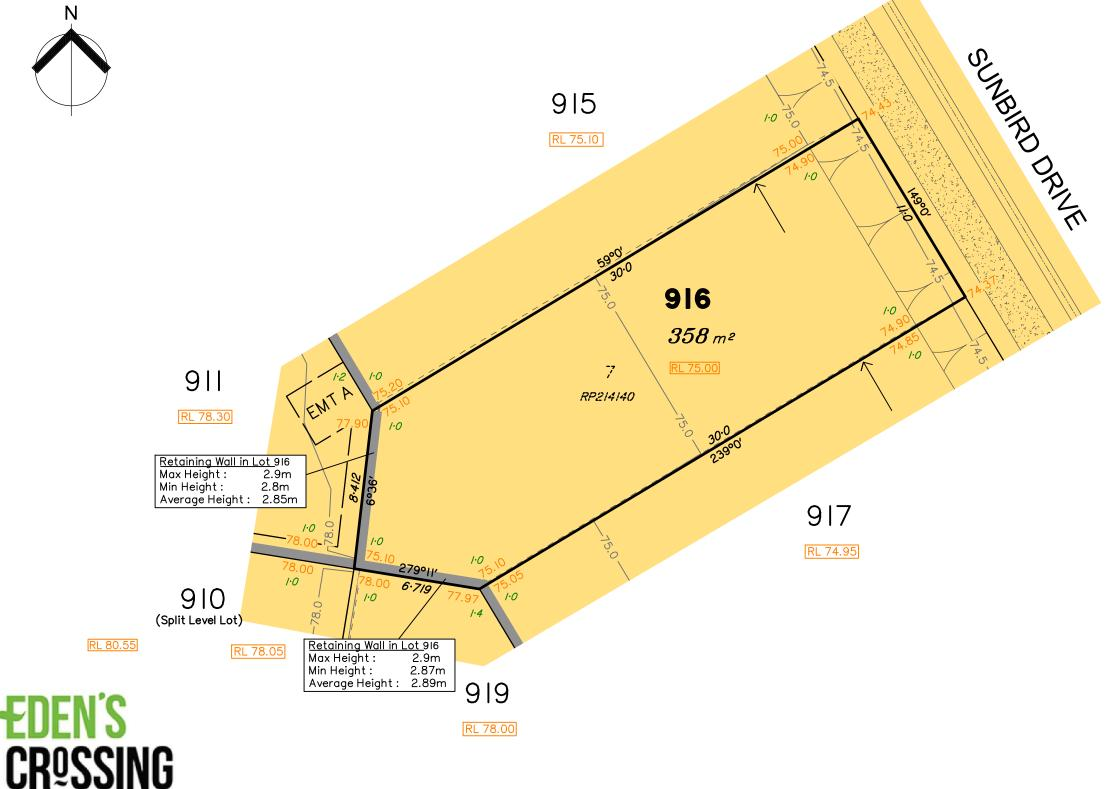
Locality of Redbank Plains (Ipswich City Council)

Level Datum: AHD der.
Origin of Levels: PM203676
RL of Origin: 74.071
Contour Interval: 0.5m

Scale @A3 1: 200







SCALE @ A3 1:200 - LENGTHS ARE IN METRES

18

**LEGEND** 

Area of Cut

Area of Fill

**Design Contours** Depth of Fill

Top of Batter Toe of Batter

Retaining Wall

Preferred Earthworks Pad Level

Finished Surface Design Level Optional Built to Boundary Wall

Sewer Line / Manhole Drainage Line / Pit

(Not all items in this legend may be relevant to the lot shown on this plan)

This plan has been prepared from preliminary survey plan (SP331517) and engineering data provided on the 24/02/2022 by KN Group Pty Ltd.

Development approval was granted for this subdivision by the Ipswich City Council on 08/09/2020. (Application No: 2098/2015/MAMC/B). For updates to this approval visit www.ipswich.qld.gov.au

At the time of publication of the original issue of this plan, approval for operational works for the proposed lot, has not yet been granted by the relevant authorities.

A minimum of 1.0m of fill and capping is present on all Stage 27 lots. All fill shall be placed and compacted in a controlled manner under level 1 supervision and certification in accordance with A3798-2007.

Lot 916 is restricted to the depth of 18.288 metres from the surface, as defined by plan M3172.



ľ		No.	by	Date	Chkd	Description
	S	Α	TBG	12/05/22	CU	Original Issue
	Issues					
	-					



STAGE 27

RL 80.55

Saunders Havill Group Pty Ltd ABN 24 144 972 949 Brisbane Springfield Rockhampton head office 9 Thompson St Bowen Hills Q 4006 phone 1300 123 SHG web www.saundershavill.com

■ surveying ■ town planning ■ urban design ■ environmental management ■ landscape architecture

This Disclosure Plan is prepared for the sole purpose of satisfying the Disclosure requirements of the Land Sales Act and SHOULD NOT be used for any other purpose, particularly as-constructed purposes. This information is compiled from design plans only, unless otherwise stated, and therefore is subject to final survey and construction of operational works.

# Disclosure Plan for Proposed Lot 916 (Restricted) on SP331517


Described as part of Lot 7001 (Restricted) on SP323159 Existing Title Reference: 51263431

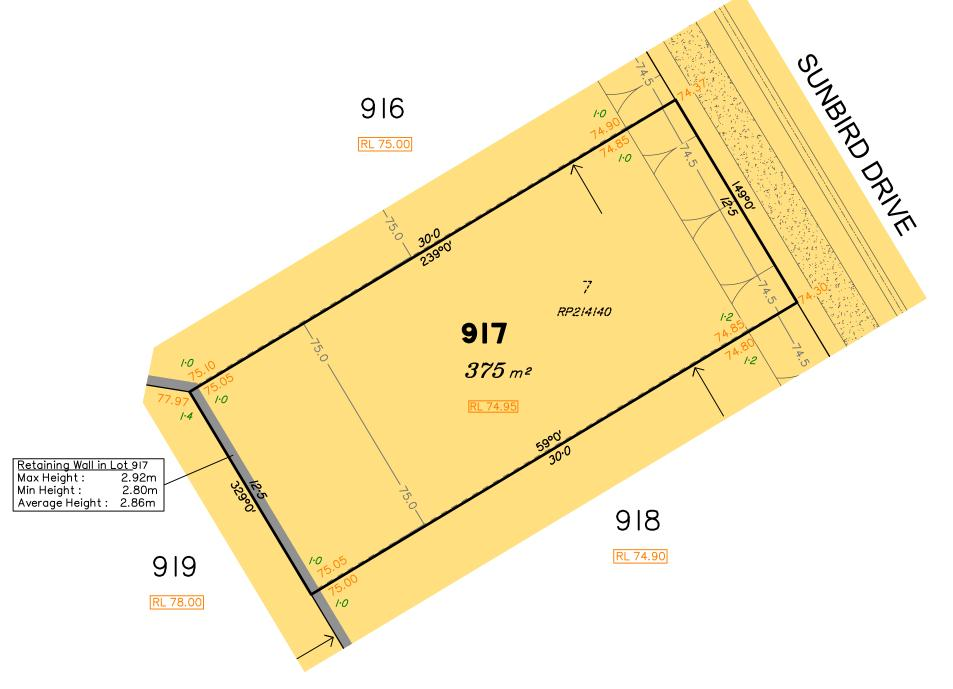
Locality of Redbank Plains (Ipswich City Council)

Level Datum: AHD der. Origin of Levels: PM203676 RL of Origin: 74.071 Contour Interval: 0.5m

Scale @A3 1: 200









Area of Cut

Area of Fill

Area of Fill

Design Contours

/-2 Depth of Fill

Top of Batter

Toe of Batter

Retaining Wall

RL XX.XX Preferred Earthworks Pad Level

XX.XX Finished Surface Design Level
Optional Built to Boundary Wall

Sewer Line / Manhole
Drainage Line / Pit

(Not all items in this legend may be relevant to the lot shown on this plan)

# NOTES

This plan has been prepared from preliminary survey plan (SP331517) and engineering data provided on the 24/02/2022 by KN Group Pty Ltd.

Development approval was granted for this subdivision by the Ipswich City Council on 08/09/2020. (Application No: 2098/2015/MAMC/B). For updates to this approval visit www.ipswich.qld.gov.au

At the time of publication of the original issue of this plan, approval for operational works for the proposed lot, has not yet been granted by the relevant authorities.

A minimum of 1.0m of fill and capping is present on all Stage 27 lots. All fill shall be placed and compacted in a controlled manner under level 1 supervision and certification in accordance with A3798-2007.

Lot 917 is restricted to the depth of 18.288 metres from the surface, as defined by plan M3172.



		No.	by	Date	Chkd	Description
	SS	Α	TBG	12/05/22	CU	Original Issue
	Issues					
ı						



SCALE @ A3 1:200 - LENGTHS ARE IN METRES

2 0 2 4 6 8 10 12 14 16 18 20 22 2



Saunders Havill Group Pty Ltd ABN 24 144 972 949
Brisbane Springfield Rockhampton
head office 9 Thompson St Bowen Hills 0 4006
phone I300 I23 SHG web www.saundershavill.com

This Disclosure Plan is prepared for the sole purpose of satisfying the Disclosure requirements of the Land Sales Act and SHOULD NOT be used for any other purpose, particularly as-constructed purposes. This information is compiled from design plans only, unless otherwise stated, and therefore is subject to final survey and construction of operational works.

# Disclosure Plan for Proposed Lot 917 (Restricted) on SP331517


Described as part of Lot 7001 (Restricted) on SP323159
Existing Title Reference: 51263431

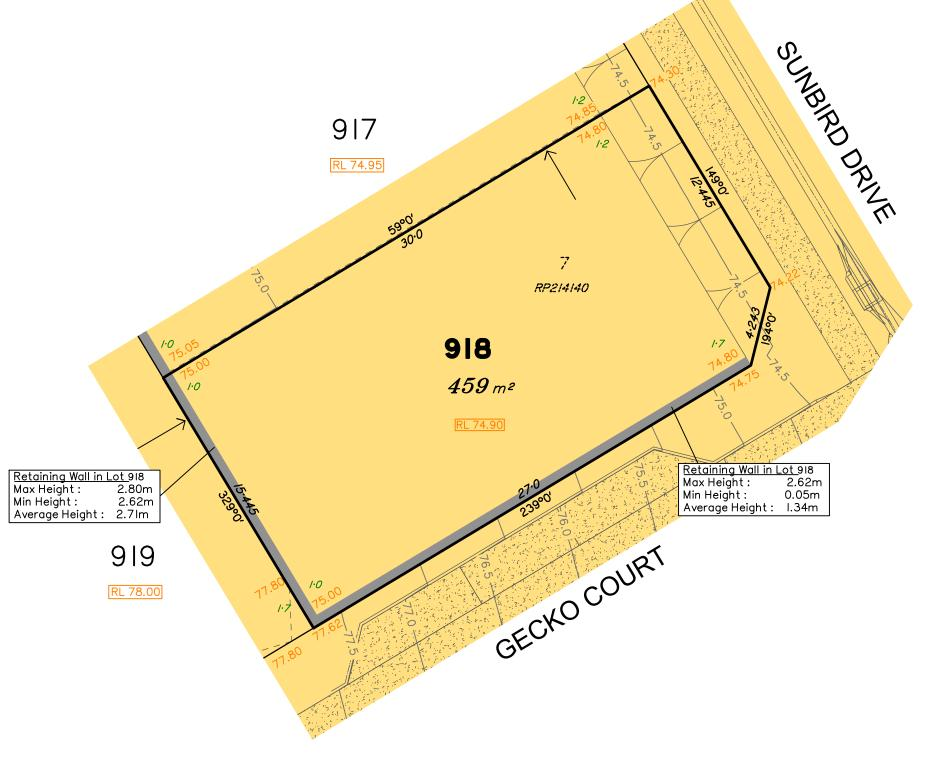
Locality of Redbank Plains (Ipswich City Council)

Level Datum: AHD der.
Origin of Levels: PM203676
RL of Origin: 74.071
Contour Interval: 0.5m

Scale @A3 1: 200







SCALE @ A3 1:200 - LENGTHS ARE IN METRES

18



Area of Cut

Area of Fill

**Design Contours** 

Depth of Fill

Toe of Batter

Retaining Wall

Preferred Earthworks Pad Level

Top of Batter

Finished Surface Design Level

Sewer Line / Manhole Drainage Line / Pit

(Not all items in this legend may be relevant to the lot shown on this plan)

Optional Built to Boundary Wall

This plan has been prepared from preliminary survey plan (SP331517) and engineering data provided on the 24/02/2022 by KN Group Pty Ltd.

Development approval was granted for this subdivision by the Ipswich City Council on 08/09/2020. (Application No: 2098/2015/MAMC/B).

For updates to this approval visit www.ipswich.qld.gov.au

At the time of publication of the original issue of this plan, approval for operational works for the proposed lot, has not yet been granted by the relevant authorities.

A minimum of 1.0m of fill and capping is present on all Stage 27 lots. All fill shall be placed and compacted in a controlled manner under level 1 supervision and certification in accordance with A3798-2007.

Lot 918 is restricted to the depth of 18.288 metres from the surface, as defined by plan M3172.



		No.	by	Date	Chkd	Description
	es	Α	TBG	12/05/22	CU	Original Issue
	Issues					



STAGE 27

**CROSSING** 

Saunders Havill Group Pty Ltd ABN 24 144 972 949 Brisbane Springfield Rockhampton head office 9 Thompson St Bowen Hills Q 4006

phone 1300 123 SHG web www.saundershavill.com ■ surveying ■ town planning ■ urban design ■ environmental management ■ landscape architecture

This Disclosure Plan is prepared for the sole purpose of satisfying the Disclosure requirements of the Land Sales Act and SHOULD NOT be used for any other purpose, particularly as-constructed purposes. This information is compiled from design plans only, unless otherwise stated, and therefore is subject to final survey and construction of operational works.

# Disclosure Plan for Proposed Lot 918 (Restricted) on SP331517

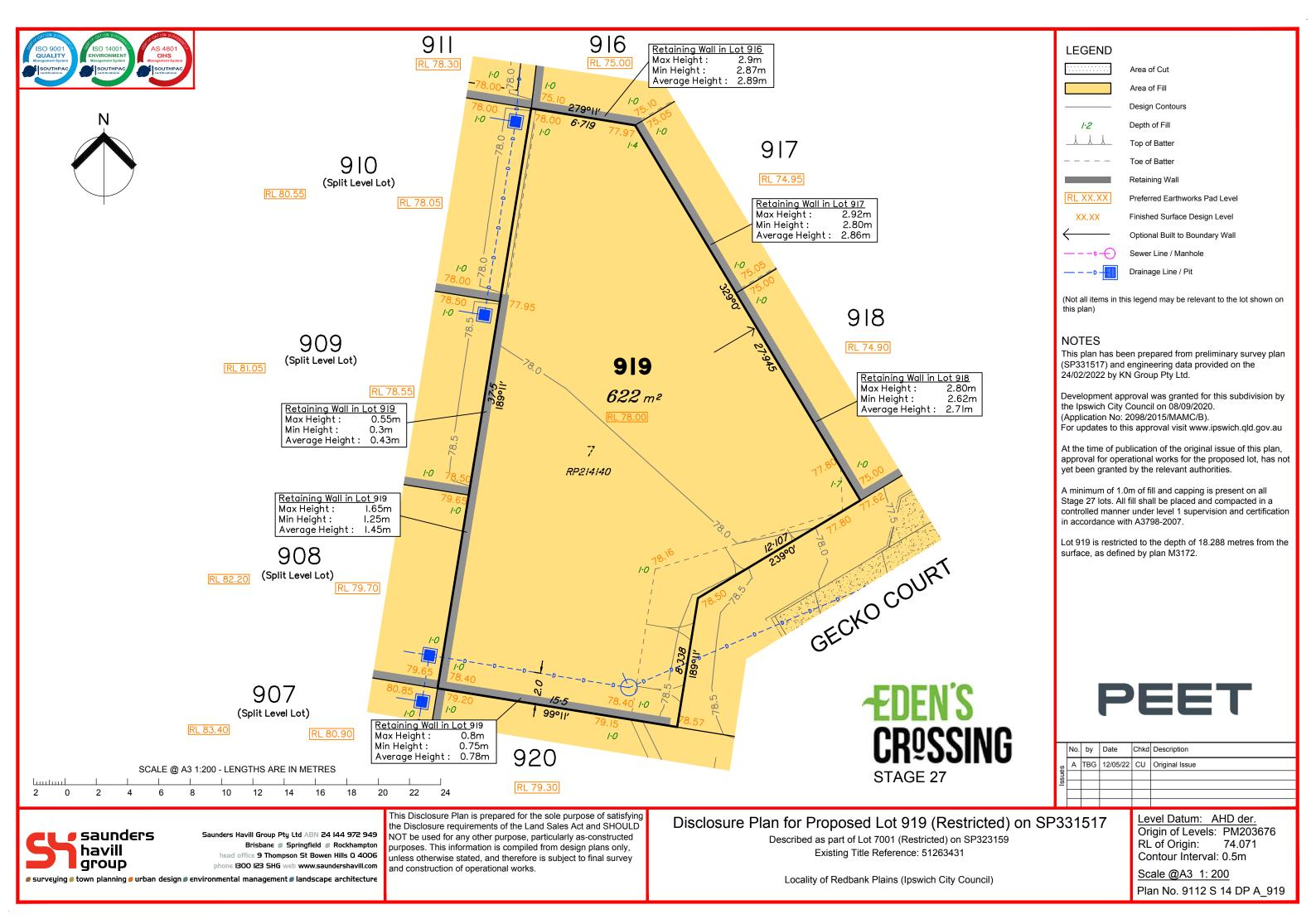
Described as part of Lot 7001 (Restricted) on SP323159 Existing Title Reference: 51263431

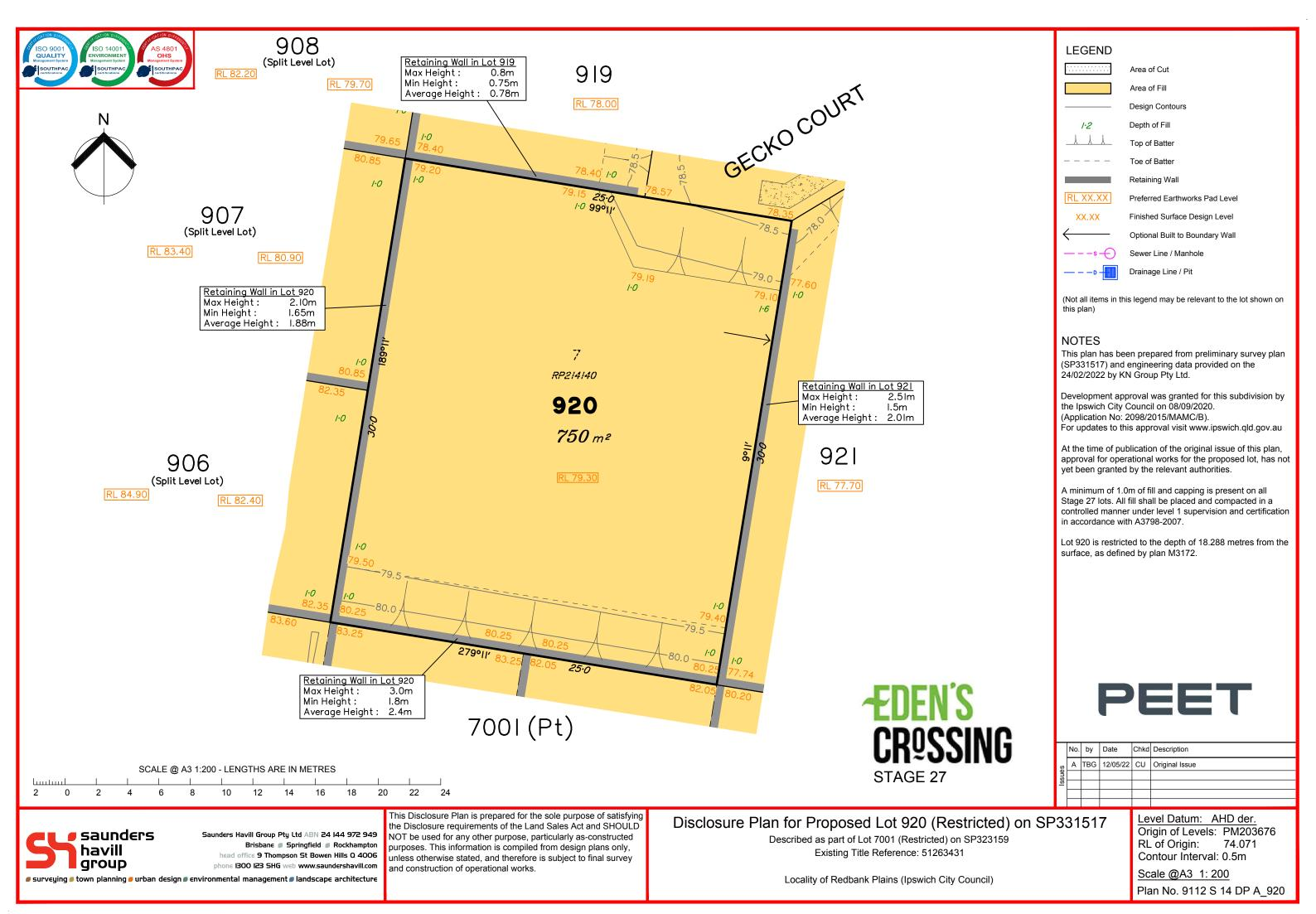
Locality of Redbank Plains (Ipswich City Council)

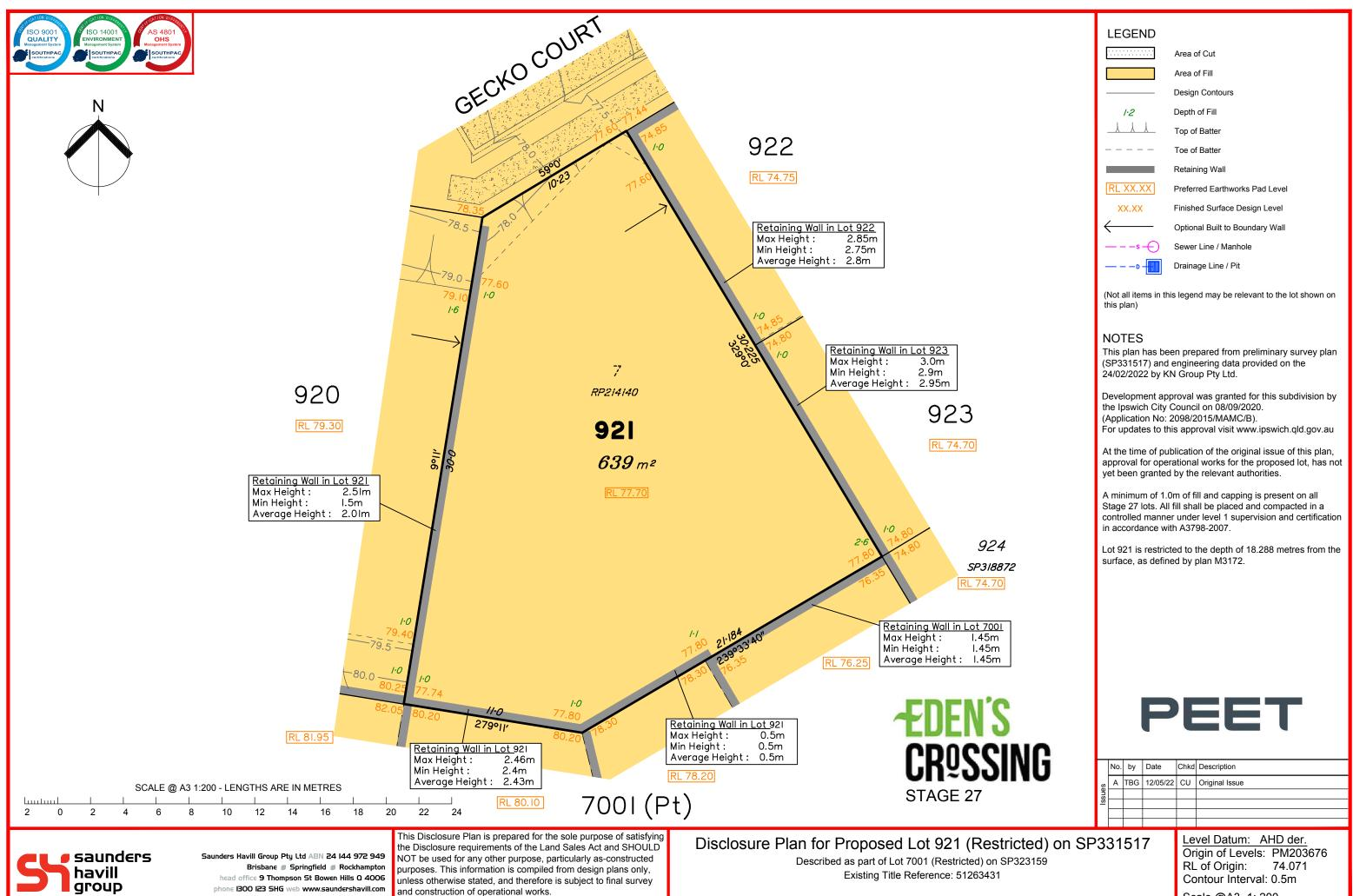
Level Datum: AHD der. Origin of Levels: PM203676 RL of Origin: 74.071

Contour Interval: 0.5m

Scale @A3 1: 200







■ surveying ■ town planning ■ urban design ■ environmental management ■ landscape architecture

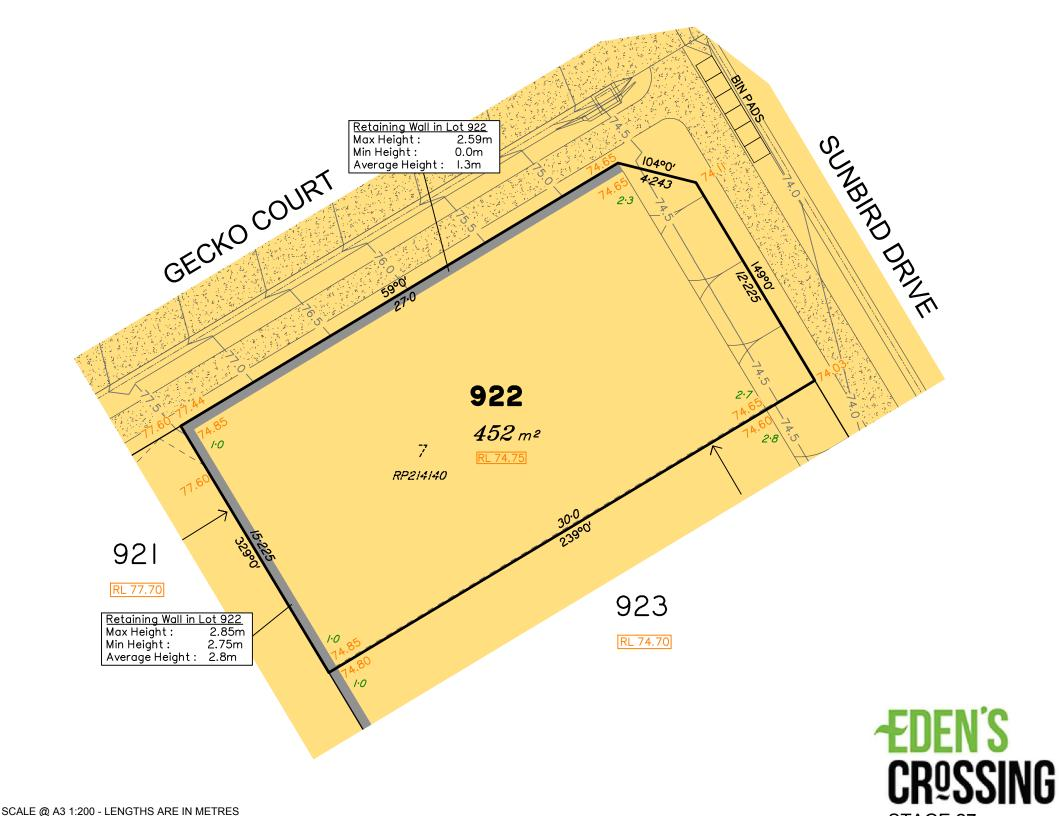
and construction of operational works.

Locality of Redbank Plains (Ipswich City Council)

Scale @A3 1: 200









Area of Cut Area of Fill

**Design Contours** 

Depth of Fill

Top of Batter Toe of Batter

Retaining Wall

Preferred Earthworks Pad Level Finished Surface Design Level



Optional Built to Boundary Wall

Sewer Line / Manhole



Drainage Line / Pit



(Not all items in this legend may be relevant to the lot shown on

This plan has been prepared from preliminary survey plan (SP331517) and engineering data provided on the 24/02/2022 by KN Group Pty Ltd.

Development approval was granted for this subdivision by the Ipswich City Council on 08/09/2020. (Application No: 2098/2015/MAMC/B). For updates to this approval visit www.ipswich.qld.gov.au

At the time of publication of the original issue of this plan, approval for operational works for the proposed lot, has not

yet been granted by the relevant authorities.

in accordance with A3798-2007.

A minimum of 1.0m of fill and capping is present on all Stage 27 lots. All fill shall be placed and compacted in a controlled manner under level 1 supervision and certification

Lot 922 is restricted to the depth of 18.288 metres from the surface, as defined by plan M3172.

# PEET

		No.	by	Date	Chkd	Description			
	S	Α	TBG	12/05/22	CU	Original Issue			
	Issues								
	<u>s</u>								



Saunders Havill Group Pty Ltd ABN 24 144 972 949 Brisbane Springfield Rockhampton head office 9 Thompson St Bowen Hills Q 4006

20

22

phone 1300 123 SHG web www.saundershavill.com

This Disclosure Plan is prepared for the sole purpose of satisfying the Disclosure requirements of the Land Sales Act and SHOULD NOT be used for any other purpose, particularly as-constructed purposes. This information is compiled from design plans only, unless otherwise stated, and therefore is subject to final survey and construction of operational works.

# Disclosure Plan for Proposed Lot 922 (Restricted) on SP331517

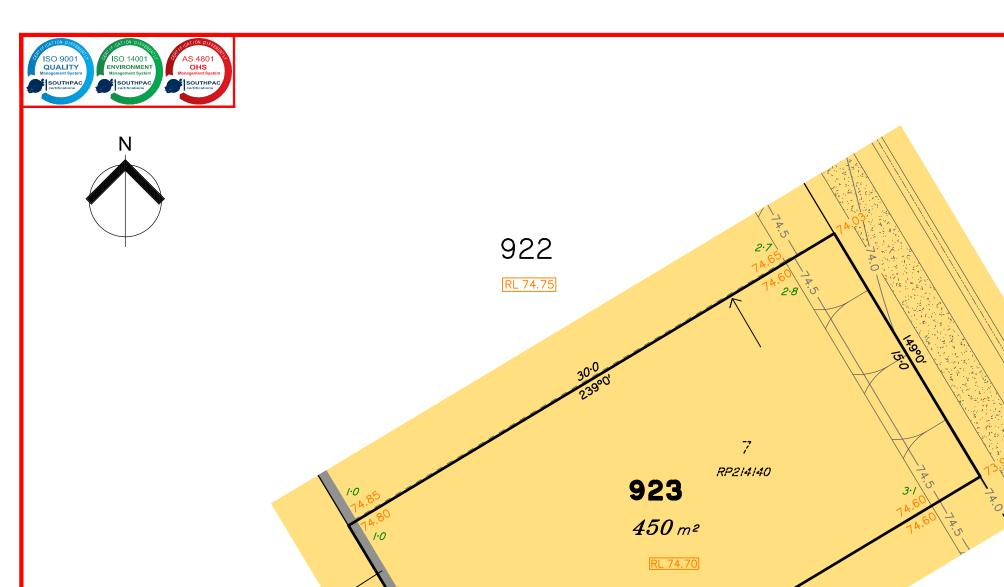
Described as part of Lot 7001 (Restricted) on SP323159 Existing Title Reference: 51263431

STAGE 27

Locality of Redbank Plains (Ipswich City Council)

Level Datum: AHD der. Origin of Levels: PM203676 RL of Origin: 74.071 Contour Interval: 0.5m

Scale @A3 1: 200



Retaining Wall in Lot 923 Max Height: 3.0m Min Height: Average Height: 2.95m 921

RL 77.70

7001 (Pt)

SCALE @ A3 1:200 - LENGTHS ARE IN METRES 20

> This Disclosure Plan is prepared for the sole purpose of satisfying the Disclosure requirements of the Land Sales Act and SHOULD NOT be used for any other purpose, particularly as-constructed purposes. This information is compiled from design plans only, unless otherwise stated, and therefore is subject to final survey and construction of operational works.

924

SP318872

RL 74.70

Disclosure Plan for Proposed Lot 923 (Restricted) on SP331517 Described as part of Lot 7001 (Restricted) on SP323159

Locality of Redbank Plains (Ipswich City Council)

**LEGEND** 

Area of Cut

Area of Fill **Design Contours** 

Depth of Fill

Toe of Batter Retaining Wall

Preferred Earthworks Pad Level

Top of Batter

Finished Surface Design Level

Sewer Line / Manhole

(Not all items in this legend may be relevant to the lot shown on this plan)

Drainage Line / Pit

Optional Built to Boundary Wall

This plan has been prepared from preliminary survey plan (SP331517) and engineering data provided on the 24/02/2022 by KN Group Pty Ltd.

Development approval was granted for this subdivision by the Ipswich City Council on 08/09/2020. (Application No: 2098/2015/MAMC/B). For updates to this approval visit www.ipswich.qld.gov.au

At the time of publication of the original issue of this plan, approval for operational works for the proposed lot, has not yet been granted by the relevant authorities.

A minimum of 1.0m of fill and capping is present on all Stage 27 lots. All fill shall be placed and compacted in a controlled manner under level 1 supervision and certification in accordance with A3798-2007.

Lot 923 is restricted to the depth of 18.288 metres from the surface, as defined by plan M3172.



	ssues	No.	by	Date	Chkd	Description
		Α	TBG	12/05/22	CU	Original Issue
	<u>s</u>					



Saunders Havill Group Pty Ltd ABN 24 144 972 949 Brisbane Springfield Rockhampton head office 9 Thompson St Bowen Hills Q 4006 phone 1300 123 SHG web www.saundershavill.com

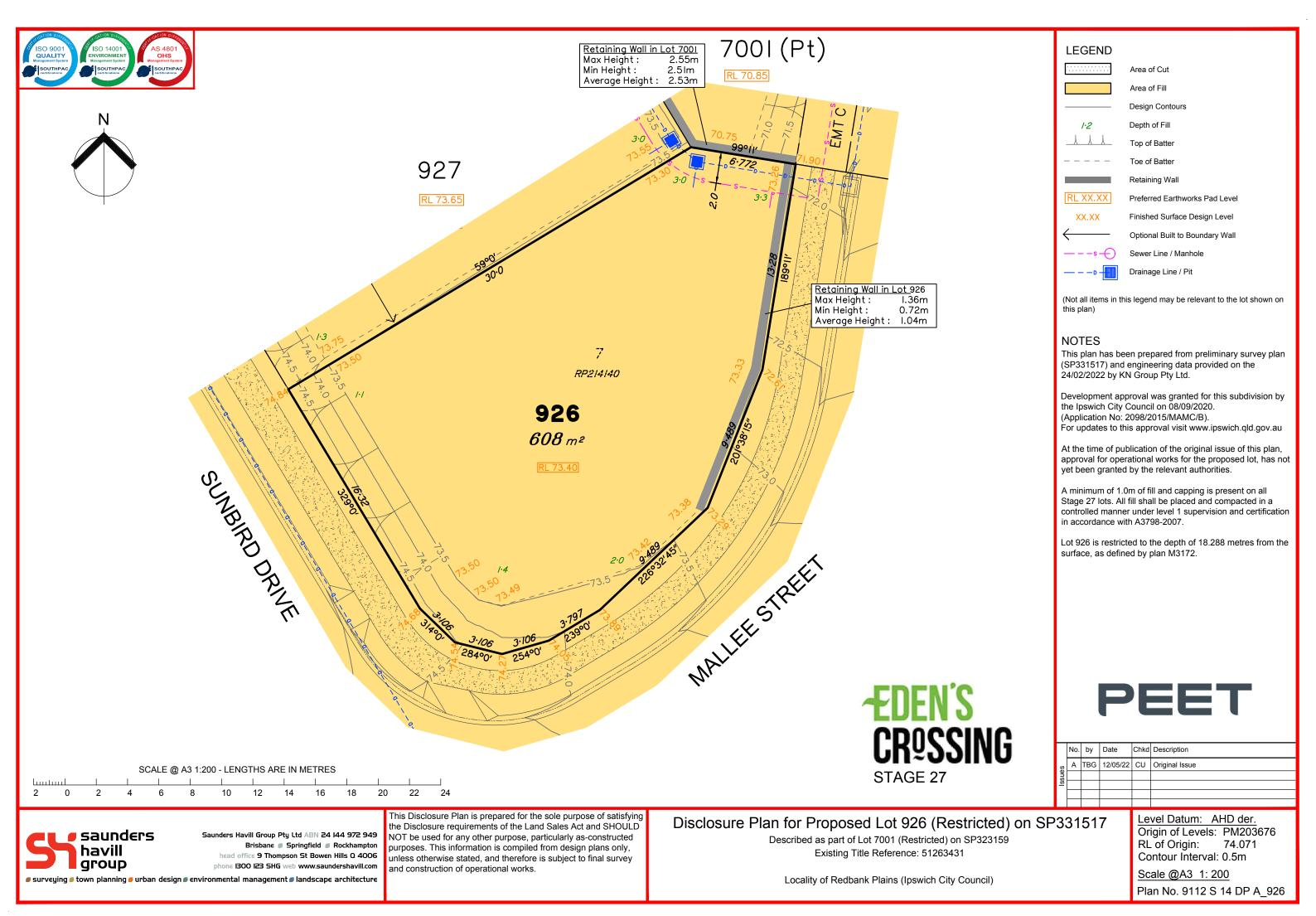
Existing Title Reference: 51263431

STAGE 27

**CROSSING** 

Origin of Levels: PM203676 RL of Origin: 74.071 Contour Interval: 0.5m Scale @A3 1: 200

Level Datum: AHD der.











Area of Cut



Area of Fill



**Design Contours** 



Depth of Fill Top of Batter



Toe of Batter



Retaining Wall



Preferred Earthworks Pad Level Finished Surface Design Level

Optional Built to Boundary Wall



Sewer Line / Manhole



Drainage Line / Pit

(Not all items in this legend may be relevant to the lot shown on this plan)

This plan has been prepared from preliminary survey plan (SP331517) and engineering data provided on the 24/02/2022 by KN Group Pty Ltd.

Development approval was granted for this subdivision by the Ipswich City Council on 08/09/2020. (Application No: 2098/2015/MAMC/B).

For updates to this approval visit www.ipswich.qld.gov.au

At the time of publication of the original issue of this plan, approval for operational works for the proposed lot, has not yet been granted by the relevant authorities.

A minimum of 1.0m of fill and capping is present on all Stage 27 lots. All fill shall be placed and compacted in a controlled manner under level 1 supervision and certification in accordance with A3798-2007.

Lot 927 is restricted to the depth of 18.288 metres from the surface, as defined by plan M3172.



	Issues	No.	by	Date	Chkd	Description			
		Α	TBG	12/05/22	CU	Original Issue			



Saunders Havill Group Pty Ltd ABN 24 144 972 949 Brisbane Springfield Rockhampton

20

head office 9 Thompson St Bowen Hills Q 4006 phone 1300 123 SHG web www.saundershavill.com ■ surveying ■ town planning ■ urban design ■ environmental management ■ landscape architecture

SCALE @ A3 1:200 - LENGTHS ARE IN METRES

This Disclosure Plan is prepared for the sole purpose of satisfying the Disclosure requirements of the Land Sales Act and SHOULD NOT be used for any other purpose, particularly as-constructed purposes. This information is compiled from design plans only, unless otherwise stated, and therefore is subject to final survey and construction of operational works.

Disclosure Plan for Proposed Lot 927 (Restricted) on SP331517

Described as part of Lot 7001 (Restricted) on SP323159 Existing Title Reference: 51263431

STAGE 27

Locality of Redbank Plains (Ipswich City Council)

Level Datum: AHD der. Origin of Levels: PM203676 RL of Origin: 74.071 Contour Interval: 0.5m

Scale @A3 1: 200







**LEGEND** Area of Cut Area of Fill **Design Contours** Depth of Fill Top of Batter Toe of Batter Retaining Wall Preferred Earthworks Pad Level Finished Surface Design Level Optional Built to Boundary Wall Sewer Line / Manhole Drainage Line / Pit

(Not all items in this legend may be relevant to the lot shown on this plan)

This plan has been prepared from preliminary survey plan (SP331517) and engineering data provided on the 24/02/2022 by KN Group Pty Ltd.

Development approval was granted for this subdivision by the Ipswich City Council on 08/09/2020. (Application No: 2098/2015/MAMC/B).

For updates to this approval visit www.ipswich.qld.gov.au

At the time of publication of the original issue of this plan, approval for operational works for the proposed lot, has not yet been granted by the relevant authorities.

A minimum of 1.0m of fill and capping is present on all Stage 27 lots. All fill shall be placed and compacted in a controlled manner under level 1 supervision and certification in accordance with A3798-2007.

Lot 928 is restricted to the depth of 18.288 metres from the surface, as defined by plan M3172.



		No.	by	Date	Chkd	Description
		Α	TBG	12/05/22	CU	Original Issue
	senss					
	2					



Saunders Havill Group Pty Ltd ABN 24 144 972 949 Brisbane Springfield Rockhampton head office 9 Thompson St Bowen Hills Q 4006 phone 1300 123 SHG web www.saundershavill.com

SCALE @ A3 1:200 - LENGTHS ARE IN METRES

■ surveying ■ town planning ■ urban design ■ environmental management ■ landscape architecture

20

This Disclosure Plan is prepared for the sole purpose of satisfying the Disclosure requirements of the Land Sales Act and SHOULD NOT be used for any other purpose, particularly as-constructed purposes. This information is compiled from design plans only, unless otherwise stated, and therefore is subject to final survey and construction of operational works.

# Disclosure Plan for Proposed Lot 928 (Restricted) on SP331517

Described as part of Lot 7001 (Restricted) on SP323159 Existing Title Reference: 51263431

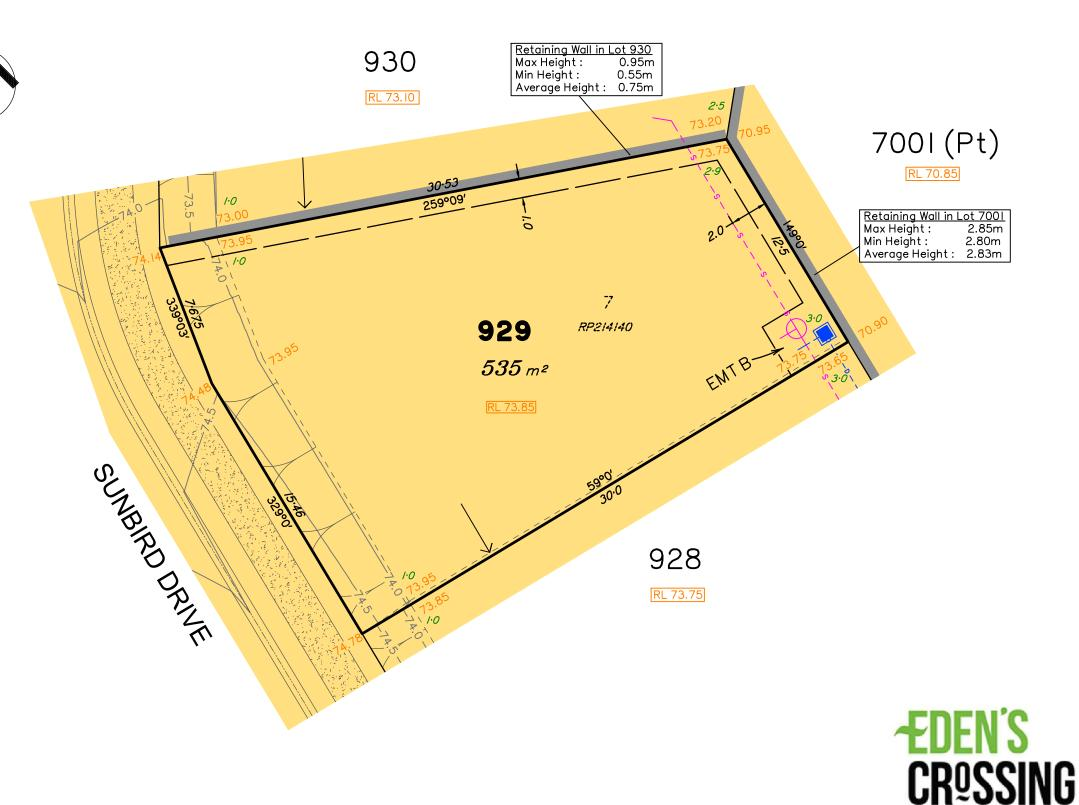
STAGE 27

Locality of Redbank Plains (Ipswich City Council)

Level Datum: AHD der. Origin of Levels: PM203676 RL of Origin: 74.071 Contour Interval: 0.5m

Scale @A3 1: 200







Area of Cut **Design Contours** 

Area of Fill

Depth of Fill

Top of Batter Toe of Batter

Retaining Wall

Preferred Earthworks Pad Level

Optional Built to Boundary Wall

Finished Surface Design Level



Sewer Line / Manhole



Drainage Line / Pit

(Not all items in this legend may be relevant to the lot shown on this plan)

This plan has been prepared from preliminary survey plan (SP331517) and engineering data provided on the 24/02/2022 by KN Group Pty Ltd.

Development approval was granted for this subdivision by the Ipswich City Council on 08/09/2020. (Application No: 2098/2015/MAMC/B).

For updates to this approval visit www.ipswich.qld.gov.au

At the time of publication of the original issue of this plan, approval for operational works for the proposed lot, has not yet been granted by the relevant authorities.

A minimum of 1.0m of fill and capping is present on all Stage 27 lots. All fill shall be placed and compacted in a controlled manner under level 1 supervision and certification in accordance with A3798-2007.

Lot 929 is restricted to the depth of 18.288 metres from the surface, as defined by plan M3172.

Lot 929 contains Easement B on SP331517 for services benefiting Urban Utilities.



	Issues	No.	by	Date	Chkd	Description					
		Α	TBG	12/05/22	CU	Original Issue					



Saunders Havill Group Pty Ltd ABN 24 144 972 949 Brisbane Springfield Rockhampton head office 9 Thompson St Bowen Hills Q 4006

20

SCALE @ A3 1:200 - LENGTHS ARE IN METRES

phone 1300 123 SHG web www.saundershavill.com ■ surveying ■ town planning ■ urban design ■ environmental management ■ landscape architecture

This Disclosure Plan is prepared for the sole purpose of satisfying the Disclosure requirements of the Land Sales Act and SHOULD NOT be used for any other purpose, particularly as-constructed purposes. This information is compiled from design plans only, unless otherwise stated, and therefore is subject to final survey and construction of operational works.

# Disclosure Plan for Proposed Lot 929 (Restricted) on SP331517

STAGE 27

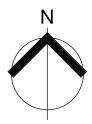
Described as part of Lot 7001 (Restricted) on SP323159 Existing Title Reference: 51263431

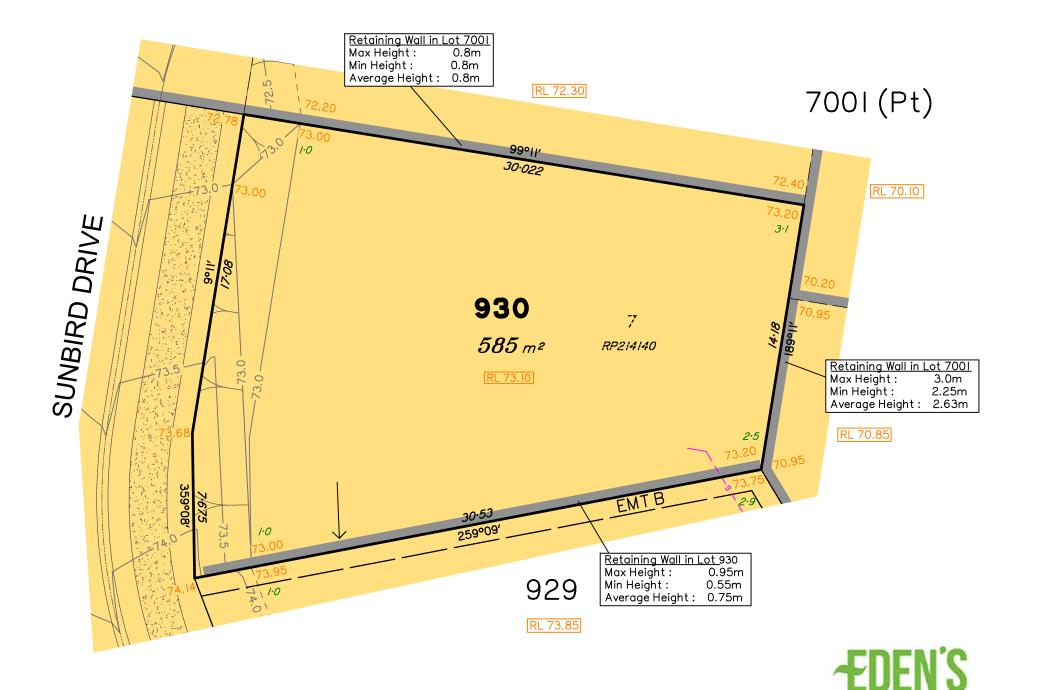
Locality of Redbank Plains (Ipswich City Council)

Level Datum: AHD der. Origin of Levels: PM203676 RL of Origin: 74.071 Contour Interval: 0.5m

Scale @A3 1: 200







**LEGEND** Area of Cut Area of Fill **Design Contours** Depth of Fill Top of Batter Toe of Batter Retaining Wall Preferred Earthworks Pad Level Finished Surface Design Level Optional Built to Boundary Wall Sewer Line / Manhole Drainage Line / Pit

(Not all items in this legend may be relevant to the lot shown on this plan)

This plan has been prepared from preliminary survey plan (SP331517) and engineering data provided on the 24/02/2022 by KN Group Pty Ltd.

Development approval was granted for this subdivision by the Ipswich City Council on 08/09/2020.

(Application No: 2098/2015/MAMC/B).

For updates to this approval visit www.ipswich.qld.gov.au

At the time of publication of the original issue of this plan, approval for operational works for the proposed lot, has not yet been granted by the relevant authorities.

A minimum of 1.0m of fill and capping is present on all Stage 27 lots. All fill shall be placed and compacted in a controlled manner under level 1 supervision and certification in accordance with A3798-2007.

Lot 930 is restricted to the depth of 18.288 metres from the surface, as defined by plan M3172.

# PEET

ı	No.	by	Date	Chkd	Description
y.	Α	TBG	12/05/22	CU	Original Issue
Ssue					
<u>0</u>					

SCALE @ A3 1:200 - LENGTHS ARE IN METRES 18 20

> This Disclosure Plan is prepared for the sole purpose of satisfying the Disclosure requirements of the Land Sales Act and SHOULD NOT be used for any other purpose, particularly as-constructed purposes. This information is compiled from design plans only, unless otherwise stated, and therefore is subject to final survey and construction of operational works.

Disclosure Plan for Proposed Lot 930 (Restricted) on SP331517

STAGE 27

Described as part of Lot 7001 (Restricted) on SP323159 Existing Title Reference: 51263431

Level Datum: AHD der. Origin of Levels: PM203676 RL of Origin: 74.071 Contour Interval: 0.5m

Scale @A3 1: 200

Plan No. 9112 S 14 DP A 930



Saunders Havill Group Pty Ltd ABN 24 144 972 949 Brisbane Springfield Rockhampton head office 9 Thompson St Bowen Hills Q 4006 phone 1300 123 SHG web www.saundershavill.com

ø surveying ø town planning ø urban design ø environmental management ø landscape architecture

Locality of Redbank Plains (Ipswich City Council)