



#### **NOTES**

the lot shown hereon)

This plan has been prepared from preliminary survey plan (SP324834), engineering plans provided on the 04/03/2021 by KN Group Pty Ltd and field survey conducted by Saunders Havill Group in October 2021.

Lot 1111 is restricted to the depth of 15.24 metres below the surface, as defined on the plan M3172.

Development approval for reconfiguration of a lot Application No: 6898/2019/CA has been approved by Ipswich City Council (18/12/2020) for this lot.

Operational works for this lot have been approved.

A minimum of 1.0m of fill and capping is present on all stage 24 lots. All Fill shall be placed and compacted in a controlled manner under level 1 supervision and certification in accordance with A3798-2007.



	No.	by	Date	Chkd	Description
တ္တ	Α	TBG	19/02/21	BF	Original Issue
Issues	В	TBG	25/02/21	TG	Western ret wall revised
<u> </u>	С	PS	01/07/21	CU	Built to boundary wall location amended
	D	TG	26/10/21	CU	Update as per construction
	Е	TG	15/11/21	CU	Fill levels update



head office 9 Thompson St Bowen Hills Q 4006 phone 1300 123 SHG web www.saundershavill.com

Brisbane Springfield Rockhampton ■ surveying ■ town planning ■ urban design ■ environmental management ■ landscape architecture

NOT be used for any other purpose, particularly As-constructed purposes. This information is compiled from Design plans only, unless otherwise stated, and therefore is subject to final survey and construction of operational works.

## Disclosure Plan for Proposed Lot 1111 (Restricted) on SP324834

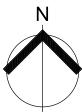
Described as part of Lot 9001 (Restricted) on SP317662 Existing Title Reference: 51250851

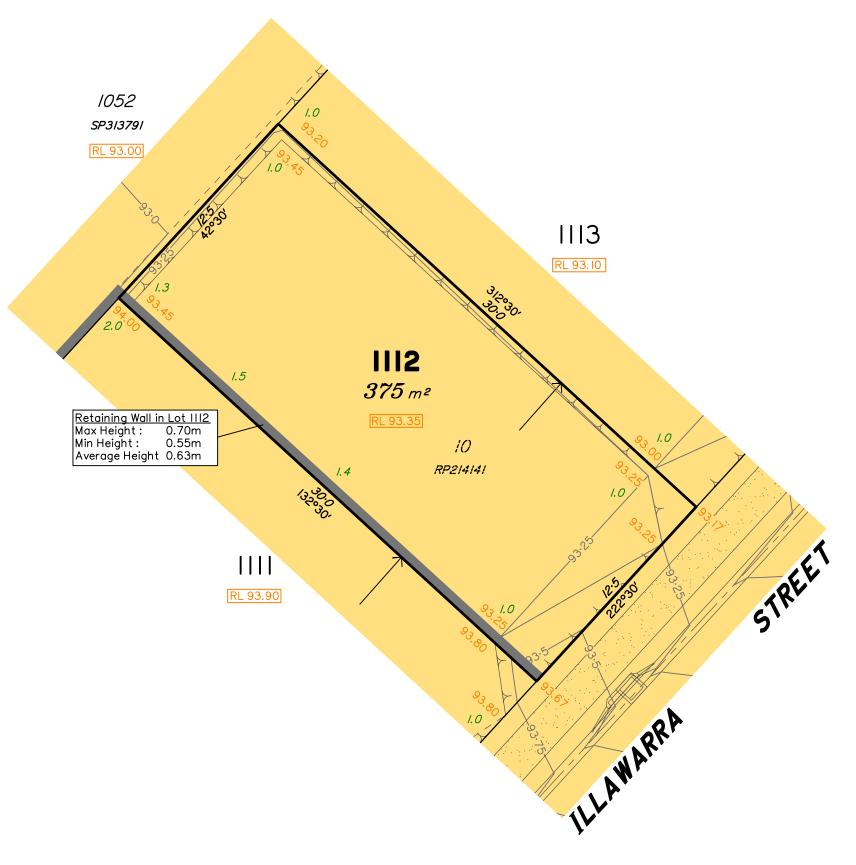
Locality of Redbank Plains (Ipswich City Council)

Level Datum: AHD der. Origin of Levels: PM203519 RL of Origin: 92.27m Contour Interval: 0.25m

Scale @A3 1: 200







## **CROSSING** STAGE 24

SCALE @ A3 1:200 - LENGTHS ARE IN METRES Juntuml 2 0

**LEGEND** Area of Cut Area of Fill **Design Contours** Depth of Fill Top of Batter Toe of Batter Preferred Pad Level Retaining Wall Finished Surface Design Level Optional Built to Boundary Wall Location (Not all items in this legend may be relevant to

the lot shown hereon)

## **NOTES**

This plan has been prepared from preliminary survey plan (SP324834), engineering plans provided on the 04/03/2021 by KN Group Pty Ltd and field survey conducted by Saunders Havill Group in October 2021.

Lot 1112 is restricted to the depth of 15.24 metres below the surface, as defined on the plan M3172.

Development approval for reconfiguration of a lot Application No: 6898/2019/CA has been approved by Ipswich City Council (18/12/2020) for this lot.

Operational works for this lot have been approved.

A minimum of 1.0m of fill and capping is present on all stage 24 lots. All Fill shall be placed and compacted in a controlled manner under level 1 supervision and certification in accordance with A3798-2007.



	No.	by	Date	Chkd	Description
S	Α	TBG	19/02/21	BF	Original Issue
Issues	В	PS	01/07/21	CU	Built to boundary wall location amended
<u>ió</u>	С	TG	26/10/21	CU	Updated as per construction
	D	TG	15/11/21	CU	Fill levels update



Saunders Havill Group Pty Ltd ABN 24 144 972 949 Brisbane Springfield Rockhampton head office 9 Thompson St Bowen Hills Q 4006 phone 1300 123 SHG web www.saundershavill.com

This Disclosure Plan is prepared for the sole purpose of satisfying the Disclosure requirements of the Land Sales Act and SHOULD NOT be used for any other purpose, particularly As-constructed purposes. This information is compiled from Design plans only, unless otherwise stated, and therefore is subject to final survey and construction of operational works.

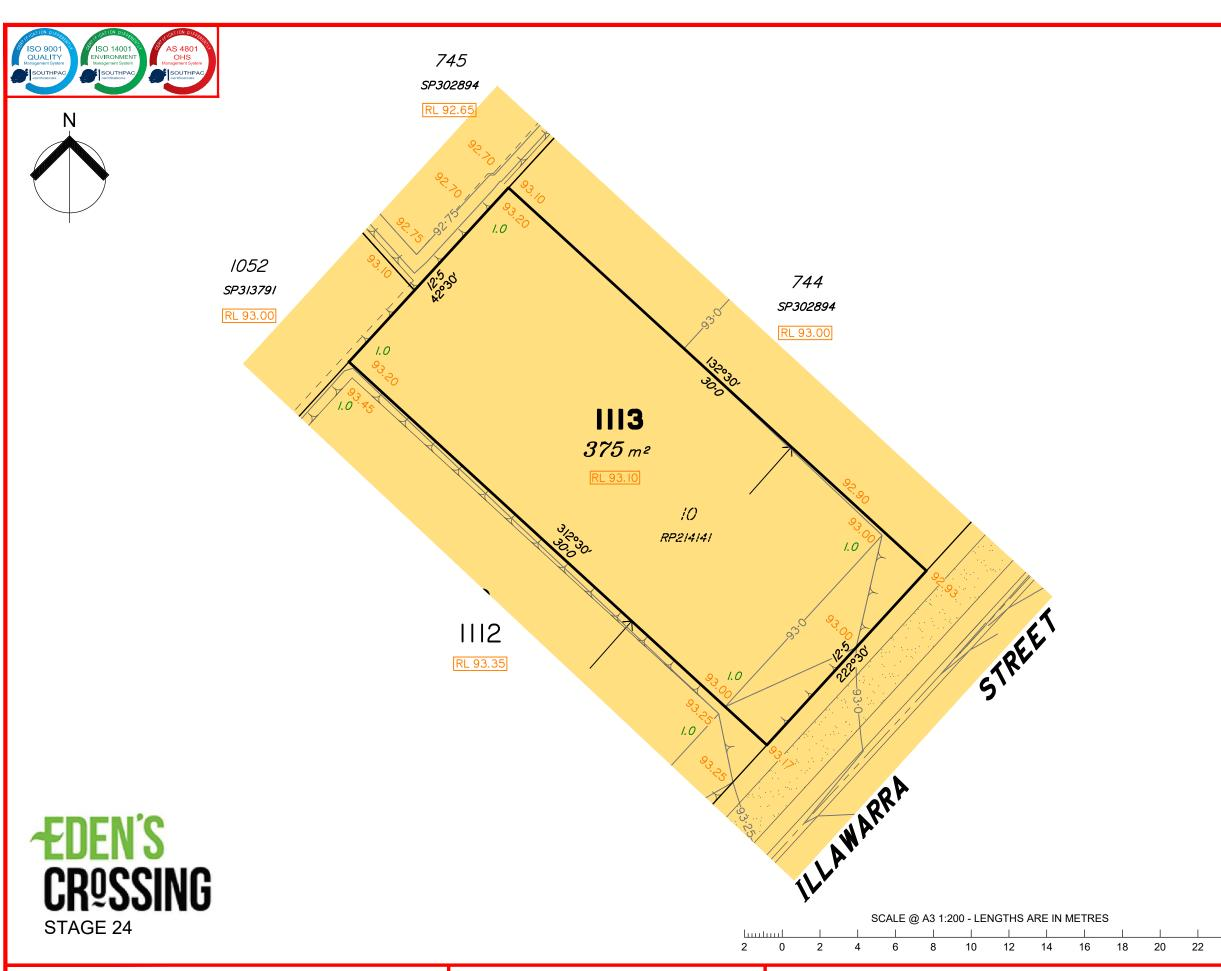
## Disclosure Plan for Proposed Lot 1112 (Restricted) on SP324834

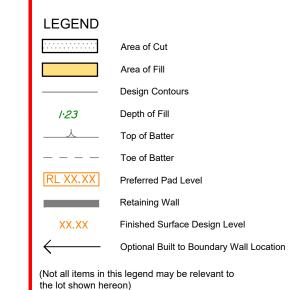
Described as part of Lot 9001 (Restricted) on SP317662 Existing Title Reference: 51250851

Locality of Redbank Plains (Ipswich City Council)

Level Datum: AHD der. Origin of Levels: PM203519 RL of Origin: 92.27m Contour Interval: 0.25m

Scale @A3 1: 200





#### **NOTES**

This plan has been prepared from preliminary survey plan (SP324834) and engineering plans provided on the 11/02/2021 by KN Group Pty Ltd.

Lot 1113 is restricted to the depth of 15.24 metres below the surface, as defined on the plan M3172.

Development approval for reconfiguration of a lot Application No: 6898/2019/CA has been approved by Ipswich City Council (18/12/2020) for this lot.

Operational works for this lot have been approved.

A minimum of 1.0m of fill and capping is present on all stage 24 lots. All Fill shall be placed and compacted in a controlled manner under level 1 supervision and certification in accordance with A3798-2007.



	No.	by	Date	Chkd	Description
S	Α	TBG	19/02/21	BF	Original Issue
ssne	В	PS	01/07/21	CU	Built to boundary wall location amended
<u>8</u>	С	TG	15/11/21	CU	Fill levels update



Saunders Havill Group Pty Ltd ABN 24 144 972 949 Brisbane Springfield Rockhampton head office 9 Thompson St Bowen Hills Q 4006 phone 1300 123 SHG web www.saundershavill.com

This Disclosure Plan is prepared for the sole purpose of satisfying the Disclosure requirements of the Land Sales Act and SHOULD NOT be used for any other purpose, particularly As-constructed purposes. This information is compiled from Design plans only, unless otherwise stated, and therefore is subject to final survey and construction of operational works.

## Disclosure Plan for Proposed Lot 1113 (Restricted) on SP324834

Described as part of Lot 9001 (Restricted) on SP317662 Existing Title Reference: 51250851

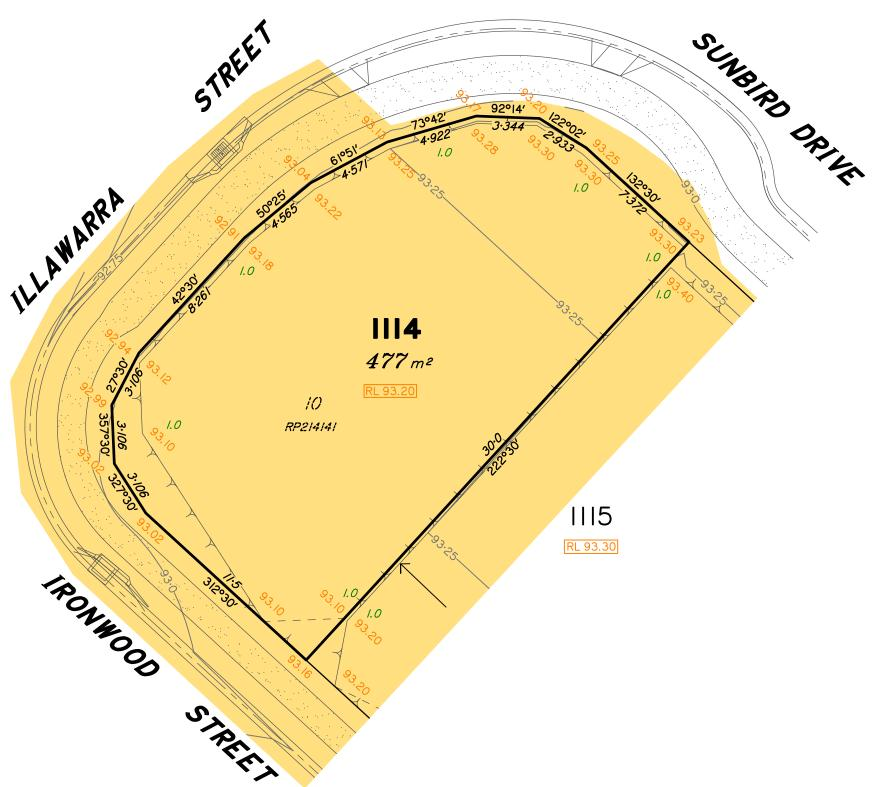
Locality of Redbank Plains (Ipswich City Council)

Level Datum: AHD der. Origin of Levels: PM203519 RL of Origin: 92.27m Contour Interval: 0.25m

Scale @A3 1: 200









Area of Cut Area of Fill **Design Contours** Depth of Fill Top of Batter Toe of Batter Preferred Pad Level Retaining Wall Finished Surface Design Level

(Not all items in this legend may be relevant to the lot shown hereon)

#### **NOTES**

This plan has been prepared from preliminary survey plan (SP324834) and engineering plans provided on the 11/02/2021 by KN Group Pty Ltd.

Optional Built to Boundary Wall Location

Lot 1114 is restricted to the depth of 15.24 metres below the surface, as defined on the plan M3172.

Development approval for reconfiguration of a lot Application No: 6898/2019/CA has been approved by Ipswich City Council (18/12/2020) for this lot.

Operational works for this lot have been approved.

A minimum of 1.0m of fill and capping is present on all stage 24 lots. All Fill shall be placed and compacted in a controlled manner under level 1 supervision and certification in accordance with A3798-2007.



		No.	by	Date	Chkd	Description
ı	S	Α	TBG	19/02/21	BF	Original Issue
	ssne	В	TG	15/11/21	CU	Fill levels update
	<u>8</u>					
ı						



SCALE @ A3 1:200 - LENGTHS ARE IN METRES 22

saunders havill group

Saunders Havill Group Pty Ltd ABN 24 144 972 949 Brisbane Springfield Rockhampton head office 9 Thompson St Bowen Hills Q 4006 phone 1300 123 SHG web www.saundershavill.com

NOT be used for any other purpose, particularly As-constructed purposes. This information is compiled from Design plans only, unless otherwise stated, and therefore is subject to final survey and construction of operational works. ø surveying ø town planning ø urban design ø environmental management ø landscape architecture

This Disclosure Plan is prepared for the sole purpose of satisfying the Disclosure requirements of the Land Sales Act and SHOULD

## Disclosure Plan for Proposed Lot 1114 (Restricted) on SP324834

Described as part of Lot 9001 (Restricted) on SP317662 Existing Title Reference: 51250851

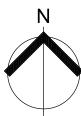
Locality of Redbank Plains (Ipswich City Council)

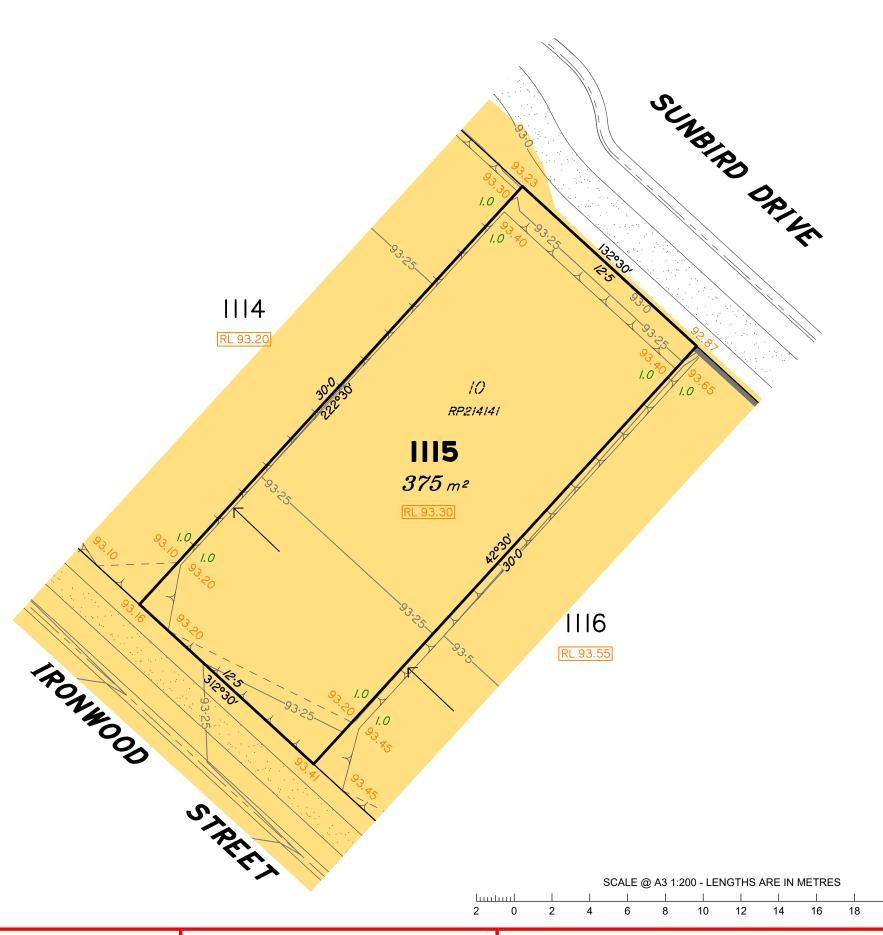
Level Datum: AHD der. Origin of Levels: PM203519 RL of Origin: 92.27m

Contour Interval: 0.25m

Scale @A3 1: 200







Area of Cut Area of Fill **Design Contours** Depth of Fill Top of Batter Toe of Batter Preferred Pad Level Retaining Wall Finished Surface Design Level Optional Built to Boundary Wall Location

(Not all items in this legend may be relevant to the lot shown hereon)

#### **NOTES**

This plan has been prepared from preliminary survey plan (SP324834) and engineering plans provided on the 11/02/2021 by KN Group Pty Ltd.

Lot 1115 is restricted to the depth of 15.24 metres below the surface, as defined on the plan M3172.

Development approval for reconfiguration of a lot Application No: 6898/2019/CA has been approved by Ipswich City Council (18/12/2020) for this lot.

Operational works for this lot have been approved.

A minimum of 1.0m of fill and capping is present on all stage 24 lots. All Fill shall be placed and compacted in a controlled manner under level 1 supervision and certification in accordance with A3798-2007.



	No.	by	Date	Chkd	Description
S	Α	TBG	19/02/21	BF	Original Issue
senss	В	TG	15/11/21	CU	Fill levels update
<u>8</u>					



STAGE 24

**EDEN'S** 

**CROSSING** 

Saunders Havill Group Pty Ltd ABN 24 144 972 949 Brisbane Springfield Rockhampton head office 9 Thompson St Bowen Hills Q 4006 phone 1300 123 SHG web www.saundershavill.com

■ surveying ■ town planning ■ urban design ■ environmental management ■ landscape architecture

This Disclosure Plan is prepared for the sole purpose of satisfying the Disclosure requirements of the Land Sales Act and SHOULD NOT be used for any other purpose, particularly As-constructed purposes. This information is compiled from Design plans only, unless otherwise stated, and therefore is subject to final survey and construction of operational works.

## Disclosure Plan for Proposed Lot 1115 (Restricted) on SP324834

Described as part of Lot 9001 (Restricted) on SP317662 Existing Title Reference: 51250851

Locality of Redbank Plains (Ipswich City Council)

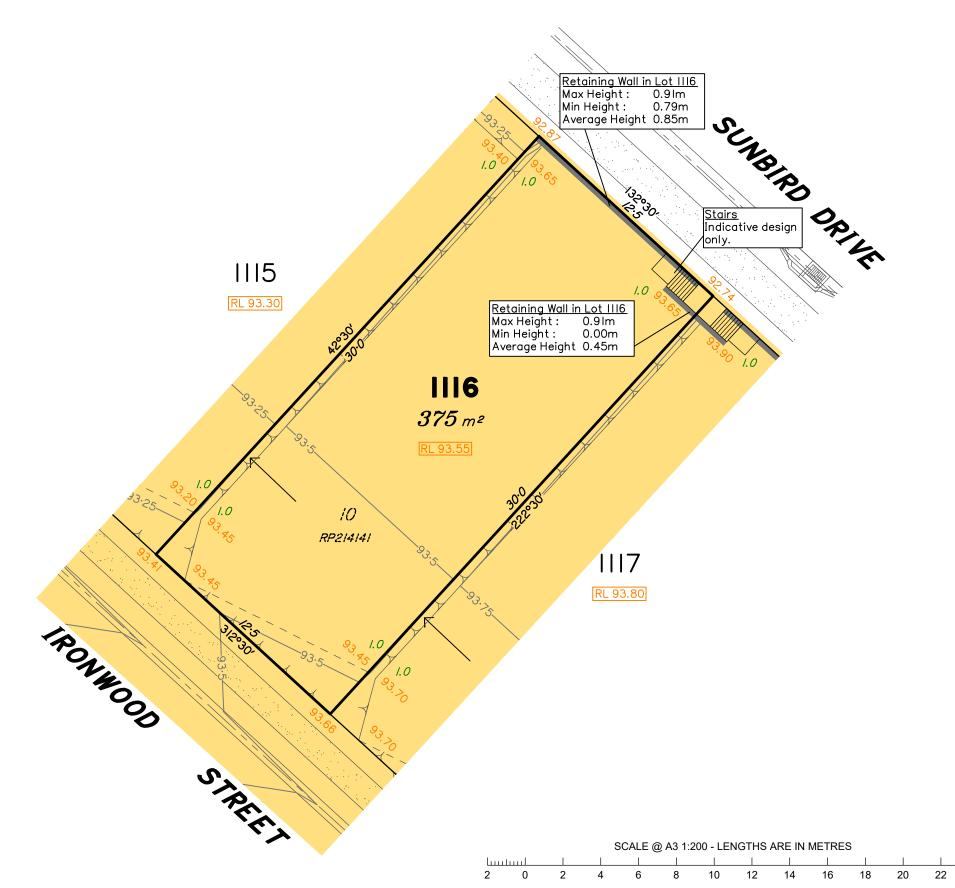
Level Datum: AHD der. Origin of Levels: PM203519 RL of Origin: 92.27m

Contour Interval: 0.25m

Scale @A3 1: 200







## **LEGEND** Area of Cut Area of Fill **Design Contours** Depth of Fill Top of Batter Toe of Batter Preferred Pad Level Retaining Wall Finished Surface Design Level

(Not all items in this legend may be relevant to the lot shown hereon)

#### **NOTES**

This plan has been prepared from preliminary survey plan (SP324834), engineering plans provided on the 04/03/2021 by KN Group Pty Ltd and field survey conducted by Saunders Havill Group in October 2021.

Optional Built to Boundary Wall Location

Lot 1116 is restricted to the depth of 15.24 metres below the surface, as defined on the plan M3172.

Development approval for reconfiguration of a lot Application No: 6898/2019/CA has been approved by Ipswich City Council (18/12/2020) for this lot.

Operational works for this lot have been approved.

A minimum of 1.0m of fill and capping is present on all stage 24 lots. All Fill shall be placed and compacted in a controlled manner under level 1 supervision and certification in accordance with A3798-2007.



	No.	by	Date	Chkd	Description
S	Α	TBG	19/02/21	BF	Original Issue
senss	В	TBG	09/03/21	KN	Stairs added
<u> </u>	С	TBG	26/10/21	CU	Updated as per construction
	D	TG	15/11/21	CU	Fill levels update. Ret Wall update.



STAGE 24

**CROSSING** 

Saunders Havill Group Pty Ltd ABN 24 144 972 949 Brisbane Springfield Rockhampton head office 9 Thompson St Bowen Hills Q 4006 phone 1300 123 SHG web www.saundershavill.com

This Disclosure Plan is prepared for the sole purpose of satisfying the Disclosure requirements of the Land Sales Act and SHOULD NOT be used for any other purpose, particularly As-constructed purposes. This information is compiled from Design plans only, unless otherwise stated, and therefore is subject to final survey and construction of operational works.

## Disclosure Plan for Proposed Lot 1116 (Restricted) on SP324834

Described as part of Lot 9001 (Restricted) on SP317662 Existing Title Reference: 51250851

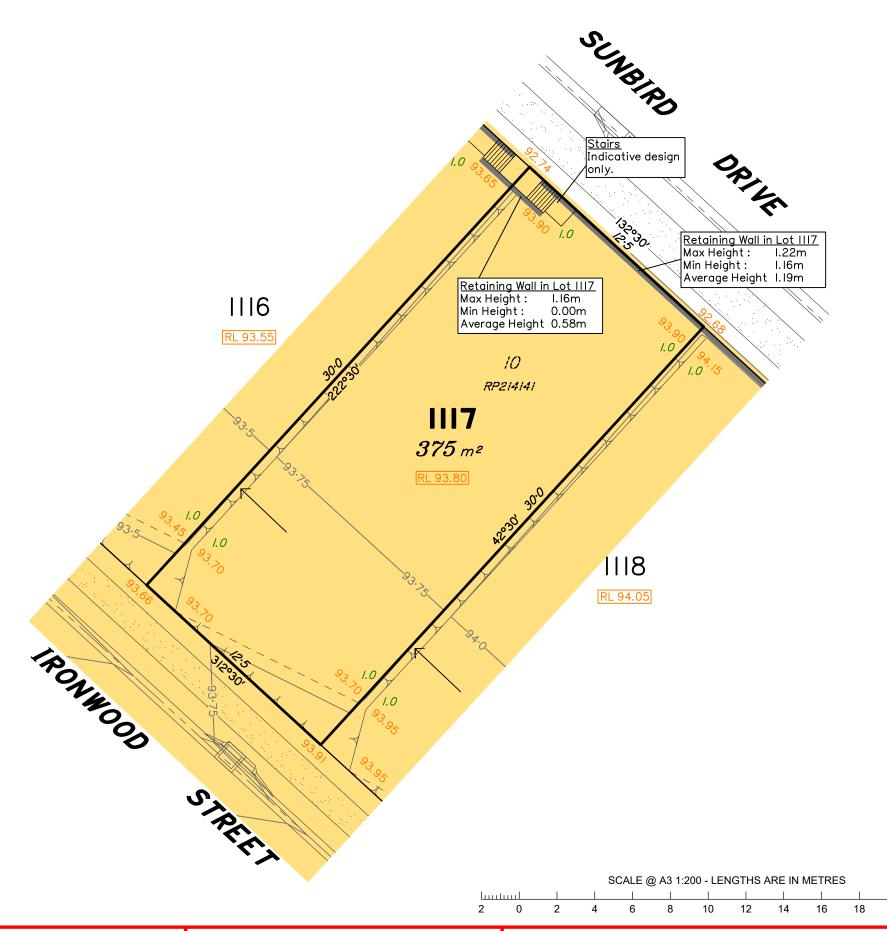
Locality of Redbank Plains (Ipswich City Council)

Level Datum: AHD der. Origin of Levels: PM203519 RL of Origin: 92.27m Contour Interval: 0.25m

Scale @A3 1: 200







Area of Cut Area of Fill **Design Contours** Depth of Fill Top of Batter Toe of Batter Preferred Pad Level Retaining Wall Finished Surface Design Level Optional Built to Boundary Wall Location

(Not all items in this legend may be relevant to the lot shown hereon)

#### **NOTES**

This plan has been prepared from preliminary survey plan (SP324834), engineering plans provided on the 04/03/2021 by KN Group Pty Ltd and field survey conducted by Saunders Havill Group in October 2021.

Lot 1117 is restricted to the depth of 15.24 metres below the surface, as defined on the plan M3172.

Development approval for reconfiguration of a lot Application No: 6898/2019/CA has been approved by Ipswich City Council (18/12/2020) for this lot.

Operational works for this lot have been approved.

A minimum of 1.0m of fill and capping is present on all stage 24 lots. All Fill shall be placed and compacted in a controlled manner under level 1 supervision and certification in accordance with A3798-2007.



	No.	by	Date	Chkd	Description
တ္တ	Α	TBG	19/02/21	BF	Original Issue
senss	В	TBG	09/03/21	KN	Stairs added
<u> </u>	С	TBG	26/10/21	CU	Update as per construction
	D	TG	15/11/21	CU	Fill levels update. Ret Wall update.



STAGE 24

**CROSSING** 

Saunders Havill Group Pty Ltd ABN 24 144 972 949 Brisbane Springfield Rockhampton head office 9 Thompson St Bowen Hills Q 4006 phone 1300 123 SHG web www.saundershavill.com

■ surveying ■ town planning ■ urban design ■ environmental management ■ landscape architecture

This Disclosure Plan is prepared for the sole purpose of satisfying the Disclosure requirements of the Land Sales Act and SHOULD NOT be used for any other purpose, particularly As-constructed purposes. This information is compiled from Design plans only, unless otherwise stated, and therefore is subject to final survey and construction of operational works.

## Disclosure Plan for Proposed Lot 1117 (Restricted) on SP324834


Described as part of Lot 9001 (Restricted) on SP317662 Existing Title Reference: 51250851

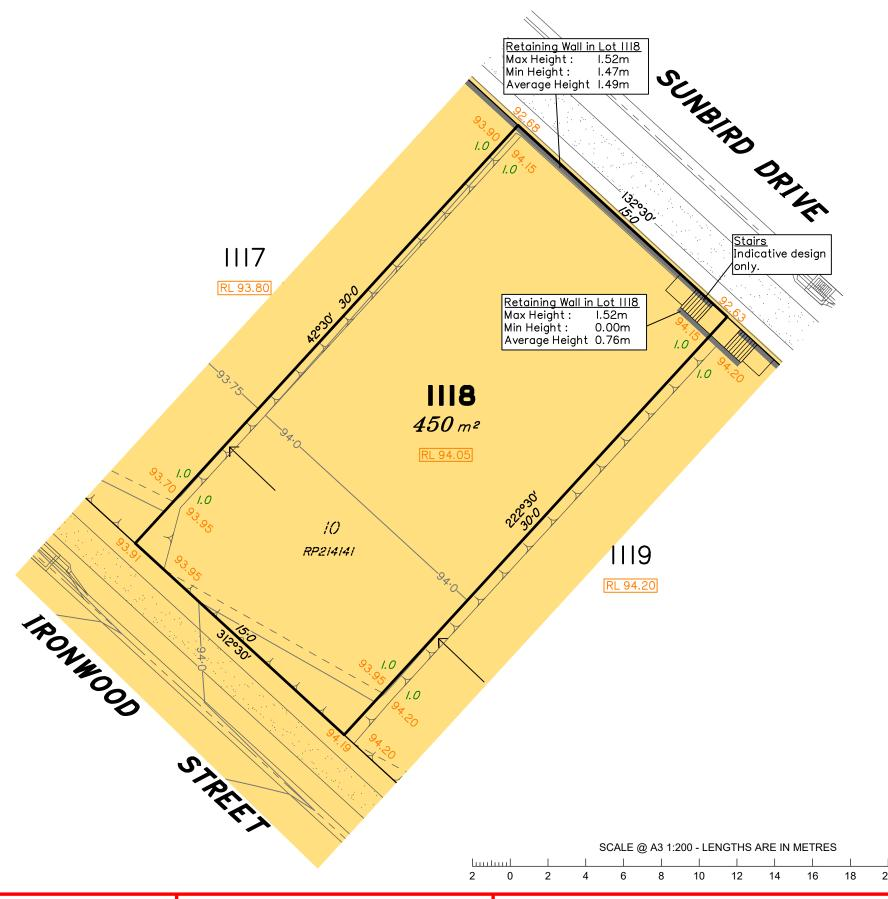
Locality of Redbank Plains (Ipswich City Council)

Level Datum: AHD der. Origin of Levels: PM203519 RL of Origin: 92.27m Contour Interval: 0.25m

Scale @A3 1: 200







Area of Cut Area of Fill **Design Contours** Depth of Fill Top of Batter Toe of Batter Preferred Pad Level Retaining Wall Finished Surface Design Level

(Not all items in this legend may be relevant to the lot shown hereon)

#### **NOTES**

This plan has been prepared from preliminary survey plan (SP324834), engineering plans provided on the 04/03/2021 by KN Group Pty Ltd and field survey conducted by Saunders Havill Group in October 2021.

Optional Built to Boundary Wall Location

Lot 1118 is restricted to the depth of 15.24 metres below the surface, as defined on the plan M3172.

Development approval for reconfiguration of a lot Application No: 6898/2019/CA has been approved by Ipswich City Council (18/12/2020) for this lot.

Operational works for this lot have been approved.

A minimum of 1.0m of fill and capping is present on all stage 24 lots. All Fill shall be placed and compacted in a controlled manner under level 1 supervision and certification in accordance with A3798-2007.



	No.	by	Date	Chkd	Description
S	Α	TBG	19/02/21	BF	Original Issue
senss	В	TBG	09/03/21	KN	Stairs added
<u> </u>	С	TBG	26/10/21	CU	Update as per construction
	D	TG	15/11/21	CU	Fill levels update. Ret Wall update.



group

STAGE 24

**CROSSING** 

Saunders Havill Group Pty Ltd ABN 24 144 972 949 Brisbane Springfield Rockhampton head office 9 Thompson St Bowen Hills Q 4006

phone 1300 123 SHG web www.saundershavill.com

■ surveying ■ town planning ■ urban design ■ environmental management ■ landscape architecture

This Disclosure Plan is prepared for the sole purpose of satisfying the Disclosure requirements of the Land Sales Act and SHOULD NOT be used for any other purpose, particularly As-constructed purposes. This information is compiled from Design plans only, unless otherwise stated, and therefore is subject to final survey and construction of operational works.

## Disclosure Plan for Proposed Lot 1118 (Restricted) on SP324834

Described as part of Lot 9001 (Restricted) on SP317662 Existing Title Reference: 51250851

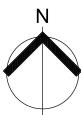
Locality of Redbank Plains (Ipswich City Council)

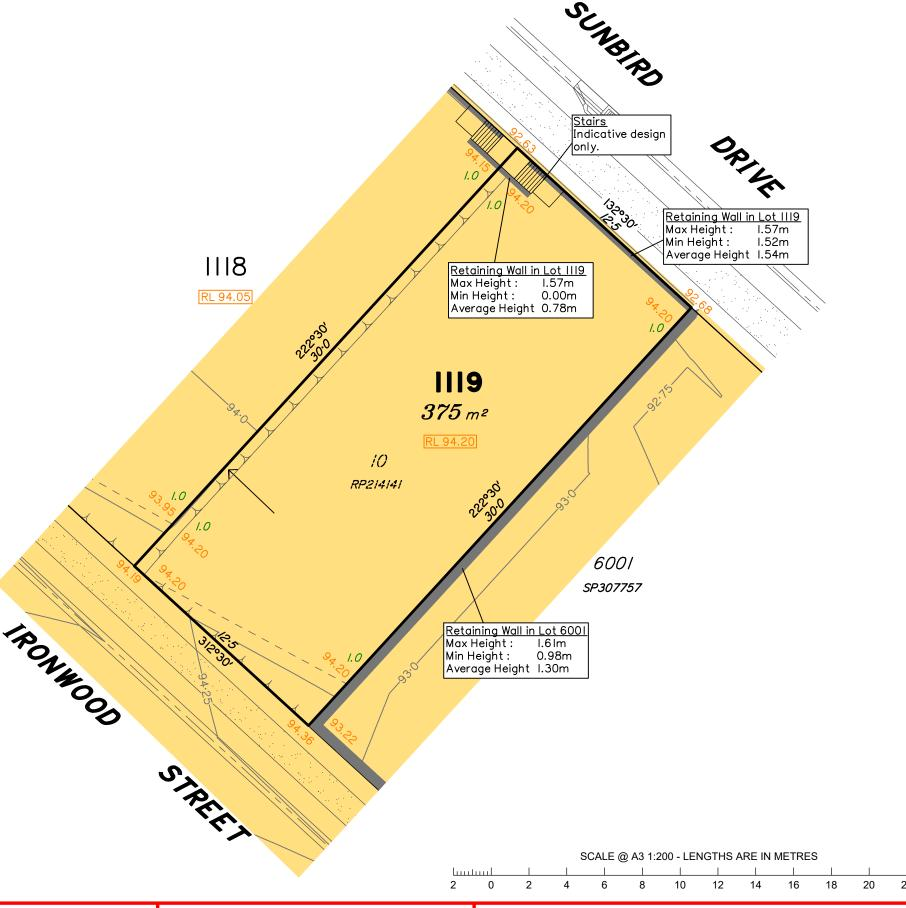
Level Datum: AHD der. Origin of Levels: PM203519

RL of Origin: 92.27m Contour Interval: 0.25m


Scale @A3 1: 200











(Not all items in this legend may be relevant to the lot shown hereon)

#### **NOTES**

This plan has been prepared from preliminary survey plan (SP324834), engineering plans provided on the 04/03/2021 by KN Group Pty Ltd and field survey conducted by Saunders Havill Group in October 2021.

Lot 1119 is restricted to the depth of 15.24 metres below the surface, as defined on the plan M3172.

Development approval for reconfiguration of a lot Application No: 6898/2019/CA has been approved by Ipswich City Council (18/12/2020) for this lot.

Operational works for this lot have been approved.

A minimum of 1.0m of fill and capping is present on all stage 24 lots. All Fill shall be placed and compacted in a controlled manner under level 1 supervision and certification in accordance with A3798-2007.



	No.	by	Date	Chkd	Description
S	Α	TBG	19/02/21	BF	Original Issue
senss	В	TBG	09/03/21	KN	Stairs added
<u> </u>	С	TBG	26/10/21	CU	Update as per construction
	D	TG	15/11/21	CU	Fill levels update. Ret Wall update.



STAGE 24

**CROSSING** 

Saunders Havill Group Pty Ltd ABN 24 144 972 949 Brisbane Springfield Rockhampton head office 9 Thompson St Bowen Hills Q 4006 phone 1300 123 SHG web www.saundershavill.com

This Disclosure Plan is prepared for the sole purpose of satisfying the Disclosure requirements of the Land Sales Act and SHOULD NOT be used for any other purpose, particularly As-constructed purposes. This information is compiled from Design plans only, unless otherwise stated, and therefore is subject to final survey and construction of operational works.

## Disclosure Plan for Proposed Lot 1119 (Restricted) on SP324834

Described as part of Lot 9001 (Restricted) on SP317662 Existing Title Reference: 51250851

Locality of Redbank Plains (Ipswich City Council)

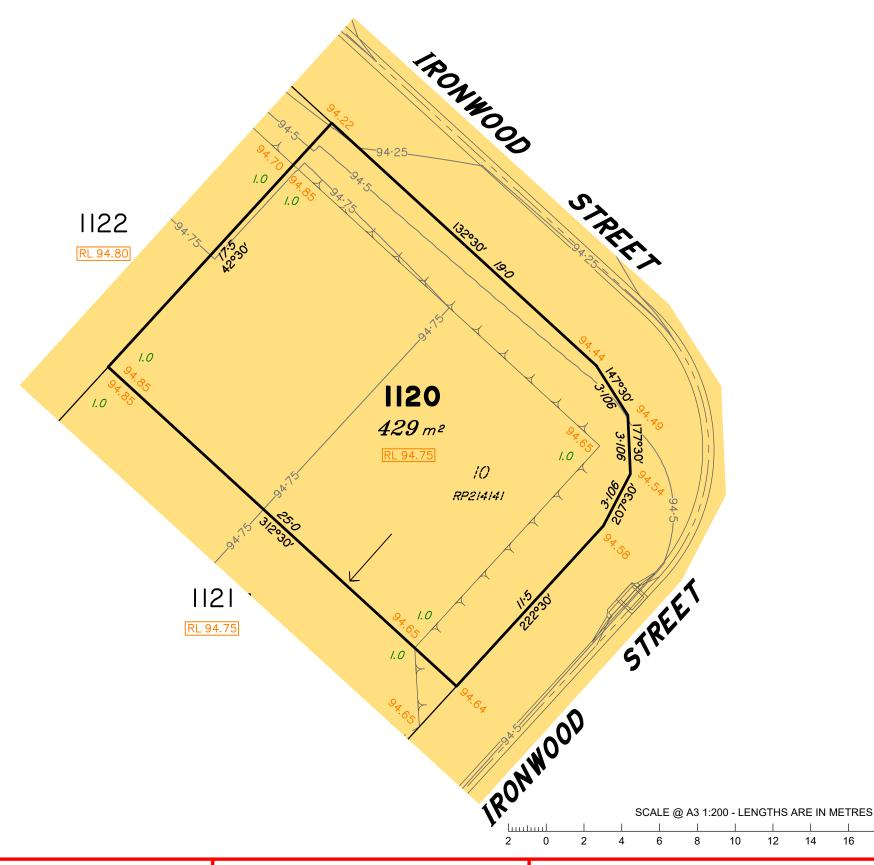
Level Datum: AHD der. Origin of Levels: PM203519 RL of Origin: 92.27m

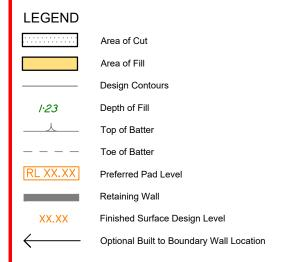
Contour Interval: 0.25m

Scale @A3 1: 200









(Not all items in this legend may be relevant to the lot shown hereon)

#### **NOTES**

This plan has been prepared from preliminary survey plan (SP324834) and engineering plans provided on the 11/02/2021 by KN Group Pty Ltd.

Lot 1120 is restricted to the depth of 15.24 metres below the surface, as defined on the plan M3172.

Development approval for reconfiguration of a lot Application No: 6898/2019/CA has been approved by Ipswich City Council (18/12/2020) for this lot.

Operational works for this lot have been approved.

A minimum of 1.0m of fill and capping is present on all stage 24 lots. All Fill shall be placed and compacted in a controlled manner under level 1 supervision and certification in accordance with A3798-2007.



	No.	by	Date	Chkd	Description
S	Α	TBG	19/02/21	BF	Original Issue
enss	В	TG	15/11/21	CU	Fill levels update
<u>8</u>					



STAGE 24

**CROSSING** 

Saunders Havill Group Pty Ltd ABN 24 144 972 949 head office 9 Thompson St Bowen Hills Q 4006 phone 1300 123 SHG web www.saundershavill.com

Brisbane Springfield Rockhampton ø surveying ø town planning ø urban design ø environmental management ø landscape architecture

This Disclosure Plan is prepared for the sole purpose of satisfying the Disclosure requirements of the Land Sales Act and SHOULD NOT be used for any other purpose, particularly As-constructed purposes. This information is compiled from Design plans only, unless otherwise stated, and therefore is subject to final survey and construction of operational works.

## Disclosure Plan for Proposed Lot 1120 (Restricted) on SP324834

Described as part of Lot 9001 (Restricted) on SP317662 Existing Title Reference: 51250851

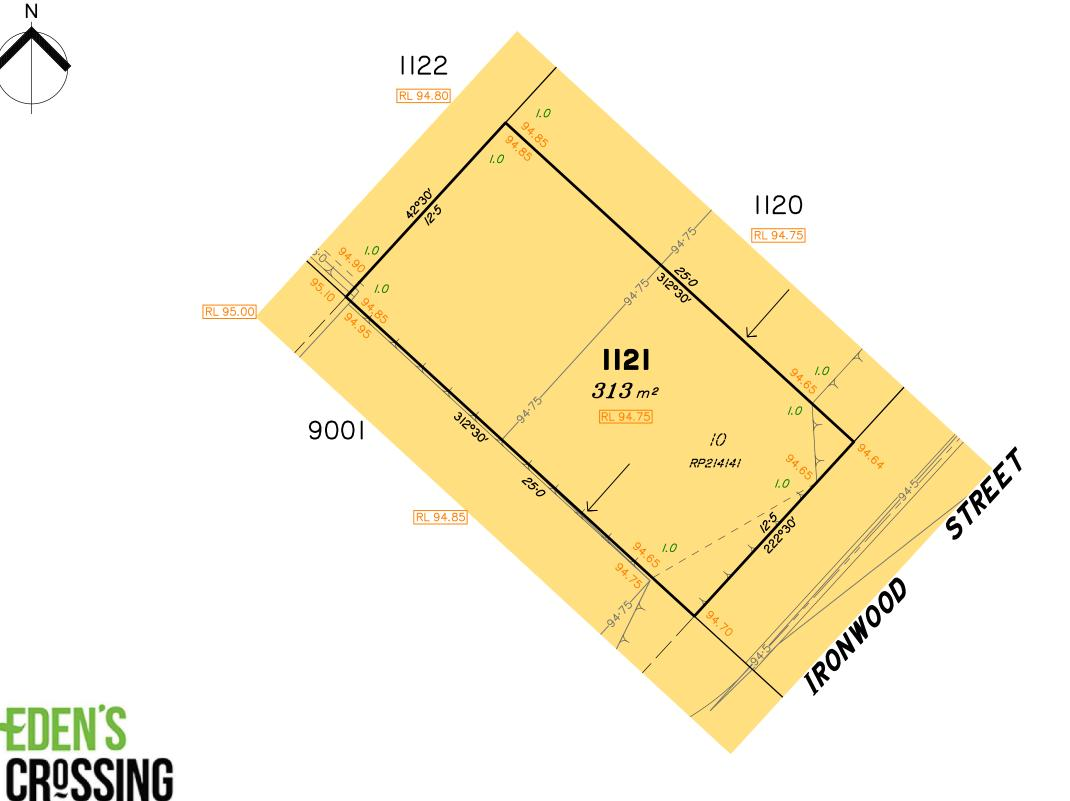
Locality of Redbank Plains (Ipswich City Council)

Level Datum: AHD der. Origin of Levels: PM203519 RL of Origin: 92.27m Contour Interval: 0.25m

Scale @A3 1: 200







**LEGEND** Area of Cut Area of Fill **Design Contours** Depth of Fill Top of Batter Toe of Batter Preferred Pad Level Retaining Wall Finished Surface Design Level Optional Built to Boundary Wall Location

(Not all items in this legend may be relevant to the lot shown hereon)

#### **NOTES**

This plan has been prepared from preliminary survey plan (SP324834) and engineering plans provided on the 11/02/2021 by KN Group Pty Ltd.

Lot 1121 is restricted to the depth of 15.24 metres below the surface, as defined on the plan M3172.

Development approval for reconfiguration of a lot Application No: 6898/2019/CA has been approved by Ipswich City Council (18/12/2020) for this lot.

Operational works for this lot have been approved.

A minimum of 1.0m of fill and capping is present on all stage 24 lots. All Fill shall be placed and compacted in a controlled manner under level 1 supervision and certification in accordance with A3798-2007.



	No.	by	Date	Chkd	Description
S	Α	TBG	19/02/21	BF	Original Issue
enssi	В	TG	15/11/21	CU	Fill levels update
<u>8</u>					



STAGE 24

Saunders Havill Group Pty Ltd ABN 24 144 972 949 Brisbane Springfield Rockhampton head office 9 Thompson St Bowen Hills Q 4006 phone 1300 123 SHG web www.saundershavill.com

This Disclosure Plan is prepared for the sole purpose of satisfying the Disclosure requirements of the Land Sales Act and SHOULD NOT be used for any other purpose, particularly As-constructed purposes. This information is compiled from Design plans only, unless otherwise stated, and therefore is subject to final survey and construction of operational works.

Juntuml 2

## Disclosure Plan for Proposed Lot 1121 (Restricted) on SP324834

SCALE @ A3 1:200 - LENGTHS ARE IN METRES

Described as part of Lot 9001 (Restricted) on SP317662 Existing Title Reference: 51250851

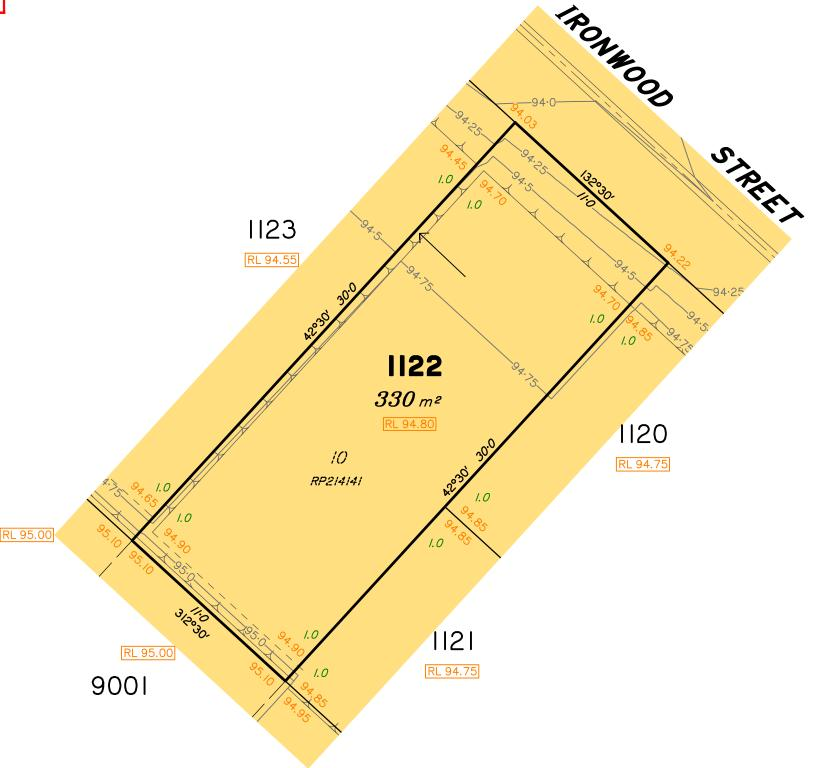
Locality of Redbank Plains (Ipswich City Council)

Level Datum: AHD der. Origin of Levels: PM203519 RL of Origin: 92.27m Contour Interval: 0.25m

Scale @A3 1: 200







Area of Cut Area of Fill **Design Contours** Depth of Fill Top of Batter

Toe of Batter Preferred Pad Level

Retaining Wall Finished Surface Design Level

Optional Built to Boundary Wall Location

(Not all items in this legend may be relevant to the lot shown hereon)

#### **NOTES**

This plan has been prepared from preliminary survey plan (SP324834) and engineering plans provided on the 11/02/2021 by KN Group Pty Ltd.

Lot 1122 is restricted to the depth of 15.24 metres below the surface, as defined on the plan M3172.

Development approval for reconfiguration of a lot Application No: 6898/2019/CA has been approved by Ipswich City Council (18/12/2020) for this lot.

Operational works for this lot have been approved.

A minimum of 1.0m of fill and capping is present on all stage 24 lots. All Fill shall be placed and compacted in a controlled manner under level 1 supervision and certification in accordance with A3798-2007.



ı		No.	by	Date	Chkd	Description
ı	S	Α	TBG	19/02/21	BF	Original Issue
ı	senss	В	TG	15/11/21	CU	Fill levels update
ı	<u>8</u>					
ı						



STAGE 24

**CROSSING** 

Saunders Havill Group Pty Ltd ABN 24 144 972 949 Brisbane Springfield Rockhampton head office 9 Thompson St Bowen Hills Q 4006 phone 1300 123 SHG web www.saundershavill.com

RL 94.85

This Disclosure Plan is prepared for the sole purpose of satisfying the Disclosure requirements of the Land Sales Act and SHOULD NOT be used for any other purpose, particularly As-constructed purposes. This information is compiled from Design plans only, unless otherwise stated, and therefore is subject to final survey and construction of operational works.

Juntuml 2

0

## Disclosure Plan for Proposed Lot 1122 (Restricted) on SP324834

SCALE @ A3 1:200 - LENGTHS ARE IN METRES

Described as part of Lot 9001 (Restricted) on SP317662 Existing Title Reference: 51250851

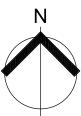
Locality of Redbank Plains (Ipswich City Council)

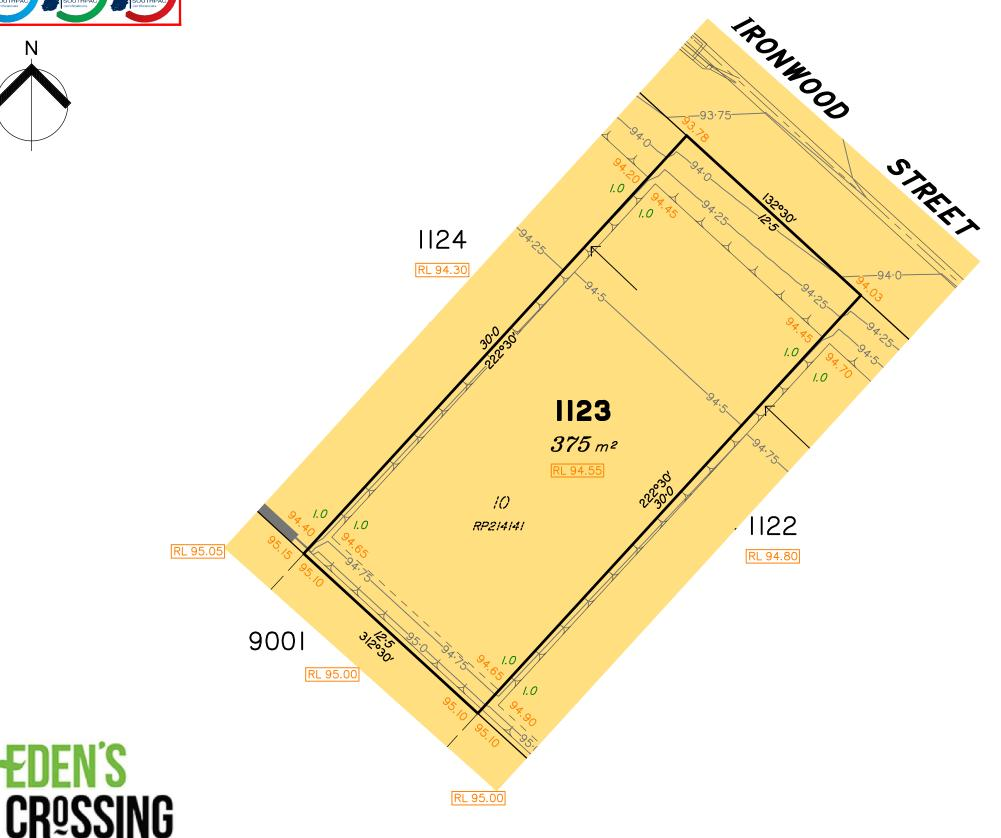
Level Datum: AHD der. Origin of Levels: PM203519

RL of Origin: 92.27m Contour Interval: 0.25m

Scale @A3 1: 200









Area of Cut Area of Fill **Design Contours** Depth of Fill Top of Batter

Preferred Pad Level

Retaining Wall Finished Surface Design Level Optional Built to Boundary Wall Location

Toe of Batter

(Not all items in this legend may be relevant to the lot shown hereon)

#### **NOTES**

This plan has been prepared from preliminary survey plan (SP324834) and engineering plans provided on the 11/02/2021 by KN Group Pty Ltd.

Lot 1123 is restricted to the depth of 15.24 metres below the surface, as defined on the plan M3172.

Development approval for reconfiguration of a lot Application No: 6898/2019/CA has been approved by Ipswich City Council (18/12/2020) for this lot.

Operational works for this lot have been approved.

A minimum of 1.0m of fill and capping is present on all stage 24 lots. All Fill shall be placed and compacted in a controlled manner under level 1 supervision and certification in accordance with A3798-2007.



	No.	by	Date	Chkd	Description
S	Α	TBG	19/02/21	BF	Original Issue
enss	В	TG	15/11/21	CU	Fill levels update
~					



STAGE 24

Saunders Havill Group Pty Ltd ABN 24 144 972 949 Brisbane Springfield Rockhampton head office 9 Thompson St Bowen Hills Q 4006 phone 1300 123 SHG web www.saundershavill.com

This Disclosure Plan is prepared for the sole purpose of satisfying the Disclosure requirements of the Land Sales Act and SHOULD NOT be used for any other purpose, particularly As-constructed purposes. This information is compiled from Design plans only, unless otherwise stated, and therefore is subject to final survey and construction of operational works.

## Disclosure Plan for Proposed Lot 1123 (Restricted) on SP324834

22

SCALE @ A3 1:200 - LENGTHS ARE IN METRES

Described as part of Lot 9001 (Restricted) on SP317662 Existing Title Reference: 51250851

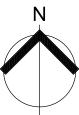
Locality of Redbank Plains (Ipswich City Council)

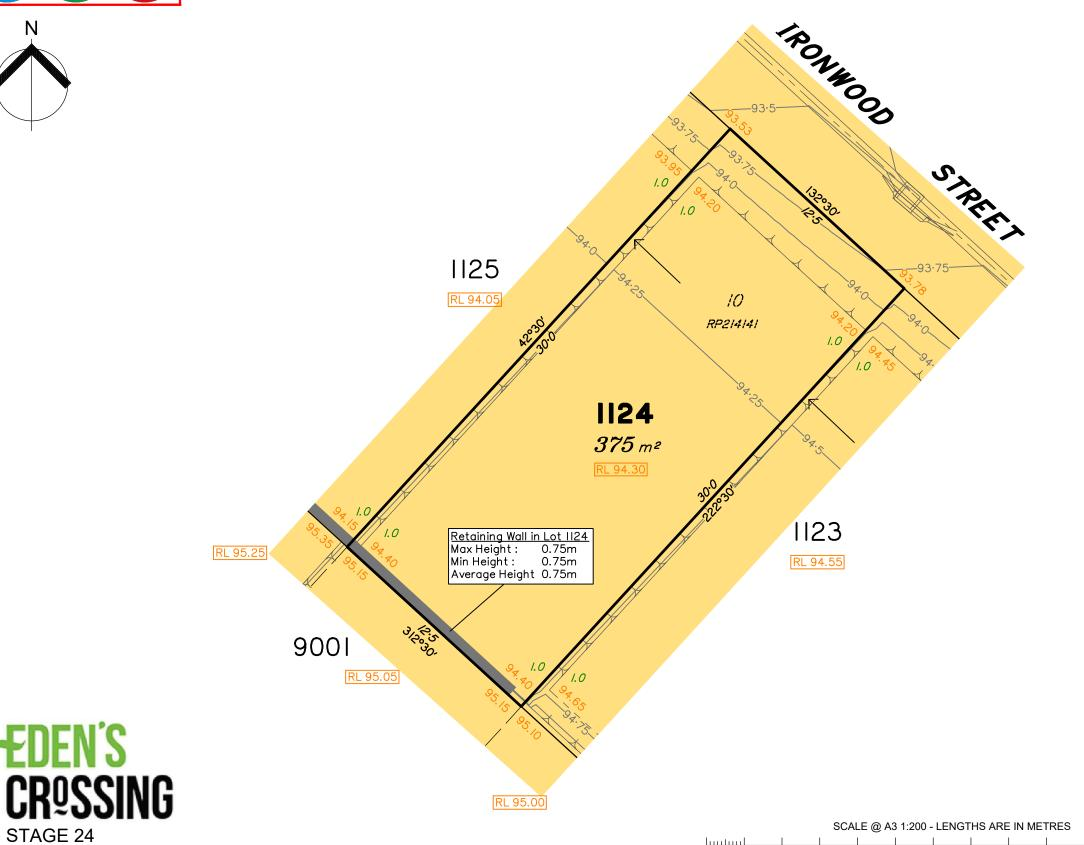
Level Datum: AHD der. Origin of Levels: PM203519 RL of Origin: 92.27m

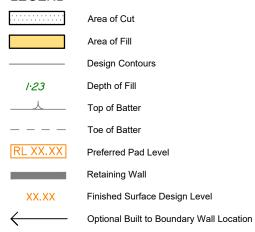
Contour Interval: 0.25m

Scale @A3 1: 200









(Not all items in this legend may be relevant to the lot shown hereon)

#### **NOTES**

This plan has been prepared from preliminary survey plan (SP324834), engineering plans provided on the 04/03/2021 by KN Group Pty Ltd and field survey conducted by Saunders Havill Group in October 2021.

Lot 1124 is restricted to the depth of 15.24 metres below the surface, as defined on the plan M3172.

Development approval for reconfiguration of a lot Application No: 6898/2019/CA has been approved by Ipswich City Council (18/12/2020) for this lot.

Operational works for this lot have been approved.

A minimum of 1.0m of fill and capping is present on all stage 24 lots. All Fill shall be placed and compacted in a controlled manner under level 1 supervision and certification in accordance with A3798-2007.



ı		INO.	Dy	Date	Cliku	Description
	se	Α	TBG	19/02/21	BF	Original Issue
ı	ssue	В	TBG	26/10/21	CU	Update as per construction
ı	<u>8</u>	С	TG	15/11/21	CU	Fill levels update
ı						
ı						



STAGE 24

Saunders Havill Group Pty Ltd ABN 24 144 972 949 Brisbane Springfield Rockhampton head office 9 Thompson St Bowen Hills Q 4006 phone 1300 123 SHG web www.saundershavill.com

This Disclosure Plan is prepared for the sole purpose of satisfying the Disclosure requirements of the Land Sales Act and SHOULD NOT be used for any other purpose, particularly As-constructed purposes. This information is compiled from Design plans only, unless otherwise stated, and therefore is subject to final survey and construction of operational works.

2

0

## Disclosure Plan for Proposed Lot 1124 (Restricted) on SP324834

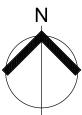
Described as part of Lot 9001 (Restricted) on SP317662 Existing Title Reference: 51250851

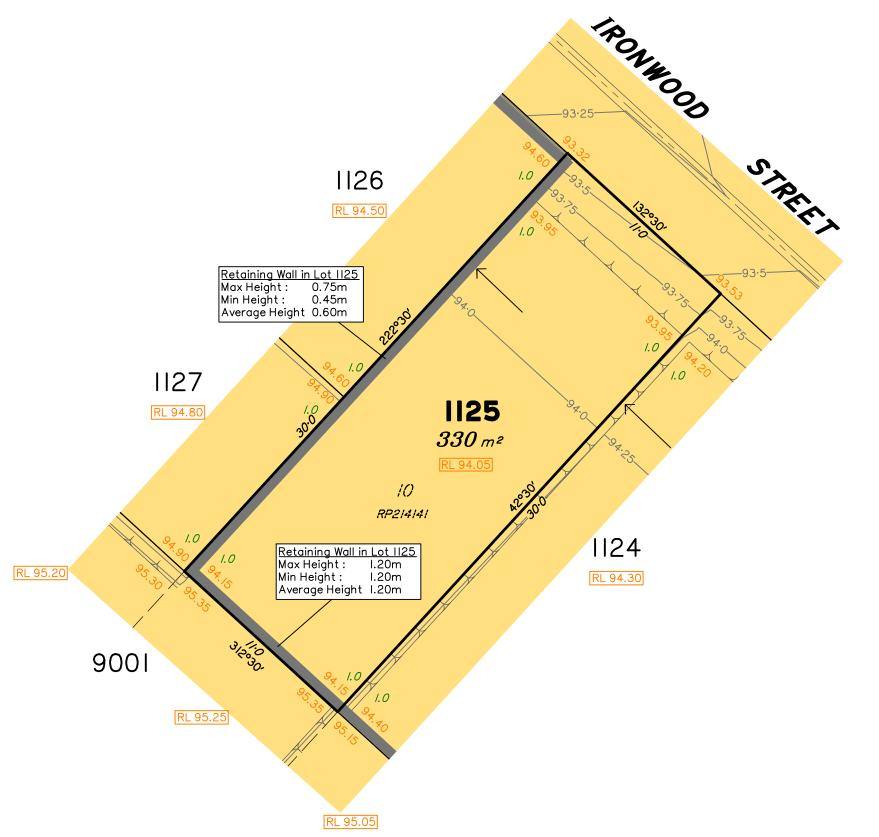
Locality of Redbank Plains (Ipswich City Council)


Level Datum: AHD der. Origin of Levels: PM203519 RL of Origin: 92.27m Contour Interval: 0.25m

Scale @A3 1: 200









(Not all items in this legend may be relevant to the lot shown hereon)

#### **NOTES**

This plan has been prepared from preliminary survey plan (SP324834) and engineering plans provided on the 11/02/2021 by KN Group Pty Ltd.

Lot 1125 is restricted to the depth of 15.24 metres below the surface, as defined on the plan M3172.

Development approval for reconfiguration of a lot Application No: 6898/2019/CA has been approved by Ipswich City Council (18/12/2020) for this lot.

Operational works for this lot have been approved.

A minimum of 1.0m of fill and capping is present on all stage 24 lots. All Fill shall be placed and compacted in a controlled manner under level 1 supervision and certification in accordance with A3798-2007.

## PEET

	No.	by	Date	Chkd	Description
s	Α	TBG	19/02/21	BF	Original Issue
senss	В	TG	15/11/21	CU	Fill levels update
<u>88</u>					



Disclosure Plan for Proposed Lot 1125 (Restricted) on SP324834

Described as part of Lot 9001 (Restricted) on SP317662 Existing Title Reference: 51250851

Locality of Redbank Plains (Ipswich City Council)

saunders havill group

Saunders Havill Group Pty Ltd ABN 24 144 972 949
Brisbane Springfield Rockhampton
head office 9 Thompson St Bowen Hills Q 4006
phone I300 I23 SHG web www.saundershavill.com

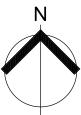
surveying stown planning surban design senvironmental management slandscape architecture

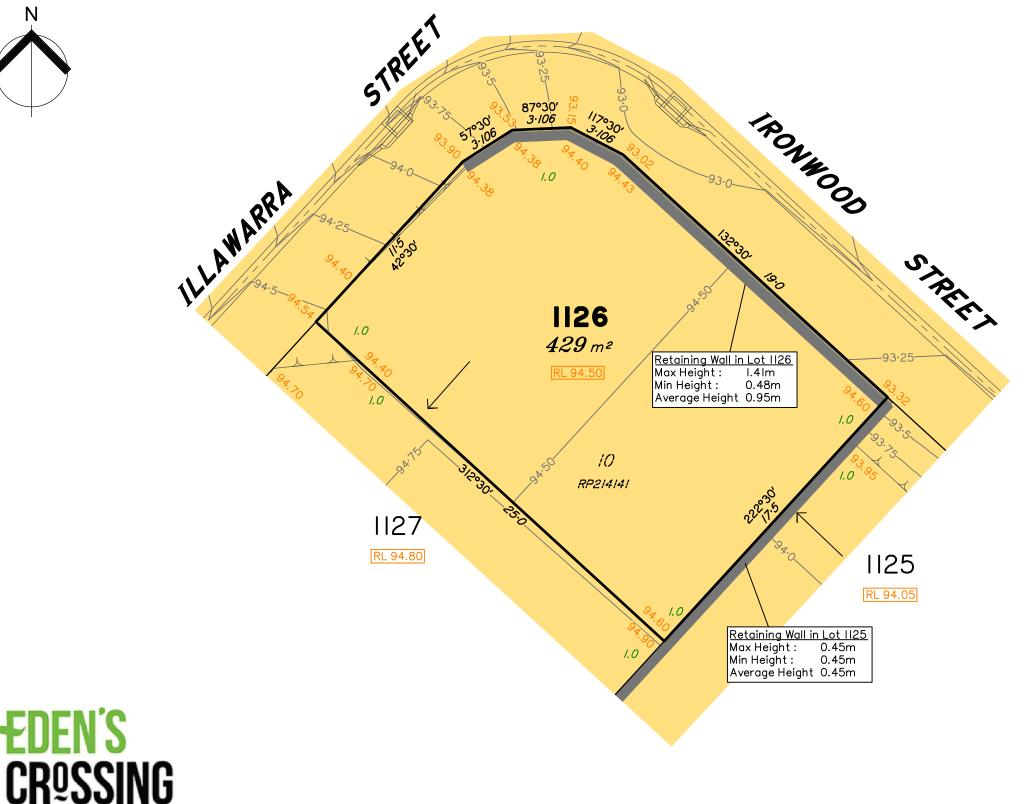
This Disclosure Plan is prepared for the sole purpose of satisfying the Disclosure requirements of the Land Sales Act and SHOULD NOT be used for any other purpose, particularly As-constructed purposes. This information is compiled from Design plans only, unless otherwise stated, and therefore is subject to final survey and construction of operational works.

Level Datum: AHD der.
Origin of Levels: PM203519
RL of Origin: 92.27m
Contour Interval: 0.25m

Scale @A3 1: 200







Area of Cut Area of Fill **Design Contours** 

Depth of Fill

Top of Batter Toe of Batter

Preferred Pad Level Retaining Wall

Finished Surface Design Level Optional Built to Boundary Wall Location

(Not all items in this legend may be relevant to the lot shown hereon)

#### **NOTES**

This plan has been prepared from preliminary survey plan (SP324834) and engineering plans provided on the 11/02/2021 by KN Group Pty Ltd.

Lot 1126 is restricted to the depth of 15.24 metres below the surface, as defined on the plan M3172.

Development approval for reconfiguration of a lot Application No: 6898/2019/CA has been approved by Ipswich City Council (18/12/2020) for this lot.

Operational works for this lot have been approved.

A minimum of 1.0m of fill and capping is present on all stage 24 lots. All Fill shall be placed and compacted in a controlled manner under level 1 supervision and certification in accordance with A3798-2007.



	No.	by	Date	Chkd	Description
S	Α	TBG	19/02/21	BF	Original Issue
senss	В	TG	15/11/21	CU	Fill levels update
<u>8</u>					



STAGE 24

Saunders Havill Group Pty Ltd ABN 24 144 972 949 Brisbane Springfield Rockhampton head office 9 Thompson St Bowen Hills Q 4006 phone 1300 123 SHG web www.saundershavill.com

This Disclosure Plan is prepared for the sole purpose of satisfying the Disclosure requirements of the Land Sales Act and SHOULD NOT be used for any other purpose, particularly As-constructed purposes. This information is compiled from Design plans only, unless otherwise stated, and therefore is subject to final survey and construction of operational works.

Juntuml 0

## Disclosure Plan for Proposed Lot 1126 (Restricted) on SP324834

SCALE @ A3 1:200 - LENGTHS ARE IN METRES

Described as part of Lot 9001 (Restricted) on SP317662 Existing Title Reference: 51250851

Locality of Redbank Plains (Ipswich City Council)

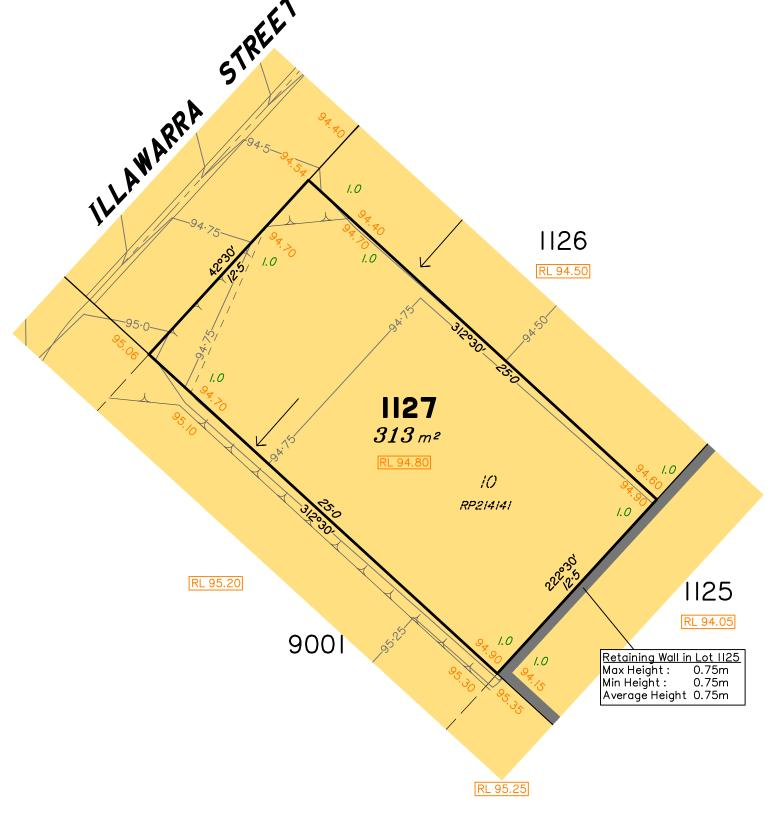
Level Datum: AHD der. Origin of Levels: PM203519

RL of Origin: 92.27m Contour Interval: 0.25m

Scale @A3 1: 200







**CROSSING** STAGE 24

SCALE @ A3 1:200 - LENGTHS ARE IN METRES Juntuml 2

**LEGEND** Area of Cut Area of Fill **Design Contours** Depth of Fill Top of Batter Toe of Batter Preferred Pad Level Retaining Wall Finished Surface Design Level Optional Built to Boundary Wall Location (Not all items in this legend may be relevant to

#### **NOTES**

the lot shown hereon)

This plan has been prepared from preliminary survey plan (SP324834) and engineering plans provided on the 11/02/2021 by KN Group Pty Ltd.

Lot 1127 is restricted to the depth of 15.24 metres below the surface, as defined on the plan M3172.

Development approval for reconfiguration of a lot Application No: 6898/2019/CA has been approved by Ipswich City Council (18/12/2020) for this lot.

Operational works for this lot have been approved.

A minimum of 1.0m of fill and capping is present on all stage 24 lots. All Fill shall be placed and compacted in a controlled manner under level 1 supervision and certification in accordance with A3798-2007.



		No.	by	Date	Chkd	Description
	S	Α	TBG	19/02/21	BF	Original Issue
	enssi	В	TBG	15/11/21	CU	Fill levels update
	<u>8</u>					



Saunders Havill Group Pty Ltd ABN 24 144 972 949 Brisbane Springfield Rockhampton head office 9 Thompson St Bowen Hills Q 4006 phone 1300 123 SHG web www.saundershavill.com

This Disclosure Plan is prepared for the sole purpose of satisfying the Disclosure requirements of the Land Sales Act and SHOULD NOT be used for any other purpose, particularly As-constructed purposes. This information is compiled from Design plans only, unless otherwise stated, and therefore is subject to final survey and construction of operational works.

## Disclosure Plan for Proposed Lot 1127 (Restricted) on SP324834


Described as part of Lot 9001 (Restricted) on SP317662 Existing Title Reference: 51250851

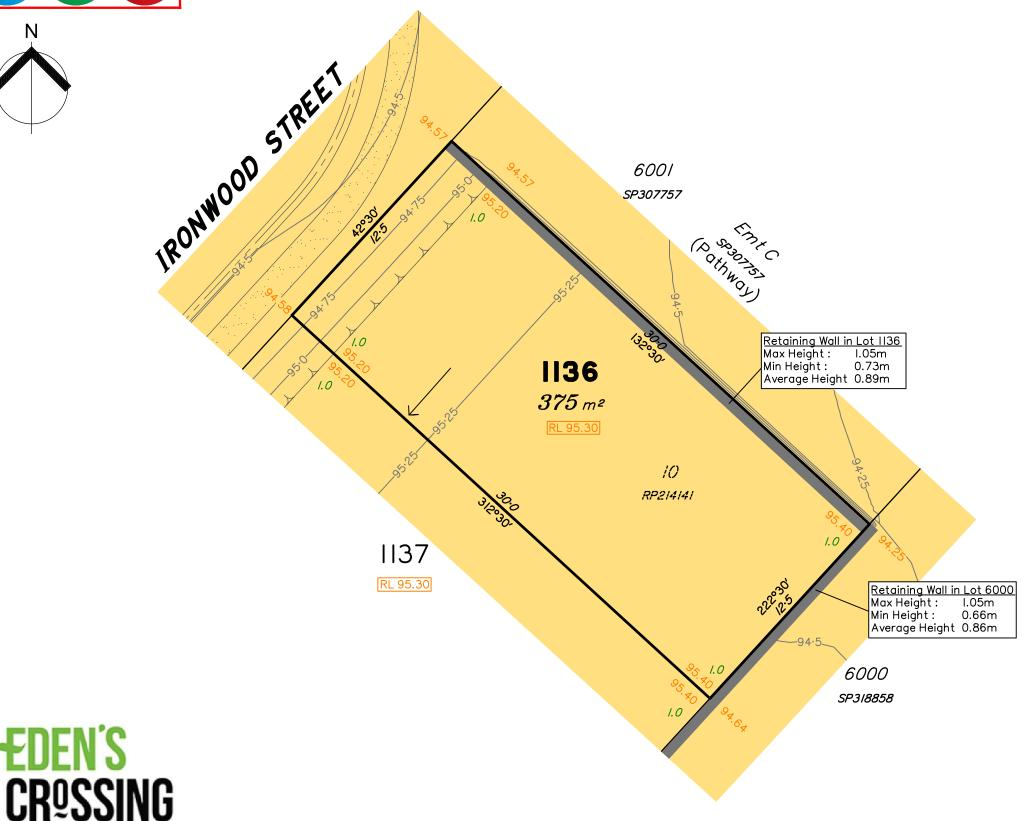
Locality of Redbank Plains (Ipswich City Council)

Level Datum: AHD der. Origin of Levels: PM203519 RL of Origin: 92.27m Contour Interval: 0.25m

Scale @A3 1: 200









Area of Cut Area of Fill **Design Contours** Depth of Fill Top of Batter

Preferred Pad Level

Toe of Batter

Retaining Wall Finished Surface Design Level Optional Built to Boundary Wall Location

(Not all items in this legend may be relevant to the lot shown hereon)

#### **NOTES**

This plan has been prepared from preliminary survey plan (SP324834) and engineering plans provided on the 11/02/2021 by KN Group Pty Ltd.

Lot 1136 is restricted to the depth of 15.24 metres below the surface, as defined on the plan M3172.

Development approval for reconfiguration of a lot Application No: 6898/2019/CA has been approved by Ipswich City Council (18/12/2020) for this lot.

Operational works for this lot have been approved.

A minimum of 1.0m of fill and capping is present on all stage 24 lots. All Fill shall be placed and compacted in a controlled manner under level 1 supervision and certification in accordance with A3798-2007.



ı		No.	by	Date	Chkd	Description
ı	S	Α	TBG	19/02/21	BF	Original Issue
ı	senss	В	TBG	19/08/21	TG	Northern ret wall moved inside Lot
ı	<u>8</u>	С	TBG	15/11/21	CU	Fill levels update



STAGE 24

Saunders Havill Group Pty Ltd ABN 24 144 972 949 Brisbane Springfield Rockhampton head office 9 Thompson St Bowen Hills Q 4006 phone 1300 123 SHG web www.saundershavill.com

This Disclosure Plan is prepared for the sole purpose of satisfying the Disclosure requirements of the Land Sales Act and SHOULD NOT be used for any other purpose, particularly As-constructed purposes. This information is compiled from Design plans only, unless otherwise stated, and therefore is subject to final survey and construction of operational works.

Junton

## Disclosure Plan for Proposed Lot 1136 (Restricted) on SP324834

SCALE @ A3 1:200 - LENGTHS ARE IN METRES

Described as part of Lot 9001 (Restricted) on SP317662 Existing Title Reference: 51250851


Locality of Redbank Plains (Ipswich City Council)

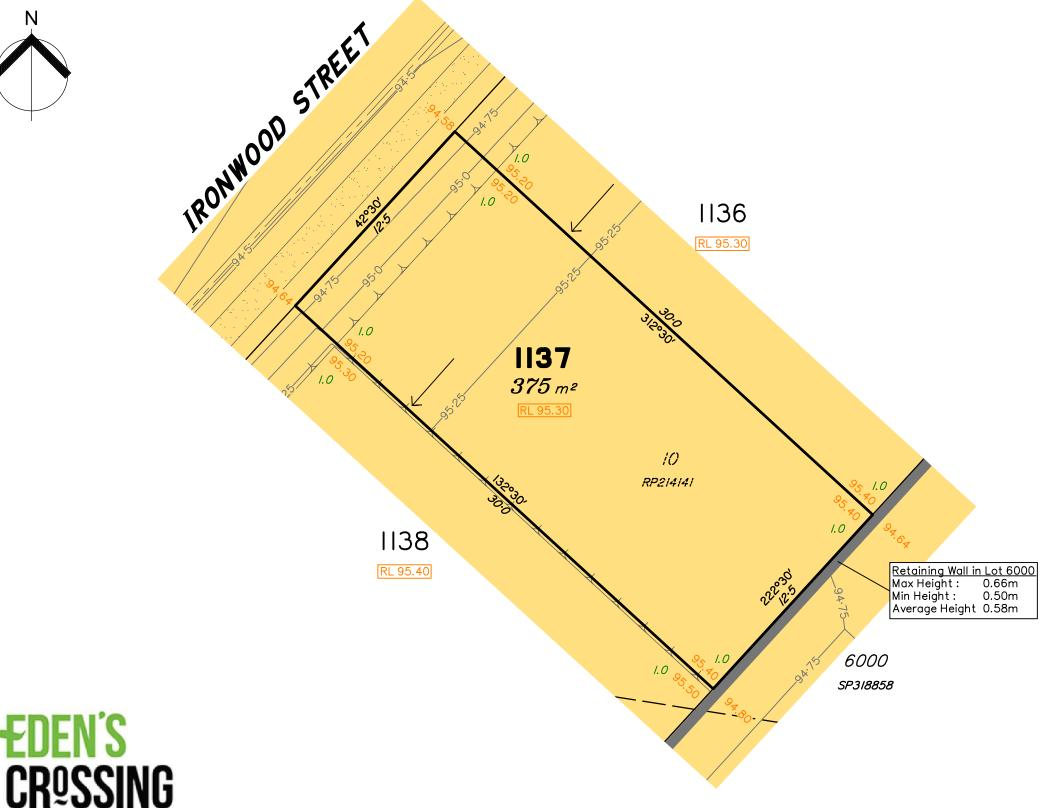
Level Datum: AHD der. Origin of Levels: PM203519

RL of Origin: 92.27m Contour Interval: 0.25m

Scale @A3 1: 200







Area of Cut Area of Fill **Design Contours** Depth of Fill Top of Batter Toe of Batter Preferred Pad Level Retaining Wall Finished Surface Design Level

(Not all items in this legend may be relevant to the lot shown hereon)

#### **NOTES**

This plan has been prepared from preliminary survey plan (SP324834) and engineering plans provided on the 11/02/2021 by KN Group Pty Ltd.

Optional Built to Boundary Wall Location

Lot 1137 is restricted to the depth of 15.24 metres below the surface, as defined on the plan M3172.

Development approval for reconfiguration of a lot Application No: 6898/2019/CA has been approved by Ipswich City Council (18/12/2020) for this lot.

Operational works for this lot have been approved.

A minimum of 1.0m of fill and capping is present on all stage 24 lots. All Fill shall be placed and compacted in a controlled manner under level 1 supervision and certification in accordance with A3798-2007.



	No.	by	Date	Chkd	Description
senss	Α	TBG	19/02/21	BF	Original Issue
	В	TBG	15/11/21	CU	Fill levels update
<u>8</u>					



STAGE 24

Saunders Havill Group Pty Ltd ABN 24 144 972 949 head office 9 Thompson St Bowen Hills Q 4006 phone 1300 123 SHG web www.saundershavill.com

Brisbane Springfield Rockhampton

This Disclosure Plan is prepared for the sole purpose of satisfying the Disclosure requirements of the Land Sales Act and SHOULD NOT be used for any other purpose, particularly As-constructed purposes. This information is compiled from Design plans only, unless otherwise stated, and therefore is subject to final survey and construction of operational works.

## Disclosure Plan for Proposed Lot 1137 (Restricted) on SP324834

SCALE @ A3 1:200 - LENGTHS ARE IN METRES

Described as part of Lot 9001 (Restricted) on SP317662 Existing Title Reference: 51250851

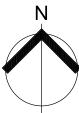
Locality of Redbank Plains (Ipswich City Council)

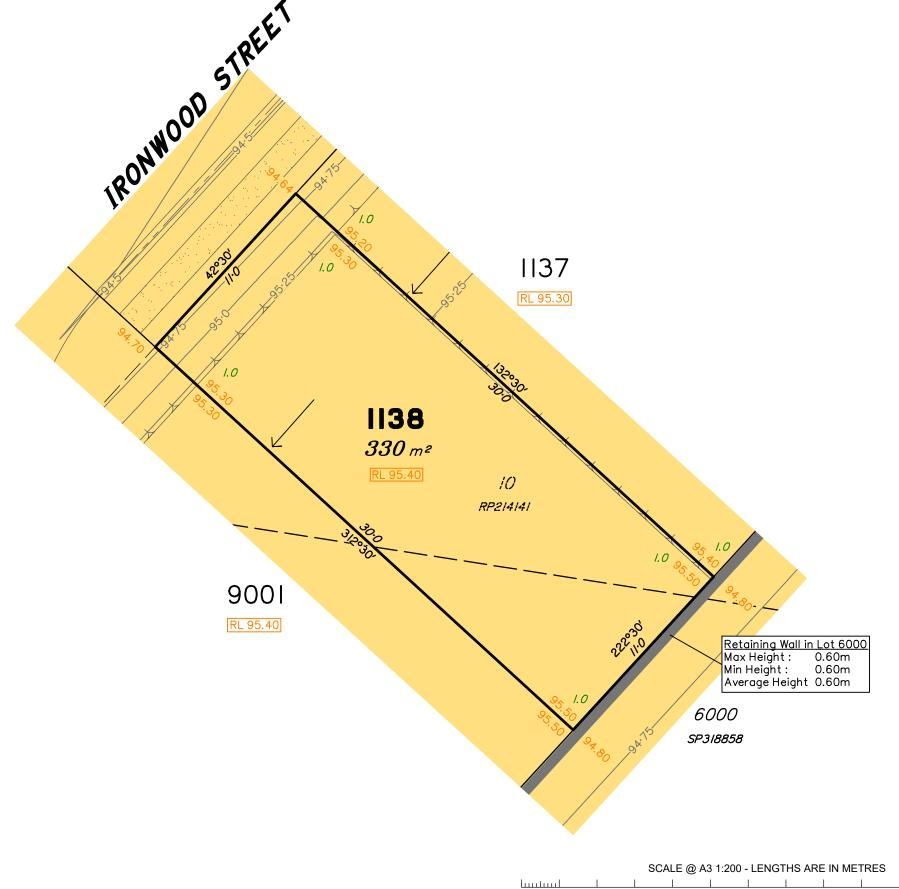
Level Datum: AHD der. Origin of Levels: PM203519 RL of Origin: 92.27m

Contour Interval: 0.25m

Scale @A3 1: 200







# **CROSSING** STAGE 24

This Disclosure Plan is prepared for the sole purpose of satisfying the Disclosure requirements of the Land Sales Act and SHOULD NOT be used for any other purpose, particularly As-constructed purposes. This information is compiled from Design plans only, unless otherwise stated, and therefore is subject to final survey and construction of operational works.

Described as part of Lot 9001 (Restricted) on SP317662 Existing Title Reference: 51250851

Locality of Redbank Plains (Ipswich City Council)

supervision and certification in accordance with A3798-2007. PEET

**LEGEND** 

Area of Cut Area of Fill **Design Contours** Depth of Fill Top of Batter Toe of Batter Preferred Pad Level Retaining Wall

(Not all items in this legend may be relevant to

the lot shown hereon)

KN Group Pty Ltd.

**NOTES** 

M3172.

approved.

Finished Surface Design Level

This plan has been prepared from preliminary survey plan (SP324834) and engineering plans provided on the 11/02/2021 by

Part of Lot 1138 is restricted to the depth of 15.24

metres below the surface, as defined on the plan

Development approval for reconfiguration of a lot

A minimum of 1.0m of fill and capping is present

on all stage 24 lots. All Fill shall be placed and compacted in a controlled manner under level 1

has been approved by Ipswich City Council

Operational works for this lot have been

Application No: 6898/2019/CA

(18/12/2020) for this lot.

Optional Built to Boundary Wall Location

	No.	by	Date	Chkd	Description
S	Α	TBG	19/02/21	BF	Original Issue
enss	В	TBG	15/11/21	CU	Fill levels update
<u>8</u>					



Saunders Havill Group Pty Ltd ABN 24 144 972 949 Brisbane Springfield Rockhampton head office 9 Thompson St Bowen Hills Q 4006 phone 1300 123 SHG web www.saundershavill.com

ø surveying ø town planning ø urban design ø environmental management ø landscape architecture

## Disclosure Plan for Proposed Lot 1138 (Restricted) on SP324834

Level Datum: AHD der. Origin of Levels: PM203519 RL of Origin: 92.27m Contour Interval: 0.25m

Scale @A3 1: 200