



Area of Cut Area of Fill Design Contours Depth of Fill Top of Batter Proposed Future Lot Boundary Preferred Pad Level Retaining Wall Finished Surface Design Level Optional Built to Boundary Wall Location

(Not all items in this legend may be relevant to the lot shown hereon)

NOTES

This plan has been prepared from preliminary survey plan (SP317663) and engineering data provided on the 23/07/2020 by KN Group Pty Ltd.

Development approval was granted for this subdivision by the Ipswich City Council on 12.09.2019. (Application No: 2098/2015/MAOC/A)

All fill shall be placed and compacted in a controlled manner under Level 1 supervision and certification in accordance with AS3798-2007. A minimum of 1.7m of fill to compaction Level 1, is present on all Stage 15 Lots.

Part of Lot 622 is restricted to the depth of 15.24 metres below the surface, as defined by plan M3172.

Lot 622 contains Emt Q on SP317663 for services benefiting Urban Utilities.

Any retaining walls exceeding 1.5m in height may be subject to change from single tier to double tier walls, pending advice / approval from Ipswich City Council.

PEET

	No.	by	Date	Description
senss	Α	TBG	11/08/20	Original Issue
88				



Brisbane Springfield Rockhampton head office 9 Thompson St Bowen Hills Q 4006 phone 1300 123 SHG web www.saundershavill.com

and construction of operational works. 🏿 surveying 🎜 town planning 🗗 urban design 🗗 environmental management 🗗 landscape architecture

purposes. This information is compiled from design plans only, unless otherwise stated, and therefore is subject to final survey

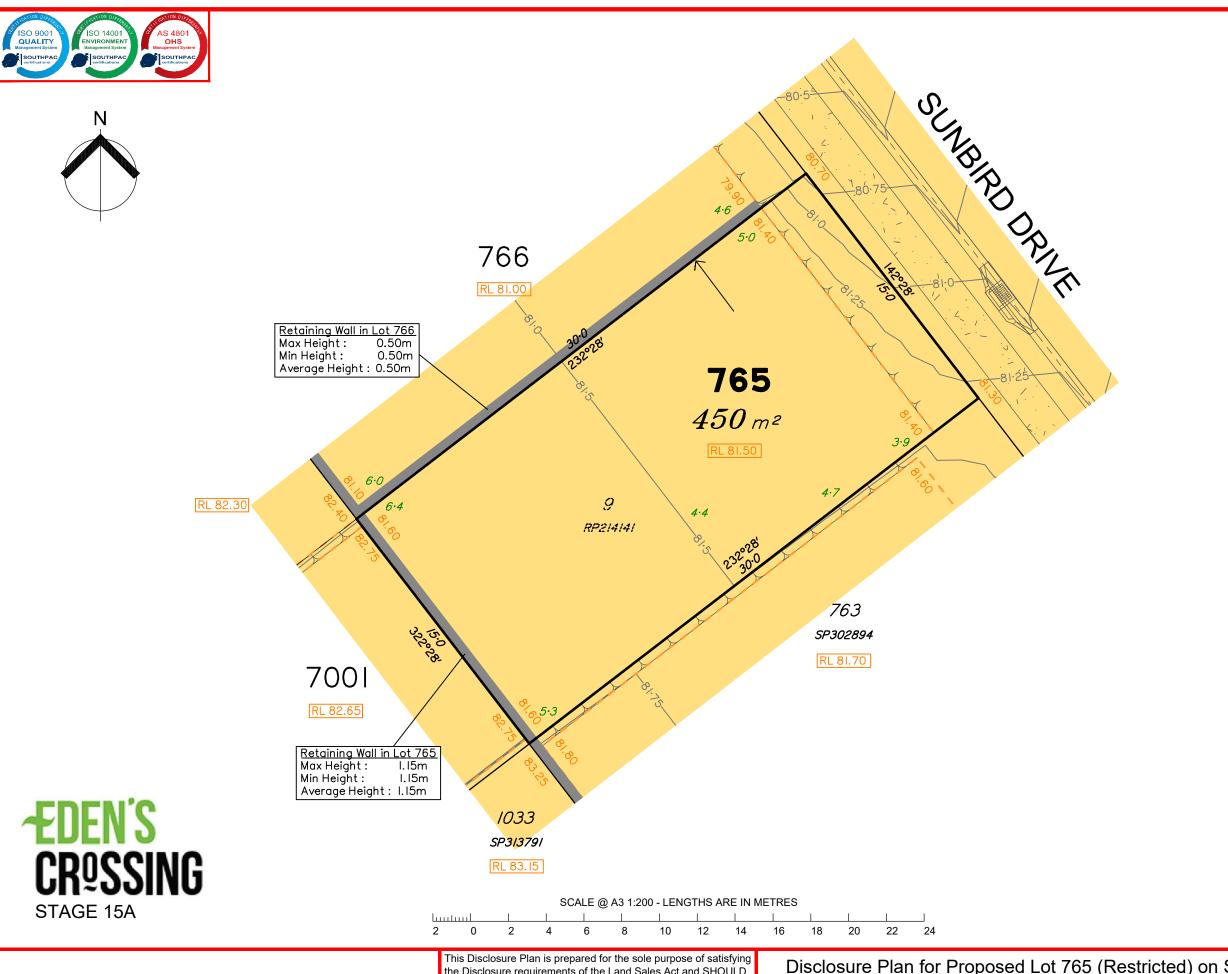
Disclosure Plan for Proposed Lot 622 (Restricted) on SP317663

Described as part of Lot 89 (Restricted) on SL4604 & Lot 9001 (Restricted) on SP302892 Existing Title Reference: 13725046 & 51212946

Locality of Redbank Plains (Ipswich City Council)

Level Datum: AHD der. Origin of Levels: PM203676 RL of Origin: 74.071 Contour Interval: 0.25m

Scale @A3 1: 200





Area of Cut Area of Fill Design Contours

Depth of Fill

Top of Batter

Preferred Pad Level

Retaining Wall

Finished Surface Design Level Optional Built to Boundary Wall Location

Proposed Future Lot Boundary

(Not all items in this legend may be relevant to the lot shown hereon)

NOTES

This plan has been prepared from preliminary survey plan (SP317663) and engineering data provided on the 23/07/2020 by KN Group Pty Ltd.

Development approval was granted for this subdivision by the Ipswich City Council on 12.09.2019. (Application No: 2098/2015/MAOC/A)

All fill shall be placed and compacted in a controlled manner under Level 1 supervision and certification in accordance with AS3798-2007. A minimum of 1.7m of fill to compaction Level 1, is present on all Stage 15 Lots.

Lot 765 is restricted to the depth of 15.24 metres below the surface, as defined by plan M3172.



	No.	by	Date	Description
es	Α	TBG	11/08/20	Original Issue
Issues				



Saunders Havill Group Pty Ltd ABN 24 144 972 949 head office 9 Thompson St Bowen Hills Q 4006 phone 1300 123 SHG web www.saundershavill.com

🏿 surveying 🎜 town planning 🗗 urban design 🗗 environmental management 🗗 landscape architecture

Brisbane Springfield Rockhampton

the Disclosure requirements of the Land Sales Act and SHOULD NOT be used for any other purpose, particularly as-constructed purposes. This information is compiled from design plans only, unless otherwise stated, and therefore is subject to final survey and construction of operational works.

Disclosure Plan for Proposed Lot 765 (Restricted) on SP317663


Described as part of Lot 9001 (Restricted) on SP302892 Existing Title Reference: 51212946

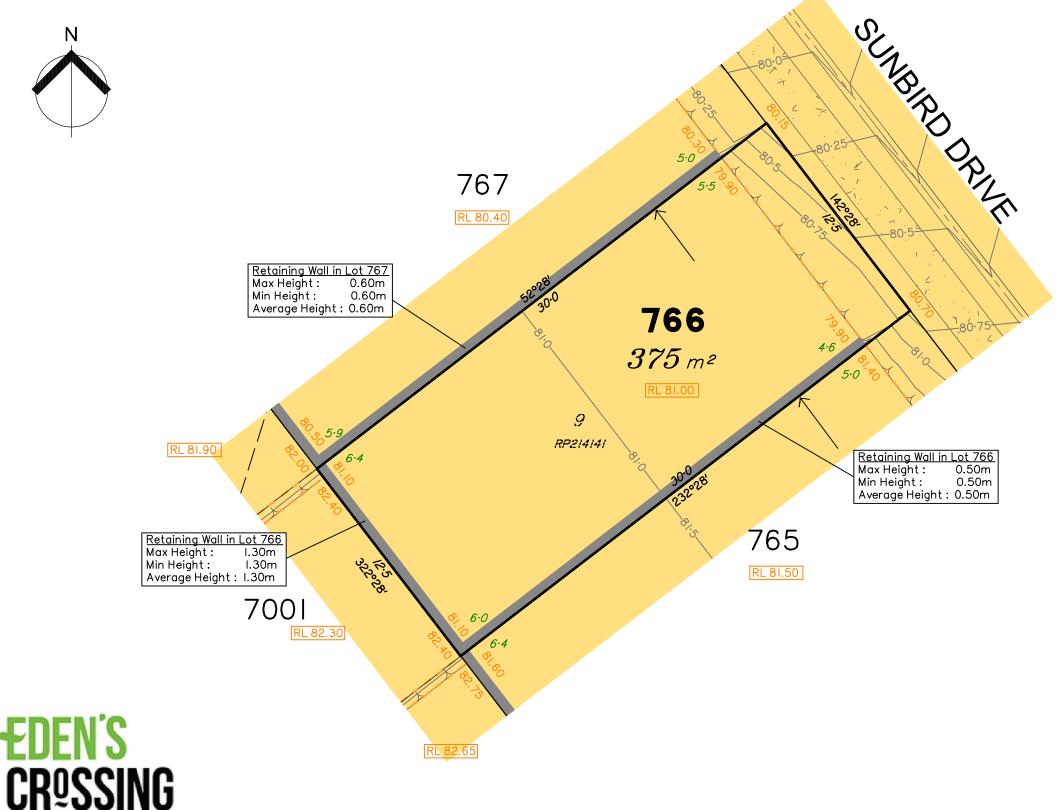
Locality of Redbank Plains (Ipswich City Council)

Level Datum: AHD der. Origin of Levels: PM203676 RL of Origin: 74.071 Contour Interval: 0.25m

Scale @A3 1: 200







LEGEND

Area of Cut Area of Fill Design Contours

Depth of Fill

Top of Batter

Proposed Future Lot Boundary

Preferred Pad Level Retaining Wall

Finished Surface Design Level Optional Built to Boundary Wall Location

(Not all items in this legend may be relevant to the lot shown hereon)

NOTES

This plan has been prepared from preliminary survey plan (SP317663) and engineering data provided on the 23/07/2020 by KN Group Pty Ltd.

Development approval was granted for this subdivision by the Ipswich City Council on 12.09.2019. (Application No: 2098/2015/MAOC/A)

All fill shall be placed and compacted in a controlled manner under Level 1 supervision and certification in accordance with AS3798-2007. A minimum of 1.7m of fill to compaction Level 1, is present on all Stage 15 Lots.

Lot 766 is restricted to the depth of 15.24 metres below the surface, as defined by plan M3172.

PEET

senss	No.	by	Date	Description
es	Α	TBG	11/08/20	Original Issue
Issu				



STAGE 15A

Saunders Havill Group Pty Ltd ABN 24 144 972 949 Brisbane Springfield Rockhampton head office 9 Thompson St Bowen Hills Q 4006 phone 1300 123 SHG web www.saundershavill.com

🏿 surveying 🎜 town planning 🗗 urban design 🗗 environmental management 🗗 landscape architecture

This Disclosure Plan is prepared for the sole purpose of satisfying the Disclosure requirements of the Land Sales Act and SHOULD NOT be used for any other purpose, particularly as-constructed purposes. This information is compiled from design plans only, unless otherwise stated, and therefore is subject to final survey and construction of operational works.

SCALE @ A3 1:200 - LENGTHS ARE IN METRES

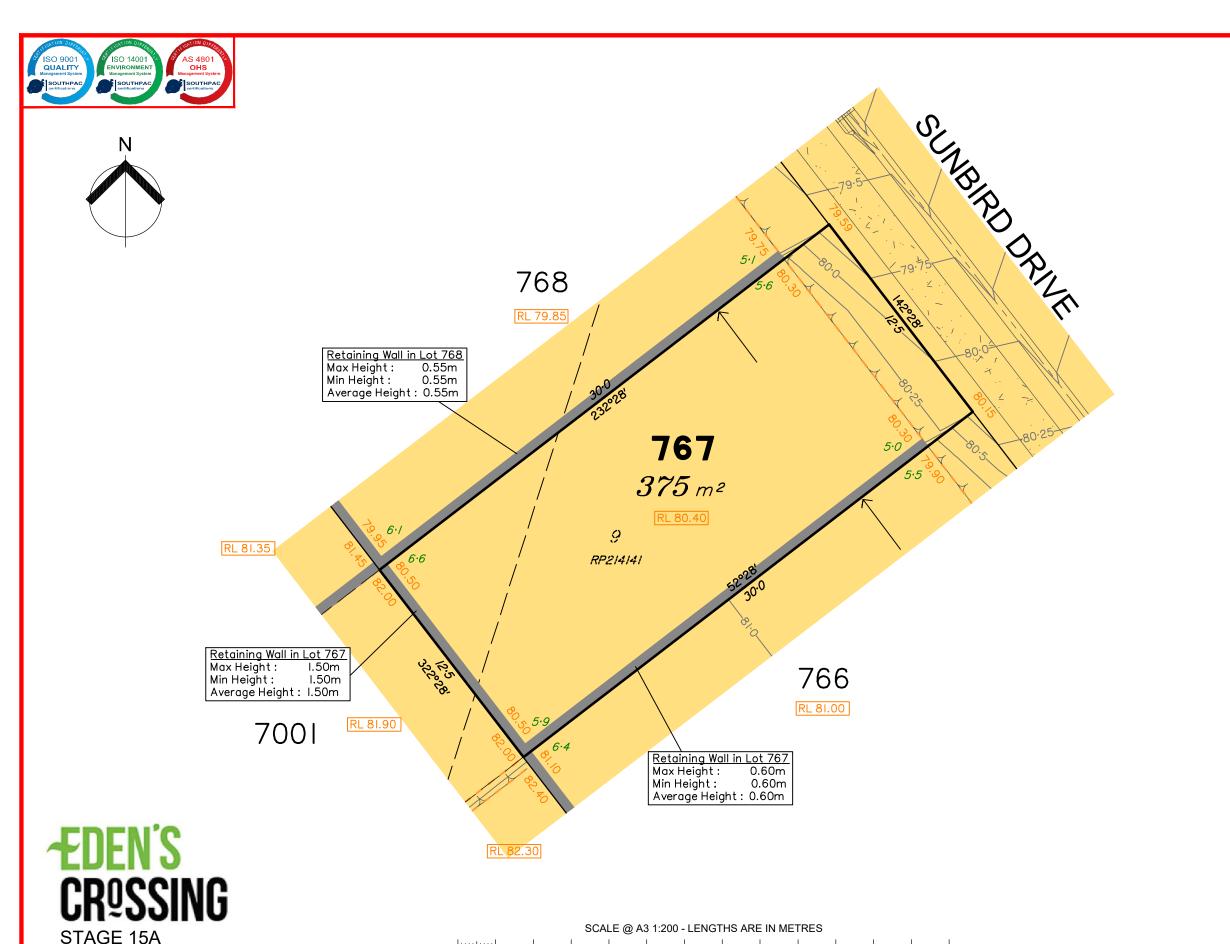
Disclosure Plan for Proposed Lot 766 (Restricted) on SP317663

Described as part of Lot 9001 (Restricted) on SP302892 Existing Title Reference: 51212946

Locality of Redbank Plains (Ipswich City Council)

Level Datum: AHD der. Origin of Levels: PM203676 RL of Origin: 74.071 Contour Interval: 0.25m

Scale @A3 1: 200





Area of Cut Area of Fill Design Contours Depth of Fill Top of Batter

Proposed Future Lot Boundary

Preferred Pad Level Retaining Wall

Finished Surface Design Level Optional Built to Boundary Wall Location

(Not all items in this legend may be relevant to the lot shown hereon)

NOTES

This plan has been prepared from preliminary survey plan (SP317663) and engineering data provided on the 23/07/2020 by KN Group Pty Ltd.

Development approval was granted for this subdivision by the Ipswich City Council on 12.09.2019. (Application No: 2098/2015/MAOC/A)

All fill shall be placed and compacted in a controlled manner under Level 1 supervision and certification in accordance with AS3798-2007. A minimum of 1.7m of fill to compaction Level 1, is present on all Stage 15 Lots.

Part of Lot 767 is restricted to the depth of 15.24 metres below the surface, as defined by plan M3172.

PEET

	No.	by	Date	Description
sanes	Α	TBG	11/08/20	Original Issue
Issı				



Saunders Havill Group Pty Ltd ABN 24 144 972 949 Brisbane Springfield Rockhampton head office 9 Thompson St Bowen Hills Q 4006 phone 1300 123 SHG web www.saundershavill.com

This Disclosure Plan is prepared for the sole purpose of satisfying the Disclosure requirements of the Land Sales Act and SHOULD NOT be used for any other purpose, particularly as-constructed purposes. This information is compiled from design plans only, unless otherwise stated, and therefore is subject to final survey and construction of operational works.

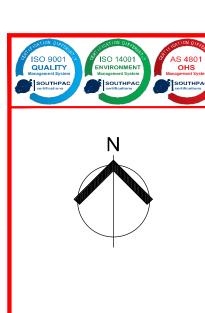
Disclosure Plan for Proposed Lot 767 (Restricted) on SP317663

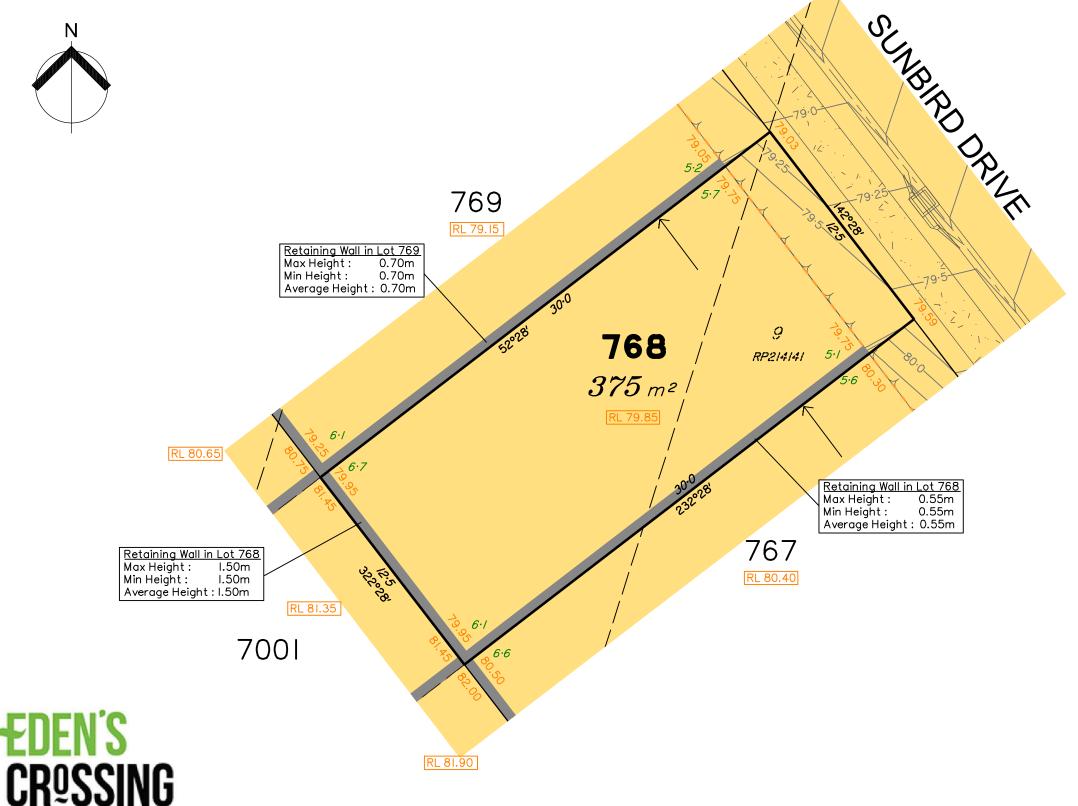
Described as part of Lot 89 (Restricted) on SL4604 & Lot 9001 (Restricted) on SP302892 Existing Title Reference: 13725046 & 51212946

Locality of Redbank Plains (Ipswich City Council)

Level Datum: AHD der. Origin of Levels: PM203676 RL of Origin: 74.071 Contour Interval: 0.25m

Scale @A3 1: 200







Area of Cut Area of Fill Design Contours

Depth of Fill Top of Batter

Proposed Future Lot Boundary

Preferred Pad Level Retaining Wall

Finished Surface Design Level

Optional Built to Boundary Wall Location

(Not all items in this legend may be relevant to the lot shown hereon)

NOTES

This plan has been prepared from preliminary survey plan (SP317663) and engineering data provided on the 23/07/2020 by KN Group Pty Ltd.

Development approval was granted for this subdivision by the Ipswich City Council on 12.09.2019. (Application No: 2098/2015/MAOC/A)

All fill shall be placed and compacted in a controlled manner under Level 1 supervision and certification in accordance with AS3798-2007. A minimum of 1.7m of fill to compaction Level 1, is present on all Stage 15 Lots.

Part of Lot 768 is restricted to the depth of 15.24 metres below the surface, as defined by plan M3172.

PEET

	No.	by	Date	Description
senss	Α	TBG	11/08/20	Original Issue
Issi				



STAGE 15A

Saunders Havill Group Pty Ltd ABN 24 144 972 949 Brisbane Springfield Rockhampton head office 9 Thompson St Bowen Hills Q 4006 phone 1300 123 SHG web www.saundershavill.com

This Disclosure Plan is prepared for the sole purpose of satisfying the Disclosure requirements of the Land Sales Act and SHOULD NOT be used for any other purpose, particularly as-constructed purposes. This information is compiled from design plans only, unless otherwise stated, and therefore is subject to final survey and construction of operational works.

SCALE @ A3 1:200 - LENGTHS ARE IN METRES

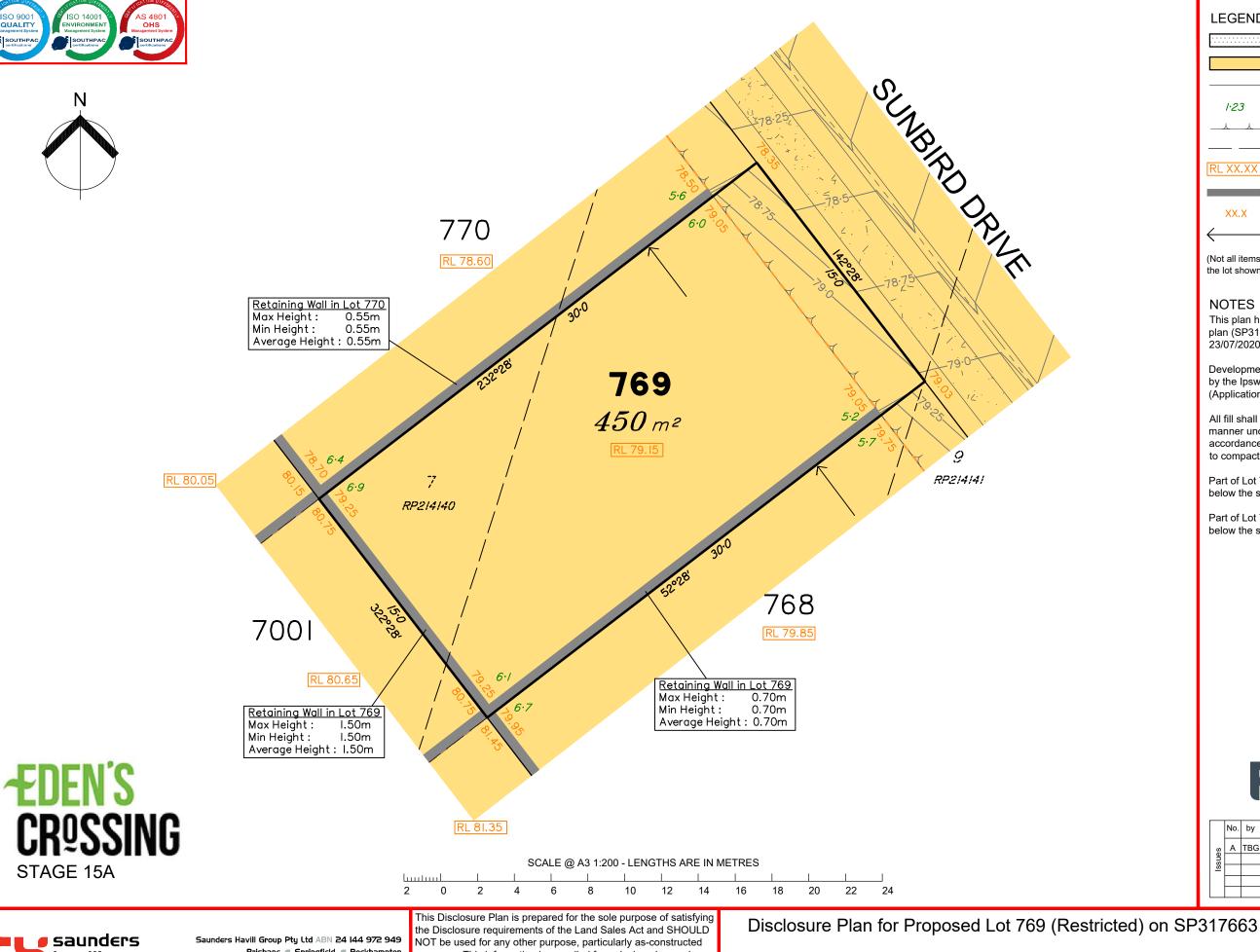
Disclosure Plan for Proposed Lot 768 (Restricted) on SP317663

Described as part of Lot 89 (Restricted) on SL4604 & Lot 9001 (Restricted) on SP302892 Existing Title Reference: 13725046 & 51212946

Locality of Redbank Plains (Ipswich City Council)

Level Datum: AHD der. Origin of Levels: PM203676 RL of Origin: 74.071 Contour Interval: 0.25m

Scale @A3 1: 200





Area of Cut Area of Fill Design Contours Depth of Fill Top of Batter Proposed Future Lot Boundary Preferred Pad Level Retaining Wall

(Not all items in this legend may be relevant to the lot shown hereon)

NOTES

This plan has been prepared from preliminary survey plan (SP317663) and engineering data provided on the 23/07/2020 by KN Group Pty Ltd.

Finished Surface Design Level

Optional Built to Boundary Wall Location

Development approval was granted for this subdivision by the Ipswich City Council on 12.09.2019. (Application No: 2098/2015/MAOC/A)

All fill shall be placed and compacted in a controlled manner under Level 1 supervision and certification in accordance with AS3798-2007. A minimum of 1.7m of fill to compaction Level 1, is present on all Stage 15 Lots.

Part of Lot 769 is restricted to the depth of 18.288 metres below the surface, as defined by plan SL4804.

Part of Lot 769 is restricted to the depth of 15.24 metres below the surface, as defined by plan M3172.



	No.	by	Date	Description
sen	Α	TBG	11/08/20	Original Issue
Issu				



Brisbane Springfield Rockhampton head office 9 Thompson St Bowen Hills Q 4006 phone 1300 123 SHG web www.saundershavill.com

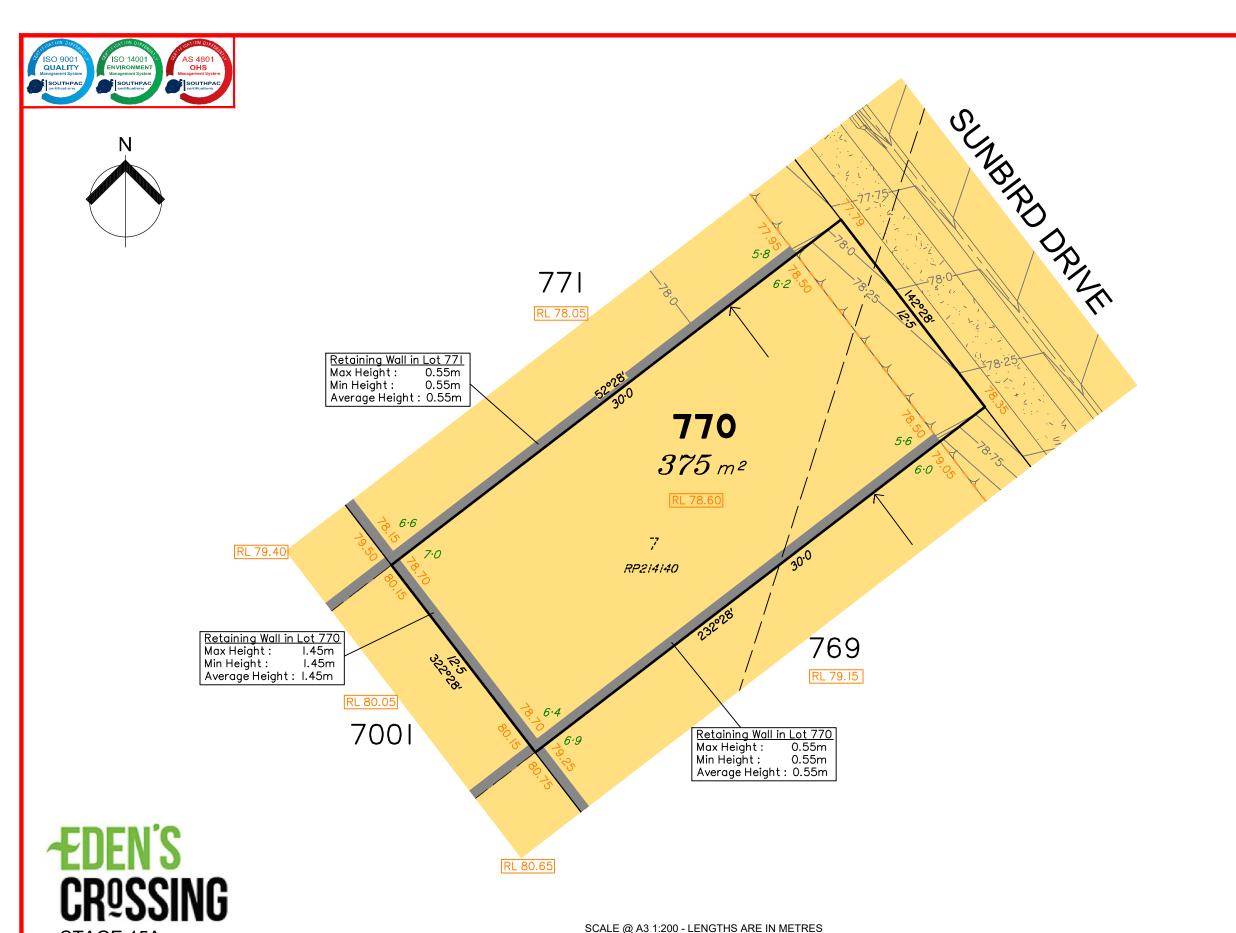
purposes. This information is compiled from design plans only, unless otherwise stated, and therefore is subject to final survey and construction of operational works.

Described as part of Lot 89 (Restricted) on SL4604 & Lot 9001 (Restricted) on SP302892 Existing Title Reference: 13725046 & 51212946

Locality of Redbank Plains (Ipswich City Council)

Level Datum: AHD der. Origin of Levels: PM203676 RL of Origin: 74.071 Contour Interval: 0.25m

Scale @A3 1: 200





Area of Cut

Area of Fill

Design Contours

Depth of Fill

Top of Batter Proposed Future Lot Boundary

Preferred Pad Level

Retaining Wall

Finished Surface Design Level

(Not all items in this legend may be relevant to the lot shown hereon)

NOTES

This plan has been prepared from preliminary survey plan (SP317663) and engineering data provided on the 23/07/2020 by KN Group Pty Ltd.

Optional Built to Boundary Wall Location

Development approval was granted for this subdivision by the Ipswich City Council on 12.09.2019. (Application No: 2098/2015/MAOC/A)

All fill shall be placed and compacted in a controlled manner under Level 1 supervision and certification in accordance with AS3798-2007. A minimum of 1.7m of fill to compaction Level 1, is present on all Stage 15 Lots.

Part of Lot 770 is restricted to the depth of 18.288 metres below the surface, as defined by plan SL4604.

PEET

	No.	by	Date	Description
es	Α	TBG	11/08/20	Original Issue
lssn				



STAGE 15A

Saunders Havill Group Pty Ltd ABN 24 144 972 949 Brisbane Springfield Rockhampton head office 9 Thompson St Bowen Hills Q 4006 phone 1300 123 SHG web www.saundershavill.com

This Disclosure Plan is prepared for the sole purpose of satisfying the Disclosure requirements of the Land Sales Act and SHOULD NOT be used for any other purpose, particularly as-constructed purposes. This information is compiled from design plans only, unless otherwise stated, and therefore is subject to final survey and construction of operational works.

Disclosure Plan for Proposed Lot 770 (Restricted) on SP317663

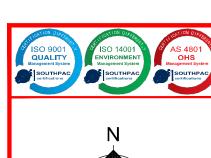
18

Described as part of Lot 89 (Restricted) on SL4604 Existing Title Reference: 13725046

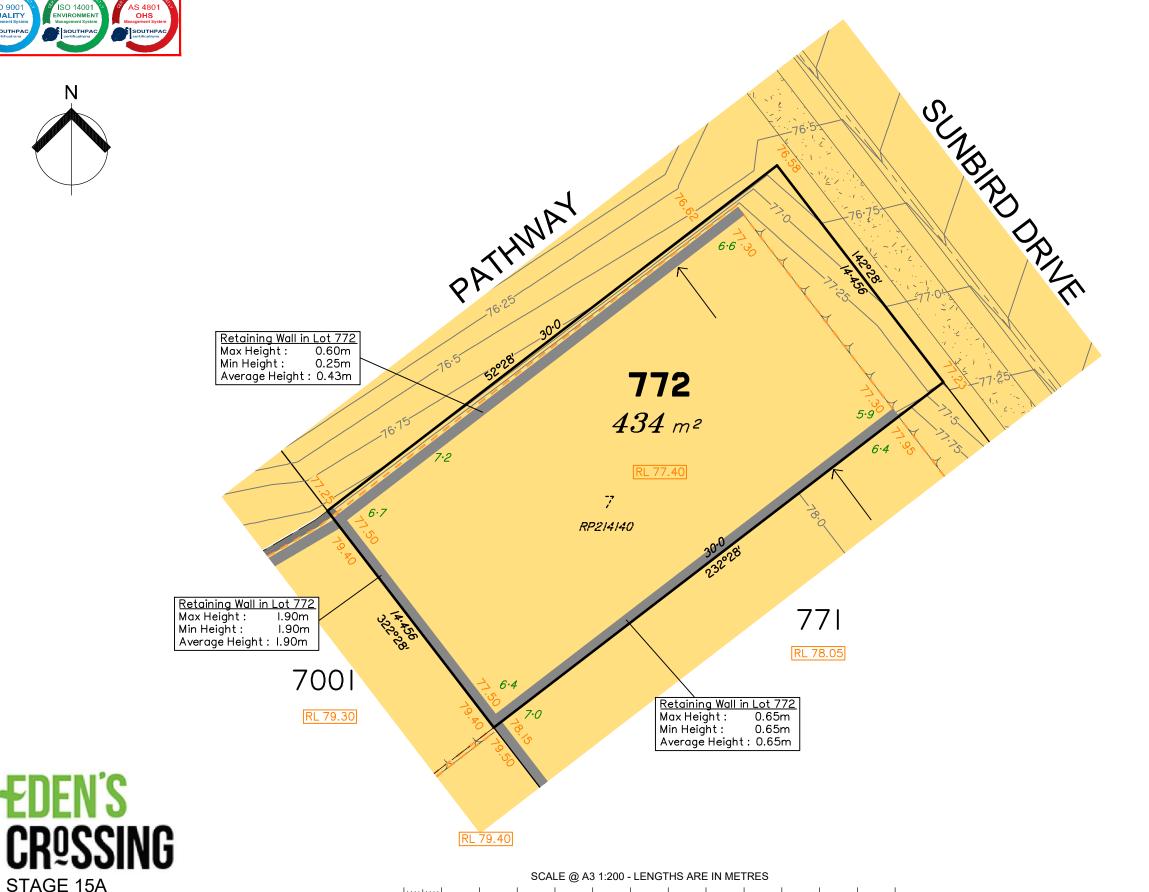
Locality of Redbank Plains (Ipswich City Council)

Level Datum: AHD der. Origin of Levels: PM203676 RL of Origin: 74.071 Contour Interval: 0.25m

Scale @A3 1: 200







18

LEGEND

Area of Cut Area of Fill Design Contours Depth of Fill Top of Batter Proposed Future Lot Boundary Preferred Pad Level Retaining Wall

(Not all items in this legend may be relevant to the lot shown hereon)

NOTES

This plan has been prepared from preliminary survey plan (SP317663) and engineering data provided on the 23/07/2020 by KN Group Pty Ltd.

Finished Surface Design Level

Optional Built to Boundary Wall Location

Development approval was granted for this subdivision by the Ipswich City Council on 12.09.2019. (Application No: 2098/2015/MAOC/A)

All fill shall be placed and compacted in a controlled manner under Level 1 supervision and certification in accordance with AS3798-2007. A minimum of 1.7m of fill to compaction Level 1, is present on all Stage 15 Lots.

Lot 772 is restricted to the depth of 18.288 metres below the surface, as defined by plan SL4604.

Any retaining walls exceeding 1.5m in height may be subject to change from single tier to double tier walls, pending advice / approval from Ipswich City Council.



	No.	by	Date	Description
sen	Α	TBG	11/08/20	Original Issue
Issi				



ÆDEN'S

STAGE 15A

Saunders Havill Group Pty Ltd ABN 24 144 972 949 head office 9 Thompson St Bowen Hills Q 4006 phone 1300 123 SHG web www.saundershavill.com

Brisbane Springfield Rockhampton 🏿 surveying 🎜 town planning 🗗 urban design 🗗 environmental management 🗗 landscape architecture

This Disclosure Plan is prepared for the sole purpose of satisfying the Disclosure requirements of the Land Sales Act and SHOULD NOT be used for any other purpose, particularly as-constructed purposes. This information is compiled from design plans only, unless otherwise stated, and therefore is subject to final survey and construction of operational works.

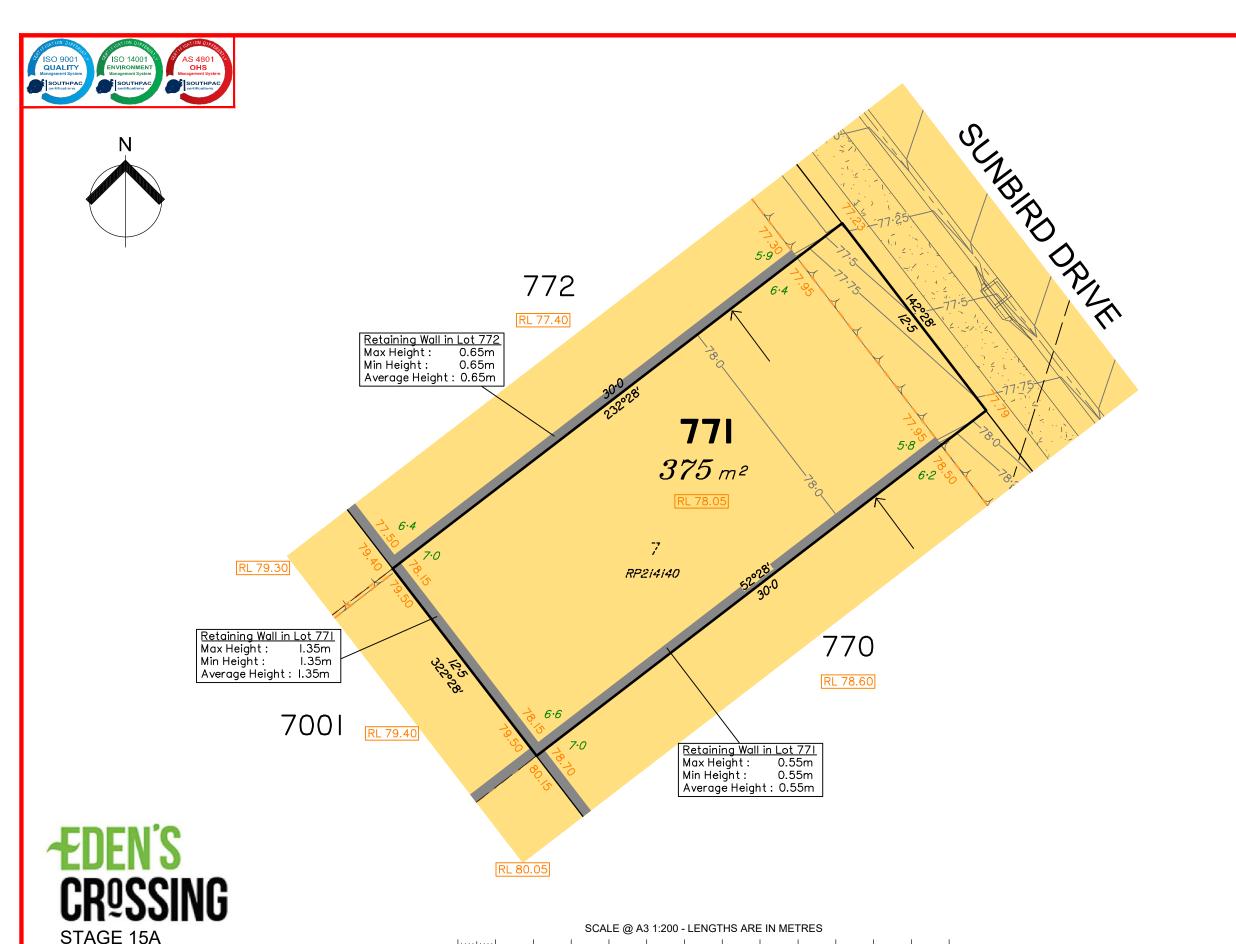
Disclosure Plan for Proposed Lot 772 (Restricted) on SP317663

Described as part of Lot 89 (Restricted) on SL4604 Existing Title Reference: 13725046

Locality of Redbank Plains (Ipswich City Council)

Level Datum: AHD der. Origin of Levels: PM203676 RL of Origin: 74.071 Contour Interval: 0.25m

Scale @A3 1: 200





Area of Cut Area of Fill Design Contours Depth of Fill

Top of Batter Proposed Future Lot Boundary

Preferred Pad Level Retaining Wall

Finished Surface Design Level Optional Built to Boundary Wall Location

(Not all items in this legend may be relevant to the lot shown hereon)

NOTES

This plan has been prepared from preliminary survey plan (SP317663) and engineering data provided on the 23/07/2020 by KN Group Pty Ltd.

Development approval was granted for this subdivision by the Ipswich City Council on 12.09.2019. (Application No: 2098/2015/MAOC/A)

All fill shall be placed and compacted in a controlled manner under Level 1 supervision and certification in accordance with AS3798-2007. A minimum of 1.7m of fill to compaction Level 1, is present on all Stage 15 Lots.

Lot 771 is restricted to the depth of 18.288 metres below the surface, as defined by plan SL4604.

Any retaining walls exceeding 1.5m in height may be subject to change from single tier to double tier walls, pending advice / approval from Ipswich City Council.



	No.	by	Date	Description
nes	Α	TBG	11/08/20	Original Issue
Issr				



Saunders Havill Group Pty Ltd ABN 24 144 972 949 Brisbane Springfield Rockhampton head office 9 Thompson St Bowen Hills Q 4006 phone 1300 123 SHG web www.saundershavill.com

This Disclosure Plan is prepared for the sole purpose of satisfying the Disclosure requirements of the Land Sales Act and SHOULD NOT be used for any other purpose, particularly as-constructed purposes. This information is compiled from design plans only, unless otherwise stated, and therefore is subject to final survey and construction of operational works.

Disclosure Plan for Proposed Lot 771 (Restricted) on SP317663

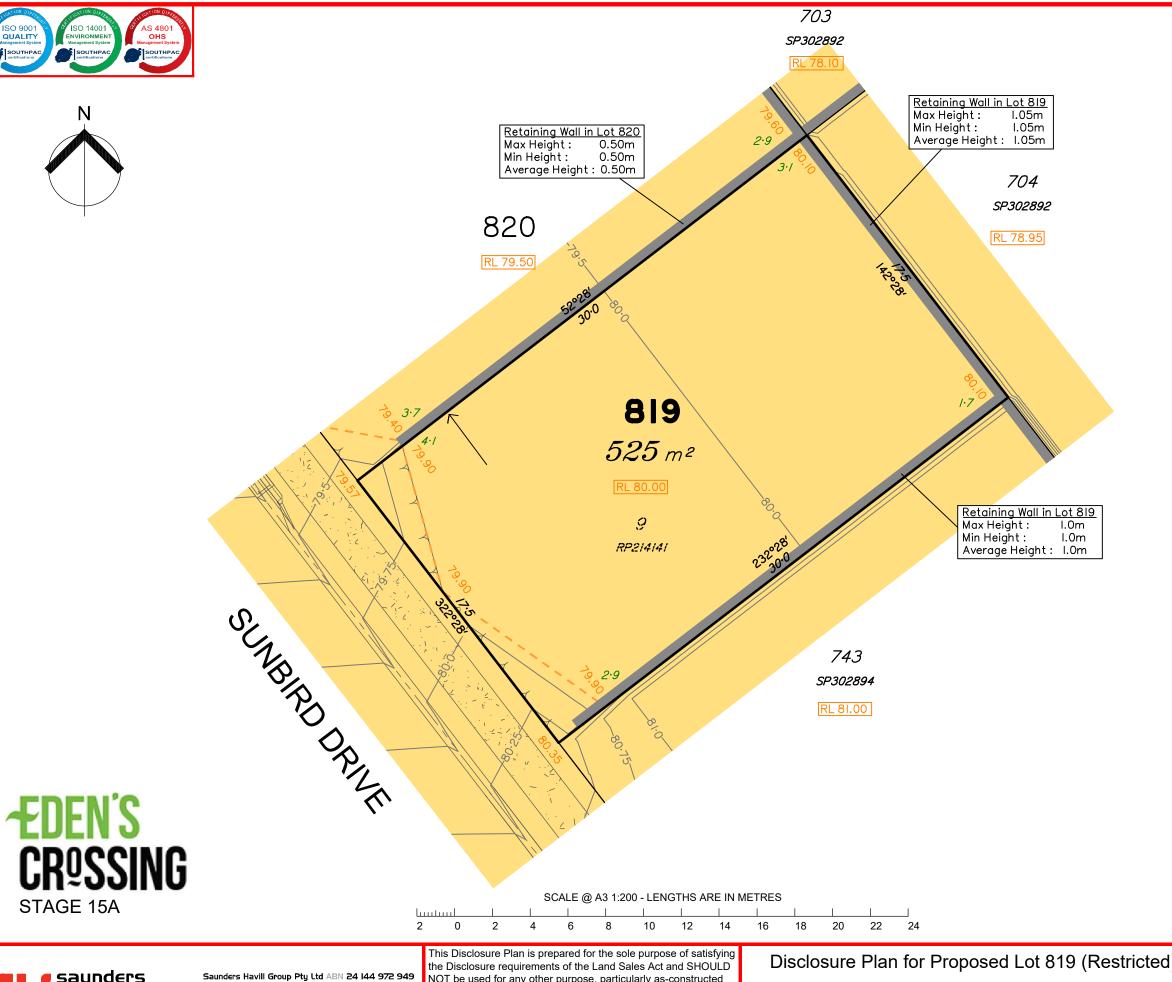
18

Described as part of Lot 89 (Restricted) on SL4604 Existing Title Reference: 13725046

Locality of Redbank Plains (Ipswich City Council)

Level Datum: AHD der. Origin of Levels: PM203676 RL of Origin: 74.071 Contour Interval: 0.25m

Scale @A3 1: 200





Area of Cut Area of Fill

Design Contours

Top of Batter

Depth of Fill

Proposed Future Lot Boundary Preferred Pad Level

Retaining Wall

Finished Surface Design Level

Optional Built to Boundary Wall Location

(Not all items in this legend may be relevant to the lot shown hereon)

NOTES

This plan has been prepared from preliminary survey plan (SP317663) and engineering data provided on the 23/07/2020 by KN Group Pty Ltd.

Development approval was granted for this subdivision by the Ipswich City Council on 12.09.2019. (Application No: 2098/2015/MAOC/A)

All fill shall be placed and compacted in a controlled manner under Level 1 supervision and certification in accordance with AS3798-2007. A minimum of 1.7m of fill to compaction Level 1, is present on all Stage 15 Lots.

Lot 819 is restricted to the depth of 15.24 metres below the surface, as defined by plan M3172.



	No.	by	Date	Description
sanss	Α	TBG	11/08/20	Original Issue
<u> </u>				



Brisbane Springfield Rockhampton head office 9 Thompson St Bowen Hills Q 4006 phone 1300 123 SHG web www.saundershavill.com ■ surveying ● town planning ● urban design ● environmental management ● landscape architecture

NOT be used for any other purpose, particularly as-constructed purposes. This information is compiled from design plans only, unless otherwise stated, and therefore is subject to final survey and construction of operational works.

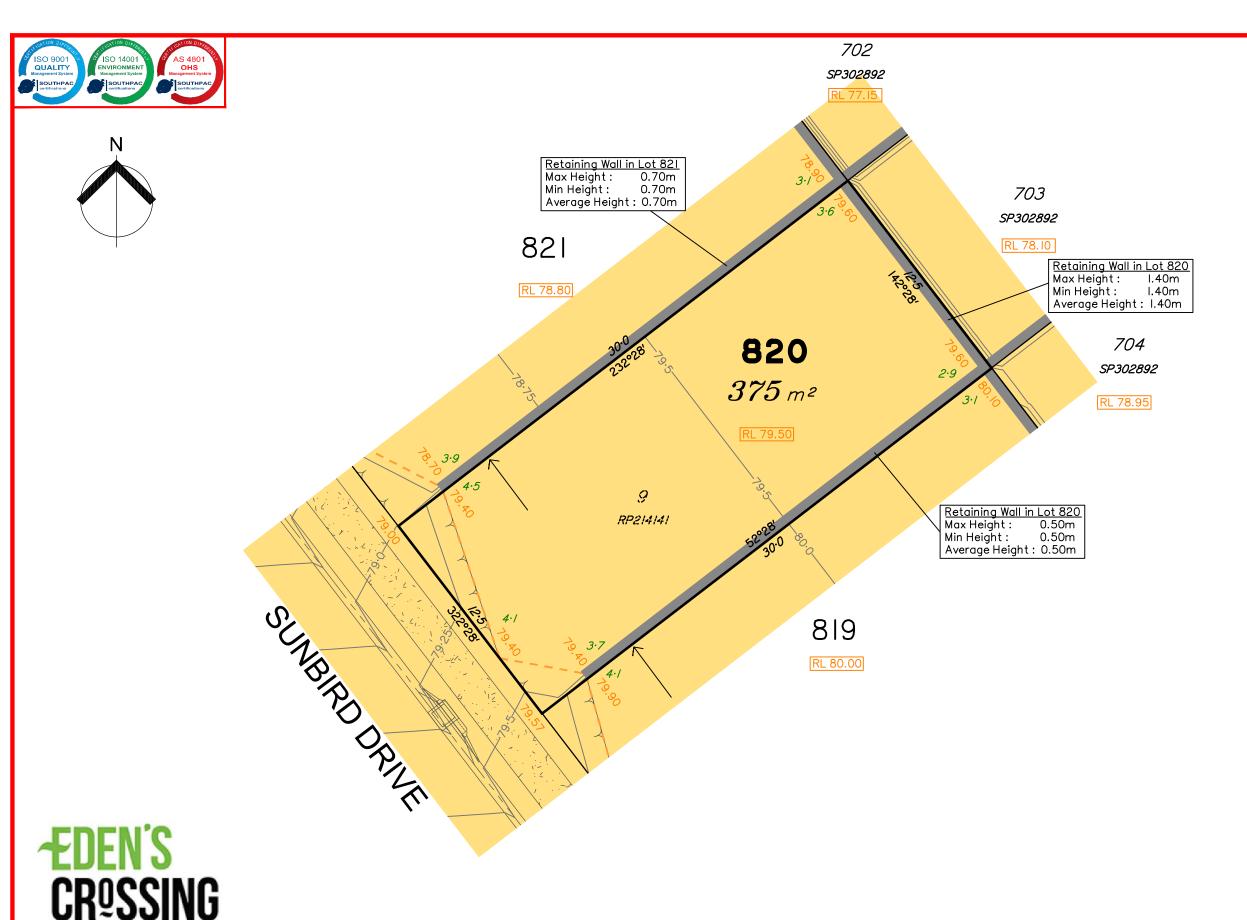
Disclosure Plan for Proposed Lot 819 (Restricted) on SP317663

Described as part of Lot 9001 (Restricted) on SP302892 Existing Title Reference: 51212946

Locality of Redbank Plains (Ipswich City Council)

Level Datum: AHD der. Origin of Levels: PM203676 RL of Origin: 74.071 Contour Interval: 0.25m

Scale @A3 1: 200



LEGEND Area of Cut Area of Fill Design Contours Depth of Fill Top of Batter Proposed Future Lot Boundary Preferred Pad Level Retaining Wall Finished Surface Design Level

(Not all items in this legend may be relevant to the lot shown hereon)

NOTES

This plan has been prepared from preliminary survey plan (SP317663) and engineering data provided on the 23/07/2020 by KN Group Pty Ltd.

Optional Built to Boundary Wall Location

Development approval was granted for this subdivision by the Ipswich City Council on 12.09.2019. (Application No: 2098/2015/MAOC/A)

All fill shall be placed and compacted in a controlled manner under Level 1 supervision and certification in accordance with AS3798-2007. A minimum of 1.7m of fill to compaction Level 1, is present on all Stage 15 Lots.

Lot 820 is restricted to the depth of 15.24 metres below the surface, as defined by plan M3172.

PEET

	No.	by	Date	Description
sen	Α	TBG	11/08/20	Original Issue
Issi				



STAGE 15A

Saunders Havill Group Pty Ltd ABN 24 144 972 949 Brisbane Springfield Rockhampton head office 9 Thompson St Bowen Hills Q 4006 phone 1300 123 SHG web www.saundershavill.com

This Disclosure Plan is prepared for the sole purpose of satisfying the Disclosure requirements of the Land Sales Act and SHOULD NOT be used for any other purpose, particularly as-constructed purposes. This information is compiled from design plans only, unless otherwise stated, and therefore is subject to final survey and construction of operational works.

SCALE @ A3 1:200 - LENGTHS ARE IN METRES

18

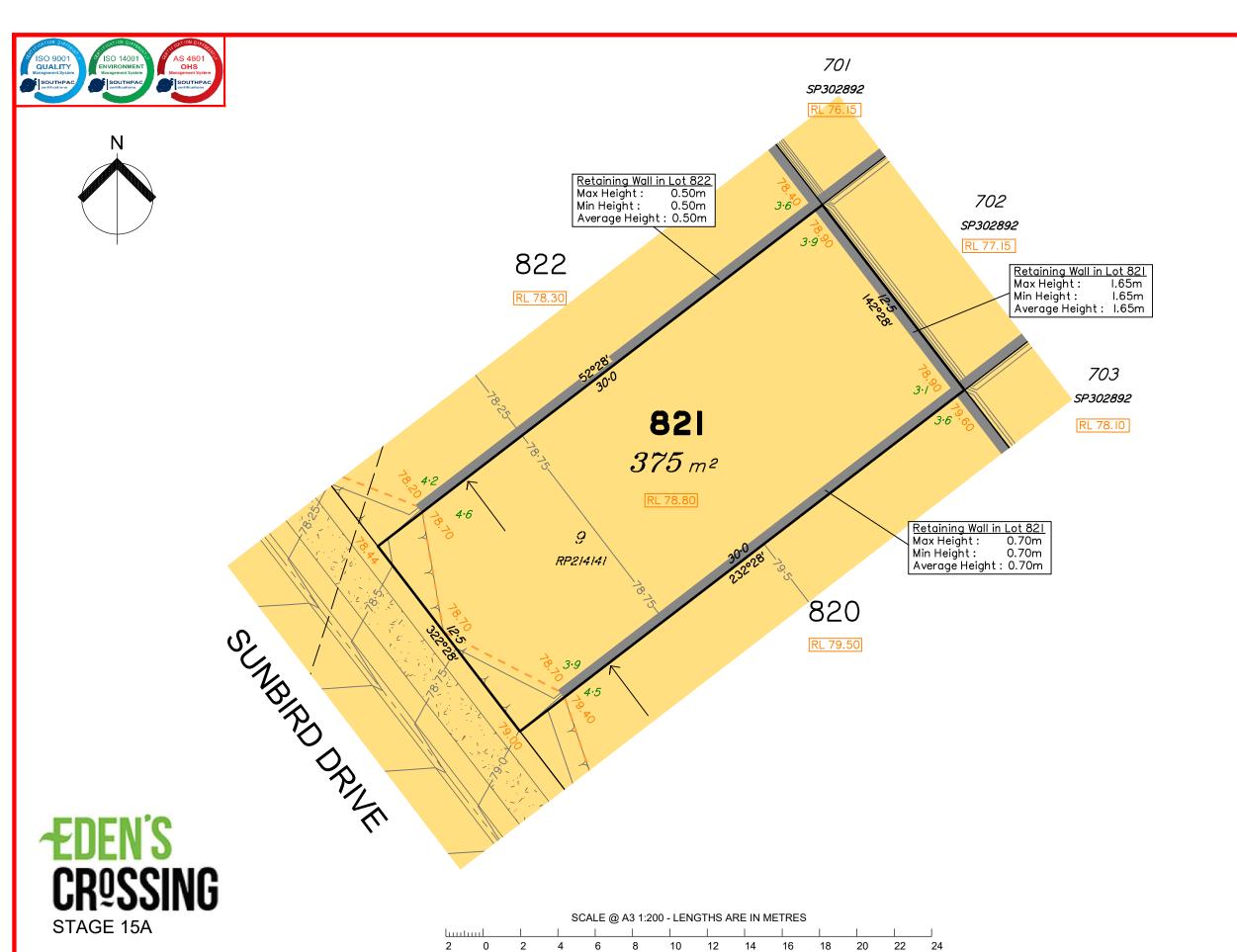
Disclosure Plan for Proposed Lot 820 (Restricted) on SP317663


Described as part of Lot 9001 (Restricted) on SP302892 Existing Title Reference: 51212946

Locality of Redbank Plains (Ipswich City Council)

Level Datum: AHD der. Origin of Levels: PM203676 RL of Origin: 74.071 Contour Interval: 0.25m

Scale @A3 1: 200





the lot shown hereon)

NOTES

This plan has been prepared from preliminary survey plan (SP317663) and engineering data provided on the 23/07/2020 by KN Group Pty Ltd.

Development approval was granted for this subdivision by the Ipswich City Council on 12.09.2019. (Application No: 2098/2015/MAOC/A)

All fill shall be placed and compacted in a controlled manner under Level 1 supervision and certification in accordance with AS3798-2007. A minimum of 1.7m of fill to compaction Level 1, is present on all Stage 15 Lots.

Lot 821 is restricted to the depth of 15.24 metres below the surface, as defined by plan M3172.



	No.	by	Date	Description
nes	Α	TBG	11/08/20	Original Issue
Issn				



Saunders Havill Group Pty Ltd ABN 24 144 972 949 Brisbane Springfield Rockhampton head office 9 Thompson St Bowen Hills Q 4006 phone 1300 123 SHG web www.saundershavill.com

This Disclosure Plan is prepared for the sole purpose of satisfying the Disclosure requirements of the Land Sales Act and SHOULD NOT be used for any other purpose, particularly as-constructed purposes. This information is compiled from design plans only, unless otherwise stated, and therefore is subject to final survey and construction of operational works.

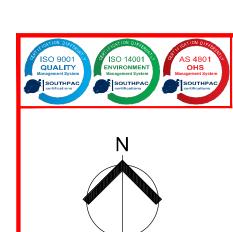
Disclosure Plan for Proposed Lot 821 (Restricted) on SP317663

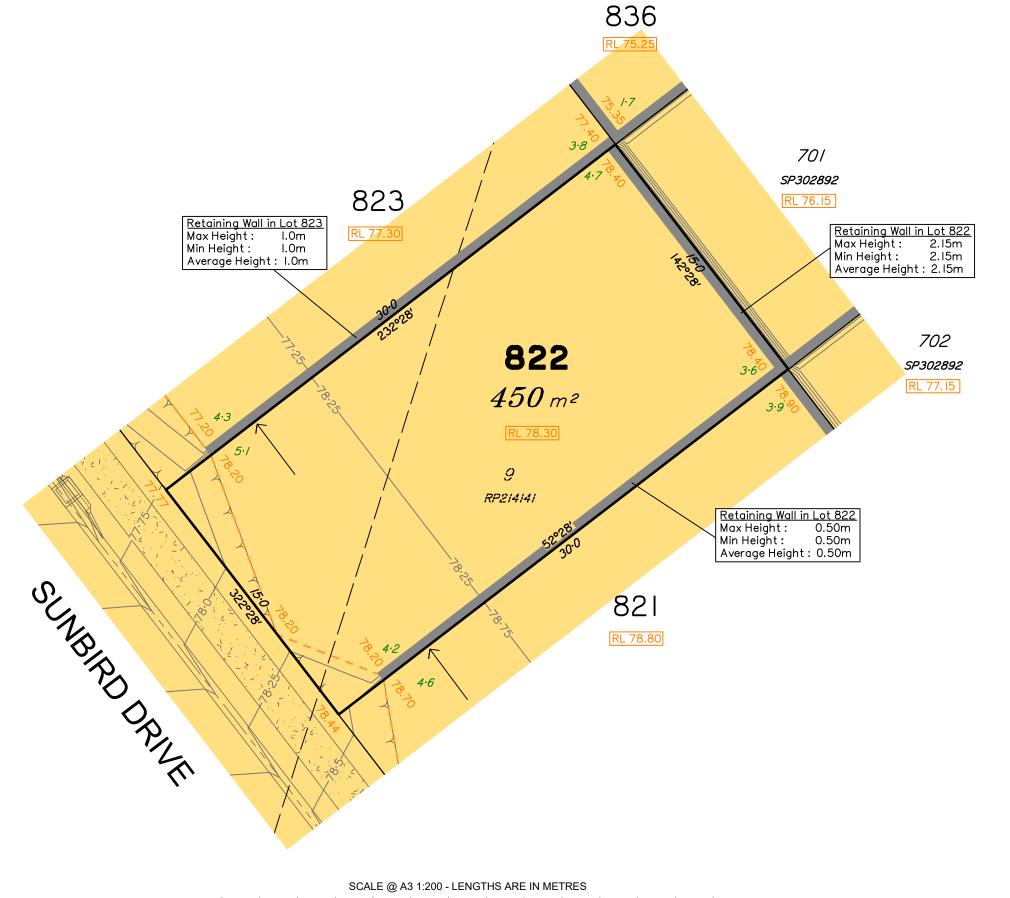
Described as part of Lot 9001 (Restricted) on SP302892 Existing Title Reference: 51212946

Locality of Redbank Plains (Ipswich City Council)

Level Datum: AHD der. Origin of Levels: PM203676 RL of Origin: 74.071 Contour Interval: 0.25m

Scale @A3 1: 200





LEGEND Area of Cut Area of Fill

Design Contours Depth of Fill

Top of Batter Proposed Future Lot Boundary

Preferred Pad Level

Retaining Wall Finished Surface Design Level

(Not all items in this legend may be relevant to the lot shown hereon)

NOTES

This plan has been prepared from preliminary survey plan (SP317663) and engineering data provided on the 23/07/2020 by KN Group Pty Ltd.

Optional Built to Boundary Wall Location

Development approval was granted for this subdivision by the Ipswich City Council on 12.09.2019. (Application No: 2098/2015/MAOC/A)

All fill shall be placed and compacted in a controlled manner under Level 1 supervision and certification in accordance with AS3798-2007. A minimum of 1.7m of fill to compaction Level 1, is present on all Stage 15 Lots.

Part of Lot 822 is restricted to the depth of 15.24 metres below the surface, as defined by plan M3172.

PEET

	No.	by	Date	Description
es	Α	TBG	11/08/20	Original Issue
lssu				



EDEN'S

STAGE 15A

CROSSING

Saunders Havill Group Pty Ltd ABN 24 144 972 949 Brisbane Springfield Rockhampton head office 9 Thompson St Bowen Hills Q 4006 phone 1300 123 SHG web www.saundershavill.com

This Disclosure Plan is prepared for the sole purpose of satisfying the Disclosure requirements of the Land Sales Act and SHOULD NOT be used for any other purpose, particularly as-constructed purposes. This information is compiled from design plans only, unless otherwise stated, and therefore is subject to final survey and construction of operational works.

Disclosure Plan for Proposed Lot 822 (Restricted) on SP317663


Described as part of Lot 89 (Restricted) on SL4604 & Lot 9001 (Restricted) on SP302892 Existing Title Reference: 13725046 & 51212946

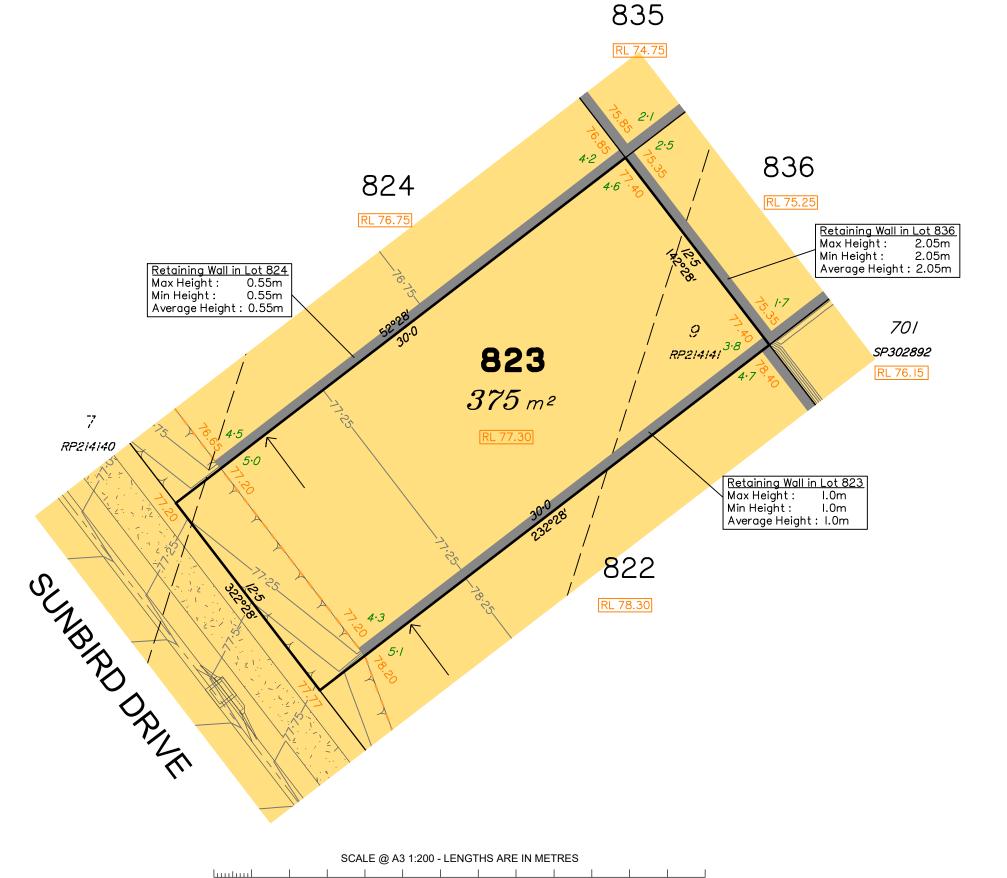
Locality of Redbank Plains (Ipswich City Council)

Level Datum: AHD der. Origin of Levels: PM203676 RL of Origin: 74.071 Contour Interval: 0.25m

Scale @A3 1: 200









Area of Cut Area of Fill Design Contours Depth of Fill Top of Batter Proposed Future Lot Boundary Preferred Pad Level Retaining Wall Finished Surface Design Level

(Not all items in this legend may be relevant to the lot shown hereon)

NOTES

This plan has been prepared from preliminary survey plan (SP317663) and engineering data provided on the 23/07/2020 by KN Group Pty Ltd.

Optional Built to Boundary Wall Location

Development approval was granted for this subdivision by the Ipswich City Council on 12.09.2019. (Application No: 2098/2015/MAOC/A)

All fill shall be placed and compacted in a controlled manner under Level 1 supervision and certification in accordance with AS3798-2007. A minimum of 1.7m of fill to compaction Level 1, is present on all Stage 15 Lots.

Part of Lot 823 is restricted to the depth of 15.24 metres below the surface, as defined by plan M3172.

Part of Lot 823 is restricted to the depth of 18.288 metres below the surface, as defined by plan SL4604.



Γ		No.	by	Date	Description
	es	Α	TBG	11/08/20	Original Issue
	Issu				
L					



ÆDEN'S

STAGE 15A

CROSSING

Saunders Havill Group Pty Ltd ABN 24 144 972 949 Brisbane Springfield Rockhampton head office 9 Thompson St Bowen Hills Q 4006 phone 1300 123 SHG web www.saundershavill.com

This Disclosure Plan is prepared for the sole purpose of satisfying the Disclosure requirements of the Land Sales Act and SHOULD NOT be used for any other purpose, particularly as-constructed purposes. This information is compiled from design plans only, unless otherwise stated, and therefore is subject to final survey and construction of operational works.

Disclosure Plan for Proposed Lot 823 (Restricted) on SP317663


Described as part of Lot 89 (Restricted) on SL4604 & Lot 9001 (Restricted) on SP302892 Existing Title Reference: 13725046 & 51212946

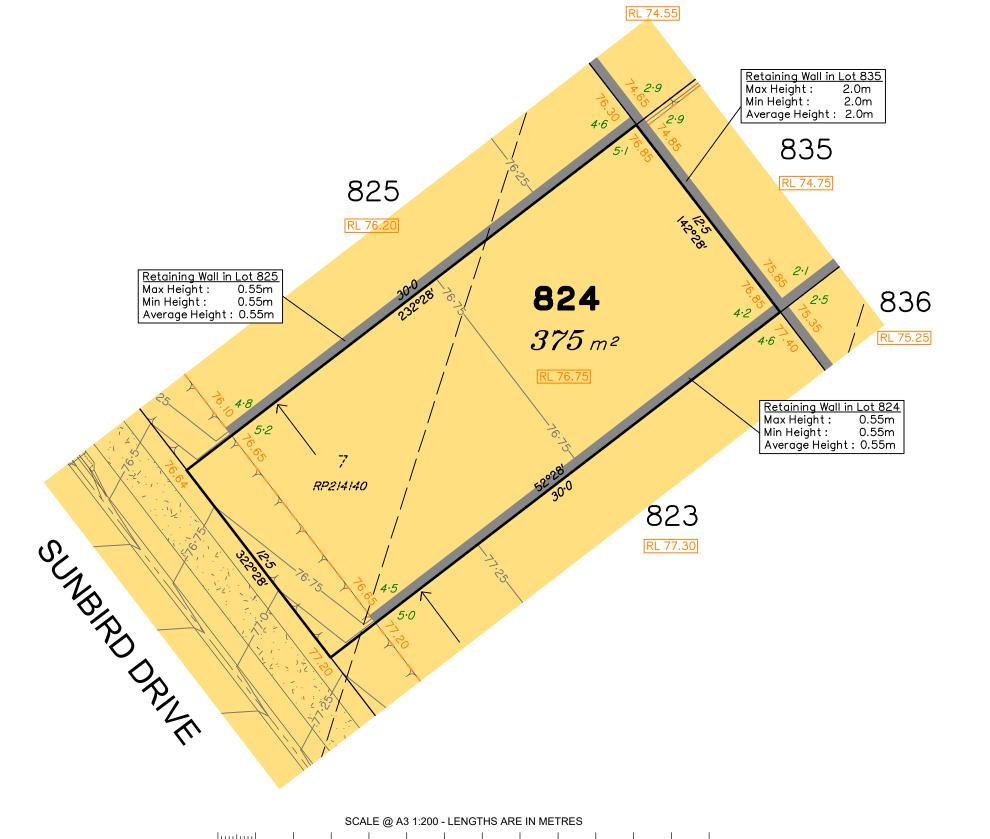
Locality of Redbank Plains (Ipswich City Council)

Level Datum: AHD der. Origin of Levels: PM203676 RL of Origin: 74.071 Contour Interval: 0.25m

Scale @A3 1: 200







834



Area of Cut Area of Fill Design Contours Depth of Fill Top of Batter Proposed Future Lot Boundary Preferred Pad Level Retaining Wall Finished Surface Design Level Optional Built to Boundary Wall Location

(Not all items in this legend may be relevant to the lot shown hereon)

NOTES

This plan has been prepared from preliminary survey plan (SP317663) and engineering data provided on the 23/07/2020 by KN Group Pty Ltd.

Development approval was granted for this subdivision by the Ipswich City Council on 12.09.2019. (Application No: 2098/2015/MAOC/A)

All fill shall be placed and compacted in a controlled manner under Level 1 supervision and certification in accordance with AS3798-2007. A minimum of 1.7m of fill to compaction Level 1, is present on all Stage 15 Lots.

Part of Lot 824 is restricted to the depth of 18.288 metres below the surface, as defined by plan SL4604.



	No.	by	Date	Description
es	Α	TBG	11/08/20	Original Issue
Issues				



ÆDEN'S

STAGE 15A

CROSSING

Saunders Havill Group Pty Ltd ABN 24 144 972 949 Brisbane Springfield Rockhampton head office 9 Thompson St Bowen Hills Q 4006 phone 1300 123 SHG web www.saundershavill.com

This Disclosure Plan is prepared for the sole purpose of satisfying the Disclosure requirements of the Land Sales Act and SHOULD NOT be used for any other purpose, particularly as-constructed purposes. This information is compiled from design plans only, unless otherwise stated, and therefore is subject to final survey and construction of operational works.

Disclosure Plan for Proposed Lot 824 (Restricted) on SP317663


Described as part of Lot 89 (Restricted) on SL4604 Existing Title Reference: 13725046

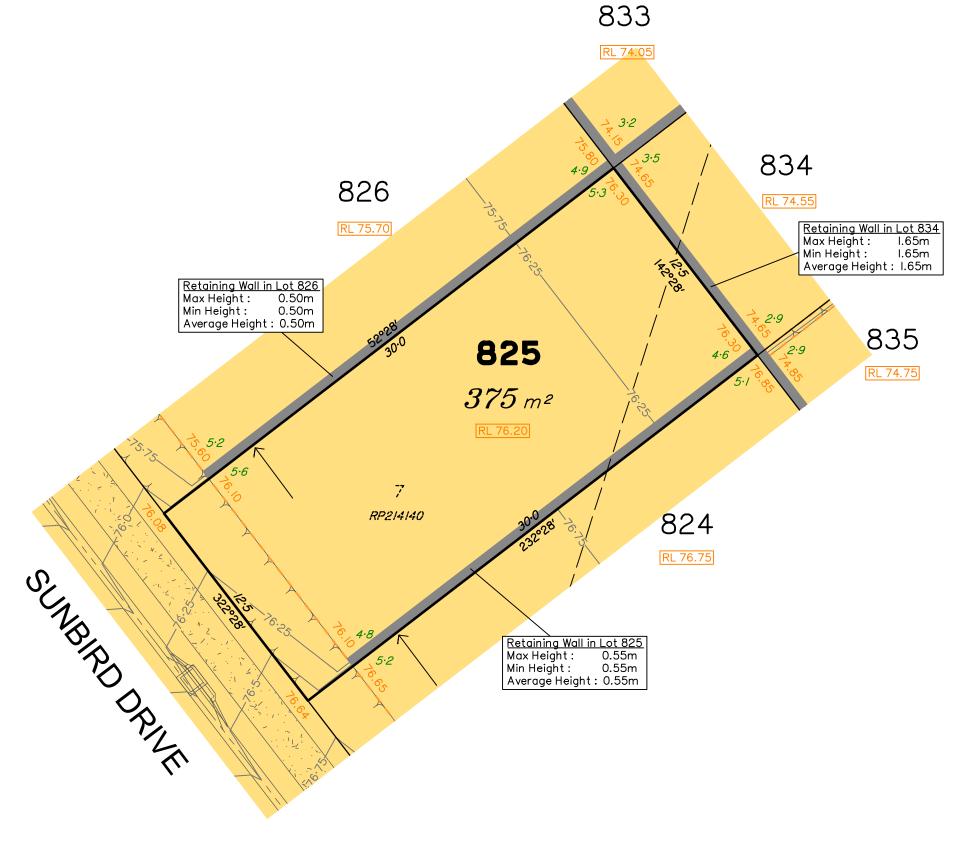
Locality of Redbank Plains (Ipswich City Council)

Level Datum: AHD der. Origin of Levels: PM203676 RL of Origin: 74.071 Contour Interval: 0.25m

Scale @A3 1: 200









Area of Cut Area of Fill Design Contours Depth of Fill Top of Batter Proposed Future Lot Boundary Preferred Pad Level Retaining Wall Finished Surface Design Level Optional Built to Boundary Wall Location

(Not all items in this legend may be relevant to the lot shown hereon)

NOTES

This plan has been prepared from preliminary survey plan (SP317663) and engineering data provided on the 23/07/2020 by KN Group Pty Ltd.

Development approval was granted for this subdivision by the Ipswich City Council on 12.09.2019. (Application No: 2098/2015/MAOC/A)

All fill shall be placed and compacted in a controlled manner under Level 1 supervision and certification in accordance with AS3798-2007. A minimum of 1.7m of fill to compaction Level 1, is present on all Stage 15 Lots.

Part of Lot 825 is restricted to the depth of 18.288 metres below the surface, as defined by plan SL4604.



	No.	by	Date	Description
es	Α	TBG	11/08/20	Original Issue
Issues				



SCALE @ A3 1:200 - LENGTHS ARE IN METRES

This Disclosure Plan is prepared for the sole purpose of satisfying

saunders havill **qroup**

Saunders Havill Group Pty Ltd ABN 24 144 972 949 Brisbane Springfield Rockhampton head office 9 Thompson St Bowen Hills Q 4006 phone 1300 123 SHG web www.saundershavill.com

the Disclosure requirements of the Land Sales Act and SHOULD NOT be used for any other purpose, particularly as-constructed purposes. This information is compiled from design plans only, unless otherwise stated, and therefore is subject to final survey and construction of operational works. ■ surveying ● town planning ● urban design ● environmental management ● landscape architecture

Disclosure Plan for Proposed Lot 825 (Restricted) on SP317663


Described as part of Lot 89 (Restricted) on SL4604 Existing Title Reference: 13725046

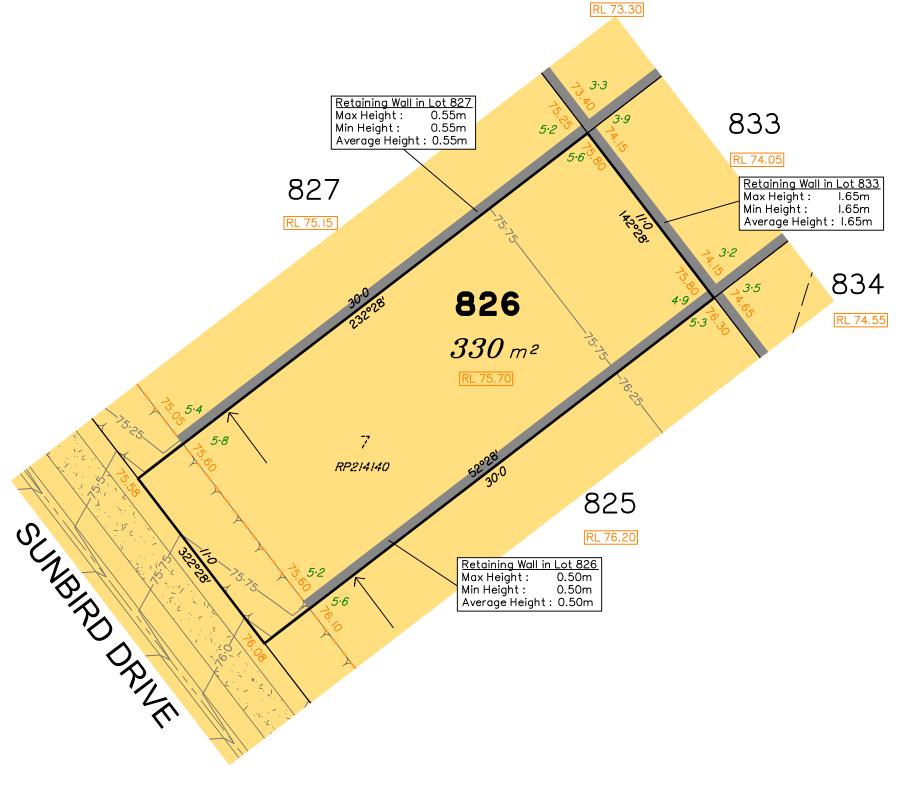
Locality of Redbank Plains (Ipswich City Council)

Level Datum: AHD der. Origin of Levels: PM203676 RL of Origin: 74.071 Contour Interval: 0.25m

Scale @A3 1: 200







832



Area of Cut

Area of Fill

Design Contours

|-23 Depth of Fill

Top of Batter

Proposed Future Lot Boundary

| RL XX.XX Preferred Pad Level
| Retaining Wall
| XX.X Finished Surface Design Level

Optional Built to Boundary Wall Location

(Not all items in this legend may be relevant to the lot shown hereon)

NOTES

This plan has been prepared from preliminary survey plan (SP317663) and engineering data provided on the 23/07/2020 by KN Group Pty Ltd.

Development approval was granted for this subdivision by the Ipswich City Council on 12.09.2019. (Application No: 2098/2015/MAOC/A)

All fill shall be placed and compacted in a controlled manner under Level 1 supervision and certification in accordance with AS3798-2007. A minimum of 1.7m of fill to compaction Level 1, is present on all Stage 15 Lots.

Lot 826 is restricted to the depth of 18.288 metres below the surface, as defined by plan SL4604.

Any retaining walls exceeding 1.5m in height may be subject to change from single tier to double tier walls, pending advice / approval from Ipswich City Council.



	No.	by	Date	Description
senss	Α	TBG	11/08/20	Original Issue
Issi				



SCALE @ A3 1:200 - LENGTHS ARE IN METRES

2 0 2 4 6 8 10 12 14 16 18 20 22 24

saunders havill group

Saunders Havill Group Pty Ltd ABN 24 144 972 949
Brisbane Springfield Rockhampton
head office 9 Thompson St Bowen Hills Q 4006
phone 1300 123 SHG web www.saundershavill.com

🏿 surveying 🎜 town planning 🗗 urban design 🗗 environmental management 🗗 landscape architecture

This Disclosure Plan is prepared for the sole purpose of satisfying the Disclosure requirements of the Land Sales Act and SHOULD NOT be used for any other purpose, particularly as-constructed purposes. This information is compiled from design plans only, unless otherwise stated, and therefore is subject to final survey and construction of operational works.

Disclosure Plan for Proposed Lot 826 (Restricted) on SP317663

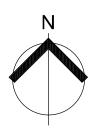
Described as part of Lot 89 (Restricted) on SL4604 Existing Title Reference: 13725046

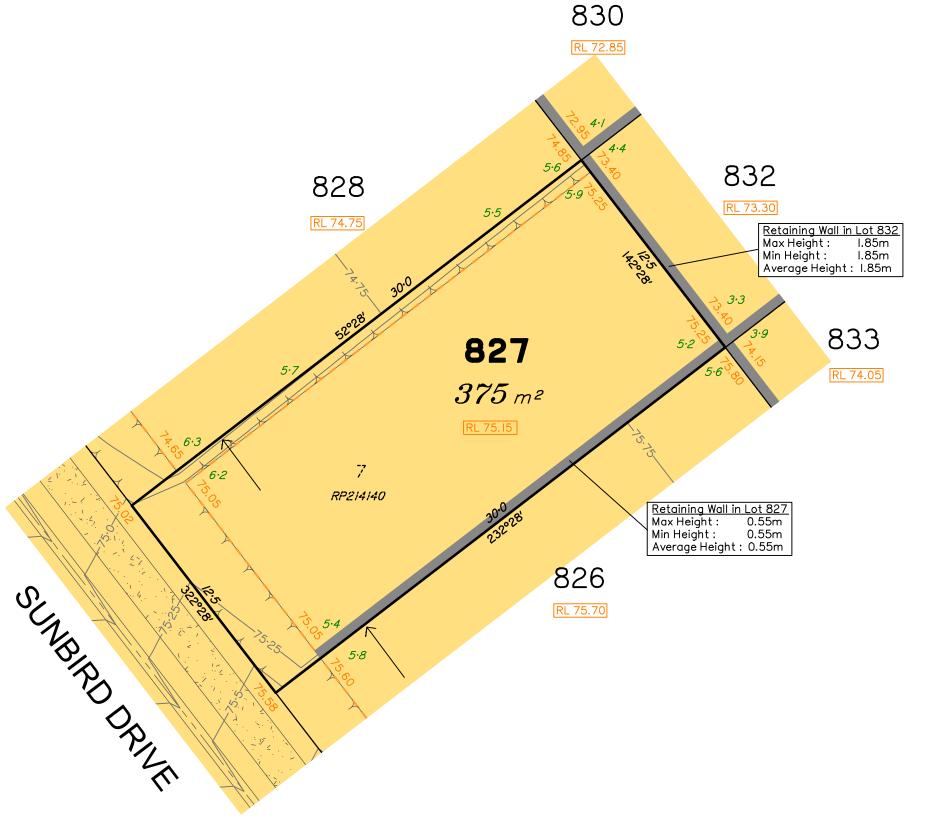
Locality of Redbank Plains (Ipswich City Council)

Level Datum: AHD der.
Origin of Levels: PM203676
RL of Origin: 74.071
Contour Interval: 0.25m

Scale @A3 1: 200









Area of Cut Area of Fill Design Contours Depth of Fill Top of Batter Proposed Future Lot Boundary Preferred Pad Level Retaining Wall Finished Surface Design Level Optional Built to Boundary Wall Location

(Not all items in this legend may be relevant to the lot shown hereon)

NOTES

This plan has been prepared from preliminary survey plan (SP317663) and engineering data provided on the 23/07/2020 by KN Group Pty Ltd.

Development approval was granted for this subdivision by the Ipswich City Council on 12.09.2019. (Application No: 2098/2015/MAOC/A)

All fill shall be placed and compacted in a controlled manner under Level 1 supervision and certification in accordance with AS3798-2007. A minimum of 1.7m of fill to compaction Level 1, is present on all Stage 15 Lots.

Lot 827 is restricted to the depth of 18.288 metres below the surface, as defined by plan SL4604.

Any retaining walls exceeding 1.5m in height may be subject to change from single tier to double tier walls, pending advice / approval from Ipswich City Council.



	No.	by	Date	Description
nes	Α	TBG	11/08/20	Original Issue
Issn				



SCALE @ A3 1:200 - LENGTHS ARE IN METRES

saunders havill **qroup**

Saunders Havill Group Pty Ltd ABN 24 144 972 949 Brisbane Springfield Rockhampton head office 9 Thompson St Bowen Hills Q 4006 phone 1300 123 SHG web www.saundershavill.com ■ surveying ● town planning ● urban design ● environmental management ● landscape architecture

This Disclosure Plan is prepared for the sole purpose of satisfying the Disclosure requirements of the Land Sales Act and SHOULD NOT be used for any other purpose, particularly as-constructed purposes. This information is compiled from design plans only, unless otherwise stated, and therefore is subject to final survey and construction of operational works.

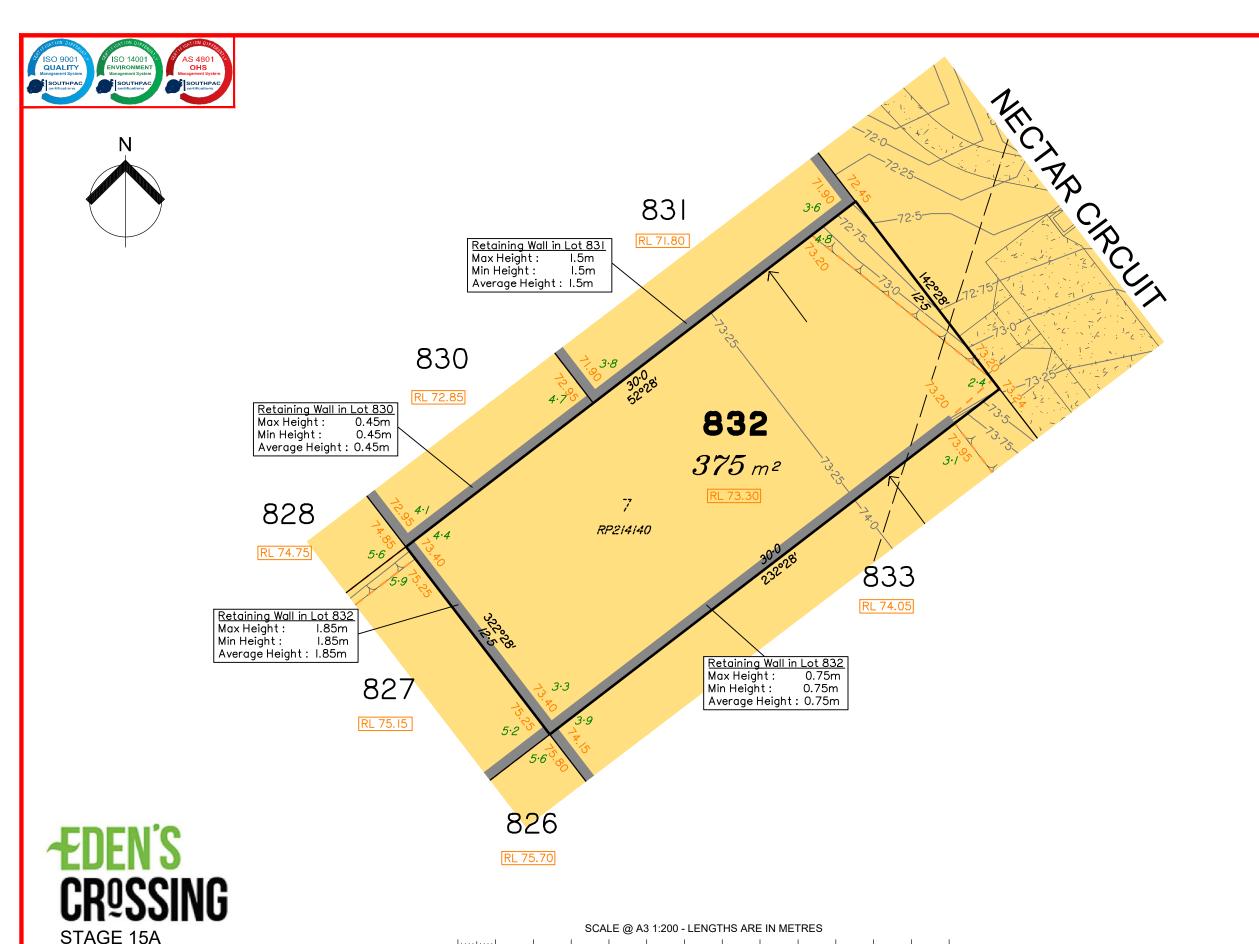
Disclosure Plan for Proposed Lot 827 (Restricted) on SP317663

Described as part of Lot 89 (Restricted) on SL4604 Existing Title Reference: 13725046

Locality of Redbank Plains (Ipswich City Council)

Level Datum: AHD der. Origin of Levels: PM203676 RL of Origin: 74.071 Contour Interval: 0.25m

Scale @A3 1: 200



Area of Cut

Area of Fill

Design Contours

1:23

Depth of Fill

Top of Batter

Proposed Future Lot Boundary

RL XX.XX

Preferred Pad Level

Retaining Wall

XX.X

Finished Surface Design Level

(Not all items in this legend may be relevant to the lot shown hereon)

NOTES

This plan has been prepared from preliminary survey plan (SP317663) and engineering data provided on the 23/07/2020 by KN Group Pty Ltd.

Optional Built to Boundary Wall Location

Development approval was granted for this subdivision by the Ipswich City Council on 12.09.2019. (Application No: 2098/2015/MAOC/A)

All fill shall be placed and compacted in a controlled manner under Level 1 supervision and certification in accordance with AS3798-2007. A minimum of 1.7m of fill to compaction Level 1, is present on all Stage 15 Lots.

Part of Lot 832 is restricted to the depth of 18.288 metres below the surface, as defined by plan SL4604.



	No.	by	Date	Description
senss	Α	TBG	11/08/20	Original Issue
Issr				



Saunders Havill Group Pty Ltd ABN 24 144 972 949
Brisbane Springfield Rockhampton
head office 9 Thompson St Bowen Hills Q 4006
phone 1300 123 SHG web www.saundershavill.com

🏿 surveying 🎜 town planning 🗗 urban design 🗗 environmental management 🗗 landscape architecture

the Disclosure requirements of the Land Sales Act and SHOULD NOT be used for any other purpose, particularly as-constructed purposes. This information is compiled from design plans only, unless otherwise stated, and therefore is subject to final survey and construction of operational works.

This Disclosure Plan is prepared for the sole purpose of satisfying

Disclosure Plan for Proposed Lot 832 (Restricted) on SP317663


Described as part of Lot 89 (Restricted) on SL4604 Existing Title Reference: 13725046

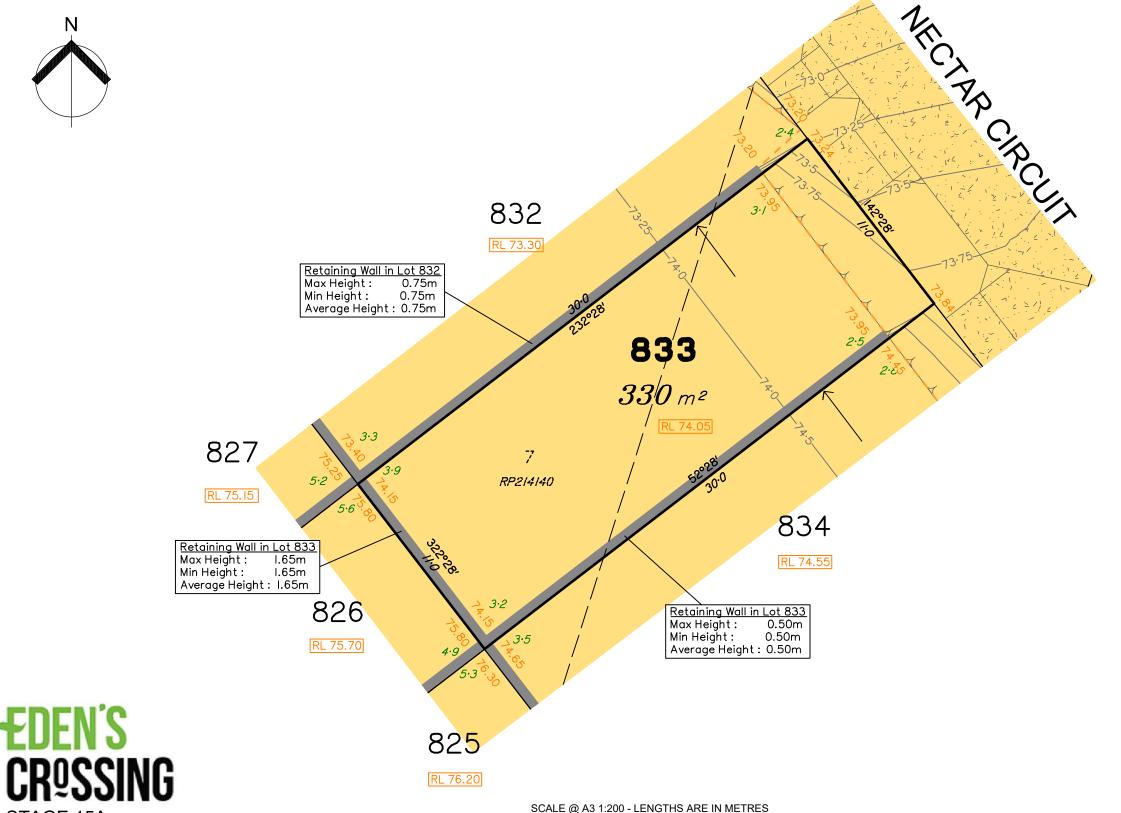
Locality of Redbank Plains (Ipswich City Council)

Level Datum: AHD der.
Origin of Levels: PM203676
RL of Origin: 74.071
Contour Interval: 0.25m

Scale @A3 1: 200









Area of Cut Area of Fill Design Contours Depth of Fill Top of Batter Proposed Future Lot Boundary

Preferred Pad Level

Finished Surface Design Level Optional Built to Boundary Wall Location

Retaining Wall

(Not all items in this legend may be relevant to the lot shown hereon)

NOTES

This plan has been prepared from preliminary survey plan (SP317663) and engineering data provided on the 23/07/2020 by KN Group Pty Ltd.

Development approval was granted for this subdivision by the Ipswich City Council on 12.09.2019. (Application No: 2098/2015/MAOC/A)

All fill shall be placed and compacted in a controlled manner under Level 1 supervision and certification in accordance with AS3798-2007. A minimum of 1.7m of fill to compaction Level 1, is present on all Stage 15 Lots.

Part of Lot 833 is restricted to the depth of 18,288 metres below the surface, as defined by plan SL4604.



	No.	by	Date	Description
senss	Α	TBG	11/08/20	Original Issue
Iss				



STAGE 15A

phone 1300 123 SHG web www.saundershavill.com

Saunders Havill Group Pty Ltd ABN 24 144 972 949 Brisbane Springfield Rockhampton head office 9 Thompson St Bowen Hills Q 4006

This Disclosure Plan is prepared for the sole purpose of satisfying the Disclosure requirements of the Land Sales Act and SHOULD NOT be used for any other purpose, particularly as-constructed purposes. This information is compiled from design plans only, unless otherwise stated, and therefore is subject to final survey and construction of operational works.

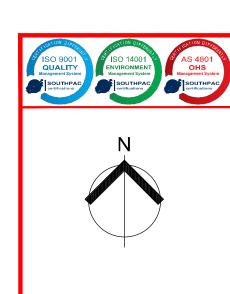
Disclosure Plan for Proposed Lot 833 (Restricted) on SP317663

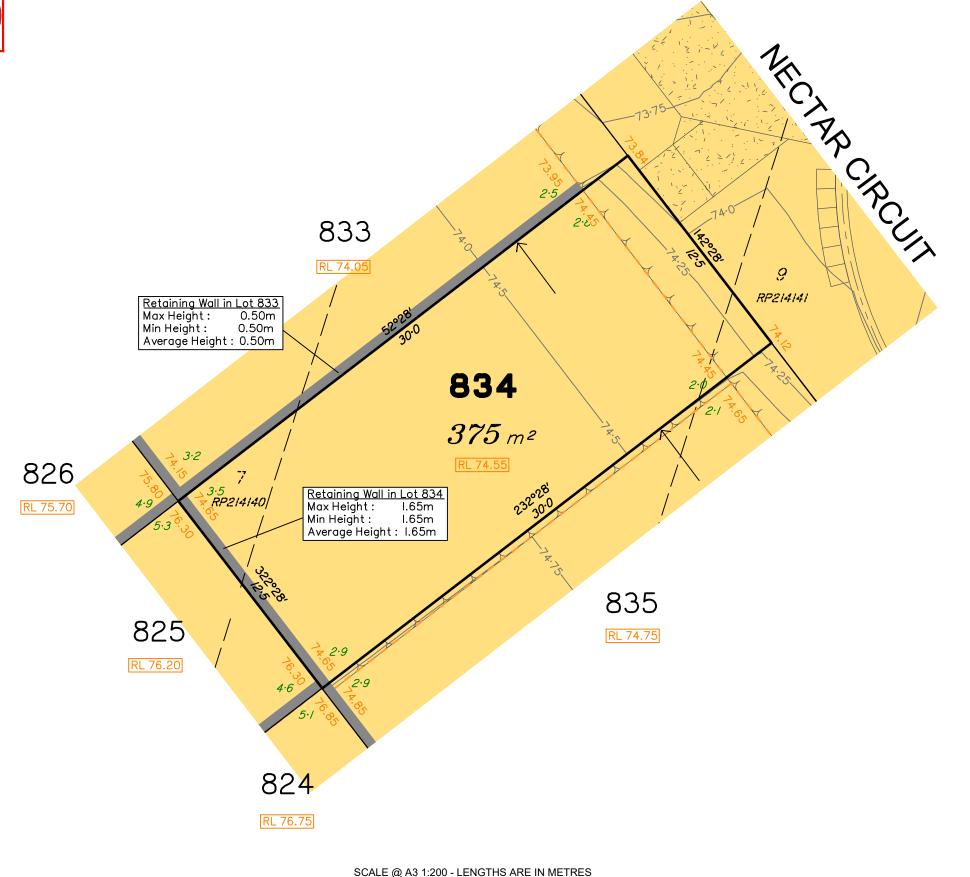
Described as part of Lot 89 (Restricted) on SL4604 Existing Title Reference: 13725046

Locality of Redbank Plains (Ipswich City Council)

Level Datum: AHD der. Origin of Levels: PM203676 RL of Origin: 74.071 Contour Interval: 0.25m

Scale @A3 1: 200







Area of Cut Area of Fill Design Contours Depth of Fill

Top of Batter Proposed Future Lot Boundary

Preferred Pad Level Retaining Wall

Finished Surface Design Level Optional Built to Boundary Wall Location

(Not all items in this legend may be relevant to the lot shown hereon)

NOTES

This plan has been prepared from preliminary survey plan (SP317663) and engineering data provided on the 23/07/2020 by KN Group Pty Ltd.

Development approval was granted for this subdivision by the Ipswich City Council on 12.09.2019. (Application No: 2098/2015/MAOC/A)

All fill shall be placed and compacted in a controlled manner under Level 1 supervision and certification in accordance with AS3798-2007. A minimum of 1.7m of fill to compaction Level 1, is present on all Stage 15 Lots.

Part of Lot 834 is restricted to the depth of 15.24 metres below the surface, as defined by plan M3172.

Part of Lot 834 is restricted to the depth of 18.288 metres below the surface, as defined by plan SL4604.



	No.	by	Date	Description
nes	Α	TBG	11/08/20	Original Issue
Issn				



STAGE 15A

CROSSING

Saunders Havill Group Pty Ltd ABN 24 144 972 949

Brisbane Springfield Rockhampton head office 9 Thompson St Bowen Hills Q 4006 phone 1300 123 SHG web www.saundershavill.com 🏿 surveying 🎜 town planning 🗗 urban design 🗗 environmental management 🗗 landscape architecture

This Disclosure Plan is prepared for the sole purpose of satisfying the Disclosure requirements of the Land Sales Act and SHOULD NOT be used for any other purpose, particularly as-constructed purposes. This information is compiled from design plans only, unless otherwise stated, and therefore is subject to final survey and construction of operational works.

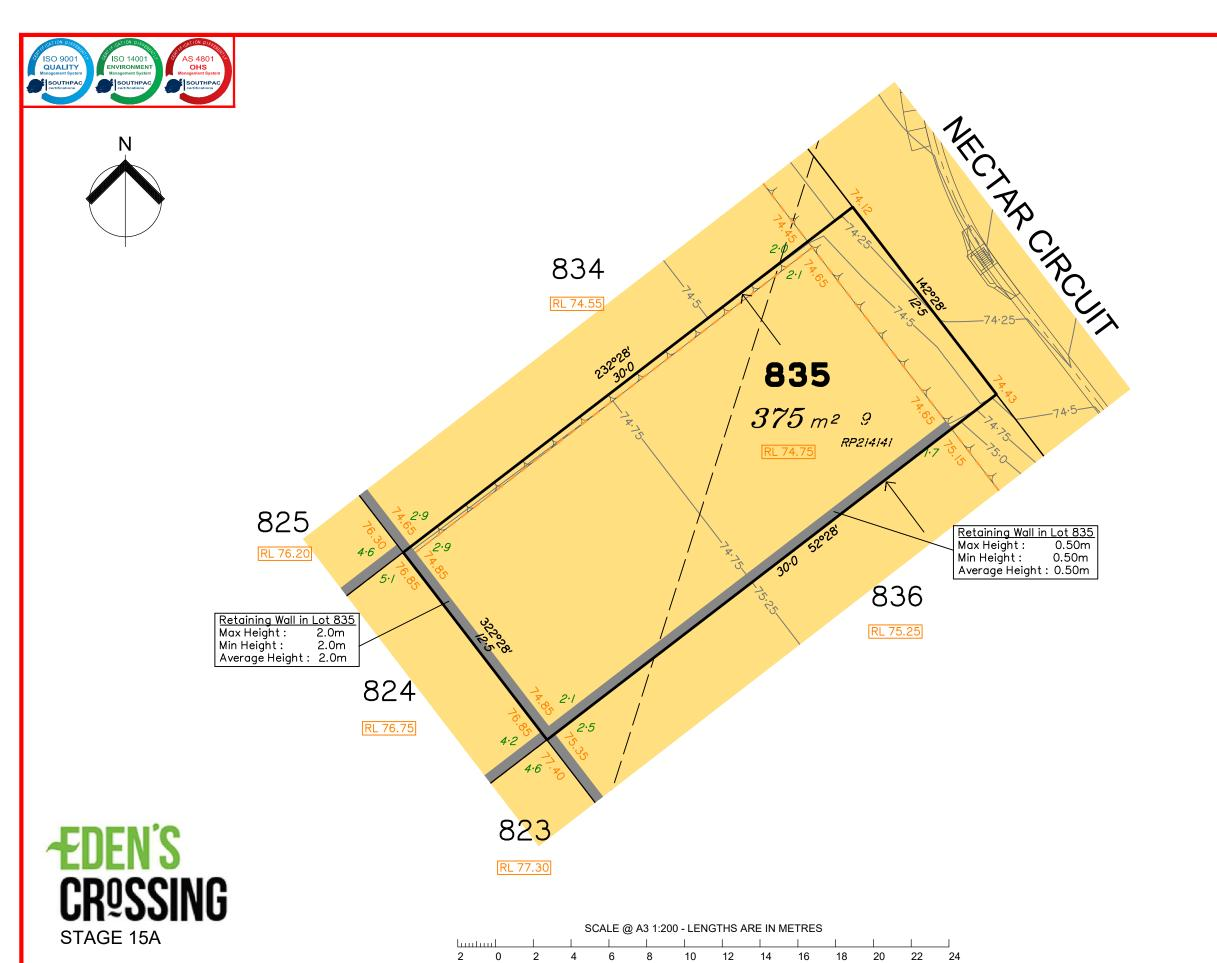
Disclosure Plan for Proposed Lot 834 (Restricted) on SP317663

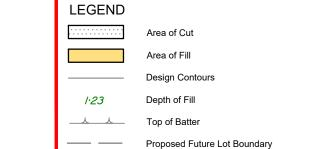
Described as part of Lot 89 (Restricted) on SL4604 & Lot 9001 (Restricted) on SP302892 Existing Title Reference: 13725046 & 51212946

Locality of Redbank Plains (Ipswich City Council)

Level Datum: AHD der. Origin of Levels: PM203676 RL of Origin: 74.071 Contour Interval: 0.25m

Scale @A3 1: 200





Preferred Pad Level Retaining Wall

Finished Surface Design Level Optional Built to Boundary Wall Location

(Not all items in this legend may be relevant to the lot shown hereon)

NOTES

This plan has been prepared from preliminary survey plan (SP317663) and engineering data provided on the 23/07/2020 by KN Group Pty Ltd.

Development approval was granted for this subdivision by the Ipswich City Council on 12.09.2019. (Application No: 2098/2015/MAOC/A)

All fill shall be placed and compacted in a controlled manner under Level 1 supervision and certification in accordance with AS3798-2007. A minimum of 1.7m of fill to compaction Level 1, is present on all Stage 15 Lots.

Part of Lot 835 is restricted to the depth of 15.24 metres below the surface, as defined by plan M3172.



	No.	by	Date	Description
ရွ	Α	TBG	11/08/20	Original Issue
senss	В	TBG	16/12/20	Corner level at rear of lot corrected
<u>«</u>				



Saunders Havill Group Pty Ltd ABN 24 144 972 949 Brisbane Springfield Rockhampton head office 9 Thompson St Bowen Hills Q 4006 phone 1300 123 SHG web www.saundershavill.com

This Disclosure Plan is prepared for the sole purpose of satisfying the Disclosure requirements of the Land Sales Act and SHOULD NOT be used for any other purpose, particularly as-constructed purposes. This information is compiled from design plans only, unless otherwise stated, and therefore is subject to final survey and construction of operational works.

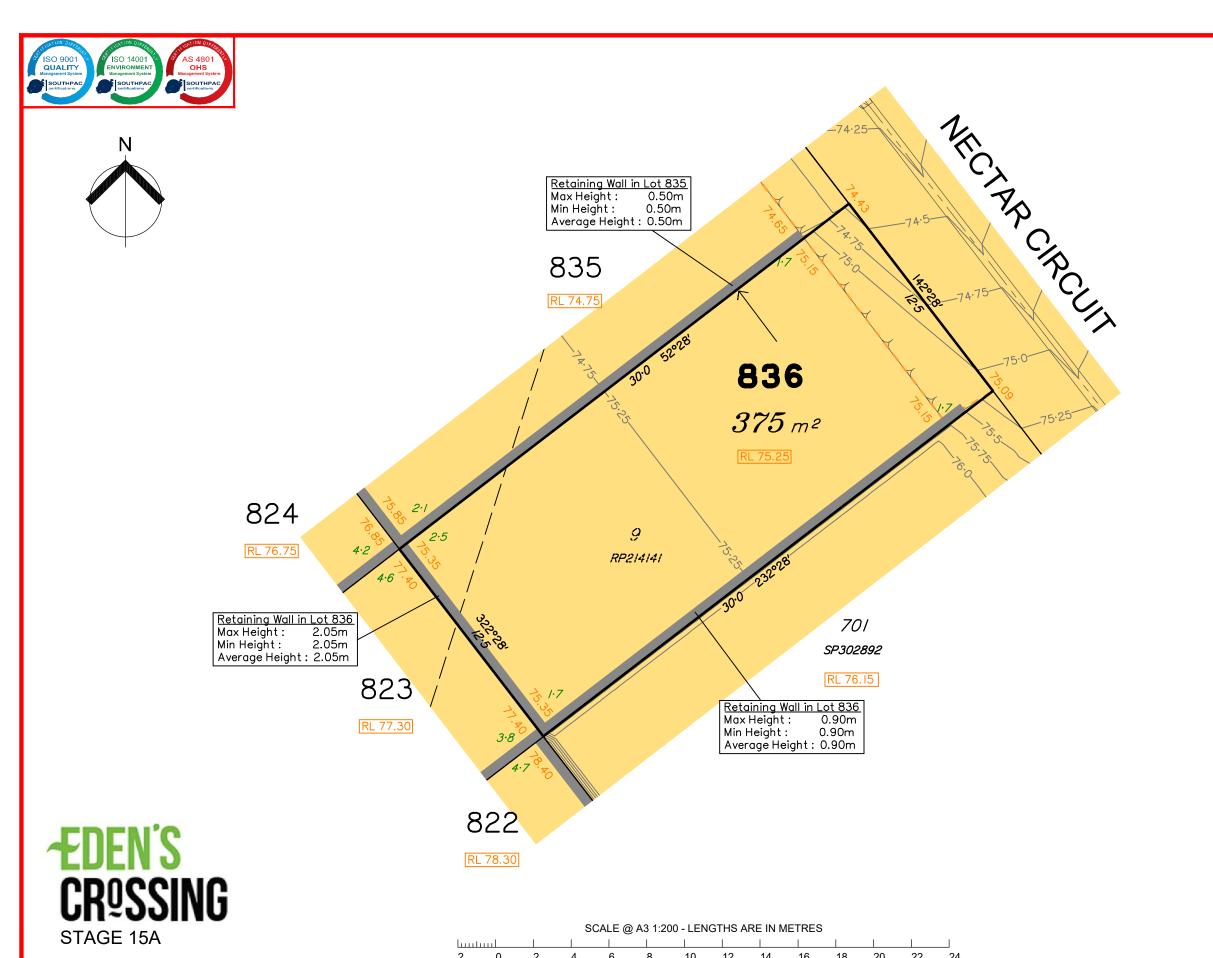
Disclosure Plan for Proposed Lot 835 (Restricted) on SP317663

Described as part of Lot 89 (Restricted) on SL4604 & Lot 9001 (Restricted) on SP302892 Existing Title Reference: 13725046 & 51212946

Locality of Redbank Plains (Ipswich City Council)

Level Datum: AHD der. Origin of Levels: PM203676 RL of Origin: 74.071 Contour Interval: 0.25m

Scale @A3 1: 200





Area of Cut Area of Fill Design Contours Depth of Fill

Top of Batter

Preferred Pad Level

Retaining Wall

Finished Surface Design Level Optional Built to Boundary Wall Location

Proposed Future Lot Boundary

(Not all items in this legend may be relevant to the lot shown hereon)

NOTES

This plan has been prepared from preliminary survey plan (SP317663) and engineering data provided on the 23/07/2020 by KN Group Pty Ltd.

Development approval was granted for this subdivision by the Ipswich City Council on 12.09.2019. (Application No: 2098/2015/MAOC/A)

All fill shall be placed and compacted in a controlled manner under Level 1 supervision and certification in accordance with AS3798-2007. A minimum of 1.7m of fill to compaction Level 1, is present on all Stage 15 Lots.

Part of Lot 836 is restricted to the depth of 15.24 metres below the surface, as defined by plan M3172.



	No.	by	Date	Description
les	Α	TBG	11/08/20	Original Issue
Issues				



🏿 surveying 🎜 town planning 🗗 urban design 🗗 environmental management 🗗 landscape architecture

Saunders Havill Group Pty Ltd ABN 24 144 972 949 Brisbane Springfield Rockhampton head office 9 Thompson St Bowen Hills Q 4006 phone 1300 123 SHG web www.saundershavill.com

This Disclosure Plan is prepared for the sole purpose of satisfying the Disclosure requirements of the Land Sales Act and SHOULD NOT be used for any other purpose, particularly as-constructed purposes. This information is compiled from design plans only, unless otherwise stated, and therefore is subject to final survey and construction of operational works.

Disclosure Plan for Proposed Lot 836 (Restricted) on SP317663

Described as part of Lot 89 (Restricted) on SL4604 & Lot 9001 (Restricted) on SP302892 Existing Title Reference: 13725046 & 51212946

Locality of Redbank Plains (Ipswich City Council)

Level Datum: AHD der. Origin of Levels: PM203676 RL of Origin: 74.071 Contour Interval: 0.25m

Scale @A3 1: 200